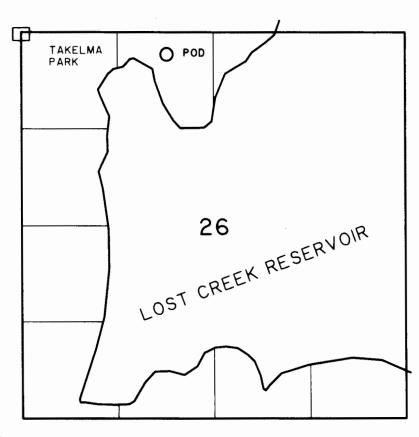
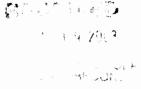
T. 33 S., R. I E., SEC. 26, W.M.

DIVERSION IS LOCATED 300 FT. SOUTH AND 2000 FT. EAST OF THE NW CORNER OF SECTION 26.

.....







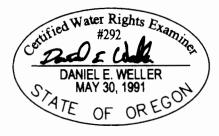
FINAL PROOF MAP

IN NAME OF

UNITED STATES BUREAU OF LAND MANAGEMENT

APPLICATION NO. S-69132

PERMIT NO. 53321



EXPIRES 6/30/04

SURVEYED: FEBRUARY 29, 2000

THE PURPOSE OF THIS MAP IS FOR IDENTIFYING THE LOCATION OF THE WATER RIGHT ONLY AND IS NOT INTENDED TO PROVIDE LEGAL DIMENSIONS OR LOCATION OF PROPERTY OWNERSHIP LINES.

U.S. BUREAU OF LAND MANAGEMENT-OSO BRANCH OF CADASTRAL SURVEY

DWG: LOST

EXECUTED BY:
DANIEL E. WELLER, PLS, CWRE
P.O. BOX 2965
PORTLAND, OREGON 97208