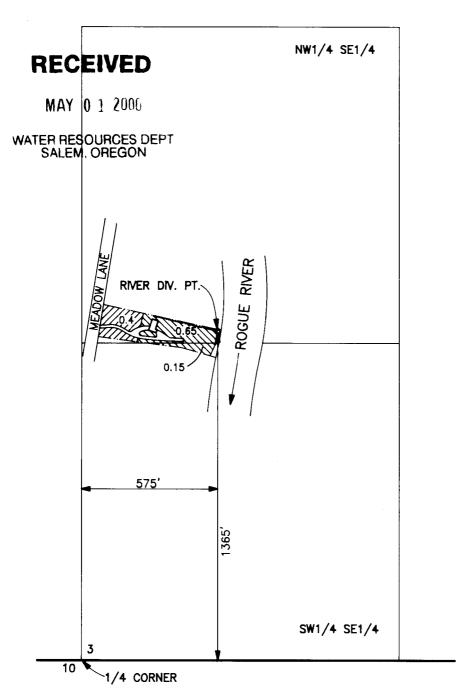
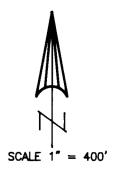
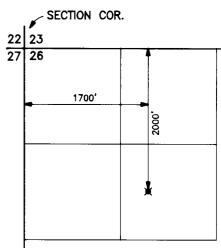
T.34S.,R.1W.,W.M.





NOTE: MAP PREPARED FOR WATER RIGHT PURPOSES ONLY, NOT FOR PROPERTY BOUNDARY LOCATIONS.



LOST CREEK RESERVIOR POINT OF DIVERSION T.33S.,R.1E.,W.M. SCALE 1" = 1320'

FINAL PROOF MAP
APPLICATION No. S-73428
PERMIT No. 53022

IN THE NAME OF NICHOLAS D. and DIANA P. BROUSSARD

0.4

PRIMARY IRRIGATION SOURCE OF WATER IS LOST CREEK RES.



SUPPLEMENTAL IRRIGATION SOURCE OF WATER IS LOST CREEK RES., PRIMARY IS FROM PERMIT NO. 18860 SOURCE IS ROGUE RIVER

MAP PREPARED APRIL 5, 2000 BY GARY D. KAISER

