

9129


MAP


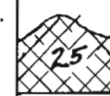
ACCOMPANYING APPLICATION OF THE ALDER SLOPE DITCH COMPANY OF ENTERPRISE, OREGON, FOR A PERMIT TO APPROPRIATE WATER. SCALE: 2 INCHES=1 MILE.

CERTIFICATE OF REGISTERED PROFESSIONAL ENGINEER.

9129

I, Lewis A. Stanley of Enterprise, Oregon, do hereby certify that this map was made from notes taken during an actual survey made by me between April 20, and May 7, 1924, also Mar. 1-Apr. 10, 25 and that it correctly represents the works described in the accompanying application, together with the location of streams and other ditches in the immediate vicinity.



-  Lands to be supplementally Irrigated.
-  Lands to receive initial right.

Applications Nos. 9519 + 10028
Permits Nos. 6723 + 6724

STATE ENGINEER RECEIVED
MAY 15 1924
SALEM, OREGON

Application No. 9519
Permit No. 6723

