
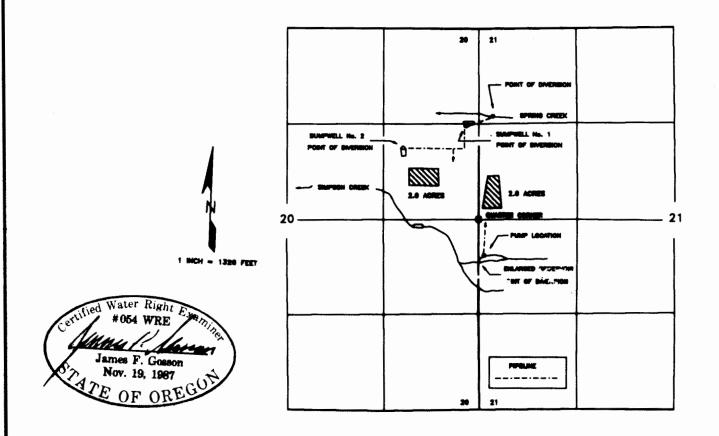
FINAL PROOF SURVEY MAP

IN THE NAME OF WILLIAM J. PULLEN

SECTIONS 20 & 21, T 28 S, R 14 W, W.M.



APPLICATION R - 69508 APPLICATION 69509 APPLICATION G - 11761 PERMIT R - 11447 PERMIT 51426 PERMIT G - 11447



THE POINTS OF DIVERSION ARE LOCATED AS FOLLOWS:

SOURCE	NORTH/SOUTH	EAST/WEST	SECTION	**
SPRING CREEK	1420 FEET NORTH	170 FEET EAST	21	NW% NW%
SIMPSON CREEK	SEO FEET SOUTH	20 FEET EAST	21	NW% SW%
SUMPWELL No. 1	1320 FEET NORTH	150 FEET WEST	20	SEM NEM
SUMPWELL No. 2	980 FEET NORTH	1040 FEET WEST	20	SE% NE%

ALL FROM THE EAST QUARTER CORNER OF SECTION 20, TOWNSHIP 28 SOUTH, RANGE 14 WEST, W.M.; AND WITHIN SECTIONS 20 & 21, TOWNSHIP 28 SOUTH, RANGE 14 WEST, W.M., COOS COUNTY.

THE PURPOSE OF THIS MAP IS TO IDENTIFY THE LOCATION OF THE WATER RIGHT. IT IS NOT INTENDED TO PROVIDE INFORMATION RELATIVE TO THE LOCATION OF PROPERTY OWNERSHIP BOUNDARY LINES.

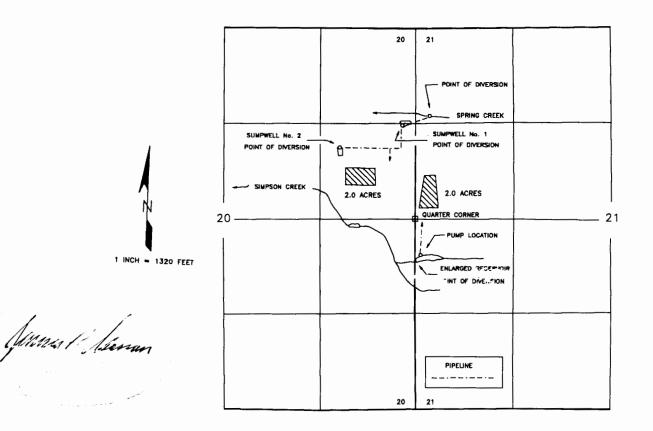
FINAL PROOF SURVEY MAP

IN THE NAME OF WILLIAM J. PULLEN

SECTIONS 20 & 21, T 28 S, R 14 W, W.M.



APPLICATION R - 69508 APPLICATION 69509 APPLICATION G - 11761 PERMIT R - 11447 PERMIT 51426 PERMIT G - 11447



THE POINTS OF DIVERSION ARE LOCATED AS FOLLOWS:

SOURCE	NORTH/SOUTH	EAST/WEST	SECTION	1/4 1/4
SPRING CREEK	1420 FEET NORTH	170 FEET EAST	21	NW14 NW14
SIMPSON CREEK	580 FEET SOUTH	20 FEET EAST	21	NW1/4 SW1/4
SUMPWELL No. 1	1320 FEET NORTH	150 FEET WEST	20	SE14 NE14
SUMPWELL No. 2	980 FEET NORTH	1040 FEET WEST	20	SE¼ NE¼

ALL FROM THE EAST QUARTER CORNER OF SECTION 20, TOWNSHIP 28 SOUTH, RANGE 14 WEST, W.M.; AND WITHIN SECTIONS 20 & 21, TOWNSHIP 28 SOUTH, RANGE 14 WEST, W.M., COOS COUNTY.

THE PURPOSE OF THIS MAP IS TO IDENTIFY THE LOCATION OF THE WATER RIGHT. IT IS NOT INTENDED TO PROVIDE INFORMATION RELATIVE TO THE LOCATION OF PROPERTY OWNERSHIP BOUNDARY LINES.