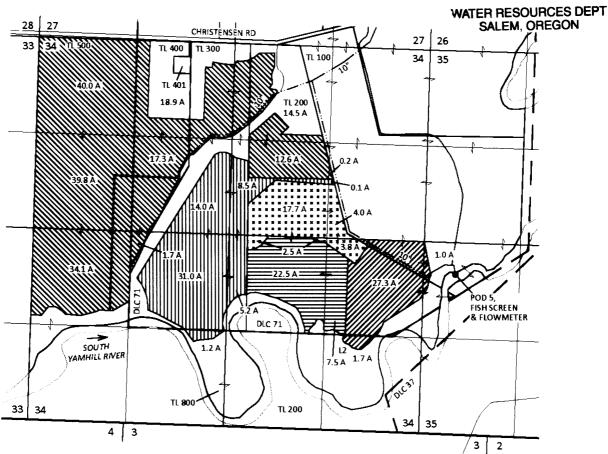
### Sections 34 & 35, T5S, R5W, W.M., Yamhill County

# Transfer T-11478 CLAIM OF BENEFICIAL USE MAP Christensen Farms LLC

# RECEIVED

NOV 1 0 2016



POD 5 LOCATION: 2180 FT N AND 510 FT E FROM SW CORNER OF SECTION 35, T5S, R5W, W.M.

BLM DATA (SEE EXHIBIT C) INDICATES THE SOUTHERN BOUNDARY OF DLC 71 COINCIDES WITH QQ LINE

SITE INSPECTION CONDUCTED JULY 26, 2016



#### **EXPLANATION**



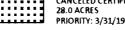
**CANCELED CERTIFICATE 16716** 30.0 ACRES

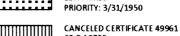






PRIORITY: 4/18/1947 **CANCELED CERTIFICATE 22486** 







PRIORITY: 7/6/1976 **CANCELED CERTIFICATE 64516** 



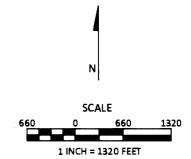
179.1 ACRES PRIORITY: 2/28/1979



POINT OF DIVERSION (POD)



PIPELINE (APPROX.)



November 3, 2016 This map is not intended to provide legal dimensions or locations of property ownership lines

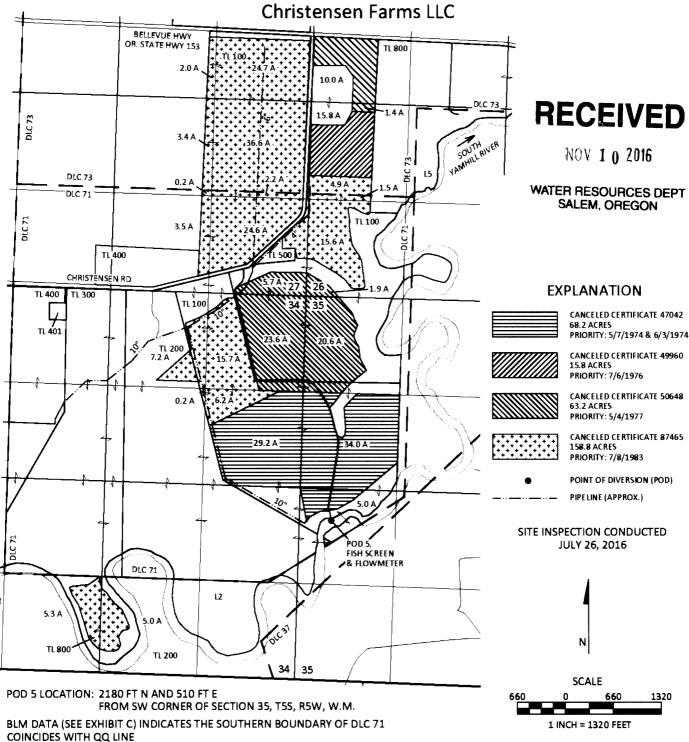
**MAP 1 OF 2** 



1626 VICTORIAN WAY **EUGENE, OR 97401** (503) 319-8926

## Sections 26, 27, 34 & 35, T5S, R5W, W.M., Yamhill County


# Transfer T-11478 CLAIM OF BENEFICIAL USE MAP



CVACVIIVA

WATER ASSOCIATES INC

1626 VICTORIAN WAY EUGENE, OR 97401 (503) 319-8926



November 3, 2016

This map is not intended to provide legal dimensions or locations of property ownership lines

MAP 2 OF 2