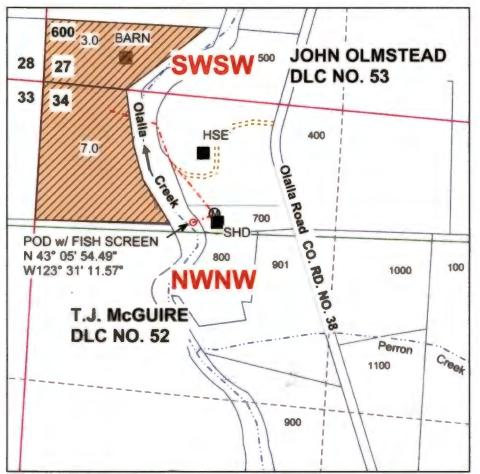
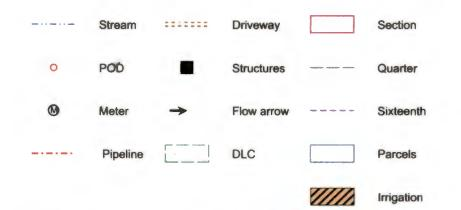
CLAIM OF BENEFICIAL USE MAP FOR: THOMAS & MARY MURPHY MURPHY LIVING TRUST BY: NATHAN R. REED, PE, CWRE T28S, R7W, W.M. SECTION 34 DLC 53 APPLICATION NO. <u>S-88083</u> PERMIT NO. <u>S-54960</u> DATE SURVEYED: JUNE 9, 2020



SCALE: 1" = 400'

POD IS RE-DIVERTED ON OLALLA CREEK, 593 FEET SOUTH AND 678 FEET EAST FROM NW CORNER, SECTION 34. Legend

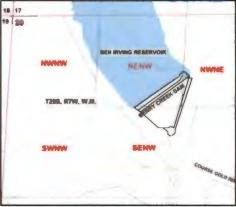


THE PURPOSE OF THIS MAP IS TO IDENTIFY THE LOCATION OF THE WATER RIGHT. IT IS NOT INTENDED TO PROVIDE INFORMATION RELATIVE TO THE LOCATION OF PROPERTY OWNERSHIP BOUNDARY LINES.



JUN 2 4 2020





SCALE: 1" = 1320'

POD IS LOCATED 944 FEET NORTH AND 266 FEET WEST FROM THE C1/4 CORNER, SECTION 20.



MAP PREPARED FOR: THOMAS & MARY MURPHY 1561 OLALLA ROAD WINSTON, OR 97496



MAP PREPARED BY: NATHAN R. REED, PE, CWRE 157 W. BODIE ST. ROSEBURG, OR 97471