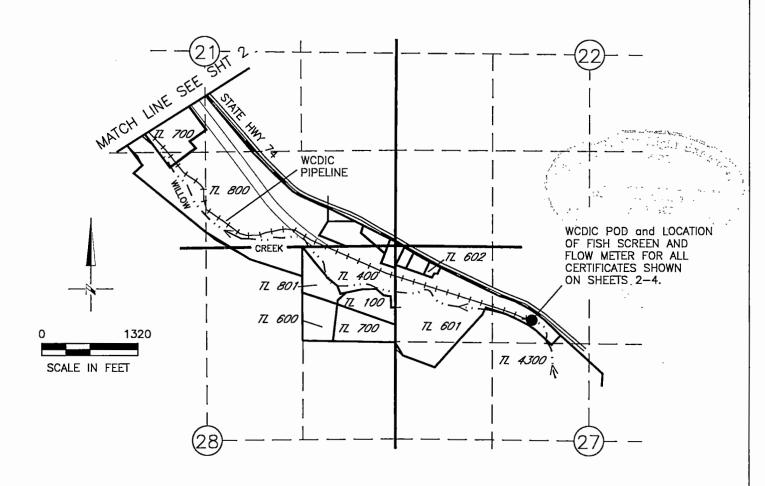

CLAIM OF BENEFICIAL USE MAP FOR AN ADDITIONAL POINT OF DIVERSION FOR CERTs 114, 156, 4863, 7057, 64312, 80055, 87565, 87876, 87877, AND 87878 UNDER TRANSFER 11699 IN THE NAME OF WILLOW CREEK DISTRICT IMPROVEMENT CO.
T1S & 2S, R25E & R26E, W.M., MORROW COUNTY

SHEET 1 OF 4 (T2S, R26E, W.M.)



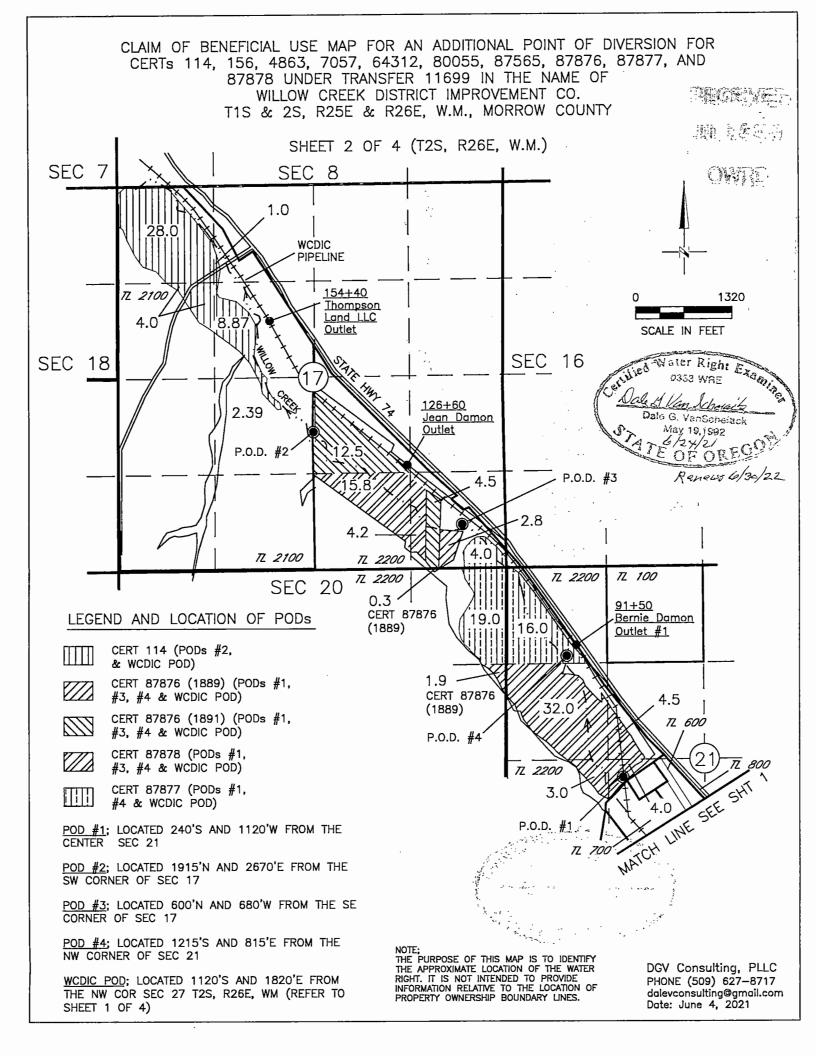
LOCATION OF POD

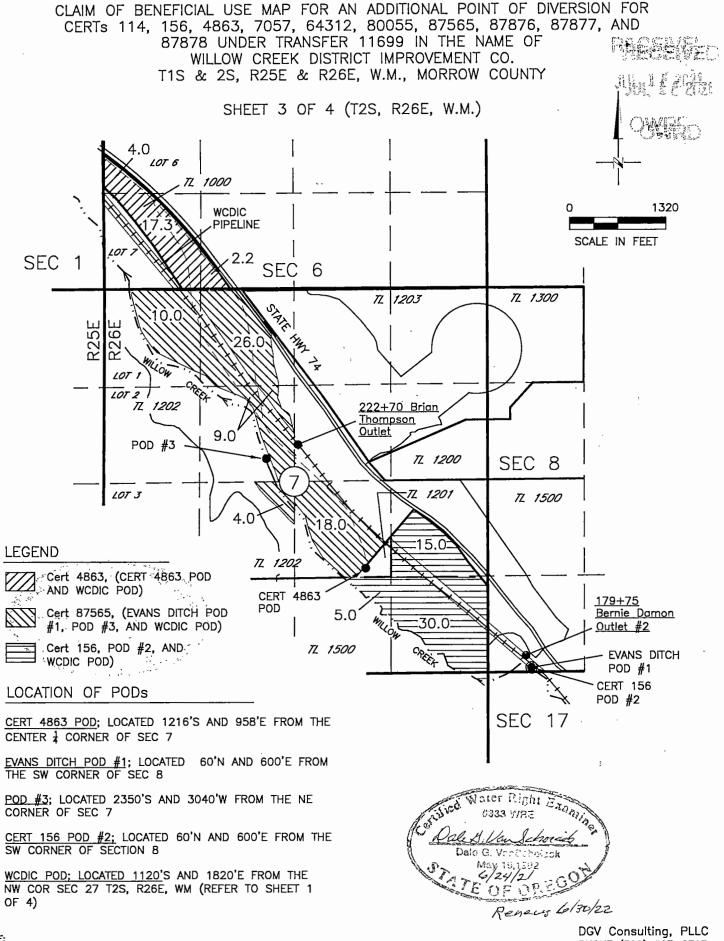
WCDIC POD, ADDITIONAL POD FOR CERTs 114, 156, 4863, 7057, 64312, 80055, 87565, 87876, 87877, AND 87878 — LOCATED 1120'S AND 1820'E FROM THE NW CORNER OF SEC 27, T2S, R26E, WM



NOTE:
THE PURPOSE OF THIS MAP IS TO IDENTIFY THE APPROXIMATE LOCATION
OF THE WATER RIGHT. IT IS NOT INTENDED TO PROVIDE INFORMATION
RELATIVE TO THE LOCATION OF PROPERTY OWNERSHIP BOUNDARY LINES.

DGV Consulting, PLLC PHONE (509) 627–8717 dalevconsulting@gmail.com Date: June 4, 2021





NOTE:
THE PURPOSE OF THIS MAP IS TO IDENTIFY THE APPROXIMATE LOCATION
OF THE WATER RIGHT. IT IS NOT INTENDED TO PROVIDE INFORMATION
RELATIVE TO THE LOCATION OF PROPERTY OWNERSHIP BOUNDARY LINES.

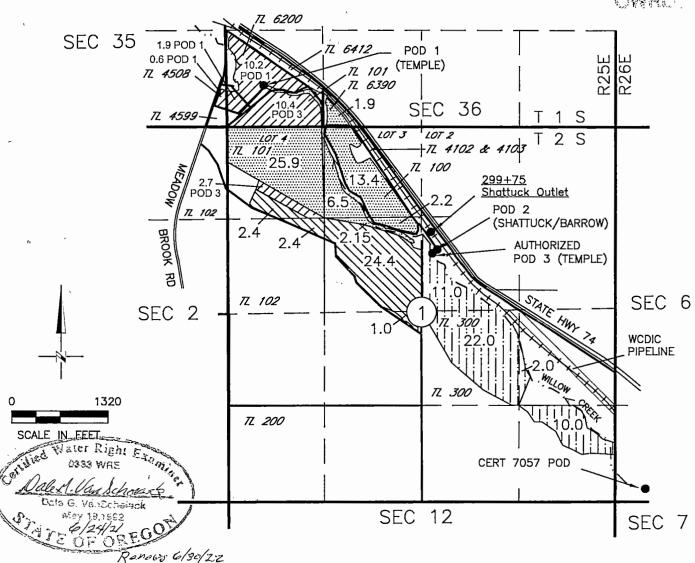
DGV Consulting, PLLC PHONE (509) 627-8717 dalevconsulting@gmail.com Date: June 4, 2021 CLAIM OF BENEFICIAL USE MAP FOR AN ADDITIONAL POINT OF DIVERSION FOR CERTs 114, 156, 4863, 7057, 64312, 80055, 87565, 87876, 87877, AND 87878 UNDER TRANSFER 11699 IN THE NAME OF WILLOW CREEK DISTRICT IMPROVEMENT CO. T1S & 2S, R25E & R26E, W.M., MORROW COUNTY

RECENT

JUL 1 5 2021

SHEET 4 OF 4 (T1S, T2S, R25E, W.M.)

OWAD



LEGEND

Cert 64312 TRACT 1 PRORITY 1883 (PODs 2, 3, AND WCDIC POD)

Cert 64312 TRACT 2 PRORITY 1902 (PODs 2, 3, AND WCDIC POD)

Cert 80055 (POD 1, 3, AND WCDIC POD)

Cert 7057 (CERT 7057 POD, AND WCDIC POD)

LOCATION OF PODs

POD 1 (TEMPLE); LOCATED 560'N AND 450'E FROM THE SW COR OF SEC 36

POD 2 (SHATTUCK/BARROW); LOCATED 920'N AND 160'E FROM THE CENTER 1/4 COR OF SEC 1

POD 3 (TEMPLE); LOCATED 910'N AND 140'E FROM THE CENTER 1/4 COR OF SEC 1

CERT 7057 POD; LOCATED 180'N AND 510'E FROM THE SE COR OF SEC 1

WCDIC POD; LOCATED 1120'S AND 1820'E FROM THE NW COR SEC 27 T2S, R26E, WM (REFER TO SHEET 1 OF 4)

NOTE:

THE PURPOSE OF THIS MAP IS TO IDENTIFY THE APPROXIMATE LOCATION OF THE WATER RIGHT. IT IS NOT INTENDED TO PROVIDE INFORMATION RELATIVE TO THE LOCATION OF PROPERTY OWNERSHIP BOUNDARY LINES.

DGV Consulting, PLLC PHONE (509) 627-8717 dalevconsulting@gmail.com Date: June 4, 2021