Ochoco Irrigation District

Permanent Transfer

Water Year 2015

Attn: Susan Douthit Oregon Water Resources Department 725 Summer Street NE, Suite A Salem, Oregon 97301

Dear Susan,

Enclosed is a District Permanent Transfer Application for the 2015 Irrigation Season. Also enclosed are supplemental forms "A", Transfer spread sheets, and Off/On maps. The Permanent Transfer fee of \$1,450 is enclosed as well. I have also sent a copy of these Transfers to Jeremy Giffin, Watermaster at the OWRD Bend Field Office. Thanks for your time and as always feel free to contact me with any thoughts or questions.

Sincerely;

Ruche

Russ Rhoden Ochoco Irrigation District 1001 NW Deer Street Prineville, Oregon 97754

541-447-6449 ochocoid@crestviewcable.com

RECEIVED

MAR 4 2015

WATER RESOURCES DEPT SALEM, OREGON

I 12296



Oregon Water Resources Department 725 Summer Street NE, Suite A Salem Oregon 97301-1266 (503) 986-0900 www.wrd.state.or.us

Application for District Permanent Water Right Transfer

Please type or print legibly in dark ink. If your application is incomplete or inaccurate, we will return it to you. If any requested information does not apply to your application, insert "N/A" to indicate "Not Applicable." As you complete this form, please refer to notes and guidance included on the application. A summary of review criteria and procedures that are generally applicable to the application is available at www.wrd.state.or.us/OWRD/PUBS/forms.shtml#app_criteria_review.

Change in Place of Use Only

1. APPLICANT INFORMATION

District: Ochoco Irrigation District

Address: 1001 NW Deer St.

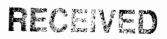
City: <u>Prineville</u> State: <u>OR</u> Zip: <u>97754</u>

Phone: <u>541-447-6449</u> Fax: <u>541-447-3978</u> E-Mail address: <u>ochocoid@crestviewcable.com</u>

2. PROPOSED CHANGE(S) TO WATER RIGHT(S)

• List <u>all</u> water rights to be affected by this transfer. Indicate the certificate, permit, decree or other identifying number(s) in the table below: (Attach additional pages as necessary.)

	Certificate	Permit / Previous Transfer	Decree
1.	82246	-	
2.	82247	-	
3.		-	
4.		-	
5.		-	
6.		-	



MAR 4 2016

WATER RESOURCES DEPT SALEM, OREGON

Last Revised August 2009

District Permanent Transfer Application

T 12296

3. ATTACHMENTS

Check each of the following attachments included with this application. The application will be returned if all required attachments are not included.

Supplemental Form A –	Fees:
 Description of Proposed Change(s) to a Water Right A separate Supplemental Form A is enclosed for each water right to be affected by this transfer. 	Amount enclosed: \$ <u>1,450.00</u> See the Department's Fee Schedule at <u>www.wrd.state.or.us</u> or call (503) 986-0900.
Мар	
Permanent Transfer A map meeting the requirements of OAR 690- 385-3300 must be included but need not be prepared by a Certified Water Right Examiner (CWRE).	

4. SIGNATURES

The district certifies the following:

- (1) The water rights proposed for transfer are water rights subject to transfer and are not subject to forfeiture for nonuse under ORS 540.610;
- (2) Each user affected by the proposed transfer has provided written authorization for the transfer and such authorization is on file with the district; and
- (3) On behalf of the district, I affirm to the best of my knowledge the information contained in this application is true and accurate.

District Manager signature

OR

Authorized District Representative signature

name (print)

name (print)

Russell Rhoden

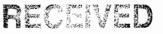
date

2/22/16

date

Before submitting your application to the Department, be sure you have:

- Answered each question completely.
- Included all the required attachments.
- Included a check payable to the Oregon Water Resources Department for the appropriate amount.



4 2015 MAR

WATER RESOURCES DEPT SALEM, ORECON

Last Revised August 2009 12296

T

District Permanent Transfer Application



٢

z

District Permanent Water Right Transfer Application

Supplemental Form A

DESCRIPTION OF PROPOSED CHANGE(S) TO A WATER RIGHT

List only one water right per page. A separate Supplemental Form A must be completed for each certificate, permit, decree, or other right involved in the proposed transfer.

Attach additional copies of Supplemental Form A as needed to describe other certificates, permits, decrees or other rights involved in this transfer.

1. CURRENT WATER RIGHT INFORMATION

Water Right Subject to Transfer (check and complete one of the following):

Certificated Right	82246		
Certificated Right	Certificate Number		
Adjudicated,			
Non-certificated Right	Name of Decree	Page Number	
Permit for which Proof has	-		
been Approved	Permit Number	Date Claim of Beneficial Use Submitted	
Transferred Right for which	-		
Proof has been Filed	Previous Transfer Number	Date Claim of Beneficial Use Submitted	
Permit for Supplemental	-		
Irrigation	Permit Number	K & Kine West Inc. I	GF alanan Rad

- Name on Permit, Certificate, or Decree: Ochoco Irrigation District
- MAR **4** 2016

WATER RESOURCES DEPT

SALEM, OREGON

Priority Date(s): <u>1916</u>

If there are **multiple Priority Dates** identified on the water right, any information provided in Supplemental Form A of this application must identify which priority date is associated with each of the authorized points of diversion or appropriation and places of use.

Source(s) of Water to be Affected by Transfer: <u>Ochoco, Mckay, Dry, Lytle and</u> Johnson Creeks, all waste and return water flowing in unnamed waterways, and <u>Ochoco Reservoir</u>

Tributary to: Crooked River

• Are there other water rights, Permits or Ground Water Registrations associated with this land?

🛛 Yes 🛛 🗋 No

If "Yes", what are the Permit, Registration or Certificate Numbers? 82247

Any "layered" water use or a right that is supplemental to a primary right proposed for transfer **must be included in the transfer or be cancelled.**

District Permanent Transfer Application Supplemental Form A Page 1 of 5

revised - 2/1/2010

12296 T

• Certificate Number or other identifying number: <u>82246</u>

The following information must be provided only for those points of diversion or appropriation that are involved in the transfer.

If a point of diversion or appropriation is not numbered on the decree or water right certificate or permit, assign it a unique number in the following table (e.g. POD #1 or POA(well) #1). Use the number to refer to the point of diversion or appropriation serving the place of use described in Tables I and II. Note: Permanent district transfers do not allow for a change in point of diversion or appropriation to serve the proposed place of use.

Government lot and donation land claim numbers must be included in the table below only if the information is reflected on the existing water right.

Location of Existing Authorized Point(s) of Diversion (POD) or Appropriation (POA):

(i.e., the allowed point(s) of diversion or appropriation listed on the water right for the "FROM" or "OFF" lands)

	AUTHORIZED POINT(S) of DIVERSION (POD) or APPROPRIATION (POA)														
POD# or POA#	TWP	RNG	SEC	QQ	DLC	GOVT LOT	MEASURED DISTANCES								
WRD54	15 S	17 E	5				500' N, 250' E of W 1/4 Corner								

RECEVED

MAR 4 2016

WATER RESOURCES DEPT SALEM, OREGON

District Permanent Transfer Application Supplemental Form A

Page 2 of 5

• Certificate Number or other identifying number: <u>82246</u>

Provided the district filed notice of a change in place of use pursuant to OAR 690-385-4100, reference the District Internal Notice Number (DINN) used to describe the change(s) to be made permanent by this transfer.

Government lot (GOV"T LOT) and donation land claim numbers (DLC) must be included in the tables below only if the information is reflected on the existing water right.

					5	TABLE	I AU	THORIZ	ED PLACE	OF USE		
POD#			5. 44 A. 191		L	GAL D	SCRIPT	TION				
or POA#	PRIORITY DATE	USE	TWP	RNG	SEC	00	DLC	GOV'T LOT	TAX LOT	ACRES	USER NAME	DINN
											See Attached	
			ļ									
		1										
	· · · · · · · · · · · · · · · · · · ·											
	, <u>,</u> , , , , , , , , , , , , , , , , ,											
						1						
	·····											
				54	500 (PA	Jes C. J.	-					
		1			Les 43	lanes V. V	Maran Rad		TOTAL:		· · ·	

District Permanent Transfer Application Supplemental Form A 4 2016

12296

T

revised - 2/1/2010

....

WATER RESOURCES DEPT SALEM, OREGON

MAR

• Certificate Number or other identifying number: <u>82246</u>

	TABLE II. – PROPOSED PLACE OF USE PO LEGAL DESCRIPTION													
	PO D/			an a		LEG	AL DI	ISCRI	PTION		-			
	90 A #	PRIORITY DATE	USE	TW P	RN G	SE C	99	DL C	GOV T LOT	TAX LOT	ACRE	USER NAME	DINN	
												See Attached		
										- 4.90 ·				
							_							
											-			
ar in the second states and														
MAR 4 2016														
VATER RESOURCES DEF SALEM, ORECON	T													
District Permanent Supplemental Form	Transfe A	er Application	<u> </u>]	1	<u> </u>	<u> </u>	P	Page 4 of 5		T 1	2202		

revised - 2/1/2010

.

-

20

DECRED

MAR 4 2016

WATER RESCURCES DEPT SALEM, OREGON

District Permanent Transfer Application Supplemental Form A

I 12296

•



District Permanent Water Right Transfer Application

Supplemental Form A

DESCRIPTION OF PROPOSED CHANGE(S) TO A WATER RIGHT

List only one water right per page. A separate Supplemental Form A must be completed for each certificate, permit, decree, or other right involved in the proposed transfer.

Attach additional copies of Supplemental Form A as needed to describe other certificates, permits, decrees or other rights involved in this transfer.

1. CURRENT WATER RIGHT INFORMATION

Water Right Subject to Transfer (check and complete one of the following):

Certificated Right	82247		
Certificated Right	Certificate Number		
Adjudicated,			
Non-certificated Right	Name of Decree	Page Number	
Permit for which Proof has	-		
been Approved	Permit Number	Date Claim of Beneficial Use Submitted	
Transferred Right for which	-		
Proof has been Filed	Previous Transfer Number	Date Claim of Beneficial Use Submitted	
Permit for Supplemental	-		
Irrigation	Permit Number		MARC 9
		 A state Vert Care 	· R & La R

- Name on Permit, Certificate, or Decree: US Bureau of Reclamation
- Priority Date(s): <u>1914</u>

WATER RESOURCES DEPT

MAR 4 2016

If there are **multiple Priority Dates** identified on the water right, any information^{ALEM CRECON} provided in Supplemental Form A of this application must identify which priority date is associated with each of the authorized points of diversion or appropriation and places of use.

Source(s) of Water to be Affected by Transfer: <u>Crooked River and Prineville</u> <u>Reservoir</u>

Tributary to: Crooked River

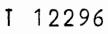
• Are there other water rights, Permits or Ground Water Registrations associated with this land?

🛛 Yes 🛛 🗆 No

If "Yes", what are the Permit, Registration or Certificate Numbers? 82246

Any "layered" water use or a right that is supplemental to a primary right proposed for transfer **must be included in the transfer or be cancelled.**

revised - 2/1/2010



• Certificate Number or other identifying number: <u>82247</u>

The following information must be provided only for those points of diversion or appropriation that are involved in the transfer.

If a point of diversion or appropriation is not numbered on the decree or water right certificate or permit, assign it a unique number in the following table (e.g. POD #1 or POA(well) #1). Use the number to refer to the point of diversion or appropriation serving the place of use described in Tables I and II. Note: Permanent district transfers do not allow for a change in point of diversion or appropriation to serve the proposed place of use.

Government lot and donation land claim numbers must be included in the table below only if the information is reflected on the existing water right.

Location of Existing Authorized Point(s) of Diversion (POD) or Appropriation (POA):

(i.e., the allowed point(s) of diversion or appropriation listed on the water right for the "FROM" or "OFF" lands)

	AUTHORIZED POINT(S) of DIVERSION (POD) or APPROPRIATION (POA)														
POD# or POA#	TWP	RNG	SEC	QQ	DLC	GOV'T LOT	MEASURED DISTANCES								
WRD 9	15 S	15 E	36				60' N, 1940' W of SE Corner								

MAR 4 2016

WATER RESOURCES DEPT SALEM, OREDON

District Permanent Transfer Application Supplemental Form A Page 2 of 5

• Certificate Number or other identifying number: <u>82247</u>

Provided the district filed notice of a change in place of use pursuant to OAR 690-385-4100, reference the District Internal Notice Number (DINN) used to describe the change(s) to be made permanent by this transfer.

Government lot (GOV"T LOT) and donation land claim numbers (DLC) must be included in the tables below only if the information is reflected on the existing water right.

					1	ABLE	I. – AU	THORIZ	ED PLACE	OF USE		
POD#						GAL DE			1. A A A A A A A A A A A A A A A A A A A			
or POA#	PRIORITY DATE	USE	TWP	RNG	SEC.	<u></u>	DLC	GOV'T LOT	TAXLOT	ACRES	USER NAME	DINN
											See Attached	
										<u> </u>		
	····											
										<u>.</u>		
										.		
				1000 200			3 1		TOTAT			
					S Sand Free		5.9		TOTAL:			

District Permanent Transfer Application Supplemental Form A MAR 4 2015

Page 3 of 5

-

WATER RESOURCES DEPT SALEM, OREGON

• Certificate Number or other identifying number: <u>82247</u>

I FU	PO LEGAL DESCRIPTION D/													
	PRIORITY DATE	USE	TW P	RN G	SE C	00	DL C	GOV' T LOT	TAX LOT	ACRE	USER NAME	DINE		
											See Attached			
					antes Altes									
					4 201									

revised - 2/1/2010

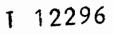
۰.

_				 			17 - Ann Ann	



MAR 4 2016

WATER RESOURCES DEPT SALEM, OREGON



•

N	Transformed Off													
Place of Use to be District Internal	Transferred Off: Title of Map	Transfer	Certificate	Priority Date	Use Code	Property Owner Name	County Taxlot Number	Location Information	Lot	Acres to		FWI Comments	FWI Map Deliverable Name	QA Review
lotice Number		Туре							Number	Transfer	per Taxlot per Quarter			
1-15	Crook County School District	Off	82246 P 82247 S	3/13/1916	IRR	Crook County School District	1416000001605	14516E33NWSW	1605	0.9	4.6	Simplified boxes created to represent transfer as suggested by Susan Douthit at OWRD	Ochoco_OFF_1-15	new
										0.9	4.0	as suggested by susair boddint at owne		
1-15	Crook County School District	Off	82246 P 82247 S	3/13/1916	IRR	Crook County School District	1416000001605	14516E335WSW	1605	3.3	4.9		Ochoco_OFF_1-15	new
2-15	Iron Horse Development	Off	82246 P 82247 S	3/13/1916	IRR	Iron Horse Development	1416000001604	14516E33NESW	1604	1.2	2.1		Ochoco_OFF_2-15	new
2-15	Iron Horse Development	Off	82246 P 82247 S	3/13/1916	IRR	Iron Horse Development	1416000001604	14516E335ESW	1604	1	0		Ochoco_OFF_2-15	new
-15	Elizabeth Sarabia	off	82246 P 82247 S	3/13/1916	IRR	Elizabeth Sarabia	141515A002000	14515E15NWNE	2000	0.7	4.2		Ochoco_OFF_3-15	ok
-15	Sun Forest Construction	off	82246 P 82247 S	3/13/1916	IRR	Sun Forest Construction	NA	14516E325E5E	8000, 8100, 8200	0.4	0		Ochoco_OFF_4-15	ox
-15	City of Prineville	Off	82246 P 82247 S	3/13/1916	IRR	City of Prineville	NA	14516E325E5E	N/A	0.2	0		Ochoco_OFF_5-15_141632	ox
÷15	City of Prineville	off	82246 P 82247 S	3/13/1916	IRR	City of Prineville	NA	14516E33NWSW	N/A	0.2	0		Ochoco_OFF_5-15_141633	ox
					-				100, 200,	0.3			Ochoco_OFF_6-15_141632	ок
-15	High Returns LLC	Off	82246 P 82247 S	3/13/1916	IRR	High Returns LLC	NA	14516E325E5E	8500, 8600,		<u> </u>			
5-15	High Returns LLC	Off	82246 P 82247 S	3/13/1916	IRR	High Returns LLC	NA	14516E32NESE	8700	0.4	0		Ochoco_OFF_6-15_141632	ок
-15	High Returns LLC	Off	82246 P 82247 S	3/13/1916	IRR	High Returns LLC	NA	14516E33NWSW	9500, 9600	0.2	0		Ochoco_OFF_6-15_141633	OK
7-15	James Savage	Off	82246 P 82247 S	3/13/1916	IRR	James Savage	NA	14516E33NW5W	11200	0.1	0		Ochoco_OFF_7-15	сж
+15	Frank Cibelli	off	82246 P 82247 S	3/13/1916	IRR	Frank Cibelli	141630DA00100	14S16EBONESE	100	0.6	1.8		Ochoco_OFF_8-15	oĸ
-15	Frank Cibelli	off	82246 P 82247 S	3/13/1916	IRR	Frank Cibelli	141630DA00300	14516E3ONESE	300	0.1	1.1		Ochoco_OFF_8-15	ok
-15	Two Sisters Nightmare	Off	82245 P 82247 S	3/13/1916	IRR	Two Sisters Nightmare	1416000000800	14516E6NW5W	800	0.7	23.5		Ochoco_OFF_9-15	new
9-15	Two Sisters Nightmare	Off	82246 P 82247 S	3/13/1916		Two Sisters Nightmare	1416000000800	14516E6NESW	800		11.3		Ochoco_OFF_9-15	new
					inn									
9-15	Two Sisters Nightmare	Off	82246 P 82247 S	3/13/1916	IRR	Two Sisters Nightmare	141600000800	14516E6SWSW	800	0.4	18.1		Ochoco_OFF_9-15	new
												3		+
										11.8				
Place of Use to be	Transferred On: Title of Map	Transfer	Certificate	Priority Date		Oversety Overse Name	County Taxlot Number	Location Information		Acres to	Remaining/Total Acres	FWI Comments	FWI Map Deliverable Name	QA Review
lotice Number		Туре	Certificate	Priority Date	Use code	Property Owner Name	Codiky faxiot Number	Docation Information	Lot Number	Transfer	per Taxlot per Quarter		Prenap Deliverable Home	
-15	Steve Forrester	On	82246 P 82247 S	3/13/1916	iRR	Steve Forrester	1315000002426	13515E31NESE	2426	2.8	2.8		Ochoco_On_1-15_2-15	ок
-15	Steve Forrester	On	82246 P 82247 S	3/13/1916	IRR	Steve Forrester	1315000002426	13515E32NWSW	2426	1.4	•		Ochoco_On_1-15_2-15	lok
	Steve Forrester	On	82246 P 82247 S	3/13/1916	100	Steve Forrester	1315000002426	13515E32NWSW	2426	22	3.6 total*		Ochoco_On_1-15_2-15	ox
-15														
-15	Janet Gillet	On	82246 P 82247 S	3/13/1916	iRR	Janet Gillet	1416300C01100	14516E305WSE	1100	0.7	0.7		Ochoco_On_3-15draft	_ ок
-15	Pat Albertson	On	82246 P 82247 S	3/13/1916	IRR	Pat Albertson	1416180000104	14516E18NWNE	104	0.4	·		Ochoco_On_4-15Thru7-15	ок
-15	Pat Albertson	On	82246 P 82247 S	3/13/1916	IRR	Pat Albertson	1416180000104	14516E18NWNE	104	0.4	3.3 total*		Ochoco_On_4-15Thru7-15	ок
-15	Pat Albertson	On	82246 P 82247 S	3/13/1916	IRR	Pat Albertson	1416180000107	14516E18NWNE	107	0.9	•		Ochoco_On_4-15Thru7-15	ok
-15	Pat Albertson	On	82246 P 82247 S	3/13/1916	IRR	Pat Albertson	1416180000107	14516E18NWNE	107	0.1	6.6 total*		Ochoco_On_4-15Thru7-15	ок
¥15	Danny Capehart	On	82246 P 82247 5	3/13/1916	IRR	Danny Capehart	141630DA00400	14516E30NESE	400	0.7	0.7		Ochoco_On_8-15	ок
9-15	Two Sisters Nightmare	On	82246 P 82247 S	3/13/1916	IRR	Two Sisters Nightmare	141600000800	14516E6NWSW	800	2.2	25.7		Ochoco On 9-15	new
			DELETOT DELETTS	JAJ 1311310	100	A STATES AND AND A STATES								
		200		5 4 5 V	1			1			+			
			L	1 1 1 1 1 1 1 1 1 1 1 1 1 1 1 1 1 1 1		L		l	1					

MAR 4 2016

WATER RESOURCES DEPT SALEM, OREGON

FireWhat, Inc. District Water Rights Transfer Master Worksheet

District Name:	Ochoco Irrigation Di	strict												
Prepared by:	Russ Rhoden	Strict												
Date:	11/11/2015													
	11/11/2015													
Place of lice to	be Transferred Off:													
ridce of Use (0)														
District Internal	Title of Map	Transfer Type	Certificate	Priority Data	-					1				
Notice Number				Priority Date	Use Co	ode Property Owner Name	County Taxlot Number	er Townsh	in Bong					
	and the second			A Destanting					np Rang	e Secti	on Quarter	Lot Numbe	r Acres to Transfer	Remai
	Crook County School										Quarter	Section 1.		Acres
1-15	District	Off	82246 P 82247 S	3/13/1916		Crook County School								Quart
	Crook County School	and the second	012 101 02247 5	3/13/1910	IRR	District	1605	145	16E					- Contraction
1-15	District	Off	82246 P 82247 S	2424040		Crook County School			105	33	NWSW		0.9	
	Iron Horse		022401 02247 3	3/13/1916	IRR	District	1605	145	100					
2-15	Development	Off	82246 P 82247 S	-				145	16E	33	SWSW	and the second second	3.3	
	Iron Horse		02240 P 0224/ 5	3/13/1916	IRR	Iron Horse Development	1604	145						
2-15	Development	Off	0000 45 0 000					14S	16E	33	NESW		1.2	
3-15	Elizabeth Sarabia	Off	82246 P 82247 S	3/13/1916	IRR	Iron Horse Development	1604					and the second second		
	Sun Forest		82246 P 82247 S	3/13/1916	IRR	Elizabeth Sarabia	2000	145	16E	33	SESW		1	
4-15	Construction	011		A State State State	1. 1. 1. 1. 1.			14S	15E	15	NWNE		0.7	
5-15	City of Prineville	Off	82246 P 82247 S	3/13/1916	IRR	Sun Forest Construction	7200, 7300, 8000, 810		1. 1.1	1			0.7	And Andrews
5-15		Off	82246 P 82247 S	3/13/1916	IRR	City of Prineville	8200	145	16E	32	SESE			
5-15		Off	82246 P 82247 S	3/13/1916	IRR	City of Prineville	N/A	145	16E	32	SESE		0.4	
5-15		Off	82246 P 82247 S	3/13/1916	IRR	City of Prineville	N/A	14S	16E	33	NWSW		0.2	
	High Returns LLC	Off	82246 P 82247 S	3/13/1916		High Returns LLC	100, 200, 300	14S	16E	32			0.2	and the second
-15	High Returns LLC	Off	82246 P 82247 S	3/13/1916	IRR	High Returns LLC	8500, 8600, 8700	145	16E	32	SESE		0.3	
-15	James Savage	Off	82246 P 82247 S	3/13/1916	IRR	High Returns LLC	9500, 9600	145	16E		NESE		0.4	
-15		Off	82246 P 82247 S		IRR	James Savage	11200	145		33	NWSW		0.2	
-15		Off	82240 P 82247 5	3/13/1916	IRR	Frank Cibelli	100	145	16E	33	NWSW		0.1	
	Two Sisters		82246 P 82247 S	3/13/1916	IRR	Frank Cibelli	300		16E	30	NESE	1	0.6	
-15		Off					500	145	16E	30	NESE		0.1	
	Two Sisters	011	82246 P 82247 S	3/13/1916	IRR	Two Sisters Nightmare	800				1. 1. 1. 1. 1. 1. 1. 1. 1. 1. 1. 1. 1. 1			
-15	1	011					800	14S	16E	6	NWSW		0.7	
	Two Sisters	Off	82246 P 82247 S	3/13/1916	IRR	Two Sisters Nightmare			1. 1. 1. 1.	1.1			0.7	
15	1				1	into sisters regitimare	800	14S	16E	6	NESW			
	Nightmare	Off	82246 P 82247 S	3/13/1916	IRR	Two Sisters Minte			1.	1.0.0			1.1	
The second second			and the state of the	Contraction of the second		Two Sisters Nightmare	800	14S	16E	6	swsw			
	A CONTRACTOR OF THE	and the strength of the						1 1 1 1 1 1 1 1 1 1 1 1 1 1 1 1 1 1 1	19 1. A. A. A.	-	500500).4	1.1.1.1.1.1
				1					1.	1				1.
		And the second	a ser a s							1 1			Care and a state of the	N. Carlo
ace of Use to be	Transferred On:	and the second states of			1.1.1.1						-			Sec. Contractor
trict Internal	The second se	Transfer Type			a la construction de la construction de la construcción de la construc							1	1.8	
tice Number		riansfer Type	Certificate	Priority Date	Use Code	Property Owner Name	County Taxlot Number			1.11	a design in the second			
							county faxiot Number	Township	Range	Section	Quarter	Lot Number A	cres to Transfer	
.5	Steve Forrester	0									Quarter		cres to mansier	Remainin
.5		On	82246 P 82247 S	3/13/1916	IRR	Steve Forrester	2426							Acres per
		Dn	82246 P 82247 S	3/13/1916	IRR	Steve Forrester		135	15E	31	NESE	2.	0	Ouarter C
5			82246 P 82247 S	3/13/1916	IRR	Steve Forrester	2426	135	15E	32	NWSW	1.		-
	Janet Gillet O			3/13/1916	IRR		2426	135	15E	32	NWSW			
the second s	Pat Albertson O)n l	82246 P 82247 S	3/13/1916	IRR	Janet Gillet	1100	14S.	16E .	30	SWSE	2.		1 1 1 1 1 1 1 1 1 1 1 1 1 1 1 1 1 1 1
	Pat Albertson 0	in s		3/13/1916	IRR		104	145		18	NWNE	0.	7-	and the second
5	Pat Albertson 0	n s		3/13/1916		Pat Albertson	104	14S		18		0.		The second second
5	Pat Albertson 0	n s		3/13/1916	IRR	Pat Albertson	107	14S	16E		NWNE	0.		
5	Danny Capehart O	n		5/13/1916	IRR	Pat Albertson	107	145	16E	18	NWNE	0.9		
	Two Sisters		02240 P 02247 5	3/13/1916	IRR			145		18	NWNE	0.:	1,	1 1 1 1 1 1 1
5	Nightmare Or				1.1.1.1.1			145	16E	30	NESE	0.7	7	1
and the second second	0	8	32246 P 82247 S	3/13/1916	IRR	Two Sisters Nightmare	800				A State State State	1	and the second	
and the second second	-	the state of the	Stand and the state		and the second		800	14S	16E	6	NWSW .	2.2	,	
11.1.1.1.1.1.1.1.1.1.1.1.1.1.1.1.1.1.1.1	· · · · · · · · · · · · · · · · · · ·	and the second	and have been		1.19					1	and the second	1	and the second sec	-
	5. S.	and the second s			1.1.1.1.1.1			Carlos Carlos	1					
A CONTRACTOR OF		All and the second	CALL CONTRACTOR	Section and the	Sec. Sec. 18		A second second second	1.1.1.1.1	1.1.2.1.2.1	1. 1. 1. 1.	A Destruction of the			
the second second	and the second	Service States		a start a start of	-			e de la parte	1	a training	1		and the second	1
in the second	and the second sec			and the second second	11 1 1 1 1 1 1 1 1 1 1 1 1 1 1 1 1 1 1			States In		1	the second second		and the second second	A State
All and the state			The second second					and the second			the second second		and the state of	
a second second second		1 1 1 1 1 1 1 1 1 1 1 1 1 1 1 1 1 1 1		and the second	1. 1. 1. 1.				1					a state of
and the second second		-		A set of the set of						Lie hi	and the second			1
A STATISTICS		and the second						100 1 1 1 1 1 1 1 1 1 1 1 1 1 1 1 1 1 1		Star Star	1	Sec. A Company		1.
		and the state of the	1 Section in the	and the second	2. 1. 1. 1.			the second			Sector Sector	1		1

		1	1.1				
		-		111		14	
		1					-
ning/Total Der Taxlot p r Ouarter	er	Com	ments				
r Ouarter							-
	-						
	\pm						-
	\pm						-
	1						
	+		1				
	-						
	+						
	-						
	-	11 1. 1					1
						-	
g/Total Taxlot per uarter	Co	mme	nts				
							1
				1			
	1.1					_	
	1 	2					
					1.1.1.		
	-				-		

