

Oregon Water Resources Department 725 Summer Street NE, Suite A Salem Oregon 97301-1266 (503) 986-0900 www.wrd.state.or.us Application for District Temporary Water Right



Please type or print legibly in dark ink. If your application is incomplete or inaccurate, we will return it to you. If any requested information does not apply to your application, insert "N/A" to indicate "Not Applicable." As you complete this form, please refer to notes and guidance included on the application. A summary of review criteria and procedures that are generally applicable to these applications is available at <u>www.wrd.state.or.us/OWRD/PUBS/forms.shtml</u>.

Application for the 2020 irrigation season. Corrected to 2021 by email year

### 1. APPLICANT/AGENT INFORMATION

IRRIGATION DISTRIC Willow Creek District		c/o President	PHONE NO. (541) 676-5051	ADDITIONAL CONTACT NO.		
Brian Thompson	improvement cor		(,			
ADDRESS			•	FAX NO.		
55805 Hwy 74						
CITY	STATE	ZIP	E-MAIL			
Heppner	OR	97836	(btranch@century	tel.net)		
<b>BY PROVIDING AN E</b>	-MAIL ADDRESS,	CONSENT IS GIV	YEN TO RECEIVE ALL O	CORRESPONDENCE FROM THE		

DEPARTMENT ELECTRONICALLY. COPIES OF THE FINAL ORDER DOCUMENTS WILL ALSO BE MAILED.

AGENT/BUSINESS NAME William Porfily		PHONE NO. (541) 561-7259	ADDITIONAL CONTACT NO.						
ADDRESS				FAX NO.					
CITY	STATE	ZIP	E-MAIL	<u>_</u>					
Stanfield	OR	97875	wporfily@gmail.com	m					
BY PROVIDING AN E-MAIL ADDRESS, CONSENT IS GIVEN TO RECEIVE ALL CORRESPONDENCE FROM THE									
DEPARTMENT ELECTRONIC	DEPARTMENT ELECTRONICALLY. COPIES OF THE FINAL ORDER DOCUMENTS WILL ALSO BE MAILED.								

RECEIVED

OCT 1 4 2021

13847 == OWRD

# 2. PROPOSED CHANGEfSf TO WATER RIGHT(S)

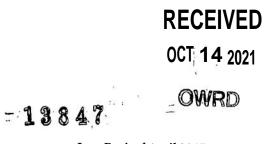
List all water rights to be affected by this transfer. Indicate the certificate, permit, decree or other identifying number(s) in the table below: If a certificate has been issued and reflects the current status of the water right, you need only list the certificate number. (Attach additional pages as necessary.)

M	Application / Decree	Permit / Previous Transfer	Certificate	
1.	- /	s-20861 /    -	30021	
2.	- /	s-48116 / т-9942	82490 CN	s/b 94968
3.	s-87373 /	S-54980 / T-11664 &T- 12133		
4.	G-15972 /	G-15586 / -		
5.	- /	- / т-9942	82491 CN	s/b 94970
6.	- / Willow Cr Decree	- / -	82489	

Check <u>all</u> proposed change(s) included in this transfer application: 

13 Place of Use 13 Point of Diversion or Point of Appropriation for Cert. 30021, 82490 & 82489 □ Surface Water source to Ground Water source

□ Character or Type of Use



**District Temporary Transfer Application** 

Last Revised April 2017

# 3. CONSULTATION WITH STATE AGENCIES, LOCAL GOVERNMENTS, AND TRIBAL GOVERNMENTS

Is this transfer application for a change in point of diversion in response to an emergency?

# 🗆 Yes 🛛 No

Has the district conferred with the Oregon Department of Fish and Wildlife, Division of State Lands, and affected local governments (e.g., county, city, municipal corporation), and tribal governments about the proposed point of diversion change?  $\boxtimes$  Yes  $\square$  No The Authorized POD for Certificates 30021, 82490, and 82489 has been replaced by a new point of diversion from Willow Creek near the outskirts of Heppner. From this POD 3.5+/- miles to Lexington a gravity pipeline was installed in the old abandoned Union Pacific Railroad Right-A-Way. This pipeline delivers water under pressure to these water rights. This 4 year old Pipe line is referred as the Heppner to Lexington Pipeline. This pipe line and POD was designed and constructed under supervision of the USDA Natural Resources Conservation Service. We describe this POD and Pipeline in previous file Transfer T-11699 that which was approved. T-11699 approved Transfer change for 12 water rights their POD to the POD of the Heppner to Lexington Pipe Line.

# This Temporary Transfer is identical to the 2020 Transfer T-13508

If "**Yes**", for any of the above, list the agency or government name and the name and phone number of the appropriate contact person:

Agency/ Gov't Name:	Contact Name:	Phone:
Agency/ Gov't Name:	Contact Name:	Phone:
Agency/ Gov't Name:	Contact Name:	Phone:
Agency/ Gov't Name:	Contact Name:	Phone:
Agency/ Gov't Name:	Contact Name:	Phone:

# <u>4. CONSENT FOR A CHANGE IN TYPE OF USE OF A WATER RIGHT TO STORE</u> <u>WATER</u>

Is this transfer application for a change in type of use of a water right to store water?

🗆 Yes 🛛 No

Has the district received written consent to the change from the operator of the reservoir if different than the district, or from the appropriate federal agency if the water right to store water is issued in the name of a federal governmental agency?  $\Box$  Yes  $\Box$  No N/A

If "Yes", for any of the above, label and attach a dated and signed copy of the written consent.

RECEIVED OCT 1 4 2021 OWRD 13847

Last Revised April 2017

# 5. ATTACHMENTS

Check each of the following attachments included with this application. The application will be returned if all required attachments are not included.

<ul> <li>Supplemental Form A –</li> <li>Description of Proposed Change(s) to a Water</li> <li>Right</li> <li>              A <u>separate</u> Supplemental Form A is enclosed for <u>each</u> water              right to be affected by this transfer.      </li> </ul>	Supplemental Water Right Statement A written statement, if applicable, identifying supplemental water rights that will not be transferred, but remain unexercised at the authorized place of use during the irrigation season. N/A					
<ul> <li>Map</li> <li>⊠ Temporary Transfer <ul> <li>A map meeting the requirements of OAR 690-385-3300</li> <li>must be included but need not be prepared by a Certified</li> <li>Water Right Examiner.</li> </ul> </li> <li>Consent to Transfer <ul> <li>A copy of the written consent, if applicable, for a change in type of use of a water right to store water. N/A</li> </ul> </li> </ul>	<ul> <li>Water Well Reports/Well Logs:</li> <li>□ The application is for a change from surface water to ground water and copies of all water well reports are attached. N/A</li> <li>□ Water well reports are not available and attached is a description of construction details including well depth, static water level, and information necessary to establish the ground water body developed or proposed to be developed. N/A</li> <li>□ The application is for a surface water transfer and water well reports are not required. Both Ground Water and Surface Water Rights being relocated, No POA is being relocated</li> <li>Fees:</li> <li>□ Amount enclosed: \$<u>3150.00</u></li> <li>See the Department's Fee Schedule at www.wrd.state.or.us or call (503) 986-0900.</li> </ul>					

# 6. SIGNATURES

### The district certifies the following:

7

- (1) The water right(s) proposed for transfer is a water right(s) subject to transfer and has not been forfeited for nonuse under ORS 540.610;
- (2) Each user affected by the proposed transfer has provided written authorization for the transfer and such authorization is on file with the district; and
- (3) The district has notified each affected user that the Department may condition or reject the transfer at any time to the extent necessary too avoid injury to an existing water right, and that the use of water on lands from which the water right is transferred (authorized place of use) and at the proposed place of use during the same irrigation season or calendar year may subject both the user and district to civil penalties.

On behalf of the district, I affirm that the information contained in this application is true and accurate.

District Manager signature	name (print)	date	RECEIVE
			OCT 1 4 202
Authorized District Representative signature	name (print)	date	OWRD
Before submitting	your application to the Depar	tment, be sure you have:	
<ul><li>Answered each question completely.</li><li>Included all the required attachments.</li></ul>			, "
Included a check payable to the Oregon	Water Resources Department for the	he appropriate amount.	

**District Temporary Water Right Transfer Application** 



**Supplemental Form A** 

# **DESCRIPTION OF PROPOSED CHANGE(S) TO A WATER RIGHT**

List only <u>one</u> water right per page. A <u>separate Supplemental Form A</u> must be completed for <u>each</u> certificate, permit, decree, or other right involved in the proposed transfer.

Attach additional copies of Supplemental Form A as needed to describe other certificates, permits, decrees or other rights involved in this transfer.

Certificate Number or other identifying number: <u>82489</u>

# 1. TYPE OF CHANGE(S) PROPOSED

### (Check all that apply.)

Point of Diversion or Appropriation	Place of Use	Character of Use
<ul> <li>Change to facilitate a change in Place of Use (The old point of diversion or appropriation will <u>not</u> be used for the portion of the water right affected by the transfer.)</li> <li>Surface Water to Ground Water (A new point of appropriation will be used instead of the old point of diversion. The old point of diversion will <u>not</u> be used.)</li> <li>Change in Point of Diversion in Response to an Emergency</li> </ul>	<ul> <li><u>All</u> of the right will be exercised at a different location than currently authorized (Use of water at the current location will be discontinued.)</li> <li>Only a portion of the right will be exercised at a different location than currently authorized (Use of water at the current location will be discontinued.)</li> </ul>	<ul> <li>Proposed new use:</li> <li>Change a water right to Store Water</li> <li>Diminish an irrigation water right (primary) to a supplemental water right</li> </ul>

# RECEIVED

OCT 1 4 2021

13847

# owrd

District Temporary Transfer Application Supplemental Form A Last Revised August 2009

ΞΞ

# 2. CURRENT WATER RIGHT INFORMATION

Water Right Subject to Transfer (check and complete one of the following):

Certificated Right	<u>82489</u>	T-9942	
	Certificate Number	Permit Number or Decree Name	
Adjudicated,			
Non-certificated Right	Name of Decree	Page Number	
Permit for which Proof has	-		
been Approved	Permit Number	Date Claim of Beneficial Use Submitted	
Transferred Right for which	-		
Proof has been Filed	Previous Transfer Number	Date Claim of Beneficial Use Submitted	

- Name on Permit, Certificate, or Decree: Jane Penland
- County: Morrow
- Authorized Use(s) to be Affected by Transfer: Irrigation
- Priority Date(s): <u>1875</u>

If there are **multiple Priority Dates** identified on the water right, any information provided on **pages 3 through 6** of this form **must identify** which priority date is associated with each of the authorized and proposed points of diversion or appropriation and places of use.

Source(s) of Water to be Affected by Transfer: <u>Willow Creek</u>

### Tributary to: Columbia River

If there are **multiple Sources** listed on the water right, any information provided on **pages 3 through 6** of this form **must identify** which source is associated with each of the authorized and proposed points of diversion or appropriation and places of use.

### For applications proposing a Change in Place of Use or Character of Use:

• Are there **Other Water Rights**, Permits or Ground Water Registrations associated with this land?

☑ Yes □ No □ N/A – No Change in Place of Use or Character of Use

If "Yes", what are the Permit, Registration or Certificate Numbers? <u>Permits S-54980, &</u> <u>G-15586</u>

Pursuant to ORS 540.510, <u>any "layered" water use or a right that is supplemental to a</u> <u>primary right proposed for transfer</u> **must be included in the transfer or be cancelled**, except as provided in OAR 690-380-2240(5).

RECEIVED

OCT 1 4 2021

OWRD

13847 Page 2 of 58

Last Revised August 2009

- ----

ż Certificate Number or other identifying number: 82489

The following information must be provided only for those points of diversion or appropriation that are involved in the transfer (i.e., list only the portion of the water right you propose to transfer.) Attach additional pages as necessary.

> A Point of Diversion (POD) describes the location of diversion from a surface water source. A Point of Appropriation (POA) describes the location of appropriation from a ground water source or well.

If a point of diversion or appropriation is not numbered on the decree or water right certificate or permit, assign it a unique number in the following table (e.g. POD #1 or POA(well) #1). Use the number to refer to the point of diversion or appropriation serving the place of use described in Table I (Authorized Place of Use) and Table II (Proposed Place of Use).

#### Location of Existing Authorized Point(s) of Diversion or Appropriation to be Changed:

(i.e., the allowed point(s) of diversion or appropriation listed on the water right that will be affected by the proposed transfer, the "OFF or FROM" point(s) of diversion or appropriation)

Government lot(GOV"T LOT) and donation land claim numbers (DLC) must be included in the table below only if the information is reflected on the existing water right.

IF POA, OWRD WELL LOG ID NO. (OR WELL ID TAG NO. L)	POD# or POA#	TWP	RNG	SEC	QQ	DLC	GOV'T LOT	MEASURED DISTANCES
	POD#1	15	25 E	34	N ½ SE		TL 4500	
[junal							·	
<u>ය</u> ල								
~~~~~~~~~~~~~~~~~~~~~~~~~~~~~~~~~~~~~~~								

11

RECEIVED

OCT 1 4 2021

Last Revised August 2009

OWRD

District Temporary Transfer Application Supplemental Form A

Page 3 of 58

• Certificate Number or other identifying number: <u>82489</u>

Does the water right being transferred involve a ground water source(s)?

If "Yes", for each authorized point of appropriation (well) involved, you must either:

A. Supply a copy of the well log(s) for <u>each</u> point of appropriation that is clearly labeled and associated with the corresponding well in the table above and on the accompanying application map. (NOTE: You may search for well logs on the Department's web page at: <u>http://www.wrd.state.or.us</u>)

<u>or</u>

B. If a well log is <u>not</u> available, you must describe the construction of the authorized point of appropriation by completing the table below. Attach additional copies as necessary.

#### Construction of Existing Authorized Point(s) of Appropriation – (Only needed if <u>no</u> well log is available.) Wells in this listing must be clearly tied to corresponding well location(s) described in the table above and shown on the accompanying application map.

OWRD WELL NO AS IDENTIFIED IN TABLE ABOVE	DIAMETER	TYPE AND SIZE OF CASING	NO. OF FEET OF CASING	INTERVALS CASING IS PERFORATED (IN FEET)	SEAL DEPTH	EST. DEPTH TO WATER	EST DEPTH TO WATER BEARING STRATUM	TYPE OF ACCESS PORT OR MEASURING DEVICE	TOTAL WELL DEPTH
N/A									
<b>}</b>									
<b>69</b> 69									
<b>*</b>									

11

- 周

District Temporary Transfer Application Supplemental Form A Page 4 of 58

Last Revised August 2009

RECEIVED

OCT 1 4 2021

Certificate Number or other identifying number: <u>82489</u>

The following information must be provided <u>only</u> for those places of use that are involved in the transfer (i.e., <u>list only the portion of the water right</u> <u>you propose to transfer</u>.) Attach additional pages as necessary.

Location of Existing Authorized Place of Use to be Affected:

(i.e., the allowed lands listed on the water right that will be affected by the proposed transfer, the "OFF or FROM" lands)

Government lot and donation land claim numbers must be included in the tables below **only** if the information is reflected on the existing water right.

	승규는 일상					<b>FABLE</b>	I. – AU	THORIZ	ZED PLACE	OF USE		
POD#	LEGAL DESCRI		LEGAL DESCRIPTION									
or POA#	PRIORITY DATE	USE	TWP	RNG	SEC	QQ	DLC	GOV'T LOT	TAX LOT	ACRES	USER NAME	DINN
					Ple	ase refer	to Table	e #4 below				
											· · · · · · · · · · · · · · · · · · ·	
	·····										· · · · · ·	
	·.· · · · · ·											
						-						
									· · · · · · · · ·			
- 												
00 4												a
~3		<u> </u>	<u> </u>		I		<u> </u>	L	TOTAL:			-

RECEIVED

OCT 1 4 2021

District Temporary Transfer Application Supplemental Form A Page 5 of 58

Last Revised August 2009

• Certificate Number or other identifying number: <u>82489</u>

#### **3. PROPOSED CHANGES TO THE WATER RIGHT**

Describe proposed changes to the water right involving point(s) of diversion and/or appropriation necessary to facilitate a change in place of use. Measured distances described below should accurately correspond to the points shown on the accompanying application map. Attach additional pages as necessary.

Location of Proposed Point(s) of Diversion or Appropriation: (i.e., the "ON or TO" point(s) of diversion or appropriation)

(NOTE: Complete this table only if a Change in Point of Diversion or Appropriation is being proposed to facilitate a Change in Place of Use.)

	IF POA, OWRD WELL LOG ID NO. (OR WELL ID TAG NO. L)	POD# or POA#	TWP	RNG	SEC	QQ	DLC	GOV'T LOT	MEASURED DISTANCES
		Heppner- Lexington Pipeline	2 S	26 E	27	NW NW		TL 601	1120 ft S & 1820 ft E from NW Corner Section 27
-									
89 00									
4									
- 14 - 14									

REC	CEIVED
OCT	1 4 2021

District Temporary Transfer Application Supplemental Form A Page 6 of 58

Last Revised August 2009

Certificate Number or other identifying number: <u>82489</u>

If there are proposed point(s) of appropriation (wells) listed in the table above, are the well(s) already constructed?

 $\Box$  Yes  $\Box$  No  $\boxtimes$  N/A – No proposed well(s) listed above.

If "Yes", attach and clearly label the corresponding well log(s) for <u>each</u> proposed well, or if well log(s) are <u>not</u> available, describe the construction of the well(s) using the table below. (<u>NOTE</u>: You may search for well logs on the Department's web page at: <u>http://www.wrd.state.or.us</u>)

If "No", describe the anticipated construction for the proposed well(s) in the following table:

Construction of Proposed Point(s) of Appropriation or Well(s)

Wells in this listing must be clearly tied to corresponding well location(s) described in the table above and shown on the accompanying application map.

OWRD WELL NO. AS IDENTIFIED IN TABLE ABOVE	DIAMETER	TYPE AND SIZE OF CASING	NO. OF FEET OF CASING	PERFORATED (IN FEET)	SEAL DEPTH	EST. DEPTH TO WATER	EST. DEPTH TO WATER BEARING STRATUM	TYPE OF ACCESS PORT OR MEASURING DEVICE	TOTAL WELL DEPTH
N/A									
,									
69									



District Temporary Transfer Application Supplemental Form A

Page 7 of 58

Last Revised August 2009

RECEIVED

OCT 1 4 2021

Certificate Number or other identifying number: <u>82489</u>

Describe proposed changes to the water right involving place of use. Information described below should accurately correspond to the proposed place of use shown on the accompanying application map. Attach additional pages as necessary.

						TABL	E <b>II. – I</b>	PROPOS	ED PLACE	OF USE		
					LI	EGAL DI	SCRIPT	ION		and a second		
POD# or POA#	PRIORITY DATE	USE	TWP	RNG	SEC	QQ	DLC	ION GOV'T LOT	TAX LOT	ACRES	USER NAME	DINN
		ļ		<u> </u>	L	Pleas	e refer to	o Table #4	Below			-
									-			
							-					
								· · · · ·				
				<u> </u>					· · · · ·	· · · · · · · · · · · · · · · · · · ·		
												• .
	·· ·										· · · · · · · · · · · · · · · · · · ·	· · · · · · · · · · · · · · · · · · ·
												• • • • • • • • • • • • • • • • • • •
	<u>.                                    </u>											•
(and												
- <b>0</b> 9												
Z												
•									TOTAL:			

Location of Proposed Place of Use: (i.e., the "ON or TO" lands)

Remarks: \_\_\_\_\_

1 1

District Temporary Transfer Application Supplemental Form A

Page 8 of 58

Last Revised August 2009

RECEIVED

OCT 1 4 2021

Please use and attach additional pages of Table 4 as needed.

Do you have questions about how to fill-out the tables?

#### Table 4. Description of Changes to Water Right Certificate #82489

List the change proposed for the acreage in each 1/4 1/4. If more than one change is proposed, specify the acreage associated with each change.

										' or "off" lan														on" lands		
	Th	e lis		-							POSED CHA		Proposed Changes (see			The	lis	ting	as it v	would		ar AF ire ma		ROPOSI	ED CHANGE	is
T	wp	Rn		:		<u>1/4</u>	Tax	Gvt Lot or DLC		Type of USE listed on Certificate	POD(a) or	Priority Date	"CODES"	T	wp	Rn	(-1)	Sec	1/4	1/4	Tax Lot	Gvt	Acres	New Type of USE	POD(s)/ POA(s) to be used (from Table 1)	Priority Date
1	s	25	E	34	NE	NE	4500		8.5	Irr	N ½ NE	1875	POU/POD	2	s	25	E	3	sw	NE	700		9.5	Irr	Heppner- Lexington Pipeline	1875
1	s	25	E	34	NW	NE	4500		1.0	Irr	N ½ NE	1875	POU/POD													
																				-						
									-																	
Γ																										
Γ																										
					ب	1											-									-
				·		ГОТА	L ACF	RES:	9.5											ΓΟΤΑ	L ACI	ES:	9.5			•

~

i) 円

RECEIVED

OCT 1 4 2021

District Temporary Transfer Application Supplemental Form A Page 9 of 58

Last Revised August 2009

RECEIVED



**District Temporary Water Right Transfer Application** 

OCT 1 4 2021

OWRD

# **Supplemental Form A**

# **DESCRIPTION OF PROPOSED CHANGE(S) TO A WATER RIGHT**

List only one water right per page. A separate Supplemental Form A must be completed for each certificate, permit, decree, or other right involved in the proposed transfer.

Attach additional copies of Supplemental Form A as needed to describe other certificates, permits, decrees or other rights involved in this transfer.

Certificate Number or other identifying number: 30021 1

# 1. TYPE OF CHANGE(S) PROPOSED

(Check all that apply.)

Point of Diversion or Appropriation	Place of Use	Character of Use
<ul> <li>Change to facilitate a change in Place of Use (The old point of diversion or appropriation will <u>not</u> be used for the portion of the water right affected by the transfer.)</li> <li>Surface Water to Ground Water (A new point of appropriation will be used instead of the old point of diversion. The old point of diversion will <u>not</u> be used.)</li> <li>Change in Point of Diversion in Response to an Emergency</li> </ul>	<ul> <li><u>All</u> of the right will be exercised at a different location than currently authorized (Use of water at the current location will be discontinued.)</li> <li>Only a portion of the right will be exercised at a different location than currently authorized (Use of water at the current location will be discontinued.)</li> </ul>	<ul> <li>Proposed new use:</li> <li>Change a water right to Store Water</li> <li>Diminish an irrigation water right (primary) to a supplemental water right</li> </ul>

-

# RECEIVED

# 2. CURRENT WATER RIGHT INFORMATION

OCT 1 4 2021

Water Right Subject to Transfer (check and complete <u>one</u> of the following):

	Certificated Right	30021	20861 OWRD	
		Certificate Number	Permit Number or Decree Name	
[]	Adjudicated,			
	Non-certificated Right	Name of Decree	Page Number	
	Permit for which Proof has been	-		
	Approved	Permit Number	Date Claim of Beneficial Use Submitted	
[]	Transferred Right for which Proof	-		
	has been Filed	Previous Transfer Number	Date Claim of Beneficial Use Submitted	

- Name on Permit, Certificate, or Decree: <u>Newt O'Harra</u>
- County: <u>Morrow</u>
- Authorized Use(s) to be Affected by Transfer: Irrigation
- Priority Date(s): November 9, 1951

If there are **multiple Priority Dates** identified on the water right, any information provided on **pages 3** through 6 of this form must identify which priority date is associated with each of the authorized and proposed points of diversion or appropriation and places of use.

Source(s) of Water to be Affected by Transfer: Willow Creek

# Tributary to: Columbia River

If there are **multiple Sources** listed on the water right, any information provided on **pages 3 through 6** of this form **must identify** which source is associated with each of the authorized and proposed points of diversion or appropriation and places of use.

# For applications proposing a Change in Place of Use or Character of Use:

• Are there **Other Water Rights**, Permits or Ground Water Registrations associated with this land?

 $\boxtimes$  Yes  $\square$  No  $\square$  N/A – No Change in Place of Use or Character of Use

If "Yes", what are the Permit, Registration or Certificate Numbers? <u>Permits S-54980, & G-15586 Cert</u> <u>C-94969</u>

Pursuant to ORS 540.510, <u>any "layered" water use or a right that is supplemental to a primary right</u> <u>proposed for transfer</u> **must be included in the transfer or be cancelled**, except as provided in OAR 690-380-2240(5).

13847

Last Revised August 2009

• Certificate Number or other identifying number: 30021

The following information **must be provided** <u>only</u> for those points of diversion or appropriation that **are involved in the transfer** (i.e., <u>list only the portion of the water right you propose to transfer</u>.) Attach additional pages as necessary.

> A Point of Diversion (POD) describes the location of diversion from a surface water source. A Point of Appropriation (POA) describes the location of appropriation from a ground water source or well.

If a point of diversion or appropriation is not numbered on the decree or water right certificate or permit, assign it a unique number in the following table (e.g. POD #1 or POA(well) #1). Use the number to refer to the point of diversion or appropriation serving the place of use described in Table I (Authorized Place of Use) and Table II (Proposed Place of Use).

#### Location of Existing Authorized Point(s) of Diversion or Appropriation to be Changed:

(i.e., the allowed point(s) of diversion or appropriation listed on the water right that will be affected by the proposed transfer, the "OFF or FROM" point(s) of diversion or appropriation) Government lot(GOV"T LOT) and donation land claim numbers (DLC) must be included in the table below **only** if the information is reflected on the existing water right.

IF POA, OWRD WELL LOG ID NO. (OR WELL ID TAG NO. L)	POD# or POA#	TWP	RNG	SEC	QQ	DLC	GOV'T LÕT	MEASURED DISTANCES
	#1	1 S	25 E	35	NE	SE	TL4500	1540 ft North & 2100 ft East from the S ¼ Corner Section 35
								· · · · · · · · · · · · · · · · · · ·
للسز				1				
<del>63</del>								
ço				1				
2 2		L						· · · · · · · · · · · · · · · · · · ·

RECEIVED id E OCT 1 4 2021 District Temporary Transfer Application Page 12 of 58 Last Revised August 2009 Supplemental Form A OWRD

• Certificate Number or other identifying number: <u>30021</u>

The following information **must be provided** <u>only</u> for those points of diversion or appropriation that **are involved in the transfer** (i.e., <u>list only the portion of the water right you propose to transfer</u>.) Attach additional pages as necessary.

> A Point of Diversion (POD) describes the location of diversion from a surface water source. A Point of Appropriation (POA) describes the location of appropriation from a ground water source or well.

If a point of diversion or appropriation is not numbered on the decree or water right certificate or permit, assign it a unique number in the following table (e.g. POD #1 or POA(well) #1). Use the number to refer to the point of diversion or appropriation serving the place of use described in Table I (Authorized Place of Use) and Table II (Proposed Place of Use).

#### Location of Existing Authorized Point(s) of Diversion or Appropriation to be Changed: (i.e., the allowed point(s) of diversion or appropriation listed on the water right that will be affected by the proposed transfer, the "OFF or FROM" point(s) of diversion or appropriation)

Government lot(GOV"T LOT) and donation land claim numbers (DLC) must be included in the table below only if the information is reflected on the existing water right.

IF POA, OWRD WELL LOG ID NO. (OR WELL ID TAG NO. L)	POD# or POA#	TWP	RNG	SEC	QQ	DLC	GOV'T LOT	MEASURED DISTANCES
	POD#1	15	25 E	35	NE SE		TL 4500	1540 ft N+2100 ft E from 51/4 Cor Sec 35.
نحز دی								

RECEIVED

OCT 1 4 2021

District Temporary Transfer Application Supplemental Form A

i4

Page 12 of 58

Last Revised August 2009

Certificate Number or other identifying number: <u>30021</u>

Does the water right being transferred involve a ground water source(s)?

 $\Box$  Yes  $\Box$  No (Surface water source only.)

If "Yes", for <u>each</u> authorized point of appropriation (well) involved, you must either:

A. Supply a copy of the well log(s) for <u>each</u> point of appropriation that is **clearly labeled** and associated with the corresponding well in the table above and on the accompanying application map. (<u>NOTE</u>: You may search for well logs on the Department's web page at: <u>http://www.wrd.state.or.us</u>)

<u>or</u>

*B.* If a well log is <u>not</u> available, you must describe the construction of the authorized point of appropriation by completing the table below. Attach additional copies as necessary.

Construction of Existing Authorized Point(s) of Appropriation – (Only needed if <u>no</u> well log is available.) Wells in this listing must be clearly tied to corresponding well location(s) described in the table above and shown on the accompanying application map.

OWRD WELL NO AS IDENTIFIED IN TABLE ABOVE	DIAMETER	TYPE AND SIZE OF CASING	NO. OF FEET OF CASING	INTERVALS CASING IS PERFORATED (IN FEET)	SEAL DEPTH	ÉST: DEPTH FO WATER	EST. DEPTH TO WATER BEARING STRATUM	TYPE OF ACCESS PORT OR MEASURING DEVICE	TOTAL WELL DEPTH
N/A									
њ. Со									
00  A		 							

-

11

RECEIVED

OCT 1 4 2021

District Temporary Transfer Application Supplemental Form A

Page 13 of 58

Last Revised August 2009

• Certificate Number or other identifying number: <u>30021</u>

The following information must be provided <u>only</u> for those places of use that are involved in the transfer (i.e., <u>list only the portion of the water right</u> <u>you propose to transfer</u>.) Attach additional pages as necessary.

**Location of Existing Authorized Place of Use to be Affected:** (i.e., the allowed lands listed on the water right that will be affected by the proposed transfer, the "OFF or FROM" lands)

(i.e., the attorned tands tisted on the water right that will be affected by the proposed hansfer, the OTT of Thomas tands)

Government lot and donation land claim numbers must be included in the tables below **only** if the information is reflected on the existing water right.

		2				<b>FABLE</b>	L – AU	THORIZ	ZED PLAC	CE OF USE					
POD#		· : * `	· . · ·		L	EGAL DE	SCRIPT	TION							
or POA#	PRIORITY DATE	USE	TWP	RNG	SEC	QQ	DLC	GOV'T LOT	TAX LOT	ACRES	USI	RNAME	DINN		
1011					U.L.C	<u></u>				///////////////////////////////////////	<u></u>		Ī		
		1													
	· · · ·	<u>+</u>		<u> </u>	Plea	ase refer	to Table	e #4 below	,						
					H.								+		
		1										<u> </u>			
	· · · · ·														
60															
¢0								_							
4															
	<i>e</i> '											-			
		<u> </u>		L									ļ		
<u>i</u> .,		1										· · · · · · · · · · · · · · · · · · ·			
1						L <u></u>						•••			
									TOTAL						

RECEIVED

District Temporary Transfer Application Supplemental Form A Page 14 of 58

Last Revised August 2009

OCT 1 4 2021

. Certificate Number or other identifying number: 30021

#### **3. PROPOSED CHANGES TO THE WATER RIGHT**

Describe proposed changes to the water right involving point(s) of diversion and/or appropriation necessary to facilitate a change in place of use. Measured distances described below should accurately correspond to the points shown on the accompanying application map. Attach additional pages as necessary.

# Location of Proposed Point(s) of Diversion or Appropriation: (i.e., the "ON or TO" point(s) of diversion or appropriation)

(NOTE: Complete this table only if a Change in Point of Diversion or Appropriation is being proposed to facilitate a Change in Place of Use.)

IF POA, OWRD WELL LOG ID NO. (OR WELL ID TAG NO. L)	POD# or POA#	TWP	RNG	SEC	QQ	DLC	GOV'T LOT	MEASURED DISTANCES
	Heppner- Lexington Pipeline	2 S	26 E	27	NW NW		TL 601	1120 ft S & 1820 ft E from NW Corner Section 27
69				<u> </u>				
4								

е 41

District Temporary Transfer Application Supplemental Form A

Page 15 of 58

Last Revised August 2009

RECEIVED

OCT 1 4 2021

• Certificate Number or other identifying number: <u>30021</u>

If there are proposed point(s) of appropriation (wells) listed in the table above, are the well(s) already constructed?

 $\Box$  Yes  $\Box$  No  $\boxtimes$  N/A – No proposed well(s) listed above.

If "Yes", attach and clearly label the corresponding well log(s) for <u>each</u> proposed well, or if well log(s) are <u>not</u> available, describe the construction of the well(s) using the table below. (NOTE: You may search for well logs on the Department's web page at: <u>http://www.wrd.state.or.us</u>)

If "No", describe the anticipated construction for the proposed well(s) in the following table:

Construction of Proposed Point(s) of Appropriation or Well(s)

Wells in this listing must be clearly tied to corresponding well location(s) described in the table above and shown on the accompanying application map.

OWRD WELL NO AS IDENTIFIED IN TABLE ABOVE	DIAMETER	TYPE AND SIZE OF CASING	NO. OF FEET OF CASING	INTERVALS CASING IS PERFORATED (IN FEET)	SEAL DEPTH	EST. DEPTH TO WATER	EST. DEPTH TO WATER BEARING STRATUM	TYPE OF ACCESS PORT OR MEASURING DEVICE	TOTAL WELL DEPTH
N/A									
		<u></u>		· · · · · · · · · · · · · · · · · · ·			<u> </u>		
		· · · ·							
		<u> </u>					- <u></u>		

District Temporary Transfer Application Supplemental Form A

Page 16 of 58

Last Revised August 2009

RECEIVED

OCT 1 4 2021

• Certificate Number or other identifying number: <u>30021</u>

Describe proposed changes to the water right involving place of use. Information described below should accurately correspond to the proposed place of use shown on the accompanying application map. Attach additional pages as necessary.

TABLE II. – PROPOSED PLACE OF USE         POD# or PRIORITY POA#       USE       TWP       RNG       SEC       QQ       DLC       GOV'F LOT       TAX LOT       ACRES       USER NAME         Image:	
TOA# DATE USE TWP RNG SEC QQ DLC LOT TAX LOT ACKES USER NAME	
Image: Second secon	DINN
Please refer to Table #4 Below	
Image: Sector of the sector	
Image: Section of the section of th	
TOTAL:	

Location of Proposed Place of Use: (i.e., the "ON or TO" lands)

Remarks: \_\_\_\_\_

RECEIVED

OCT 1 4 2021

District Temporary Transfer Application Supplemental Form A

Page 17 of 58

Last Revised August 2009

Please use and attach additional pages of Table 4 as needed.

Do you have questions about how to fill-out the tables?

 Table 4. Description of Changes to Water Right Certificate # <u>30021</u>

 List the change proposed for the acreage in each <sup>1</sup>/<sub>4</sub> <sup>1</sup>/<sub>4</sub>. If more than one change is proposed, specify the acreage associated with each change.

	ть	a 1i	atin	a tha						' or "off" lar	ids) POSED CHA	ANCES					. 1:							on" lands		
	111	сп		-							ll be changed.		Proposed Changes (see			In	e ng	sting	as it v	would		ar Ar ire ma		KUPUSI	ED CHANGE	20
5	wp	R	ng	Sec			Tax Lot		Acres	Type of USE listed on Certificate	(DOD(a) and	Priority Date	"CODES" from previous page)	Tν	γp	Rı	ng	Sec	¥/4	1/4	Tax Lot	Gvt Lot or DLC	Acres	New Type of USE	POD(s)/ POA(s) to be used (from Table 1)	Priority Date
1	s	25	5 E	35	NW	NW	4500		1.4	Irr	#1	11-9- 1951	POU/POD	2	S	25	E	3	NW	NE	700		28.6	Irr	Heppner- Lexington Pipeline	11-9- 1951
1	S	25	E	35	sw	NW	4500		5.1	Irr	#1	11-9- 1951	POU/POD	2	S	25	E	3	sw	NE	700		5.3	Irr	Heppner- Lexington Pipeline	11-9- 1951
1	S	25	E	35	SE	NW	4500		11.6	Irr	#1	11-9- 1951						-								
1	S	25	E	35	sw	NE	4500		2.8	Irr	#1	11-9- 1951														
1	S	25	E	35	NW	SE	4500		9.8	Irr	#1	11-9- 1951														
1	S	25	E	35	NE	SE	4500		3.2	Irr	#1	11-9- 1951												-		
					<b>}</b>																					
					ر هی ص	OTA	L ACR	ES:	33.9										7	ΓΟΤΑ	L ACE	RES:	33.9			

ŝ -

 $\pm 1$ 

RECEIVED

OCT 1 4 2021

District Temporary Transfer Application Supplemental Form A

Page 18 of 58

Last Revised August 2009

# RECEIVED

OCT 1 4 2021

# District Temporary Water Right Transfer Application Supplemental Form A

OWRD

# **DESCRIPTION OF PROPOSED CHANGE(S) TO A WATER RIGHT**

List only <u>one</u> water right per page. A <u>separate Supplemental Form A</u> must be completed for <u>each</u> certificate, permit, decree, or other right involved in the proposed transfer.

Attach additional copies of Supplemental Form A as needed to describe other certificates, permits, decrees or other rights involved in this transfer.

Certificate Number or other identifying number: <u>94969</u>

# 1. TYPE OF CHANGE(S) PROPOSED

Point of Diversion or Appropriation	Place of Use	Character of Use
<ul> <li>Change to facilitate a change in Place of Use (The old point of diversion or appropriation will <u>not</u> be used for the portion of the water right affected by the transfer.)</li> <li>Surface Water to Ground Water (A new point of appropriation will be used instead of the old point of diversion. The old point of diversion will <u>not</u> be used.)</li> <li>Change in Point of Diversion in Response to an Emergency</li> </ul>	<ul> <li>□ <u>All</u> of the right will be exercised at a different location than currently authorized (Use of water at the current location will be discontinued.)</li> <li>⊠ Only a <u>portion</u> of the right will be exercised at a different location than currently authorized (Use of water at the current location will be discontinued.)</li> </ul>	<ul> <li>Proposed new use:</li> <li>Change a water right to Store Water</li> <li>Diminish an irrigation water right (primary) to a supplemental water right</li> </ul>

(Check all that apply.)



# RECEIVED

OCT 1 4 2021

# 2. CURRENT WATER RIGHT INFORMATION

Water Right Subject to Transfer (check and complete one of the following):

			8 N A
$\boxtimes$	Certificated Right	94969 Remaining	T-12605-rr-82491
	Continuated Right	Certificate Number	Permit Number or Decree Name
П	Adjudicated,		
	Non-certificated Right	Name of Decree	Page Number
	Permit for which Proof has	-	
	been Approved	Permit Number	Date Claim of Beneficial Use Submitted
	Transferred Right for which	-	
L]	Proof has been Filed	Previous Transfer Number	Date Claim of Beneficial Use Submitted

- Name on Permit, Certificate, or Decree: <u>Elmer E. Padberg</u>
- County: <u>Morrow</u>
- Authorized Use(s) to be Affected by Transfer: Irrigation
- Priority Date(s): <u>Oct. 1, 1973</u>

If there are **multiple Priority Dates** identified on the water right, any information provided on **pages 3 through 6** of this form **must identify** which priority date is associated with each of the authorized and proposed points of diversion or appropriation and places of use.

Source(s) of Water to be Affected by Transfer: <u>Padberg Well within Willow Creek Basin</u>

Tributary to:

If there are **multiple Sources** listed on the water right, any information provided on **pages 3 through 6** of this form **must identify** which source is associated with each of the authorized and proposed points of diversion or appropriation and places of use.

# For applications proposing a Change in Place of Use or Character of Use:

• Are there **Other Water Rights**, Permits or Ground Water Registrations associated with this land?

 $\boxtimes$  Yes  $\square$  No  $\square$  N/A – No Change in Place of Use or Character of Use

If "Yes", what are the Permit, Registration or Certificate Numbers? <u>C-30021 C-94967 S-54980 G-15586</u>

Pursuant to ORS 540.510, <u>any "layered" water use or a right that is supplemental to a</u> <u>primary right proposed for transfer</u> **must be included in the transfer or be cancelled**, except as provided in OAR 690-380-2240(5).

13847

Certificate Number or other identifying number: <u>94969</u>

The following information **must be provided** <u>only</u> for those points of diversion or appropriation that are involved in the transfer (i.e., <u>list only the portion of the water right you propose to transfer</u>.) Attach additional pages as necessary.

A Point of Diversion (POD) describes the location of diversion from a surface water source. A Point of Appropriation (POA) describes the location of appropriation from a ground water source or well.

If a point of diversion or appropriation is not numbered on the decree or water right certificate or permit, assign it a unique number in the following table (e.g. POD #1 or POA(well) #1). Use the number to refer to the point of diversion or appropriation serving the place of use described in Table I (Authorized Place of Use) and Table II (Proposed Place of Use).

#### Location of Existing Authorized Point(s) of Diversion or Appropriation to be Changed: (i.e., the allowed point(s) of diversion or appropriation listed on the water right that will be affected by the proposed transfer, the "OFF or FROM" point(s) of diversion or appropriation)

Government lot(GOV"T LOT) and donation land claim numbers (DLC) must be included in the table below only if the information is reflected on the existing water right.

IF POA, OWRD WELL LOG ID NO, (OR WELL ID TAG NO, L)	POD# or POA#	TWP	RNG	SEC	QQ	DLC	GOV'T LOT	MEASURED DISTANCES
	Well #1	1 S	25 E	35	NW SE		TL 4500	1810 ft North and 1680 ft West from the SE Corner, Section 25
fered .								
టు — <del>ర</del> ా								
₩ A								

11

District Temporary Transfer Application Supplemental Form A Page 21 of 58

Last Revised August 2009

RECEIVED 0CT 1 4 2021

Certificate Number or other identifying number: <u>94969</u>

- Does the water right being transferred involve a ground water source(s)?
  - $\boxtimes$  Yes  $\square$  No (Surface water source only.)
  - If "Yes", for <u>each</u> authorized point of appropriation (well) involved, you must either:
  - A. Supply a copy of the well log(s) for <u>each</u> point of appropriation that is clearly labeled and associated with the corresponding well in the table above and on the accompanying application map. (<u>NOTE</u>: You may search for well logs on the Department's web page at: <u>http://www.wrd.state.or.us</u>)

<u>or</u>

*B.* If a well log is <u>not</u> available, you must describe the construction of the authorized point of appropriation by completing the table below. Attach additional copies as necessary.

#### Construction of Existing Authorized Point(s) of Appropriation - (Only needed if <u>no</u> well log is available.)

Wells in this listing must be clearly tied to corresponding well location(s) described in the table above and shown on the accompanying application map.

OWRD WELL NO. AS IDENTIFIED IN TABLE ABOVE	DIAMETER	TYPE AND SIZE OF CASING	NO. OF FEET OF CASING	INTER VALS CASING IS PERFORATED (IN FEET)	SEAL DEPTH	EST. DEPTH TO WATER	EST, DEPTH TO WATER BEARING STRATUM	TYPE OF ACCESS PORT OR MEASURING DEVICE	TOTAL WELL DEPTH
N/A									
فصغ									
ලට ලට									
N.								· · ·	<u></u>
	· · · · ·						· · · · · ·		
ци	l	d	L		I	<u>.                                    </u>	L	RECE	

RECEIVED

OCT 1 4 2021

District Temporary Transfer Application Supplemental Form A Page 22 of 58

Last Revised August 2009

• Certificate Number or other identifying number: <u>94969</u>

The following information must be provided <u>only</u> for those places of use that are involved in the transfer (i.e., <u>list only the portion of the water right</u> <u>you propose to transfer</u>.) Attach additional pages as necessary.

**Location of Existing Authorized Place of Use to be Affected:** (i.e., the allowed lands listed on the water right that will be affected by the proposed transfer, the "OFF or FROM" lands)

(i.e., the allowed lands listed on the water right that will be affected by the proposed transfer, the OFT OFT (OM Tanus)

Government lot and donation land claim numbers must be included in the tables below **only** if the information is reflected on the existing water right.

									LED PLAC	E OF USE		<u> </u>
POD#		Tanja iyo Tanja			L	EGAL DE	SCRIPT	ION				
or POA#	PRIORITY DATE	USE	TWP	RNG	SEC	ହହ	DLC	GOV'T LOT	TAX LOT	ACRES	USER NAME	DINN
					Ple	ase refer	to Table	#4 below	·			
						-						
												1
<b>}−</b> 4												
<del>و</del> ب												
8												
Ŷ												
									TOTAL:			
14												

19 19

RECEIVED

OCT 1 4 2021

District Temporary Transfer Application Supplemental Form A Page 23 of 58

Last Revised August 2009

. Certificate Number or other identifying number: 94969

### **3. PROPOSED CHANGES TO THE WATER RIGHT**

Describe proposed changes to the water right involving point(s) of diversion and/or appropriation necessary to facilitate a change in place of use. Measured distances described below should accurately correspond to the points shown on the accompanying application map. Attach additional pages as necessary.

# Location of Proposed Point(s) of Diversion or Appropriation: (i.e., the "ON or TO" point(s) of diversion or appropriation)

(NOTE: Complete this table only if a Change in Point of Diversion or Appropriation is being proposed to facilitate a Change in Place of Use.)

	IF POA, OWRD WELL LOG ID NO. (OR WELL ID TAG NO. L)	POD# or POA#	TWP	. RNG	SEC	QQ	DLC	GOV T LOT	MEASURED DISTANCES	
-	N/A		<u>,</u>				155			
										-
								;		
-								-		
0										
> ->	ii		L	L	l	I	I	L	······································	
d d										
1									RECE	EIVE

District Temporary Transfer Application Supplemental Form A

Page 24 of 58

Last Revised August 2009

OCT 1 4 2021

• Certificate Number or other identifying number: <u>94969</u>

If there are proposed point(s) of appropriation (wells) listed in the table above, are the well(s) already constructed?

 $\Box$  Yes  $\Box$  No  $\boxtimes$  N/A – No proposed well(s) listed above.

If "Yes", attach and clearly label the corresponding well log(s) for <u>each</u> proposed well, or if well log(s) are <u>not</u> available, describe the construction of the well(s) using the table below. (<u>NOTE:</u> You may search for well logs on the Department's web page at: <u>http://www.wrd.state.or.us</u>)

If "No", describe the anticipated construction for the proposed well(s) in the following table:

Construction of Proposed Point(s) of Appropriation or Well(s)

Wells in this listing must be clearly tied to corresponding well location(s) described in the table above and shown on the accompanying application map.

OWRD WELL NO: AS IDENTIFIED IN TABLE ABOVE	DIAMETER	TYPE AND SIZE OF CASING	NO. OF FEET OF CASING	INTERVALS CASING IS PERFORATED (IN FEET)	SEAL DEPTH	EST. DEPTH TO WATER	EST: DEPTH TO WATER BEARING STRATUM	TYPE OF ACCESS PORT OR MEASURING DEVICE	TOTAL WELL DEPTH
N/A	,								
							· · ·		
				. <u>.</u>					
- Pa									
లి 				·					
47									

1.1

RECEIVED

OCT 1 4 2021

District Temporary Transfer Application Supplemental Form A

Page 25 of 58

Last Revised August 2009

• Certificate Number or other identifying number: <u>94969</u>

Describe proposed changes to the water right involving place of use. Information described below should accurately correspond to the proposed place of use shown on the accompanying application map. Attach additional pages as necessary.

τ.						TABLE	E II. – F	ROPOS	ED PLACE	OF USE			t e Brook
POD#			,			EGAL DE	SCRIPT	ION					
or POA#	PRIORITY DATE	USE	TWP	RNG	SEC	QQ	DLC	GOV'T LOT	TAX LOT	ACRES		USER NAME	DINN
		1											
						- Please	e refer to	o Table #4	Below				
						1			ſ				
											-		
			-										
ಲ			_										
00 A													
2												·····	
								tin the second				· · · · · · · · · · · · · · · · · · ·	
									TOTAL:				

Location of Proposed Place of Use: (i.e., the "ON or TO" lands)

Remarks: \_\_\_\_\_

RECEIVED

District Temporary Transfer Application Supplemental Form A Page 26 of 58

Last Revised August 2009

OCT 1 4 2021

Please use and attach additional pages of Table 4 as needed.

Do you have questions about how to fill-out the tables?

	Ţ	abl	<u>e 4</u>	l. De	escri	otion	of Ch	anges	to Wa	ter Right C	ertificate	<u># 94969</u>														
	The			-	t app	ears o	n the c	ertific	ate BE	or "off" lan FORE PRO right that wil	PÓSED (		Proposed			The	e lis	ting			appea		FER PI	on" lands) ROPOSED	CHANG	ES
Ť	wp	Rnį		Sec	1	1/4	Tax Lot	Gvt Lot or DLC	Acres	Type of USE listed on Certificate	POD(s) or POA(s) (name or number from Table 1)	Priority Date	Changes (see "CODES" from previous page)	Tv	٧þ	Rn	ıg	Sec	1/4	1/4	Tax Lot	Gvt Lot or DLC	Acres	New Type of USE	POD(s)/ POA(s) to be used (from Table 1)	Priority Date
1	s	25	E	34	NW	NE	4500		16.2	Irr	Well #1	09-1-1973	POU	1	s	25	E	34	SE	NE	4500		20.2			09-1-1973
1	s	25	E	34	sw	NE	4500		39.3	Irr	Well #1	09-1-1973	POU	1	s	25	E	34	NE	SE	4500		7.1	Irr	Well #1	09-1-1973
1	s	25	E	34	SE	NE	4500		31.3	Irr	Well #1	09-1-1973	POU	1	s	25	E	34	SE	SE	4500		9.1	Irr	Well #1	09-1-1973
1	s	25	E	34	NE	SE	4500		17.6	Irr	Well #1	09-1-1973	POU	1	s	25	E	35	sw	NW	4500		12.8	Irr	Well #1	09-1-1973
1	s	25	E	34	NW	SE	4500		14.5	Irr	Well #1	09-1-1973	POU	1	s	25	E	35	SE	NW	4500		6.3	Irr	Well #1	09-1-1973
1	s	25	Е	34	SE	SE	4500		9.1	Irr	Well #1	09-1-1973	POU	1	s	25	E	35	NE	sw	4500		37.6	Irr	Well #1	09-1-1973
1	s	25	E	35	sw	NE	4500		0.4	Irr	Well #1	09-1-1973	POU	1	s	25	E	35	NW	sw	4500		23.3	Irr	Well #1	09-1-1973
1	s	25	E	35	NW	NW	4500		0.6	Irr	Well #1	09-1-1973	POU	1	s	25	E	35	sw	sw	4500	-	24.8	Irr	Well #1	09-1-1973
1	s	25	E	35	sw	NW	4500		19.2	Irr	Well #1	09-1-1973	POU	1	s	25	E	35	SE	sw	4500		9.3	Irr	Well #1	09-1-1973
1	s	25	E	35	SE	NW	4500		6.3	Irr	Well #1	09-1-1973	POU	1	s	25	E	35	NE	SE	4500		1.2	Irr	Well #1	09-1-1973
1	s	25	E	35	NE	sw	4500		37.3	Irr	Well #1	09-1-1973	POU	1	s	25	E	35	NW	SE	4500		12.0	Irr	Well #1	09-1-1973
1	s	25	E	35	NW	sw	4500		30.4	Irr	Well #1	09-1-1973	POU	1	s	25	E	35	sw	SE	4500		40.0	Irr	Well #1	09-1-1973
				, ,	4 5				222.2														203.7			

# RECEIVED

OCT 1 4 2021

District Temporary Transfer Application Supplemental Form A

Page 27 of 58

Last Revised August 2009

1	s	25	E	35	sw	SW	4500		24.8	Irr	Well #1	09-1-1973	POU	1	s	25	E	35	SE	SE	4500		23.5	Irr	Well #1	09-1-1973
1	s	25	E	35	SE	sw	4500		13.5	Irr	Well #1	09-1-1973	POU	2	s	25	E	2	NE	NE	500	1	8.3	Irr	Well #1	09-1-1973
1	s	25	E	35	NE	SE	4500		4.9	Irr	Well #1	09-1-1973	POU	2	s	25	E	2	NW	NE	500	2	27.0	Irr	Well #1	09-1-1973
1	s	25	E	35	NW	SE	4500		20.5	Irr	Well #1	09-1-1973	POU	2	s	25	E	2	sw	NE	500		31.5	Irr	Well #1	09-1-1973
1	s	25	E	35	sw	SE	4500		40.0	Irr	Well #1	09-1-1973	POU	2	s	25	E	2	SE	NE	500		6.3	Irr	Well #1	09-1-1973
1	s	25	E	35	SE	SE	4500		26.8	Irr	Well #1	09-1-1973	POU	2	s	25	E	2	NE	NW	500	3	1.3	Irr	Well #1	09-1-1973
2	s	25	E	2	NE	NE	500	1	12.8	Irr	Well #1	09-1-1973	POU	2	s	25	E	2	NW	NW	500		30.0	Irr	Well #1	09-1-1973
2	s	25	E	2	NW	NE	500	2	28.7	Irr	Well #1	09-1-1973	POU	2	s	25	E	2	sw	NW	500		32.7	Irr	Well #1	09-1-1973
2	s	25	E	2	SW	NE	500		33.9	Irr	Well #1	09-1-1973	POU	2	s	25	E	3	NE	NE	700	1	30.1	Irr	Well #1	09-1-1973
2	s	25	E	2	SE	NE	500		8.3	Irr	Well #1	09-1-1973	POU	2	s	25	E	3	sw	NE	700		16.0	Irr	Well #1	09-1-1973
2	s	25	E	2	NE	NW	500	3	5.3	Irr	Well #1	09-1-1973	POU	2	s	25	E	3	SE	NE	700		31.3	Irr	Well #1	09-1-1973
			1						219.5														238			
			тс	DTA	LAC	RES:			441.7								т	DTA	LAC	RES:			441.7			

13847

District Temporary Transfer Application Supplemental Form A

Page 28 of 58

Last Revised August 2009

.

RECEIVED

OCT 1 4 2021



# District Temporary Water Right Transfer Application Supplemental Form A

# **DESCRIPTION OF PROPOSED CHANGE(S) TO A WATER RIGHT**

*List only <u>one</u> water right per page.* A <u>separate Supplemental Form A</u> must be completed for <u>each</u> certificate, permit, decree, or other right involved in the proposed transfer.

Attach additional copies of Supplemental Form A as needed to describe other certificates, permits, decrees or other rights involved in this transfer.

Certificate Number or other identifying number: <u>94967</u>

# 1. TYPE OF CHANGE(S) PROPOSED

(Check *all* that apply.)

Point of Diversion or Appropriation	Place of Use	Character of Use
<ul> <li>Change to facilitate a change in Place of Use (The old point of diversion or appropriation will <u>not</u> be used for the portion of the water right affected by the transfer.)</li> <li>Surface Water to Ground Water (A new point of appropriation will be used instead of the old point of diversion. The old point of diversion will <u>not</u> be used.)</li> <li>Change in Point of Diversion in Response to an Emergency</li> </ul>	<ul> <li>□ <u>All</u> of the right will be exercised at a different location than currently authorized (Use of water at the current location will be discontinued.)</li> <li>☑ Only a <u>portion</u> of the right will be exercised at a different location than currently authorized (Use of water at the current location will be discontinued.)</li> </ul>	<ul> <li>Proposed new use:</li> <li>Change a water right to Store Water</li> <li>Diminish an irrigation water right (primary) to a supplemental water right</li> </ul>

# 2. CURRENT WATER RIGHT INFORMATION

Water Right Subject to Transfer (check and complete one of the following):

$\boxtimes$	Certificated Right	<u>94967</u>	T-12605-rr-82490
	Certificated Right	Certificate Number	Permit Number or Decree Name
	Adjudicated,		
	Non-certificated Right	Name of Decree	Page Number
	Permit for which Proof has	-	
	been Approved	Permit Number	Date Claim of Beneficial Use Submitted
	Transferred Right for which	-	
	Proof has been Filed	Previous Transfer Number	Date Claim of Beneficial Use Submitted

- Name on Permit, Certificate, or Decree: <u>Elmer E. Padberg</u>
- County: <u>Morrow</u>
- Authorized Use(s) to be Affected by Transfer: <u>Suppemental Irrigation</u>
- Priority Date(s): <u>August 3, 1983</u>

If there are **multiple Priority Dates** identified on the water right, any information provided on **pages 3 through 6** of this form **must identify** which priority date is associated with each of the authorized and proposed points of diversion or appropriation and places of use.

• Source(s) of Water to be Affected by Transfer: <u>Willow Creek</u>

Tributary to:

If there are **multiple Sources** listed on the water right, any information provided on **pages 3** through 6 of this form **must identify** which source is associated with each of the authorized and proposed points of diversion or appropriation and places of use.

### For applications proposing a Change in Place of Use or Character of Use:

• Are there **Other Water Rights**, Permits or Ground Water Registrations associated with this land?

 $\boxtimes$  Yes  $\square$  No  $\square$  N/A – No Change in Place of Use or Character of Use

If "Yes", what are the Permit, Registration or Certificate Numbers? <u>C-30021 C-94969 S-54980 G-15586</u>

Pursuant to ORS 540.510, <u>any "layered" water use or a right that is supplemental to a</u> <u>primary right proposed for transfer</u> **must be included in the transfer or be cancelled**, except as provided in OAR 690-380-2240(5).

# • Certificate Number or other identifying number: <u>94967</u>

The following information **must be provided** <u>only</u> for those points of diversion or appropriation that **are involved in the transfer** (i.e., <u>list only the portion of the water right you propose to transfer</u>.) Attach additional pages as necessary.

A Point of Diversion (POD) describes the location of diversion from a surface water source. A Point of Appropriation (POA) describes the location of appropriation from a ground water source or well.

If a point of diversion or appropriation is not numbered on the decree or water right certificate or permit, assign it a unique number in the following table (e.g. POD #1 or POA(well) #1). Use the number to refer to the point of diversion or appropriation serving the place of use described in Table I (Authorized Place of Use) and Table II (Proposed Place of Use).

# Location of Existing Authorized Point(s) of Diversion or Appropriation to be Changed:

(i.e., the allowed point(s) of diversion or appropriation listed on the water right that will be affected by the proposed transfer, the "OFF or FROM" point(s) of diversion or appropriation) Government lot(GOV"T LOT) and donation land claim numbers (DLC) must be included in the table below **only** if the information is reflected on the existing water right.

IF POA, OWRD WELL LOG ID NO. (OR WELL ID TAG NO. L)	POD# or POA#	TWP	RNG	SEC	QQ	DLC	GOV'T LOT	MEASURED DISTANCES
	Willow Cr	1 S	25 E	35	NE SE		TL 4500	1550ft North and 640 ft West from the SE Corner, Section 25

Does the water right being transferred involve a ground water source(s)?

 $\boxtimes$  Yes  $\square$  No (Surface water source only.)

If "Yes", for <u>each</u> authorized point of appropriation (well) involved, you must either:

A. Supply a copy of the well log(s) for <u>each</u> point of appropriation that is **clearly labeled** and associated with the corresponding well in the table above and on the accompanying application map. (<u>NOTE</u>: You may search for well logs on the Department's web page at: <u>http://www.wrd.state.or.us</u>)

<u>or</u>

*B.* If a well log is <u>not</u> available, you must describe the construction of the authorized point of appropriation by completing the table below. Attach additional copies as necessary.

## Construction of Existing Authorized Point(s) of Appropriation – (Only needed if no well log is available.)

Wells in this listing must be **clearly tied** to corresponding well location(s) described in the table above and shown on the accompanying application map.

OWRD WELL NO. AS IDENTIFIED IN TABLE ABOVE	DIAMETER	TYPE AND SIZE OF CASING	NO. OF FEET OF CASING	INTERVALS CASING IS PERFORATED (IN FEET)	SEAL DEPTH	EST. DEPTH TO WATER	EST. DEPTH TO WATER BEARING STRATUM	TYPE OF ACCESS PORT OR MEASURING DEVICE	TOTAL WELL DEPTH

The following information **must be provided** <u>only</u> for those places of use that **are involved in the transfer (i.e.,** <u>list only the portion of the water right</u> <u>you propose to transfer.</u>) Attach additional pages as necessary.

## Location of Existing Authorized Place of Use to be Affected:

(i.e., the allowed lands listed on the water right that will be affected by the proposed transfer, the "OFF or FROM" lands)

Government lot and donation land claim numbers must be included in the tables below **only** if the information is reflected on the existing water right.

					]	<b>FABLE</b>	ZED PLACE	OF USE				
POD#					LI	EGAL DE	SCRIPT	ION				
or POA#	PRIORITY DATE	USE	TWP	RNG	SEC	QQ	DLC	GOV'T LOT	TAX LOT	ACRES	USER NAME	DINN
					Plea	ase refer	to Table	#4 below	'			
									TOTAL:			

## **<u>3. PROPOSED CHANGES TO THE WATER RIGHT</u>**

Describe proposed changes to the water right involving point(s) of diversion and/or appropriation necessary to facilitate a change in place of use. Measured distances described below should accurately correspond to the points shown on the accompanying application map. Attach additional pages as necessary.

## Location of Proposed Point(s) of Diversion or Appropriation:

(i.e., the "ON or TO" point(s) of diversion or appropriation)

(NOTE: Complete this table only if a <u>Change in Point of Diversion or Appropriation</u> is being proposed to facilitate a Change in Place of Use.)

IF POA, OWRD WELL LOG ID NO. (OR WELL ID TAG NO. L- )	POD# or POA#	TWP	RNG	SEC	QQ	DLC	GOV'T LOT	MEASURED DISTANCES

If there are proposed point(s) of appropriation (wells) listed in the table above, are the well(s) already constructed?

 $\square$  Yes  $\square$  No  $\boxtimes$  N/A – No proposed well(s) listed above.

If "**Yes**", attach and **clearly label** the corresponding well log(s) for <u>each</u> proposed well, **or** if well log(s) are <u>**not**</u> available, describe the construction of the well(s) using the table below. (<u>NOTE:</u> You may search for well logs on the Department's web page at: <u>http://www.wrd.state.or.us</u>)

If "No", describe the anticipated construction for the proposed well(s) in the following table:

## **Construction of Proposed Point(s) of Appropriation or Well(s)**

Wells in this listing must be clearly tied to corresponding well location(s) described in the table above and shown on the accompanying application map.

OWRD WELL NO. AS IDENTIFIED IN TABLE ABOVE	DIAMETER	TYPE AND SIZE OF CASING	NO. OF FEET OF CASING	INTERVALS CASING IS PERFORATED (IN FEET)	SEAL DEPTH	EST. DEPTH TO WATER	EST. DEPTH TO WATER BEARING STRATUM	TYPE OF ACCESS PORT OR MEASURING DEVICE	TOTAL WELL DEPTH
N/A									

Describe proposed changes to the water right involving place of use. Information described below should accurately correspond to the proposed place of use shown on the accompanying application map. Attach additional pages as necessary.

# **TABLE II. – PROPOSED PLACE OF USE** LEGAL DESCRIPTION POD# **GOV'T** PRIORITY or RNG SEC DLC POA# DATE USE TWP 00 LOT **TAX LOT** ACRES **USER NAME** DINN Please refer to Table #4 Below TOTAL:

## Location of Proposed Place of Use: (i.e., the "ON or TO" lands)

Remarks:

## Do you have questions about how to fill-out the tables?

Table 4. Description of Changes to Water Right Certificate # 94967

	The	AUTHORIZED (the "from" or "off" lands) The listing that appears on the certificate BEFORE PROPOSED CHANG List only that part or portion of the water right that will be changed.								FORE PR	OPOSED C		Proposed			The	e lis	sting			lappea		FTER	"on" lands PROPOSE	s) ED CHANC	GES
T	vp	Rn		Sec		<u>part c</u>	Tax Lot	Gvt Lot or DLC	Acres	Type of USE listed on	POD(s) or POA(s) (name or number from Table 1)	Priority Date	Changes (see "CODES" from previous page)	T	wp	Rı	ıg	Sec	1⁄4	1⁄4		Gvt Lot	Acres	New Type of USE	POD(s)/ POA(s) to be used (from Table 1)	Priority Date
1	S	25	E	34	NW	NE	4500		16.2	Supp Irr	Willow Cr	08-3-1983	POU	1	S	25	E	34	SE	NE	4500		20.2	Supp Irr	Willow Cr	08-3-1983
1	S	25	E	34	SW	NE	4500		39.3	Supp Irr	Willow Cr	08-3-1983	POU	1	S	25	E	34	NE	SE	4500		7.1	Supp Irr	Willow Cr	08-3-1983
1	S	25	E	34	SE	NE	4500		31.3	Supp Irr	Willow Cr	08-3-1983	POU	1	S	25	E	34	SE	SE	4500		9.1	Supp Irr	Willow Cr	08-3-1983
1	S	25	E	34	NE	SE	4500		17.6	Supp Irr	Willow Cr	08-3-1983	POU	1	S	25	E	35	SW	NW	4500		12.8	Supp Irr	Willow Cr	08-3-1983
1	S	25	E	34	NW	SE	4500		14.5	Supp Irr	Willow Cr	08-3-1983	POU	1	S	25	E	35	SE	NW	4500		6.3	Supp Irr	Willow Cr	08-3-1983
1	S	25	E	34	SE	SE	4500		9.1	Supp Irr	Willow Cr	08-3-1983	POU	1	S	25	E	35	NE	SW	4500		37.6	Supp Irr	Willow Cr	08-3-1983
1	S	25	E	35	SW	NE	4500		0.4	Supp Irr	Willow Cr	08-3-1983	POU	1	S	25	E	35	NW	SW	4500		23.3	Supp Irr	Willow Cr	08-3-1983
1	S	25	E	35	SW	NW	4500		19.0	Supp Irr	Willow Cr	08-3-1983	POU	1	S	25	E	35	SW	SW	4500		24.8	Supp Irr	Willow Cr	08-3-1983
1	S	25	E	35	SE	NW	4500		6.3	Supp Irr	Willow Cr	08-3-1983	POU	1	S	25	E	35	SE	SW	4500		9.3	Supp Irr	Willow Cr	08-3-1983
1	S	25	E	35	NE	SW	4500		37.3	Supp Irr	Willow Cr	08-3-1983	POU	1	S	25	E	35	NE	SE	4500		1.2	Supp Irr	Willow Cr	08-3-1983
1	s	25	E	35	NW	sw	4500		30.4	Supp Irr	Willow Cr	08-3-1983	POU	1	s	25	E	35	NW	SE	4500		12.0	Supp Irr	Willow Cr	08-3-1983
									221.4				POU	1	S	25	E	35	SW	SE	4500		40.0	Supp Irr	Willow Cr	08-3-1983
																							203.7	2		



1	S	25	E	35	SW	SW	4500		24.8	Supp Irr	Willow Cr	08-3-1983	POU	1	S	25	E	35	SE	SE	4500		23.5	Supp Irr	Willow Cr	08-3-1983
1	s	25	E	35	SE	SW	4500		13.5	Supp Irr	Willow Cr	08-3-1983	POU	2	S	25	E	2	NE	NE	500	1	0.5	Supp Irr	Cr	08-3-1983
1	S	25	E	35	NE	SE	4500		4.1	Supp Irr	Willow Cr	08-3-1983	POU	2	S	25	E	2	NW	NE	500	2		Supp Irr	Cr	08-3-1983
1	S	25	E	35	NW	SE	4500		20.5	Supp Irr	Willow Cr	08-3-1983	POU	2	S	25	E	2	SW	NE	500		31.5	Supp Irr	Willow Cr	08-3-1983
1	S	25	E	35	SW	SE	4500		40.0	Supp Irr	Willow Cr	08-3-1983	POU	2	S	25	E	2	SE	NE	500		6.3	Supp Irr	Willow Cr	08-3-1983
1	S	25	E	35	SE	SE	4500		26.8	Supp Irr	Willow Cr	08-3-1983	POU	2	S	25	E	2	NE	NW	500	3	1.5	Supp Irr	Cr	08-3-1983
2	S	25	E	2	NE	NE	500	1	12.8	Supp Irr	Willow Cr	08-3-1983	POU	2	S	25	E	2	NW	NW	500			Supp Irr	Cr	08-3-1983
2	S	25	E	2	NW	NE	500	2	28.7	Supp Irr	Willow Cr	08-3-1983	POU	2	S	25	E	2	SW	NW	500			Supp Irr	Cr	08-3-1983
2	S	25	E	2	SW	NE	500		33.9	Supp Irr	Willow Cr	08-3-1983	POU	2	S	25	E	3	NE	NE	700	1		Supp Irr	Cr	08-3-1983
2	S	25	E	2	SE	SW	500		8.3	Supp Irr	Willow Cr	08-3-1983		2	S	25	E	3	SW	NE	700			Supp Irr		08-3-1983
2	S	25	E	2	NE	NW	500	3	5.3	Supp Irr	Willow Cr	08-3-1983	POU	2	S	25	E	3	SE	NE	700		31.3	Supp Irr	Willow Cr	08-3-1983
									218.7														236.4	-		
	TOTAL ACRES: 440.1			I		TOTAL ACRES:						440.1														



# District Temporary Water Right Transfer Application Supplemental Form A

## **DESCRIPTION OF PROPOSED CHANGE(S) TO A WATER RIGHT**

List only <u>one</u> water right per page. A <u>separate Supplemental Form A</u> must be completed for <u>each</u> certificate, permit, decree, or other right involved in the proposed transfer.

Attach additional copies of Supplemental Form A as needed to describe other certificates, permits, decrees or other rights involved in this transfer.

• Certificate Number or other identifying number: <u>Permit G-15586</u>

	(Check are that apply.)	
Point of Diversion or Appropriation	Place of Use	Character of Use
<ul> <li>Change to facilitate a change in Place of Use (The old point of diversion or appropriation will <u>not</u> be used for the portion of the water right affected by the transfer.)</li> <li>Surface Water to Ground Water (A new point of appropriation will be used instead of the old point of diversion. The old point of diversion will <u>not</u> be used.)</li> <li>Change in Point of Diversion in Response to an Emergency</li> </ul>	<ul> <li><u>All</u> of the right will be exercised at a different location than currently authorized (Use of water at the current location will be discontinued.)</li> <li>Only a portion of the right will be exercised at a different location than currently authorized (Use of water at the current location will be discontinued.)</li> </ul>	<ul> <li>Proposed new use:</li> <li>Change a water right to Store Water</li> <li>Diminish an irrigation water right (primary) to a supplemental water right</li> </ul>

1. TYPE OF CHANGE(S) PROPOSED

(Check all that apply.)

# RECEIVED

OCT 1 4 2021

# OWRD

## 2. CURRENT WATER RIGHT INFORMATION

Water Right Subject to Transfer (check and complete one of the following):

Certificated Right	<u>Permit G-15586</u>	
	Certificate Number	Permit Number or Decree Name
Adjudicated,		
Non-certificated Right	Name of Decree	Page Number
Permit for which Proof has	-	
been Approved	Permit Number	Date Claim of Beneficial Use Submitted
Transferred Right for which	-	
Proof has been Filed	Previous Transfer Number	Date Claim of Beneficial Use Submitted

- Name on Permit, Certificate, or Decree: Lee Padberg
- County: <u>Morrow</u>
- Authorized Use(s) to be Affected by Transfer: Irrigation
- Priority Date(s): April 3, 2003

If there are **multiple Priority Dates** identified on the water right, any information provided on **pages 3 through 6** of this form **must identify** which priority date is associated with each of the authorized and proposed points of diversion or appropriation and places of use.

Source(s) of Water to be Affected by Transfer: <u>Willow Creek Basin Well #1</u>

Tributary to:

If there are **multiple Sources** listed on the water right, any information provided on **pages 3** through 6 of this form **must identify** which source is associated with each of the authorized and proposed points of diversion or appropriation and places of use.

## For applications proposing a Change in Place of Use or Character of Use:

• Are there **Other Water Rights**, Permits or Ground Water Registrations associated with this land?

 $\boxtimes$  Yes  $\square$  No  $\square$  N/A – No Change in Place of Use or Character of Use

If "Yes", what are the Permit, Registration or Certificate Numbers? <u>Certificates 30021</u>, 82490 & 82491 and Permit S-54980

Pursuant to ORS 540.510, <u>any "layered" water use or a right that is supplemental to a</u> <u>primary right proposed for transfer</u> **must be included in the transfer or be cancelled**, except as provided in OAR 690-380-2240(5).

RECEIVED

OCT: 1 4 2021 13847 owrd

• Certificate Number or other identifying number: Permit G-15586

The following information **must be provided** <u>only</u> for those points of diversion or appropriation that **are involved in the transfer** (i.e., <u>list only the portion of the water right you propose to transfer</u>.) Attach additional pages as necessary.

> A Point of Diversion (POD) describes the location of diversion from a surface water source. A Point of Appropriation (POA) describes the location of appropriation from a ground water source or well.

If a point of diversion or appropriation is not numbered on the decree or water right certificate or permit, assign it a unique number in the following table (e.g. POD #1 or POA(well) #1). Use the number to refer to the point of diversion or appropriation serving the place of use described in Table I (Authorized Place of Use) and Table II (Proposed Place of Use).

#### Location of Existing Authorized Point(s) of Diversion or Appropriation to be Changed: (i.e., the allowed point(s) of diversion or appropriation listed on the water right that will be affected by the proposed transfer, the "OFF or FROM" point(s) of diversion or appropriation)

Government lot(GOV"T LOT) and donation land claim numbers (DLC) must be included in the table below only if the information is reflected on the existing water right.

IF POA, OWRD WELL LOG ID NO. (OR WELL ID TAG NO. L- )	POD# or POA#	TWP	RNG	SEC	QQ	DLC	GOV'T LOT	MEASURED DISTANCES
· · · · · · · · · · · · · · · · · · ·	Well #1	1 S	25 E	35	NW SE		TL 4500	1810 ft North and 1680 ft West from the SE Corner, Section 2
					· ·			
							· · · · ·	

RECEIVED

OCT 1 4 2021

District Temporary Transfer Application Supplemental Form A

Page 41 of 58

Last Revised August 2009

Certificate Number or other identifying number: <u>Permit G-15586</u>

- Does the water right being transferred involve a ground water source(s)?
  - $\boxtimes$  Yes  $\boxtimes$  No (Surface water source only.)

If "Yes", for <u>each</u> authorized point of appropriation (well) involved, you must either:

A. Supply a copy of the well log(s) for <u>each</u> point of appropriation that is clearly labeled and associated with the corresponding well in the table above and on the accompanying application map. (NOTE: You may search for well logs on the Department's web page at: <u>http://www.wrd.state.or.us</u>)

<u>or</u>

300 400

. 11

*B.* If a well log is <u>not</u> available, you must describe the construction of the authorized point of appropriation by completing the table below. Attach additional copies as necessary.

Construction of Existing Authorized Point(s) of Appropriation – (Only needed if <u>no</u> well log is available.) Wells in this listing must be clearly tied to corresponding well location(s) described in the table above and shown on the accompanying application map.

OWRD WELL NO. AS IDENTIFIED IN TABLE ABOVE	DIAMETER	TYPE AND SIZE OF CASING	NO. OF FEET OF CASING	INTERVALS CASING IS PERFORATED (IN FEET)	SEAL DEPTH	EST. DEPTH TO WATER	ÈST. DEPTH TO WATER BEARING STRATUM	TYPE OF ACCESS PORT OR MEASURING DEVICE	TOTAL WELL DEPTH
						· · · · · · · · · · · · · · · · · · ·			

RECEIVED

OCT; 1 4 2021

District Temporary Transfer Application Supplemental Form A

Page 42 of 58

Last Revised August 2009

. Certificate Number or other identifying number: Permit G-15586

The following information must be provided only for those places of use that are involved in the transfer (i.e., list only the portion of the water right you propose to transfer.) Attach additional pages as necessary.

**Location of Existing Authorized Place of Use to be Affected:** (i.e., the allowed lands listed on the water right that will be affected by the proposed transfer, the "OFF or FROM" lands)

Government lot and donation land claim numbers must be included in the tables below only if the information is reflected on the existing water right.

POD#							SCRIPT	ION .				
or POA#	PRIORITY DATE	USE	TWP	RNG	SEC	QQ	DLC	GOV'T LOT	TAX LOT	ACRES	USER NAME	DINN
						<u> </u>			· ·		· · · · · · · · · · · · · · · · · · ·	
					Plea	ase refer	to Table	e #4 below				
										· · · · ·		
											· · · · · · · · · · · · · · · · · · ·	
			<u> </u>								· · · · · · · · · · · · · · · · · · ·	
			<u> </u>									
				_								ļ
									TOTAL:			<u> </u>

H

District Temporary Transfer Application Supplemental Form A

Page 43 of 58

Last Revised August 2009

RECEIVED

OCT 1 4 2021

Certificate Number or other identifying number: Permit G-15586

#### **3. PROPOSED CHANGES TO THE WATER RIGHT**

Describe proposed changes to the water right involving point(s) of diversion and/or appropriation necessary to facilitate a change in place of use. Measured distances described below should accurately correspond to the points shown on the accompanying application map. Attach additional pages as necessary.

Location of Proposed Point(s) of Diversion or Appropriation: (i.e., the "ON or TO" point(s) of diversion or appropriation)

(NOTE: Complete this table only if a Change in Point of Diversion or Appropriation is being proposed to facilitate a Change in Place of Use.)

IF POA OWRD W LOG ID I (OR WEL TAG NO L-	ELL POI NO. 01 LID PO2 D. PO2		SEC	QQ	DLC	GOV'T LOT	MEASURED DISTANCES
N/A							
<u>.</u>							
9							

e 00 H> ~

 $\frac{1}{1}$ 

District Temporary Transfer Application Supplemental Form A

Page 44 of 58

Last Revised August 2009

RECEIVED

OCT 1 4 2021

/31A/mm

• Certificate Number or other identifying number: <u>Permit G-15586</u>

If there are proposed point(s) of appropriation (wells) listed in the table above, are the well(s) already constructed?

 $\Box$  Yes  $\Box$  No  $\boxtimes$  N/A – No proposed well(s) listed above.

If "Yes", attach and clearly label the corresponding well log(s) for each proposed well, or if well log(s) are not available, describe the construction of the well(s) using the table below. (NOTE: You may search for well logs on the Department's web page at: <u>http://www.wrd.state.or.us</u>)

If "No", describe the anticipated construction for the proposed well(s) in the following table:

Construction of Proposed Point(s) of Appropriation or Well(s)

Wells in this listing must be clearly tied to corresponding well location(s) described in the table above and shown on the accompanying application map.

OWRD WELL NO. AS IDENTIFIED IN TABLE ABOVE	DIAMETER	TYPE AND SIZE OF CASING	NO. OF FEET OF CASING	INTERVALS CASING IS PERFORATED (IN FEET)	SEAL DEPTH	EST. DEPTH TO WATER	EST. DEPTH TO WATER BEARING STRATUM	TYPE OF ACCESS PORT OR MEASURING DEVICE	TOTAL WELL DEPTH

1
٥
00
æ

~

;招

District Temporary Transfer Application Supplemental Form A

Page 45 of 58

Last Revised August 2009

OCT 1 4 2021

RECEIVED

ġ. Certificate Number or other identifying number: Permit G-15586

Describe proposed changes to the water right involving place of use. Information described below should accurately correspond to the proposed place of use shown on the accompanying application map. Attach additional pages as necessary.

RNG SEC QQ	DLC LOT	TAX LOT	ACRES	USER NAME	DIN
Pie		<u> </u>			
Ple			· · · · ·		
<u> </u>	ase refer to Table #4	4 Below			
			· · · · · · · · · · · · · · · · · · ·		
		+			 1
		TOTAL:			L
			I		
					Image: Section of the section of th

Location of Proposed Place of Use: (i.e., the "ON or TO" lands)

District Temporary Transfer Application Supplemental Form A

Page 46 of 58

Last Revised August 2009

RECEIVED

OCT 1 4 2021

Please use and attach additional pages of Table 2 as needed.

Do you have questions about how to fill-out the tables?

#### Table 4. Description of Changes to Water Right Certificate # Permit G-15586

Th	e li				appe	ars o	n the c	ertific	ate BE	or "off" lan FORE PRO	PÓSED C		Proposed		1	The l	isting			appea	he "to" or ' tr AFTER I re made.		,	NGES
Twp	R	ng		ec	<u>14</u>		Tax Tat	Gvt Lot or DLC		Type of USE listed on Certificate	POD(s)	or ame Priority Date	Changes (see "CODES" from previous page)	Tw	p	Rng	Sec	1/4	¥4		Gvt Lot or Acres DLC	New Type of USE	POD(s POA(s) t used (fr Table	o be Priority om Date
1 s	25	5 E		34	NE	NE	4500		8.5	Supp Irr	Well #1	04-03-2003	POU	1 5	5 25	5 1	E <b>34</b>	SE	NE	4500	20.2	Supp Irr	Well #1	04-03-2003
1 S	25	5 E	2	34	NW	NE	4500		17.2	Supp Irr	Well #1	04-03-2003	POU	1 \$	5 25	5 E	34	NE	SE	4500	7.1	Supp Irr	Well #1	04-03-2003
1 S	25	5 H	c :	34	SW	NE	4500		39,3	Supp Irr	Well #1	04-03-2003	POU	1 5	5 25	5 E	34	SE	SE	4500	9.1		ł	04-03-2003
1 S	25	5 H	c :	34	SE	NE	4500		31.3	Supp Irr	Well #1	04-03-2003	POU	1 5	5 25	5 E	35	sw	NW	4500	12.8	Supp Irr	Well #1	04-03-2003
1 S	25	5 H	c ;	34	NE	SE	4500		17.6	Supp Irr	Well #1	04-03-2003	POU	1 9	5 25	5 E	35	SE	NW	4500	6.3	ļ ,		04-03-2003
1 S	25	5 F	c ;	34	NW	SE	4500		14.5	Supp Irr	Well #1	04-03-2003	POU	1 \$	5 25	5 E	35	NE	sw	4500	37.6			04-03-2003
1 S	25	F	c :	34	SE	SE	4500		9.1	Supp Irr	Well #1	04-03-2003	POU	1 \$	5 25	5 E	35	NW	sw	4500	23.3			. 04-03-2003
1 S	25	5 H	c :	35	SW	NE	4500		3.2	Supp Irr	Well #1	04-03-2003		1	5 25	5 E	35	sw	sw	4500	24.8	Supp Irr	Well #1	.04-03-2003
1 S	25	5 E	c ;	35	NW	NW	4500		2.0	Supp Irr	Well #1	04-03-2003	Po4-	1	5 25	5 E	35	SE	sw	4500	9.3	Supp Irr	Well #1	.04-03-2003
1 S	25	5 E	c ;	35	SW	NW	4500		24.3	Supp Irr	Well #1	04-03-2003	POU	1 9	5 25	5 E	35	NE	SE	4500	1.2	Supp Irr	Well #1	.04-03-2003
1 S	25	5 E	c :	35	SE	NW	4500		17.9	Supp Irr	Well #1	04-03-2003	POU	1 9	5 25	5 E	35	NW	SE	4500	12.0	Supp Irr	Well #1	04-03-2003
103	25	5 E	c ;	35	NE	sw	4500		37.3	Supp Irr	Well #1	04-03-2003	POU	1 9	\$ 25	5 E	35	sw	SE	4500	40	Supp Irr	Well #1	04-03-2003
		1							222.2												203.7	1		

District Temporary Transfer Application Supplemental Form A Page 47 of 58

Last Revised August 2009

RECEIVED

OCT 1 4 2021

MAIDIN

1	s	25	E	35	NW	sw	4500	30.4	Supp Irr	Well #1	04-03-2003	POU	S	25	E	35	SE	SE	4500		23.5	Supp Irr	Well #1	04-03-2003
1	s	25	E	35	sw	sw	4500	24.8	Supp Irr	Well #1	04-03-2003	POU	s	25	E	2	NE	NE	500	1	8.3	Supp Irr	Well #1	04-03-2003
			E	35	SE	sw	4500	13.5	Supp Irr	Well #1	04-03-2003	POU	S	25	E	2	NW	NE	500	2	27.0	Supp Irr	Well #1	04-03-2003
1	s	25	E	35		SE	4500	8.1	Supp Irr	Well #1	04-03-2003	POU	S	25	E	2	sw	NE	500		31.5	Supp Irr	Well #1	04-03-2003
1	s	25	E	35	NW	SE	4500	30.3	Supp Irr	Well #1	04-03-2003	POU	S	25	E	2	SE	NE	500		6.3			04-03-2003
1	s	25	E	35	sw	SE	4500	40.0	Supp Irr	Well #1	04-03-2003	POU	S	25	E	2	NE	NW	500	3	1.3	Supp Irr	Well #1	04-03-2003
1	s	25	E	35	SE	SE	4500	26.8	Supp Irr	Well #1	04-03-2003	POU	S	25	E	2	NW	NW	500	4	30.0			04-03-2003
2	s	25	E	2	NE	NE	500	12.8	Supp Irr	Well #1	04-03-2003	POU	S	25	E	2	sw	NW	500		32.7	Supp Irr	Well #1	04-03-2003
2	s	25	E	2	NW	NE	500	28.7	Supp Irr		04-03-2003	POU	s	25	E	3					30.1	1		04-03-2003
2	s	25	E	2	sw	NE	500	33.9	Supp Irr	Well #1	04-03-2003	POU	s	25	E	3	NW	NE	700	2				04-03-2003
2	s	25	E	2	SE	NE	500	8.3	Supp Irr	Well #1	04-03-2003	POU	s	25	E	3	sw	NE	700		30.8	Supp Irr	Well #1	04-03-2003
2	s	25	E	2	NE	NW	500	5.3	Supp Irr	Well #1	04-03-2003	POU	s	25	E	3	SE	NE	700		31.3	Supp Irr	Well #1	04-03-2003
								262.9				POU									281.4			
			тс	TA)	L ACI	RES:		485.1							T	ОТА	L AC	RES:			485.1			

RECEIVED

OCT 1 4 2021

District Temporary Transfer Application Supplemental Form A

Page 48 of 58

Last Revised August 2009

owrd

# **District Temporary Water Right Transfer Application Supplemental Form A**

## **DESCRIPTION OF PROPOSED CHANGE(S) TO A WATER RIGHT**

List only one water right per page. A separate Supplemental Form A must be completed for each certificate, permit, decree, or other right involved in the proposed transfer.

Attach additional copies of Supplemental Form A as needed to describe other certificates, permits, decrees or other rights involved in this transfer.

Certificate Number or other identifying number: Permit S-54980

Point of Diversion or Place of Use **Character of Use** Appropriation □ All of the right will be Proposed new use: □ Change to facilitate a exercised at a different change in Place of Use (The **Change** a water right to Store location than currently old point of diversion or Water appropriation will not be used for authorized (Use of water at the current location will be the portion of the water right **Diminish** an irrigation water affected by the transfer.) discontinued.) right (primary) to a supplemental water right □ Surface Water to Ground Only a portion of the right will be exercised at a Water (A new point of appropriation will be used different location than instead of the old point of currently authorized (Use of diversion. The old point of water at the current location will diversion will **not** be used.) be discontinued.) Change in Point of Diversion in Response to an Emergency

## **1. TYPE OF CHANGE(S) PROPOSED**

(Check all that apply.)

# RECEIVED

OCT 1 4 2021

13847

## 2. CURRENT WATER RIGHT INFORMATION

T-11664/ T-12135 **Permit S-54980**  $\boxtimes$ Certificated Right Certificate Number Permit Number or Decree Name Adjudicated, Π Non-certificated Right Name of Decree Page Number Permit for which Proof has  $\Box$ been Approved Permit Number Date Claim of Beneficial Use Submitted Transferred Right for which Proof has been Filed Previous Transfer Number Date Claim of Beneficial Use Submitted

Water Right Subject to Transfer (check and complete one of the following):

- Name on Permit, Certificate, or Decree: Willow Creek District Improvement Co.
- County: <u>Morrow</u>
- Authorized Use(s) to be Affected by Transfer: Supplemental Irrigation Irrigation
- Priority Date(s): January 6, 2009

If there are **multiple Priority Dates** identified on the water right, any information provided on **pages 3 through 6** of this form **must identify** which priority date is associated with each of the authorized and proposed points of diversion or appropriation and places of use.

Source(s) of Water to be Affected by Transfer: <u>Willow Creek Reservoir</u>

Tributary to: Willow Creek

If there are **multiple Sources** listed on the water right, any information provided on **pages 3 through 6** of this form **must identify** which source is associated with each of the authorized and proposed points of diversion or appropriation and places of use.

## For applications proposing a Change in Place of Use or Character of Use:

• Are there **Other Water Rights**, Permits or Ground Water Registrations associated with this land?

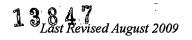
 $\boxtimes$  Yes  $\square$  No  $\square$  N/A – No Change in Place of Use or Character of Use

If "Yes", what are the Permit, Registration or Certificate Numbers? <u>Certificates 30021</u>, 82490, & 82491 & Permit G-15586

Pursuant to ORS 540.510, <u>any "layered" water use or a right that is supplemental to a</u> <u>primary right proposed for transfer</u> **must be included in the transfer or be cancelled**, except as provided in OAR 690-380-2240(5).

RECEIVED

OCT 1 4 2021



The following information **must be provided** <u>only</u> for those points of diversion or appropriation that **are involved in the transfer** (i.e., <u>list only the portion of the water right you propose to transfer</u>.) Attach additional pages as necessary.

A Point of Diversion (POD) describes the location of diversion from a surface water source. A Point of Appropriation (POA) describes the location of appropriation from a ground water source or well.

If a point of diversion or appropriation is not numbered on the decree or water right certificate or permit, assign it a unique number in the following table (e.g. POD #1 or POA(well) #1). Use the number to refer to the point of diversion or appropriation serving the place of use described in Table I (Authorized Place of Use) and Table II (Proposed Place of Use).

Location of Existing Authorized Point(s) of Diversion or Appropriation to be Changed:

(i.e., the allowed point(s) of diversion or appropriation listed on the water right that will be affected by the proposed transfer, the "OFF or FROM" point(s) of diversion or appropriation) Government lot(GOV"T LOT) and donation land claim numbers (DLC) must be included in the table below **only** if the information is reflected on the existing water right.

IF POA, OWRD WELL LOG ID NO. (OR WELL ID TAG NO. L- )	POD# or POA#	TWP	RNG	SEC	QQ	DLC	GÓV'T LOT	MEASURED DISTANCES
	#1	1 S	25 E	35	NE SE		TL4500	1540 ft North & 2100 ft East from the S ¼ Corner Section 35
								N N

District Temporary Transfer Application Page 51 of 58 Last Revised August 2009 OCT, 1 4 2021 Supplemental Form A OWRD

Does the water right being transferred involve a ground water source(s)?

 $\Box$  Yes  $\boxtimes$  No (Surface water source only.)

If "Yes", for <u>each</u> authorized point of appropriation (well) involved, you must either:

A. Supply a copy of the well log(s) for <u>each</u> point of appropriation that is **clearly labeled** and associated with the corresponding well in the table above and on the accompanying application map. (<u>NOTE</u>: You may search for well logs on the Department's web page at: <u>http://www.wrd.state.or.us</u>)

<u>or</u>

*B.* If a well log is <u>not</u> available, you must describe the construction of the authorized point of appropriation by completing the table below. *Attach additional copies as necessary.* 

#### Construction of Existing Authorized Point(s) of Appropriation - (Only needed if no well log is available.)

Wells in this listing must be clearly tied to corresponding well location(s) described in the table above and shown on the accompanying application map.

OWRD WELL NO: AS IDENTIFIED IN TABLE ABOVE	DIAMETER	TYPE AND SIZE OF CASING	NO. OF FEET OF CASING	INTER VALS CASING IS PERFORATED (IN FEET)	SEAL DEPTH	EST DEPTH TO WATER	EST: DEPTH TO WATER BEARING STRATUM	TYPE OF ACCESS PORT OR MEASURING DEVICE	TOTAL WELL DEPTH
				· · · · · · ·					
<b>U</b> 00									

			RECEIVED
District Temporary Transfer Application Supplemental Form A	Page 52 of 58	Last Revised August 2009	OCT, 1 4 2021

# The following information must be provided <u>only</u> for those places of use that are involved in the transfer (i.e., <u>list only the portion of the water right you</u> propose to transfer.) Attach additional pages as necessary.

## Location of Existing Authorized Place of Use to be Affected:

(i.e., the allowed lands listed on the water right that will be affected by the proposed transfer, the "OFF or FROM" lands)

Government lot and donation land claim numbers must be included in the tables below only if the information is reflected on the existing water right.

	编建的自己	a ta tanin Ta ta tanin		Sa. 1945	<u>[</u>	<b>FABLE</b>	I. – AU	THORIZ	ZED PLACE	OF USE		
POD#	한 문화 문화				L	EGAL DE	SCRIPT					
or POA#	PRIORITY DATE	USE	TWP	RNG.	SEC	QQ	DLC	GOV'T LOT	TAXLOT	ACRES	USER NAME	DINN
					Ple	ase refer	to Table	#4 below	/			
					<u> </u>							
	· · · · · · · · · · · · · · · · · · ·											
											· · · · · · · · · · · · · · · · · · ·	
<u>6</u>												
-00 -				<u> </u>								
2												
			<u></u>	I	I	L		Ļ	TOTAL:			

District Temporary Transfer Application Supplemental Form A Page 53 of 58

Last Revised August 2009

RECEIVED

OCT 1 4 2021

#### **3. PROPOSED CHANGES TO THE WATER RIGHT**

Describe proposed changes to the water right involving point(s) of diversion and/or appropriation necessary to facilitate a change in place of use. Measured distances described below should accurately correspond to the points shown on the accompanying application map. Attach additional pages as necessary.

Location of Proposed Point(s) of Diversion or Appropriation: (i.e., the "ON or TO" point(s) of diversion or appropriation)

(NOTE: Complete this table only if a Change in Point of Diversion or Appropriation is being proposed to facilitate a Change in Place of Use.)

IF POA, OWRD WELL LOG ID NO. (OR WELL ID, TAG NO. L- )	POD# or POA#	TWP	RNG	SEC	99	DLC	GOV'T LOT	MEASURED DISTANCES
	Heppner- Lexington Pipeline	2 S	26 E	27	NW NW		TL 601	1120 ft South & 1820 ft East from NW Corner Section 27

District Temporary Transfer Application Supplemental Form A Page 54 of 58

Last Revised August 2009

RECEIVED

OCT 1 4 2021

If there are proposed point(s) of appropriation (wells) listed in the table above, are the well(s) already constructed?

 $\Box$  Yes  $\Box$  No  $\boxtimes$  N/A – No proposed well(s) listed above.

If "Yes", attach and clearly label the corresponding well log(s) for <u>each</u> proposed well, or if well log(s) are <u>not</u> available, describe the construction of the well(s) using the table below. (<u>NOTE</u>: You may search for well logs on the Department's web page at: <u>http://www.wrd.state.or.us</u>)

If "No", describe the anticipated construction for the proposed well(s) in the following table:

**Construction of Proposed Point(s) of Appropriation or Well(s)** 

Wells in this listing must be clearly tied to corresponding well location(s) described in the table above and shown on the accompanying application map.

OWRD WELL NO. AS IDENTIFIED IN TABLE ABOVE	DIAMETER	TYPE AND SIZE OF CASING	NO. OF FEET. OF CASING	INTERVALS CASING IS PERFORATED (IN FEET)	SEAL DEPTH	EST. DEPTH TO WATER	BEARING STRATUM	TYPE OF ACCESS PORT OR MEASURING DEVICE	TOTAL WELL DEPTH
N/A									
								· · · · · · · · · · · · · · · · · · ·	

P

-2

District Temporary Transfer Application Supplemental Form A Page 55 of 58

Last Revised August 2009

RECEIVED

OCT 142021

Describe proposed changes to the water right involving place of use. Information described below should accurately correspond to the proposed place of use shown on the accompanying application map. Attach additional pages as necessary.

			2			TABLI	C II. – P	ROPOS	ED PLACE	OF USE	USER NAME	
POD#	the second second				, LI	GAL DE	SCRIPT	ION				
or	PRIORITY							GOV'T				DINN
POA#	DATE	USE	TWP	RNG	SEC	QQ	DLC	LOT	TAX LOT	ACRES	USER NAME	DINN
						Please	e refer to	o Table #4	Below			
						-[						
			ļ							·		
						· -						
				<u> </u>						<u> </u>		
										·		
		<u> </u>										
<u>පා</u> ලා				<u> </u>							· · · · · · · · · · · · · · · · · · ·	
Å												
~				<u> </u>								
				<u> </u>								
			<u>.                                    </u>	<u> </u>	l <u>.</u>				TOTAL:	 		
		·								L	L	

Location of Proposed Place of Use: (i.e., the "ON or TO" lands)

Remarks: \_\_\_\_

District Temporary Transfer Application Supplemental Form A Page 56 of 58

Last Revised August 2009

RECEIVED

OCT 142021

Please use and attach additional pages of Table 4 as needed.

Do you have questions about how to fill-out the tables?

Table 4. Description of Changes to Water Right Certificate # S-54980

List the change proposed for the acreage in each 1/4 1/4. If more than one change is proposed, specify the acreage associated with each change.

	The	e lis	stin	ıg 1	that				``			f" lands) PROPOSEI	O CHANGES	n d			The	e lis	ting						on" lands ROPOSE	) ED CHANC	JES
			Li	ist	only	that	part o	or porti	on of th	ne water	right th	nat will be cha	anged.	Proposed Changes (see					U				re mac				
Tv	<b>%p</b>	R	ng	s	Sec	14	1/4	Tax Lot	Gvt Lot or DLC	Acres	Type o listed Certif	ion POA(s)	(name Priority mber Date	"CODES" from previous page)	Tw	<b>p</b>	Rn	g	Sec	4	٧4	Tax Lot	Gvt Lot or DLC	Acres	New Typ of USE		Priority Date
1	s	25	F	E	34	NE	NE	4500		8.5	Supp Irr	Heppner- Lexington Pipeline	01-06-2009	POU/POD	1 5	5 2	25	E	34	SE	NE	4500		20.2	Supp Irr	Heppner- Lexington Pipeline	01-06-2009
1	s	25	E	3	34	NW	NE	4500		17.2	Supp Irr	Heppner- Lexington Pipeline	01-06-2009	POU/POD				E	34	NE	SE	4500		7.1	Supp Irr	Heppner- Lexington Pipeline	01-06-2009
1	s	25	E	2	34	sw	NE	4500		39.3	Supp Irr	Heppner- Lexington Pipeline	01-06-2009	POU/POD	1	52	25	E	34	SE	SE	4500		9.1	Supp Irr	Heppner- Lexington Pipeline	01-06-2009
1	s	25	E	2	34	SE	NE	4500		31.3	Supp Irr	Heppner- Lexington Pipeline	01-06-2009	POU/POD	1 9	5 2	25	E	35	sw	NW	4500		12.8	Supp Irr	Heppner- Lexington Pipeline	01-06-2009
1	s	25	E	E	34	NE	SE	4500		17.6	Supp Irr	Heppner- Lexington Pipeline	01-06-2009	POU/POD	1	5 2	25	E	35	SE	NW	4500		6.3	Supp Irr	Heppner- Lexington Pipeline	01-06-2009
1	s	25	E	E	34	NW	SE	4500		14.5	Supp Irr	Heppner- Lexington Pipeline	01-06-2009	POU/POD	1 9	5 2	25	E	35	NE	sw	4500		37.6	Supp Irr	Heppner- Lexington Pipeline	01-06-2009
1	s	25	F	2	34	SE	SE	4500		9.1	Supp Irr	Heppner- Lexington Pipeline	01-06-2009	POU/POD	1	5 2	25	E	35	NW	sw	4500		23.3	Supp Irr	Heppner- Lexington Pipeline	01-06-2009
1	s	25	F	E	35	sw	NE	4500		3.2	Supp Irr	Heppner- Lexington Pipeline	01-06-2009	POU/POD	1 5			E	35	sw	sw	4500		24.8	Supp Irr	Heppner- Lexington Pipeline	01-06-2009
1	s	25	F	2	35	NW	NW	4500		2	Supp Irr	Heppner- Lexington Pipeline	01-06-2009	POU/POD	1 9	5 2	25	E	35	SE	sw	4500		9.3	Supp Irr	Heppner- Lexington Pipeline	01-06-2009
										142.7														150.5	150.5		

లు

Supplemental Form A

Last Revised August 2009

Page 57 of 58

RECEIVED

OCT 1 4 2021

1 S	5	25	E	35	sw	NW	4500		24.3	Supp Irr	Heppner- Lexington Pipeline	01-06-2009	POU/POD	1	s :	25	E	35	NE	SE	4500		1.2	Supp Irr	Heppner- Lexington Pipeline	01-06-2009
1 S	5	25	E	35	SE	NW	4500		17.9	Supp Irr	Heppner- Lexington Pipeline	01-06-2009	POU/POD	1	s :	25	E	35	NW	SE	4500		12.0	Supp Irr	Heppner- Lexington Pipeline	01-06-2009
1 8	;	25	E	35	NE	sw	4500		37.3	Supp Irr	Heppner- Lexington Pipeline	01-06-2009	POU/POD	1	S :	25	E	35	sw	SE	4500		40.0	Supp Irr	Heppner- Lexington Pipeline	01-06-2009
1 8		25	E	35	NW	sw	4500		30.4	Supp Irr	Heppner- Lexington Pipeline	01-06-2009	POU/POD	1	S	25	E	35	SE	SE	4500		23.5	Supp Irr	Heppner- Lexington Pipeline	01-06-2009
1 S		25	E	35	sw	sw	4500		24.8	Supp Irr	Heppner- Lexington Pipcline	01-06-2009	POU/POD	2	s	25	E	2	NE	NE	500	1	8.3	Supp Irr	Heppner- Lexington Pipeline	01-06-2009
1 8		25	E	35	SE	sw	4500		13.5	Supp Irr	Heppner- Lexington Pipeline	01-06-2009	POU/POD	2	s :	25	E	2	NW	NE	500	2	27.0	Supp Irr	Heppner- Lexington Pipeline	01-06-2009
1 S		25	E	35	NE	SE	4500		8.1	Supp Irr	Heppner- Lexington Pipeline	01-06-2009	POU/POD	2	s :	25	E	2	sw	NE	500		31.5	Supp Irr	Heppner- Lexington Pipeline	01-06-2009
1 5		25	E	35	NW	SE	4500		30.3	Supp Irr	Heppner- Lexington Pipeline	01-06-2009	POU/POD	2	s :	25	E	2	SE	NE	500		6.3	Supp Irr	Heppner- Lexington Pipeline	01-06-2009
1 5		25	E	35	sw	SE	4500		40.0	Supp Irr	Heppner- Lexington Pipeline	01-06-2009	POU/POD	2	S :	25	E	2	NE	NW	500	3	1.3	Supp Irr	Heppner- Lexington Pipeline	01-06-2009
1 8	;	25	E	35	SE	SE	4500		26.8	Supp Irr	Heppner- Lexington Pipeline	01-06-2009	POU/POD	2	S	25	E	2	NW	NW	500	4	30.0	Supp Irr	Heppner- Lexington Pipeline	01-06-2009
2 s	; ;	25	Е	2	NE	NE	500	1	12.8	Supp Irr	Heppner- Lexington Pipeline	01-06-2009	POU/POD	2	s :	25	E	2	sw	NW	500		32.7	Supp Irr	Heppner- Lexington Pipeline	01-06-2009
2 s		25	E	2	NW	NE	500	2	28.7	Supp Irr	Heppner- Lexington Pipeline	01-06-2009	POU/POD	2	s	25	E	3	NE	NE	700	1	30.1	Supp Irr	Heppner- Lexington Pipeline	01-06-2009
2 S		25	E	2	sw	NE	500		33.9	Supp Irr	Heppner- Lexington Pipeline	01-06-2009	POU/POD	2	s	25	E	3	NW	NE	700	2	28.6	Supp Irr	Heppner- Lexington Pipeline	01-06-2009
2 S		25	E	2	SE	NE	500		8.3	Supp Irr	Heppner- Lexington Pipeline	01-06-2009	POU/POD	2	S :	25	E	3	sw	NE	700		30.8	Supp Irr	Heppner- Lexington Pipeline	01-06-2009
2 S		25	Е	2	NĒ	NW	500	3	5.3	Supp Irr	Heppner- Lexington Pipeline	01-06-2009		2	s	25	E	3	SE	NE	700		31.3	Supp Irr	Heppner- Lexington Pipeline	01-06-2009
ļ							1		342.4														334.6			
			Т	OTAI	ACR	ES:			485.1		·	•					т	OTAI	L ACRI	ES:			485.1		• • • • •	

Last Revised August 2009

Page 58 of 58

<u>السما</u>

CD

Supplemental Form A

. 1 4 2021 OWRD

RECEIVED

# District Temporary Water Right Transfer Application Supplemental Form A

OCT 1 4 2021

RECEIVED

OWRD

## **DESCRIPTION OF PROPOSED CHANGE(S) TO A WATER RIGHT**

List only <u>one</u> water right per page. A <u>separate Supplemental Form A</u> must be completed for <u>each</u> certificate, permit, decree, or other right involved in the proposed transfer.

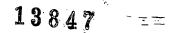
Attach additional copies of Supplemental Form A as needed to describe other certificates, permits, decrees or other rights involved in this transfer.

• Certificate Number or other identifying number: <u>94967</u>

## 1. TYPE OF CHANGE(S) PROPOSED

Point of Diversion or **Character of Use** Place of Use Appropriation Proposed new use:  $\boxtimes$  Change to facilitate a □ <u>All</u> of the right will be exercised at a different change in Place of Use (The **Change** a water right to Store location than currently old point of diversion or Water authorized (Use of water at the appropriation will not be used for current location will be the portion of the water right **Diminish** an irrigation water affected by the transfer.) discontinued.) right (primary) to a supplemental water right □ Surface Water to Ground ⊠ Only a portion of the right Water (A new point of will be exercised at a appropriation will be used different location than instead of the old point of currently authorized (Use of diversion. The old point of water at the current location will diversion will not be used.) be discontinued.) **Change** in Point of Diversion in Response to an Emergency

(Check *all* that apply.)



RECEIVED OCT 1 4 2021

## 2. CURRENT WATER RIGHT INFORMATION

Water Right Subject to Transfer (check and complete one of the following):

O₩RD T-12605-rr-82490 94967  $\boxtimes$ **Certificated Right** Certificate Number Permit Number or Decree Name Adjudicated, Non-certificated Right Name of Decree Page Number Permit for which Proof has -been Approved Permit Number Date Claim of Beneficial Use Submitted Transferred Right for which  $\square$ Proof has been Filed Previous Transfer Number Date Claim of Beneficial Use Submitted

- Name on Permit, Certificate, or Decree: Elmer E. Padberg 2
- County: Morrow
- Authorized Use(s) to be Affected by Transfer: Irrigation
- . Priority Date(s): <u>Oct. 1, 1973</u>

If there are multiple Priority Dates identified on the water right, any information provided on pages 3 through 6 of this form must identify which priority date is associated with each of the authorized and proposed points of diversion or appropriation and places of use.

Source(s) of Water to be Affected by Transfer: Padberg Well within Willow Creek Basin 1

Tributary to:

If there are multiple Sources listed on the water right, any information provided on pages 3 through 6 of this form must identify which source is associated with each of the authorized and proposed points of diversion or appropriation and places of use.

## For applications proposing a Change in Place of Use or Character of Use:

Are there Other Water Rights, Permits or Ground Water Registrations associated with this land?

🛛 Yes □ No  $\square$  N/A – No Change in Place of Use or Character of Use

If "Yes", what are the Permit, Registration or Certificate Numbers? C- 30021 C-94969 S-54980 G-15586

Pursuant to ORS 540.510, any "layered" water use or a right that is supplemental to a primary right proposed for transfer must be included in the transfer or be cancelled, except as provided in OAR 690-380-2240(5).

13847 - <u>-</u>

1.1

И

ଚ

## RECEIVED

OCT 1 4 2021

OWRD

Certificate Number or other identifying number: 94967

The following information **must be provided** <u>only</u> for those points of diversion or appropriation that **are involved in the transfer** (i.e., <u>list only the portion of the water right you propose to transfer</u>.) Attach additional pages as necessary.

> A Point of Diversion (POD) describes the location of diversion from a surface water source. A Point of Appropriation (POA) describes the location of appropriation from a ground water source or well.

If a point of diversion or appropriation is not numbered on the decree or water right certificate or permit, assign it a unique number in the following table (e.g. POD #1 or POA(well) #1). Use the number to refer to the point of diversion or appropriation serving the place of use described in Table I (Authorized Place of Use) and Table II (Proposed Place of Use).

## Location of Existing Authorized Point(s) of Diversion or Appropriation to be Changed:

(i.e., the allowed point(s) of diversion or appropriation listed on the water right that will be affected by the proposed transfer, the "OFF or FROM" point(s) of diversion or appropriation)

Government lot(GOV"T LOT) and donation land claim numbers (DLC) must be included in the table below only if the information is reflected on the existing water right.

IF POA, OWRD WELL LOG ID NO. (OR WELL ID TAG NO. L)	POD# or POA#	TWP	RNG	SEC	QQ	DLC	GOV'T LOT	MEASURED DISTANCES
	Well #1	1 S	25 E	35	NW SE		TL 4500	1810 ft North and 1680 ft West from the SE Corner, Section 25
							<u> </u>	
	_							
							<u>_</u>	

District Temporary Transfer Application Supplemental Form A Page 31 of 58



# RECEIVED OCT 14 2021 OWRD • Certificate Number or other identifying number: <u>94967</u> • Does the water right being transferred involve a ground water source(s)? ⊠ Yes □ No (Surface water source only.) If "Yes", for each authorized point of appropriation (well) involved, you must either:

A. Supply a copy of the well log(s) for <u>each</u> point of appropriation that is **clearly labeled** and associated with the corresponding well in the table above and on the accompanying application map. (<u>NOTE</u>: You may search for well logs on the Department's web page at: <u>http://www.wrd.state.or.us</u>)

<u>or</u>

*B.* If a well log is <u>not</u> available, you must describe the construction of the authorized point of appropriation by completing the table below. Attach additional copies as necessary.

## Construction of Existing Authorized Point(s) of Appropriation – (Only needed if no well log is available.)

Wells in this listing must be clearly tied to corresponding well location(s) described in the table above and shown on the accompanying application map.

OWRD WELL NO AS IDENTIFIED IN TABLE ABOVE	DIAMETER	TYPE AND SIZE OF CASING	NO. OF FEET OF CASING	INTERVALS CASING IS PERFORATED (IN FEET)	SEAL DEPTH	EST. DEPTH TO WATER	EST. DEPTH. TO WATER BEÁRING STRATUM	TYPE OF ACCESS PORT OR MEASURING DEVICE	TOTAL WELL DEPTH

District Temporary Transfer Application Supplemental Form A Page 32 of 58

1.) -1

00

ò

**~**]

## RECEIVED

OCT 1 4 2021

OWRD

Certificate Number or other identifying number: <u>94967</u>

The following information must be provided only for those places of use that are involved in the transfer (i.e., list only the portion of the water right, you propose to transfer.) Attach additional pages as necessary.

Location of Existing Authorized Place of Use to be Affected: (i.e., the allowed lands listed on the water right that will be affected by the proposed transfer, the "OFF or FROM" lands)

Government lot and donation land claim numbers must be included in the tables below only if the information is reflected on the existing water right.

						<b>FABLE</b>	I. – AU	THORIZ	LED PLACE	OF USE		
POD#					្រៃប្រ	EGAL DE	SCRIPT	ION				
or	PRIORITY		1. C.	1 1 3				GOV'T			USER NAME	
POA#	DATE	USE	TWP.	RNG	SEC	QQ	DLC	LOT	TAX LOT	ACRES	USER NAME	DINN
						ase reter		e #4 below	′			
					L				r=			
												-
									TOTAL:			

District Temporary Transfer Application Supplemental Form A Page 33 of 58

. (

<del>~</del>]

## RECEIVED

OCT 1 4 2021

.

OWRD

Certificate Number or other identifying number: 94967

#### **3. PROPOSED CHANGES TO THE WATER RIGHT**

Describe proposed changes to the water right involving point(s) of diversion and/or appropriation necessary to facilitate a change in place of use. Measured distances described below should accurately correspond to the points shown on the accompanying application map. Attach additional pages as necessary.

#### Location of Proposed Point(s) of Diversion or Appropriation:

(i.e., the "ON or TO" point(s) of diversion or appropriation)

(NOTE: Complete this table only if a Change in Point of Diversion or Appropriation is being proposed to facilitate a Change in Place of Use.)

IF POA, OWRD WELL LOG ID NO. (OR WELL ID TAG NO. L)	POD# or POA#	TWP	RNG	SEC	QQ	DLC	GOV'T LOT	MEASURED DISTANCES

District Temporary Transfer Application Supplemental Form A Page 34 of 58

1,1

. 1

Co

**~~** 

## RECEIVED

OCT 1 4 2021

• Certificate Number or other identifying number: <u>94967</u>

If there are proposed point(s) of appropriation (wells) listed in the table above, are the well(s) already constructed?

 $\square$  Yes  $\square$  No  $\boxtimes$  N/A – No proposed well(s) listed above.

If "Yes", attach and clearly label the corresponding well log(s) for <u>each</u> proposed well, or if well log(s) are <u>not</u> available, describe the construction of the well(s) using the table below. (<u>NOTE:</u> You may search for well logs on the Department's web page at: <u>http://www.wrd.state.or.us</u>)

If "No", describe the anticipated construction for the proposed well(s) in the following table:

#### Construction of Proposed Point(s) of Appropriation or Well(s)

Wells in this listing must be clearly tied to corresponding well location(s) described in the table above and shown on the accompanying application map.

OWRD WELL NO. AS IDENTIFIED IN TABLE ABOVE	DIAMETER	TYPE AND SIZE OF CASING	NO. OF FEET OF CASING	INTERVALS CASING IS PERFORATED (IN FEET)	SEAL DEPTH	EST. DEPTH TO WATER	EST DEPTH TO WATER BEARING STRATUM	TYPE OF ACCESS PORT OR MEASURING DEVICE	TOTAL WELL DEPTH
N/A									
				•					

District Temporary Transfer Application Supplemental Form A Page 35 of 58

OCT, 1 4 2021		[:]
OWRD	<ul> <li>Certificate Number or other identifying number: <u>94967</u></li> </ul>	
	ges to the water right involving place of use Information described below should accurately corre-	spond to the proposed

Describe proposed changes to the water right involving place of use. Information described below should accurately correspond to the proposed place of use shown on the accompanying application map. Attach additional pages as necessary.

					Loca	ation of	Propos	sed Place	of Use: (i.e., t	he "ON or TO"	lands)	00
			•			TABL	E II. – I	PROPOS	ED PLACE	OF USE		
POD#					LE	GAL DE	SCRIPT	FION				
or POA#	PRIORITY DATE	USE	TWP	RNG	SEC	QQ	DLC	GOV'T LOT	TAX LOT	ACRES	USER NAME	DINN
						Please	e refer t	o Table #4	Below			
							ļ		F			
					-							· · ·
			-									
										<u> </u>		
				<u> </u>								
	ļ		<u></u>	<u> </u>				<u> </u>	TOTAL:	 		

Remarks: \_\_\_\_\_

RECEIVED

District Temporary Transfer Application Supplemental Form A Page 36 of 58

Ρİ	eas	se u	sea	anda	attaci	h ado	litiona	l page	s of Tak	ole 4 as need	led.		Do you ha	ve	que	estic	onsa	abou	t hov	/ to fi	ll-out	the ta	bles?	0.000	<del>:CEIVE</del> T <sub>:</sub> 1 4 2(	-
	T	abl	e 4	De	scrip	otion	of Ch	anges	to Wa	ter Right C	ertificate	: # 94967							•					(	OWRD	)
J	The		-		appe	ears o	on the c	certific	cate BE	' or "off" lan FORE PRO right that wil	PÓSED C		Proposed			The	e lis	ting			l appea		FER P	on" lands) ROPOSED		
Гw		Rnş	B	Sec	1/4	1/4	Tax Lot	Gvt Lot or DLC	Acres	Type of USE listed on Certificate	POD(s) or POA(s) (name or number from Table 1)	Priority Date	Changes (see "CODES" from previous page)	$\mathbf{T}$	мр	Rr	Ig	Sec	1/4	1/4	Tax Lot	Gvt Lot or DLC	Acres	New Type of USE	POD(s)/ POA(s) to be used (from Table 1)	Priority Date
1	s	25	E	34	NW	NE	4500	11779.22	16.2	Supp Irr	Well #1	09-1-1973	POU	1	S	25	E	34	SE	NE	4500		20.2	Supp Irr	Well #1	09-1-197
1	s	25	E	34	sw	NE	4500		39.3	Supp Irr		09-1-1973	POU	1	s	25	E	34	NE	SE	4500		7.1	Supp Irr	Well #1	09-1-197
1	s	25	E	34	SE	NE	4500		31.3	Supp Irr	Well #1	09-1-1973	POU	1	s	25	E	34	SE	SE	4500		9.1	Supp Irr	Well #1	09-1-197
1	s	25	E	34	NE	SE	4500		17.6	Supp Irr	Well #1	09-1-1973	POU	1	s	25	E	35	sw	NW	4500		12.8	Supp Irr	Well #1	09-1-197
1	s	25	E	34	NW	SE	4500		14.5	Supp Irr	Well #1	09-1-1973	POU	1	s	25	E	35	SE	NW	4500		6.3	Supp Irr	Well #1	09-1-197
1	s	25	E	34	SE	SE	4500		9.1	Supp Irr	Well #1	09-1-1973	POU	1	s	25	E	35	NE	sw	4500		37.6	Supp Irr	Well #1	09-1-197
1	s	25	E	35	sw	NE	4500		0.4	Supp Irr	Well #1	09-1-1973	POU	1	s	25	E	35	NW	sw	4500		23.3	Supp Irr	Well #1	09-1-197
1	s	25	E	35	sw	NW	4500		19.0	Supp Irr	Well #1	09-1-1973	POU.	1	s	25	Е	35	sw	sw	4500		24.8	Supp Irr	Well #1	09-1-197
1	s	25	E	35	SE	NW	4500		6.3	Supp Irr	Well #1	09-1-1973	POU	1	s	25	E	35	SE	sw	4500		9.3	Supp Irr	Well #1	09-1-197
1	s	25	Е	35	NE	sw	4500		37.3	Supp Irr	Well #1	09-1-1973	POU	1	s	25	E	35	NE	SE	4500		1.2	Supp Irr	Well #1	09-1-197
1	s	25	E	35	NW	sw	4500		30.4	Supp Irr	Well #1	09-1-1973	POU	1	s	25	E	35	NW	SE	4500		12.0	Supp Irr	Well #1	09-1-197:
									221.4				POU	1	s	25	E	35	sw	SE	4500		40.0	Supp Irr	Well #1	09-1-197.
																		-					203.7	2		

District Temporary Transfer Application Supplemental Form A

Page 37 of 58

1	s	25	E	35	sw	sw	4500		24.8	Supp Irr	Well #1	09-1-1973	POU	1	s	25	E	35	SE	SE	4500		23.5	Supp Irr	Well #1	09-1-1973
1	s	25	E	35	SE	sw	4500		13.5	Supp Irr	Well #1	09-1-1973	POU	2	s	25	E	2	NE	NE	500	1	8.3	Supp Irr	Well #1	09-1-1973
1	s	25	Е	35	NE	SE	4500		4.1	Supp Irr	Well #1	09-1-1973	POU	2	s	25	E	2	NW	NE	500	2	27.0	Supp Irr	Well #1	09-1-1973
1	s	25	E	35	NW	SE	4500		20.5	Supp Irr	Well #1	09-1-1973	POU	2	s	25	E	2	sw	NE	500		31.5	Supp Irr	Well #1	09-1-4973
1	s	25	E	35	sw	SE	4500		40.0	Supp Irr	Well #1	09-1-1973	POU	2	s	25	E	2	SE	NE	500		0.5	Supp Irr	1	
1	s	25	E	35	SE	SE	4500		26.8	Supp Irr	Well #1	09-1-1973	POU	2	s	25	E	2	NE	NW	500	3	1.3	Supp Irr	Well #1	09-1-1973
2	s	25	E	2	NE	NE	500	1	12.8	Supp Irr	Well #1	09-1-1973	POU	2	s	25	E	2	NW	NW	500		30.0	Supp Irr	Well #1	09-1-1973
2	s	25	E	2	NW	NE	500	2	28.7	Supp Irr	Well #1	09-1-1973	POU	2	s	25	E	2	sw	NW	500		32.7	Supp Irr	Well #1	09-1-1973
2	s	25	E	2	sw	NE	500		33.9	Supp Irr	Well #1	09-1-1973	POU	2	s	25	E	3	NE	NE	700	1	30.1	Supp Irr	Well #1	09-1-1973
2	s	25	E	2	SE	sw	500		8.3	Supp Irr	Well #1	09-1-1973	Pou	2	s	25	E	3	sw	NE	700		14.4	Supp Irr	Well #1	09-1-1973
2	s	25	E	2	NE	NW	500	3	5.3	Supp Irr	Well #1	09-1-1973		2	s	25	E	3	SE	NE	700		31.3	Supp Irr	Well #1	09-1-1973
									218.7	Supp Irr	Well #1	09-1-1973											236.4			
			_																							
			TC	)TA]	L AC	RES:			440.1				den de la companya d La companya de la comp				то	TAI	ACF	RES:			440.1			

# RECEIVED

OCT 1 4 2021

OWRD

District Temporary Transfer Application Supplemental Form A Page 38 of 58