



Oregon Water Resources Department 725 Summer Street NE, Suite A Salem Oregon 97301-1266 (503) 986-0900 www.wrd.state.or.us Application for District Temporary Water Right **Transfer** 

Please type or print legibly in dark ink. If your application is incomplete or inaccurate, we will return it to you. If any requested information does not apply to your application, insert "N/A" to indicate "Not Applicable." As you complete this form, please refer to notes and guidance included on the application. A summary of review criteria and procedures that are generally applicable to these applications is available at <u>www.wrd.state.or.us/OWRD/PUBS/forms.shtml</u>.

Application for the **2023** irrigation season.

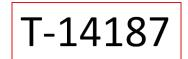
year

## 1. <u>APPLICANT/AGENT INFORMATION</u>

IRRIGATION DISTRICT		PHONE NO.	ADDITIONAL CONTACT NO.				
Columbia Improvement Distr	ict	541 481 9454					
ADDRESS			FAX NO.				
501 Columbia Ave NE							
CITY	STATE	ZIP	E-MAIL				
Boardman	OR	97818					
BY PROVIDING AN E-MAIL ADDRESS, CONSENT IS GIVEN TO RECEIVE ALL CORRESPONDENCE FROM THE							

DEPARTMENT ELECTRONICALLY. COPIES OF THE FINAL ORDER DOCUMENTS WILL ALSO BE MAILED.

AGENT/BUSINESS NAME			PHONE NO.	ADDITIONAL CONTACT NO.			
Willian Porfily			541 561 7259				
ADDRESS				FAX NO.			
P.O. Box 643							
CITY	STATE	ZIP	E-MAIL				
Stanfield	OR	97875	wporfily@gmail.con	<u>1</u>			
BY PROVIDING AN E-MAIL ADDRESS, CONSENT IS GIVEN TO RECEIVE ALL CORRESPONDENCE FROM THE							
DEPARTMENT ELECTRONICALLY. COPIES OF THE FINAL ORDER DOCUMENTS WILL ALSO BE MAILED.							





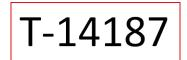
#### 2. PROPOSED CHANGE(S) TO WATER RIGHT(S)

• List <u>all</u> water rights to be affected by this transfer. Indicate the certificate, permit, decree or other identifying number(s) in the table below: If a certificate has been issued and reflects the current status of the water right, you need only list the certificate number. *(Attach additional pages as necessary.)* 

	Application / Decree	Permit / Previous Transfer	Certificate
1.	T-7890 and T-9290	8-37293	94872
2.			
3.	- /	- / -	
4.	- /	- / -	
5.	- /	- / -	
6.	- /	_ / _	

• Check <u>all</u> proposed change(s) included in this transfer application:

- $\boxtimes$  Place of Use  $\square$  Point of Diversion or Point of Appropriation
- □ Surface Water source to Ground Water source
- □ Character or Type of Use



#### 3. CONSULTATION WITH STATE AGENCIES, LOCAL GOVERNMENTS, AND TRIBAL GOVERNMENTS

Is this transfer application for a change in point of diversion in response to an emergency?

 $\Box$  Yes  $\boxtimes$  No

Has the district conferred with the Oregon Department of Fish and Wildlife, Division of State Lands, and affected local governments (e.g., county, city, municipal corporation), and tribal governments about the proposed point of diversion change?  $\Box$  Yes  $\boxtimes$  No Not Applicable

If "**Yes**", for any of the above, list the agency or government name and the name and phone number of the appropriate contact person:

Agency/ Gov't Name:	Contact Name:	Phone:
Agency/ Gov't Name:	Contact Name:	Phone:
Agency/ Gov't Name:	Contact Name:	Phone:
Agency/ Gov't Name:	Contact Name:	Phone:
Agency/ Gov't Name:	Contact Name:	Phone:

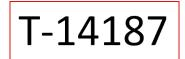
#### <u>4. CONSENT FOR A CHANGE IN TYPE OF USE OF A WATER RIGHT TO</u> <u>STORE WATER</u>

Is this transfer application for a change in type of use of a water right to store water?

 $\Box$  Yes  $\boxtimes$  No

Has the district received written consent to the change from the operator of the reservoir if different than the district, or from the appropriate federal agency if the water right to store water is issued in the name of a federal governmental agency?  $\Box$  Yes  $\Box$  No Not Applicable

If "Yes", for any of the above, label and attach a dated and signed copy of the written consent.



## **5. ATTACHMENTS**

Check each of the following attachments included with this application. The application will be returned if all required attachments are not included.

Supplemental Form A –	Supplemental Water Right Statement				
<ul> <li>Description of Proposed Change(s) to a Water Right</li> <li>☑ A separate Supplemental Form A is enclosed for each water right to be affected by this transfer.</li> <li>Map</li> </ul>	<ul> <li>A written statement, if applicable, identifying supplemental water rights that will not be transferred, but remain unexercised at the authorized place of use during the irrigation season.</li> <li>Water Well Reports/Well Logs: N/A</li> </ul>				
<ul> <li>Temporary Transfer         <ul> <li>A map meeting the requirements of OAR 690-385-3300 must be included but need not be prepared by a Certified Water Right Examiner.</li> </ul> </li> <li>Consent to Transfer         <ul> <li>A copy of the written consent, if applicable, for a change in type of use of a water right to store water.</li> </ul> </li> </ul>	<ul> <li>The application is for a change from surface water to ground water and copies of all water well reports are attached.</li> <li>Water well reports are not available and attached is a description of construction details including well depth, static water level, and information necessary to establish the ground water body developed or proposed to be developed.</li> <li>The application is for a surface water transfer and water well reports are not required.</li> </ul>				
	Fees:				
	Amount enclosed: \$1245.00 See the Department's Fee Schedule at <u>www.wrd.state.or.us</u> or call (503) 986-0900.				

## **6. SIGNATURES**

The district certifies the following:

- (1) The water right(s) proposed for transfer is a water right(s) subject to transfer and has not been forfeited for nonuse under ORS 540.610;
- (2) Each user affected by the proposed transfer has provided written authorization for the transfer and such authorization is on file with the district; and
- (3) The district has notified each affected user that the Department may condition or reject the transfer at any time to the extent necessary too avoid injury to an existing water right, and that the use of water on lands from which the water right is transferred (authorized place of use) and at the proposed place of use during the same irrigation season or calendar year may subject both the user and district to civil penalties.

On beha his application is true and accurate.

n behalf of the district, I affirm that th	e information contained in t
	Mark Maynard
District Manager signature	name (print)

By my signature below I am providing written authorization for the transfer.

Authorized Landowner

## Frank Tiegs

name (print)

date

date

#### Before submitting your application to the Department, be sure you have:

- Answered each question completely.
- Included all the required attachments.
- Included a check payable to the Oregon Water Resources Department for the appropriate amount.

Page 4 of 4

Last Revised April 2017 T-14187





## **District Temporary Water Right Transfer Application**

## **Supplemental Form A**

### **DESCRIPTION OF PROPOSED CHANGE(S) TO A WATER RIGHT**

*List only <u>one</u> water right per page.* A <u>separate Supplemental Form A</u> must be completed for <u>each</u> certificate, permit, decree, or other right involved in the proposed transfer.

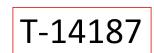
Attach additional copies of Supplemental Form A as needed to describe other certificates, permits, decrees or other rights involved in this transfer.

• Certificate Number or other identifying number:94872

Point of Diversion or Appropriation	Place of Use	Character of Use
<ul> <li>Change to facilitate a change in Place of Use (The old point of diversion or appropriation will <u>not</u> be used for the portion of the water right affected by the transfer.)</li> <li>Surface Water to Ground Water (A new point of appropriation will be used instead of the old point of diversion. The old point of diversion will <u>not</u> be used.)</li> <li>Change in Point of Diversion in Response to an Emergency</li> </ul>	<ul> <li>□ <u>All</u> of the right will be exercised at a different location than currently authorized (Use of water at the current location will be discontinued.)</li> <li>☑ Only a <u>portion</u> of the right will be exercised at a different location than currently authorized (Use of water at the current location will be discontinued.)</li> </ul>	<ul> <li>Proposed new use:</li> <li>Change a water right to Store Water</li> <li>Diminish an irrigation water right (primary) to a supplemental water right</li> </ul>

#### 1. TYPE OF CHANGE(S) PROPOSED

(Check *all* that apply.)





## 2. CURRENT WATER RIGHT INFORMATION

Water Right Subject to Transfer (check and complete <u>one</u> of the following):

	Certificated Right	94872	S-37293	
	Certificated Right	Certificate Number	Permit Number or Decree Name	
	Adjudicated,			
	Non-certificated Right	Name of Decree	Page Number	
	Permit for which Proof has	-		
	been Approved	Permit Number	Date Claim of Beneficial Use Submitted	
	Transferred Right for which	-		
L P	Proof has been Filed	Previous Transfer Number	Date Claim of Beneficial Use Submitted	

- Name on Permit, Certificate, or Decree: Connecticut General Life Insurance Co.
- County: Morrow
- Authorized Use(s) to be Affected by Transfer: Irrigation
- Priority Date(s): February 7, 1974

If there are **multiple Priority Dates** identified on the water right, any information provided on **pages 3 through 6** of this form **must identify** which priority date is associated with each of the authorized and proposed points of diversion or appropriation and places of use.

• Source(s) of Water to be Affected by Transfer: Columbia River

If there are **multiple Sources** listed on the water right, any information provided on **pages 3** through 6 of this form **must identify** which source is associated with each of the authorized and proposed points of diversion or appropriation and places of use.

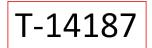
#### For applications proposing a Change in Place of Use or Character of Use:

• Are there **Other Water Rights**, Permits or Ground Water Registrations associated with this land?

 $\Box$  Yes  $\Box$  No  $\Box$  N/A – No Change in Place of Use or Character of Use

If "Yes", what are the Permit, Registration or Certificate Numbers?

Pursuant to ORS 540.510, <u>any "layered" water use or a right that is supplemental to a</u> <u>primary right proposed for transfer</u> **must be included in the transfer or be cancelled**, except as provided in OAR 690-380-2240(5).





The following information **must be provided** <u>only</u> for those points of diversion or appropriation that **are involved in the transfer** (i.e., <u>list only the portion of the water right you propose to transfer</u>.) Attach additional pages as necessary.

A Point of Diversion (POD) describes the location of diversion from a surface water source. A Point of Appropriation (POA) describes the location of appropriation from a ground water source or well.

If a point of diversion or appropriation is not numbered on the decree or water right certificate or permit, assign it a unique number in the following table (e.g. POD #1 or POA(well) #1). Use the number to refer to the point of diversion or appropriation serving the place of use described in Table I (Authorized Place of Use) and Table II (Proposed Place of Use).

#### Location of Existing Authorized Point(s) of Diversion or Appropriation to be Changed:

(i.e., the allowed point(s) of diversion or appropriation listed on the water right that will be affected by the proposed transfer, the "OFF or FROM" point(s) of diversion or appropriation)

Government lot(GOV"TLOT) and donation land claim numbers (DLC) must be included in the table below **only** if the information is reflected on the existing water right.

IF POA, OWRD WELL LOG ID NO. (OR WELL ID TAG NO. L)	POD# or POA#	TWP	RNG	SEC	QQ	DLC	GOV'T LOT	MEASURED DISTANCES
	POD	4 N	25 E	2	NE NW		7	150 ft S and 2990 ft W from the NE Cor of Sec 2



Does the water right being transferred involve a ground water source(s)?

 $\square$  Yes  $\square$  No (Surface water source only.)

If "Yes", for <u>each</u> authorized point of appropriation (well) involved, you must either:

- *A.* Supply a copy of the well log(s) for <u>each</u> point of appropriation that is **clearly labeled** and associated with the corresponding well in the table above and on the accompanying application map. (<u>NOTE</u>: You may search for well logs on the Department's web page at: <u>http://www.wrd.state.or.us</u>)
  - <u>or</u>

*B.* If a well log is <u>not</u> available, you must describe the construction of the authorized point of appropriation by completing the table below. Attach additional copies as necessary.

# **NOT APPLICABLE**

#### Construction of Existing Authorized Point(s) of Appropriation – (Only needed if <u>no</u> well log is available.)

Wells in this listing must be **clearly tied** to corresponding well location(s) described in the table above and shown on the accompanying application map.

OWRD WELL NO. AS IDENTIFIED IN TABLE ABOVE	DIAMETER	TYPE AND SIZE OF CASING	NO. OF FEET OF CASING	INTERVALS CASING IS PERFORATED (IN FEET)	SEAL DEPTH	EST. DEPTH TO WATER	EST. DEPTH TO WATER BEARING STRATUM	TYPE OF ACCESS PORT OR MEASURING DEVICE	TOTAL WELL DEPTH



The following information **must be provided** <u>only</u> for those places of use that **are involved in the transfer (i.e.,** <u>list only the portion of the water right</u> <u>you propose to transfer.</u>) Attach additional pages as necessary.

#### Location of Existing Authorized Place of Use to be Affected:

(i.e., the allowed lands listed on the water right that will be affected by the proposed transfer, the "OFF or FROM" lands)

Government lot and donation land claim numbers must be included in the tables below **only** if the information is reflected on the existing water right.

	TABLE I. – AUTHORIZED PLACE OF USE											
				LEGAL DESCRIPTION								
POD# or POA#	PRIORITY DATE	USE	ТWР	RNG	SEC	QQ	DLC	GOV'T LOT	TAX LOT	ACRES	USER NAME	DINN
POD	2/7/1974	Irrig	<b>3N</b>	<b>26E</b>	30	SWNW		No 2 46.52	511	27.2	River Crest Farm	
POD	2/7/1974	Irrig	<b>3N</b>	<b>26E</b>	30	SENW		NO 1 80	511	29.6	River Crest Farm	
POD	2/7/1974	Irrig	<b>3N</b>	<b>26E</b>	30	NESW		NO 1 80	511	25.6	River Crest Farm	
POD	2/7/1974	Irrig	3N	26E	30	NWSW		No 2 46.66	511	30.8	River Crest Farm	
POD	2/7/1974	Irrig	<b>3N</b>	<b>26E</b>	30	SWSW		No 2 46.73	511	38.4	River Crest Farm	
POD	2/7/1974	Irrig	<b>3N</b>	<b>26E</b>	30	SESW		NO 1 80	511	28.0	River Crest Farm	
POD	2/7/1974	Irrig	<b>3N</b>	<b>26E</b>	31	NENW		NO 1 80	511	25.2	River Crest Farm	
POD	2/7/1974	Irrig	<b>3N</b>	<b>26E</b>	31	NWNW		No 2 46.74	511	35.6	River Crest Farm	
POD	2/7/1974	Irrig	<b>3N</b>	<b>26E</b>	31	SWNW		No 2 46.71	511	38.0	River Crest Farm	
POD	2/7/1974	Irrig	<b>3N</b>	<b>26E</b>	31	SENW		NO 1 80	511	24.0	River Crest Farm	
POD	2/7/1974	Irrig	<b>3N</b>	<b>26E</b>	31	NESW		NO 1 80	511	24.8	River Crest Farm	
POD	2/7/1974	Irrig	<b>3N</b>	<b>26E</b>	31	NWSW		No 2 46.67	511	37.6	River Crest Farm	
POD	2/7/1974	Irrig	<b>3N</b>	<b>26E</b>	31	SWSW		No 2 46.4	511	36.8	River Crest Farm	
POD	2/7/1974	Irrig	<b>3N</b>	<b>26E</b>	31	SESW		NO 1 80	511	21.2	River Crest Farm	
										422.8		
		<u> </u>	<u> </u>		<u> </u>		<u> </u>		TOTAL:	422.8		





## **<u>3. PROPOSED CHANGES TO THE WATER RIGHT</u>**

Describe proposed changes to the water right involving point(s) of diversion and/or appropriation necessary to facilitate a change in place of use. Measured distances described below should accurately correspond to the points shown on the accompanying application map. Attach additional pages as necessary.

## Location of Proposed Point(s) of Diversion or Appropriation:

(i.e., the "ON or TO" point(s) of diversion or appropriation)

(*NOTE*: Complete this table **only** if a <u>Change in Point of Diversion or Appropriation</u> is being proposed to facilitate a Change in Place of Use.)

IF POA, OWRD WELL LOG ID NO. (OR WELL ID TAG NO. L)	POD# or POA#	TWP	RNG	SEC	QQ	DLC	GOV'T LOT	MEASURED DISTANCES

# **NOT APPLICABLE**

T-14187



If there are proposed point(s) of appropriation (wells) listed in the table above, are the well(s) already constructed?

 $\Box$  Yes  $\Box$  No  $\boxtimes$  N/A – No proposed well(s) listed above. **NOT APPLICABLE** 

If "**Yes**", attach and **clearly label** the corresponding well log(s) for <u>each</u> proposed well, **or** if well log(s) are <u>**not**</u> available, describe the construction of the well(s) using the table below. (<u>NOTE:</u> You may search for well logs on the Department's web page at: <u>http://www.wrd.state.or.us</u>)

If "No", describe the anticipated construction for the proposed well(s) in the following table:

## Construction of Proposed Point(s) of Appropriation or Well(s)

Wells in this listing must be clearly tied to corresponding well location(s) described in the table above and shown on the accompanying application map.

OWRD WELL NO. AS IDENTIFIED IN TABLE ABOVE	DIAMETER	TYPE AND SIZE OF CASING	NO. OF FEET OF CASING	INTERVALS CASING IS PERFORATED (IN FEET)	SEAL DEPTH	EST. DEPTH TO WATER	EST. DEPTH TO WATER BEARING STRATUM	TYPE OF ACCESS PORT OR MEASURING DEVICE	TOTAL WELL DEPTH



Describe proposed changes to the water right involving place of use. Information described below should accurately correspond to the proposed place of use shown on the accompanying application map. Attach additional pages as necessary.

TABLE II. – PROPOSED PLACE OF USE												
POD#				LEGAL DESCRIPTION								
or	PRIORITY							GOV'T				
POA#	DATE	USE	TWP	RNG	-	QQ	DLC	LOT	TAX LOT	ACRES	USER NAME	DINN
POD	2/7/1974	Irrig	3N	<b>26E</b>	29	NESW			1513	33.9	River Crest Farm	
POD	2/7/1974	Irrig	<b>3</b> N	<b>26E</b>	29	NWSW			1513	27.8	River Crest Farm	
POD	2/7/1974	Irrig	<b>3</b> N	<b>26E</b>	<b>29</b>	SWSW			1513	26.8	River Crest Farm	
POD	2/7/1974	Irrig	<b>3N</b>	<b>26E</b>	<b>29</b>	SESW			1513	31.3	River Crest Farm	
POD	2/7/1974	Irrig	<b>3N</b>	<b>26E</b>	29	NESE			1513	12.8	River Crest Farm	
POD	2/7/1974	Irrig	3N	<b>26E</b>	29	NWSE			1513	40.0	River Crest Farm	
POD	2/7/1974	Irrig	<b>3N</b>	<b>26E</b>	29	SWSE			1513	22.0	River Crest Farm	
POD	2/7/1974	Irrig	3N	<b>26E</b>	29	SESE			1513	0.4	River Crest Farm	
POD	2/7/1974	Irrig	3N	<b>26E</b>	32	NWNE			1513	27.0	River Crest Farm	
POD	2/7/1974	Irrig	3N	<b>26E</b>	32	SWNE			1513	7.0	River Crest Farm	
POD	2/7/1974	Irrig	3N	<b>26E</b>	32	NENW			1513	40.0	River Crest Farm	
POD	2/7/1974	Irrig	3N	<b>26E</b>	32	NWNW			1513	17.5	River Crest Farm	
POD	2/7/1974	Irrig	3N	<b>26E</b>	32	SWNW			1513	8.2	River Crest Farm	
POD	2/7/1974	Irrig	3N	<b>26E</b>	32	SENW			1513	35.3	River Crest Farm	
POD	2/7/1974	Irrig	3N	<b>26E</b>	32	NESW			1513	40.0	River Crest Farm	
POD	2/7/1974	Irrig	3N	<b>26E</b>	32	NWSW			1513	24.5	River Crest Farm	
POD	2/7/1974	Irrig	3N	<b>26E</b>	32	SWSW			1513	5.3	River Crest Farm	
POD	2/7/1974	Irrig	3N	<b>26E</b>	32	SESW			1513	14.5	River Crest Farm	
POD	2/7/1974	Irrig	3N	<b>26E</b>	32	NWSE			1513	8.3	River Crest Farm	
POD	2/7/1974	Irrig	3N	<b>26E</b>	32	SWSE			1513	0.2	River Crest Farm	
	TOTAL:											

## Location of Proposed Place of Use: (i.e., the "ON or TO" lands)

