


Oregon Water Resources Department 725 Summer Street NE, Suite A Salem Oregon 97301-1266 (503) 986-0900 www.wrd.state.or.us



Please type or print legibly in dark ink. If your application is incomplete or inaccurate, we will return it to you. If any requested information does not apply to your application, insert "N/A" to indicate "Not Applicable." As you complete this form, please refer to notes and guidance included on the application. A summary of review criteria and procedures that are generally applicable to the application is available at www.wrd.state.or.us/OWRD/PUBS/forms.shtml#app criteria review.

# **1A. APPLICANT INFORMATION**

IRRIGATION DISTI Swalley Irrigation D			PHONE NO. 541-388-0658	ADDITIONAL CONTACT NO.
ADDRESS 64672 Cook Ave., St			1 541 200 0020	COUNTY Deschutes
CITY Bend	STATE OR	ZIP 97703	E-MAIL kathy@swalley.co	m
BY PROVIDING AN	,		IVEN TO RECEIVE ALL	CORRESPONDENCE FROM THE ENTS WILL ALSO BE MAILED.

Change in Place of Use Only

### **1B. AGENT INFORMATION**

AGENT/BUSINESS NAM	ИЕ		PHONE NO.	ADDITIONAL CONTACT NO.
ADDRESS			I	FAX NO.
CITY	STATE	ZIP	E-MAIL	
BY PROVIDING AN	E-MAIL ADDRESS,	CONSENT IS	GIVEN TO RECEIVE ALL	CORRESPONDENCE FROM THE

DEPARTMENT ELECTRONICALLY. COPIES OF THE FINAL ORDER DOCUMENTS WILL ALSO BE MAILED.

= 14365 -

1

# 2. PROPOSED CHANGE(S) TO WATER RIGHT(S)

DEC 0 8 2023

OWRD

RECEMED

List <u>all</u> water rights to be affected by this transfer. Indicate the certificate, permit, decree or other identifying number(s) in the table below: (Attach additional pages of necessary.)

	Certificate	Permit / Previous Transfer	Decree
1.	74145	-2023 - 1	Swalley Irrigattion District - Vol. 12 at pg 282 and Vol. 16 at pg 148 & 396. Priority date is September 1, 1899
2.		-	
3.		-	
4.		-	
5.		-	
6.		-	

# 3. ATTACHMENTS

Check each of the following **attachments** included with this application. The application will be returned if all required attachments are not included.

#### Supplemental Form A -Fees: 136000 Amount enclosed: \$ Description of Proposed Change(s) to See the Department's Fee Schedule at a Water Right www.wrd.state.or.us or call (503) 986-0900. A separate Supplemental Form A is enclosed for each water right to be affected by this Land Use Compatibility Statement transfer. The Land Use Information Form is not required Map if water is to be diverted, conveyed and/or used Permanent Transfer only on federal lands or if ALL of the following A map meeting the requirements of OAR 690apply: a) a change in place of use only, b) a 385-3300 must be included but need not be change that does not involve the placement or prepared by a Certified Water Right Examiner modification of structures, c) the use of water is (CWRE). for irrigation only and d) the use is located within an irrigation district or an exclusive farm use zone.

# 4. SIGNATURES

The district certifies the following:

- (1) The water rights proposed for transfer are water rights subject to transfer and are not subject to forfeiture for nonuse under ORS 540.610;
- (2) Each user affected by the proposed transfer has provided written authorization for the transfer and such authorization is on file with the district;
- (3) For lands which are no longer irrigated or susceptible of irrigation that are included in this transfer under the authority of ORS 540.572 and OAR 690-385-5000, notices as required under ORS.572 and OAR 690-385-5100 have been given to the user and any security interest holder of record of intent to transfer the right and the user was provided an

opportunity to resolve the matter in the manner described by ORS 540.572 and OAR 690-385-5400 and 690-385-5600.

(4) On behalf of the district, I affirm to the best of my knowledge the information contained in this application is true and accurate.

District Manager signature

OR

Authorized District Representative signature

name (print)

name (print)

En Chutners

date

1

#### Before submitting your application to the Department, be sure you have:

- Answered each question completely.
- Included all the required attachments.
- Included a check payable to the Oregon Water Resources Department for the appropriate amount.

4

23

143

65 - May 2020

OWRD E-RECEIVED
01/11/2024
AMENDED

# 4. PROPOSED CHANGES TO THE WATER RIGHT

The district proposes to change the place of use of the described water rights from the authorized location listed in Table I to the location listed in Table II.

	TABLE I – AUTHORIZED PLACE OF USE (POU)											
CERTIFICATE	- Yali Sir				23.6		LEGAL DES	CRIPTI	ON			
DECREE or PERMIT	POD / POA #	PRIORITY DATE	USE	TWP	RNG	SEC	QQ	DLC	GOV'T LOT	TAX LOT	ACRES	USER NAME
74145	3 & 15	September 1, 1899	IRR	17	12	08	SE/NE			00700	.08	Bertrand Combre & Julie Langou
74145	3 & 15	September 1, 1899	IRR	17	12	09	SW/NW			00700	.10	Bertrand Combre & Julie Langou
74145	3 & 15	September 1, 1899	IRR	16	12	33	NW/NE			00207	.70	Kenneth & Vicki Morris
74145	3 & 15	September 1, 1899	IRR	16	12	27	SE/NE			01700	.24	Quitclaim – Swalley ID – Due
74145	3 & 15	September 1, 1899	IRR	16	12	27	SE/NE			01800	.41	Quitclaim – Swalley ID – Due
74145	3 & 15	September 1, 1899	IRR	16	12	01	SE/SE			00700	.35	Quitclaim - Swalley ID - Walton
74145	3 & 15	September 1, 1899	IRR	17	12	08	SW/NE			03800	.20	Shawn & Bonnie Varner
74145	R-11	September 1, 1899	IRR	16	12	29	SW/SW	· · · · · · · · · · · · · · · · · · ·		03600	.32	Ben & Sarah Duenwald
74145	R-11	September 1, 1899	IRR	16	12	30	SE/SE			03600	.22	Ben & Sarah Duenwald
74145	3 & 15	September 1, 1899	IRR	16	12	20	SW/NE			00500	.55	Randy Marchbanks
74145	3 & 15	September 1, 1899	IRR	17	12	08	NE/NE			00100	.73	Matthew Sabelman
74145	3 & 15	September 1, 1899	IRR	16	12	29	SE/NW			01402	.08	Donald Miller
74145	3 & 15	September 1, 1899	IRR	17	12	05	SW/NE			02401	1.30	Michael & Leslie Premus
74145	3 & 15	September 1, 1899	IRR	17	12	09	SW/SE			03800	.04	Brett & Tiffani Watson
74145	3 & 15	September 1, 1899	IRR	16	12	29	SE/NE			00200	.70	Back Forty LLC
74145	3 & 15	September 1, 1899	IRR.	16	12	29	SE/NE			00202	.11	Back Forty LLC
74145	3 & 15	September 1, 1899	IRR	16	12	29	SE/NE			00203	.19	Back Forty LLC
74145	3 & 15	September 1, 1899	IRR	17	12	16	NW/NE			00600	.19	Crystal Schweizerhof
74145	3 & 15	September 1, 1899	IRR	16	12	29	NE/NW			00400	.45	Adams Gilbert Trust/Clayton Adams & Deborah Rief-Adams
74145	3 & 15	September 1, 1899	IRR	17	12	04	NW/SE			00511	.43	Mark Lee
74145	3 & 15	September 1, 1899	IRR	16	12	29	SE/NW			02100	.10	Kunze Quinn Trust
74145	3 & 15	September 1, 1899	IRR	16	12	29	SW/NW			02100	.20	Kunze Quinn Trust
74145	3 & 15	September 1, 1899	IRR	17	12	16	NW/NE			02800	.02	Kenneth D. Dority
74145	3 & 15	September 1, 1899	IRR	17	12	16	SW/NE			02800	.28	Kenneth D. Dority
74145	3 & 15	September 1, 1899	IRR	17	12	16	SW/NE			00400	.27	Kimberly Weber Evans Trust

										01/11/2024
	3	Υ	E		1	1 <sup>0</sup>	a) (	9.	020	AMENDED
74145	3 & 15	September 1, 1899	IRR	16	12	28	NE/SW	00500	.09	Gardner R Martin & Daisy Lee Martin Revocable Trust
74145	3 & 15	September 1, 1899	IRR	16	12	28	NW/SW	00500	.03	Gardner R Martin & Daisy Lee Martin Revocable Trust
74145	3 & 15	September 1, 1899	IRR	17	12	04	NW/NE	00227	.37	McKeage Bypass Trust & McKeage Survivors Trust
74145	3 & 15	September 1, 1899	IRR	17	12	04	SW/NE	00227	.03	McKeage Bypass Trust & McKeage Survivors Trust
74145	3 & 15	September 1, 1899	IRR	16	12	32	SE/SW	00712	.21	Frank Hanson & Anissa Wiseman
74145	3 & 15	September 1, 1899	IRR	16	12	20	NW/SE	01100	1.10	Cindy Dale
74145	3 & 15	September 1, 1899	IRR	16	12	14	NE/NW	00700	1.82	Frank J. Brian & Carol J. Brian
74145	3 & 15	September 1, 1899	IRR	16	12	14	NE/NW	00703	.68	Frank J. Brian & Carol J. Brian
74145	R-11	September 1, 1899	IRR	16	12	30	SE/SE	04700	.12	Dunn Revocable Trust – James M. Dunn & Diane L Dunn
74145	R-11	September 1, 1899	IRR	16	12	29	SW/SW	04700	.38	Dunn Revocable Trust – James M. Dunn & Diane L Dunn
74145	3 & 15	September 1, 1899	IRR	16	12	14	NW/NE	00600	.82	Kevin D. Thompson Living Trust
74145	3 & 15	September 1, 1899	IRR	17	12	05	SE/SW	 00700	.60	Brian & Sandra Kennel
74145	3 & 15	September 1, 1899	IRR	17	12	08	SE/NE	01000	.64	Brian & Sandra Kennel
74145	3 & 15	September 1, 1899	IRR	15	12	36	SE/SW	01510	.80	TSSP, LLC
74145	3 & 15	September 1, 1899	IRR	17	12	17	NW/SW	00703	.15	Kenneth Sherrill
74145	3 & 15	September 1, 1899	IRR	17	12	03	NE/SW	00102	.69	F.S.M.H.P, LLC
74145	3 & 15	September 1, 1899	IRR	17	12	03	NW/SW	00102	1.22	F.S.M.H.P, LLC
74145	3 & 15	September 1, 1899	IRR	17	12	03	SW/SW	00102	.04	F.S.M.H.P, LLC
74145	3 & 15	September 1, 1899	IRR	16	12	20	SW/NE	00701	.24	Chassen & Daniel Ortiz
74145	3 & 15	September 1, 1899	IRR	16	12	27	SW/SE	00602	.53	Larry & Candice Baldwin
74145	3 & 15	September 1, 1899	IRR	17	12	20	NE/NE	00409	.25	Quitclaim – Swalley ID – Empire A
74145	3 & 15	September 1, 1899	IRR	16	12	20	NW/SE	01105	.30	Richard & Colleen Franks
74145	3 & 15	September 1, 1899	IRR	17	12	16	SW/SE	01800	.10	Robert Reader & Christine Reader Revocable Trust
74145	3 & 15	September 1, 1899	IRR	16	12	20	SW/NE	00400	.54	Brodie Meyer
74145	3 & 15	September 1, 1899	IRR	17	12	08	SW/NE	03700	.12	Thomas & Vicky Hanna
74145	3 & 15	September 1, 1899	IRR	17	12	05	SW/SW	00900	.17	Delmar & Delores Kennel Joint Trust
74145	3 & 15	September 1, 1899	IRR	16	12	21	NW/NW	00203	.95	Dry Fly Trust – Marco & Mallory Ugas - Trustee
74145	3 & 15	September 1, 1899	IRR	16	12	29	NE/NW	 00200	.35	Jacob Hartley & Jacqueline Smith
74145	3 & 15	September 1, 1899	IRR	17	12	05	NW/NW	 02002	.33	Gary & Jill Johansen
74145	R-11	September 1, 1899	IRR	16	12	29	SW/SW	 03402	1.00	Ryan & Randi Duble

OWRD E-RECEIVED

											01/11/2024
74145	3 & 15	September 1, 1899	IRR	17	12	05	NW/NE	01900	.46	Mose Lenowitz	AMENDED
74145	3 & 15	September 1, 1899	IRR	16	12	32	SE/SW	00706	.51	Kayla Jeffrey	
74145	3 & 15	September 1, 1899	IRR	16	12	32	SE/SW	00713	.11	Kayla Jeffrey	
				!				TOTAL:	24.01		

OWRD E-RECEIVED

CERTIFICATE						I	EGAL DES	SCRIPTI	ION			A SALE OF A DESCRIPTION OF A
DECREE or PERMIT	POD / POA #	PRIORITY DATE	USE	TWP	RNG	SEC	QQ	DLC	GOV'T LOT	TAX LOT	ACRES	USER NAME
74145	3 & 15	September 1, 1899	IRR	17	12	09	SW/NW			00700	.18	Bertrand Combre & Julie Langou
74145	3 & 15	September 1, 1899	IRR	16	12	33	NW/NE			00207	1.70	Kenneth & Vicki Morris
74145	3 & 15	September 1, 1899	IRR	17	12	08	SW/NE			03800	.20	Shawn & Bonnie Varner
74145	R-11	September 1, 1899	IRR	16	12	30	SE/SE			03600	.54	Ben & Sarah Duenwald
74145	3 & 15	September 1, 1899	IRR	16	12	20	SW/NE			00500	.55	Randy Marchbanks
74145	3 & 15	September 1, 1899	IRR	17	12	08	NE/NE			00100	.73	Matthew Sabelman
74145	3 & 15	September 1, 1899	IRR	16	12	29	SE/NW			01402	.08	Donald Miller
74145	3 & 15	September 1, 1899	IRR	17	12	05	SW/NE			02401	1.30	Michael & Leslie Premus
74145	3 & 15	September 1, 1899	IRR	17	12	09	SW/SE			03800	.04	Brett & Tiffani Watson
74145	3 & 15	September 1, 1899	IRR	16	12	29	SE/NE			00203	1.00	Back Forty LLC
74145	3 & 15	September 1, 1899	IRR	17	12	16	NW/NE			00600	.19	Crystal Schweizerhof
74145	3 & 15	September 1, 1899	IRR	16	12	29	NE/NW			00400	.45	Adams Gilbert Trust/Clayton Adams & Deborah Rief-Adams
74145	3 & 15	September 1, 1899	IRR	17	12	04	NW/SE			00511	.43	Mark Lee
74145	3 & 15	September 1, 1899	IRR	16	12	29	SE/NW			02100	.30	Kunze Quinn Trust
74145	3 & 15	September 1, 1899	IRR	17	12	16	NW/NE			02800	.30	Kenneth D. Dority
74145	3 & 15	September 1, 1899	IRR	17	12	16	SW/NE			00400	.27	Kimberly Weber Evans Trust
74145	3 & 15	September 1, 1899	IRR	16	12	28	NE/SW			00500	.06	Gardner R Martin & Daisy Lee Martin Revocable Trust
74145	3 & 15	September 1, 1899	IRR	16	12	28	NW/SW			00500	.06	Gardner R Martin & Daisy Lee Martin Revocable Trust
74145	3 & 15	September 1, 1899	IRR	17	12	04	NW/NE			00227	.40	McKeage Bypass Trust & McKeage Survivors Trust
74145	3 & 15	September 1, 1899	IRR	16	12	32	SE/SW			00712	.21	Frank Hanson & Anissa Wiseman
74145	3 & 15	September 1, 1899	IRR	16	12	20	NW/SE			01100	1.10	Cindy Dale
74145	3 & 15	September 1, 1899	IRR	16	12	14	NE/NW			00700	.84	Frank J. Brian & Carol J. Brian
74145	3 & 15	September 1, 1899	IRR	16	12	14	NE/NW			00703	1.66	Frank J. Brian & Carol J. Brian
74145	<b>R-11</b>	September 1, 1899	IRR	16	12	30	SE/SE			04700	.37	Dunn Revocable Trust – James M. Dunn & Diane L Dunn
74145	R-11	September 1, 1899	IRR	16	12	29	SW/SW			04700	.13	Dunn Revocable Trust – James M. Dunn & Diane L Dunn
74145	3 & 15	September 1, 1899	IRR	16	12	14	NW/NE			00600	.82	Kevin D. Thompson Living Trust
74145	3 & 15	September 1, 1899	IRR	17	12	05	SE/SW			00700	.60	Brian & Sandra Kennel
74145	3 & 15	September 1, 1899	IRR	17	12	08	SE/NE			01000	.64	Brian & Sandra Kennel

4145       3 & 15       Sept         4145       3 & 15       Sept	eptember 1, 1899 eptember 1, 1899	IRR IRR IRR IRR IRR IRR IRR IRR IRR IRR	17 16 17 17 16 16 17 16 17 16 16 16	12         12	20         16         20         08         05         21         29         05         29         05         32	SW/SE       SW/NE       SW/NE       SW/SW       SW/SW       NW/NW       NW/NW       NW/SW       NW/SW       NW/NE       SE/SW	01105 01800 00400 03700 00900 00203 00200 02002 03400 01900 00706 00713	.30 .10 .54 .12 .17 .95 .35 .33 1.00 .46 .51 .11	Richard & Colleen Franks         Robert Reader & Christine         Reader Revocable Trust         Brodie Meyer         Thomas & Vicky Hanna         Delmar & Delores Kennel Jon         Trust         Dry Fly Trust – Marco & Ma         Ugas - Trustee         Jacob Hartley & Jacqueline S         Gary & Jill Johansen         Walter & Jacqueline Babcoch         Trust         Mose Lenowitz         Kayla Jeffrey         Kayla Jeffrey
4145       3 & 15       Sept         4145       3 & 15       Sept	eptember 1, 1899 eptember 1, 1899	IRR IRR IRR IRR IRR IRR IRR IRR IRR	16           17           17           16           16           16           17           16           17           16           17           16           17           16	12 12 12 12 12 12 12 12 12 12 12 12	16 20 08 05 21 29 05 29 05 32	SW/SESW/NESW/NESW/SWSW/SWNW/NWNE/NWNW/NWNW/SWNW/SWSE/SW	01800 00400 03700 00900 00203 00200 02002 03400 01900 00706	.30 .10 .54 .12 .17 .95 .35 .33 1.00 .46 .51	Richard & Colleen FranksRobert Reader & ChristineReader Revocable TrustBrodie MeyerThomas & Vicky HannaDelmar & Delores Kennel JoTrustDry Fly Trust – Marco & MaUgas - TrusteeJacob Hartley & Jacqueline SGary & Jill JohansenWalter & Jacqueline BabcoclTrustMose LenowitzKayla Jeffrey
4145       3 & 15       Sept	eptember 1, 1899 eptember 1, 1899	IRR IRR IRR IRR IRR IRR IRR IRR	16 17 17 16 16 17 16 17	12 12 12 12 12 12 12 12 12 12 12 12	16 20 08 05 21 29 05 29 05	SW/SESW/NESW/NESW/SWNW/NWNE/NWNW/NWNW/SWNW/SW	01800 00400 03700 00900 00203 00200 02002 03400 01900	.30 .10 .54 .12 .17 .95 .35 .33 1.00 .46	Richard & Colleen FranksRobert Reader & ChristineReader Revocable TrustBrodie MeyerThomas & Vicky HannaDelmar & Delores Kennel JoTrustDry Fly Trust – Marco & MaUgas - TrusteeJacob Hartley & Jacqueline SGary & Jill JohansenWalter & Jacqueline BabcoclTrustMose Lenowitz
4145       3 & 15       Sept         4145       R-11       Sept         4145       R-11       Sept	eptember 1, 1899 eptember 1, 1899 eptember 1, 1899 eptember 1, 1899 eptember 1, 1899 eptember 1, 1899 eptember 1, 1899	IRR IRR IRR IRR IRR IRR IRR	16           17           17           16           16           16           16           16           16           16	12 12 12 12 12 12 12 12 12 12 12	16 20 08 05 21 29 05 29	SW/SESW/NESW/NESW/SWNW/NWNW/NWNW/NWNW/NWNW/SW	01800 00400 03700 00900 00203 00200 02002 03400	.30 .10 .54 .12 .17 .95 .35 .33 1.00	Richard & Colleen FranksRobert Reader & ChristineReader Revocable TrustBrodie MeyerThomas & Vicky HannaDelmar & Delores Kennel JoTrustDry Fly Trust – Marco & MaUgas - TrusteeJacob Hartley & Jacqueline SGary & Jill JohansenWalter & Jacqueline BabcochTrust
4145       3 & 15       Sept	eptember 1, 1899 eptember 1, 1899 eptember 1, 1899 eptember 1, 1899 eptember 1, 1899	IRR IRR IRR IRR IRR	16 17 17 16 16	12 12 12 12 12 12 12	16 20 08 05 21 29	SW/SE SW/NE SW/NE SW/SW NW/NW NE/NW	01800 00400 03700 00900 00203 00200	.30 .10 .54 .12 .17 .95 .35	Richard & Colleen Franks Robert Reader & Christine Reader Revocable Trust Brodie Meyer Thomas & Vicky Hanna Delmar & Delores Kennel Jo Trust Dry Fly Trust – Marco & Ma Ugas - Trustee Jacob Hartley & Jacqueline S Gary & Jill Johansen
4145         3 & 15         Sept	eptember 1, 1899 eptember 1, 1899 eptember 1, 1899 eptember 1, 1899 eptember 1, 1899	IRR IRR IRR IRR IRR	16 17 17 16 16	12 12 12 12 12 12 12	16 20 08 05 21 29	SW/SESW/NESW/NESW/SWNW/NW	01800 00400 03700 00900 00203	.30 .10 .54 .12 .17 .95	Richard & Colleen FranksRobert Reader & ChristineReader Revocable TrustBrodie MeyerThomas & Vicky HannaDelmar & Delores Kennel JoTrustDry Fly Trust – Marco & MaUgas - Trustee
4145       3 & 15       Sept	eptember 1, 1899 eptember 1, 1899 eptember 1, 1899 eptember 1, 1899	IRR IRR IRR IRR	16 17 17 16	12 12 12 12 12 12	16 20 08 05	SW/SESW/NESW/NESW/SWNW/NW	01800 00400 03700 00900	.30 .10 .54 .12 .17	Richard & Colleen FranksRobert Reader & ChristineReader Revocable TrustBrodie MeyerThomas & Vicky HannaDelmar & Delores Kennel JoTrustDry Fly Trust – Marco & Ma
4145         3 & 15         Sept	eptember 1, 1899 eptember 1, 1899	IRR IRR	16 17	12 12 12	16 20 08	SW/SE SW/NE SW/NE	01800 00400 03700	.30 .10 .54 .12	Richard & Colleen FranksRobert Reader & ChristineReader Revocable TrustBrodie MeyerThomas & Vicky HannaDelmar & Delores Kennel JoTrust
4145         3 & 15         Sept	eptember 1, 1899	IRR	16	12 12	16 20	SW/SE SW/NE	01800	.30 .10 .54	Richard & Colleen FranksRobert Reader & ChristineReader Revocable TrustBrodie MeyerThomas & Vicky Hanna
4145         3 & 15         Sept	eptember 1, 1899	IRR	16	12 12	16 20	SW/SE	01800	.30 .10	Richard & Colleen Franks Robert Reader & Christine Reader Revocable Trust
4145         3 & 15         Sept	-			12	16	SW/SE		.30	Richard & Colleen Franks Robert Reader & Christine
4145         3 & 15         Sept					20	INWIDE	01105		
4145         3 & 15         Sept	eptember 1, 1899	IRR	16	12	20	NW/SE			Larry & Candice Daluwin
4145         3 & 15         Sept	eptember 1, 1899	IRR	16	12	27	SW/SE	00602	.78	Larry & Candice Baldwin
4145 3 & 15 Sept	eptember 1, 1899	IRR	16	12	20	SW/NE	00701	.24	Chassen & Daniel Ortiz
	eptember 1, 1899	IRR	17	12	03	SW/SW	00102	.05	F.S.M.H.P, LLC
-1-5 5 & 15 Sep	eptember 1, 1899	IRR	17	12	03	NW/SW	00102	1.02	F.S.M.H.P, LLC
4145 3 & 15 Sept	eptember 1, 1899	IRR	17	12	03	NE/SW	00102	.88	F.S.M.H.P, LLC
4145 3 & 15 Sept	eptember 1, 1899	IRR	17	12	17	NW/SW	00703	.15	Kenneth Sherrill
4145 3 & 15 Sept	eptember 1, 1899	IRR	15	12	36	SE/SW	01510	.80	TSSP, LLC

OWRD E-RECEIVED



Oregon Water Resources Department 725 Summer Street NE, Suite A Salem, Oregon 97301-1266 (503) 986-0900 www.wrd.state.or.us Notice of District Permanent Water Right **Transfer** 

Filing of this notice must occur prior to making the change and must be included in the district's permanent transfer application, which is due no later than the end of the calendar year.

# **1. APPLICANT INFORMATION**

District: Swalley Irrigation District

Contact Person: Kathy Ferguson

Phone: 541-388-0658

Mailing Address: 64672 Cook Ave., Ste. 1\_\_\_\_

City: Bend State: OR Zip: 97703

\*Fax: \_\_\_\_\_\_ \*Optional information \*E-Mail address: kathy@swalley.com

District Internal Notice Number (DINN): 2023-02

# 2. PROPOSED CHANGE(S) TO WATER RIGHT(S)

Pursuant to ORS 540.580 and OAR Chapter 690, Division 385, the district is providing the Water Resources Department this notice of a proposed change in place of use prior to making the change. The district proposes to change the place of use for the following water rights:

CERTIFICATE NUMBER	PERMIT or TRANSFER NUMBER	DECREE (name, volume, and page)
74145	2022-01	Swalley Irrigation District – Vol. 12, page 282 and Vol. 16 at page 148
	-	And 396. Priority date is September 1, 1899

# 3. AUTHORIZED POINTS OF DIVERSION (POD) OR APPROPRIATION (POA)

The authorized point(s) of diversion (POD) or appropriation (POA) for the water rights affected by this notice are as follows:

	PERMIT OF TRANSFER*	POD/ POA#	LOCATION - MEASURED DISTANCES
74145	2022-01	3 & 15	Swalley Main Canal - 985 ft. North & 617 ft West from the East SE
	-		Corner on Section 14
	-		BECEIVED

DEC 0 8 2023

OWRD

# 5. MAPS and AUTHORIZATIONS

- Enclosed is a map for the proposed change in place of use meeting the standards of OAR Chapter 690, Division 385.
- The water rights affected by this notice are not subject to forfeiture for nonuse under ORS 540.610.
- Each user affected by the proposed transfer has provided written authorization for the transfer and such authorization is on file with the district.
- The water rights affected by this change <u>do not require</u> a Land Use Compatibility Statement because ALL of the following apply: a) a change in place of use only, b) a change that does not involve the placement or modification of structures, c) the use of water is for irrigation **only** and d) the use is located within an irrigation district or an exclusive farm use zone.
- The undersigned understand and acknowledge that the proposed change in place of use is subject to the approval of the Water Resources Department. The undersigned also understand and acknowledge that if the Water Resources Department finds the change in place of use allowed by the district under this notice results in injury to an existing water right, the Department may direct the district to cease delivery of water to the proposed place of use or direct the district to mitigate the injury.

## 6. SIGNATURES

I certify that to the best of my knowledge the information contained in this Notice of District Permanent Transfer is true and accurate.

Signature of District Manager or Authorized Representative

Jer (omarata

Type or Print Name of District Manager or Authorized Representative

Signature of User - SID (authorized place of use)

Signature of User – Bertrand Combra / Julie Langou (proposed place of use)

#### **INSTRUCTIONS FOR FILING NOTICE:**

1) Pursuant to OAR 690-385-4100(3), the district shall deliver this Notice Form and Map(s) to the local Watermaster *prior to* delivering water to the proposed place of use.

 Pursuant to OAR 690-385-4100(4), the district also shall concurrently deliver a copy of only the Notice Form (the inclusion of maps is not necessary) to Oregon Water Resources Department725 Summer Street NE, Suite A Salem, OR 97301-1271

6/21/23

06/20/2023

Date

DEC 08 2023

Mar. 2015

Page 3 of 3

14365 -

# 4. PROPOSED CHANGES TO THE WATER RIGHT

The district proposes to change the place of use of the described water rights from the authorized location listed in Table I to the location listed in Table II.

a an an star da a a a a a a		an a		TAI	BLE I - A	UTHO	RIZED PLA	CE OF	USE (POL	<b>)</b>		
CERTIFICATE							LEGAL DE	SCRIPT	ION			
DECREE or PERMIT	POD / POA #	PRIORITY DATE	USE	тwр	RNG	SEC	QQ	DLC	GOV'T LOT	TAX LOT	ACRES	USER NAME
74145	3 & 15	September 1, 1899	IRR	17	12	08	SE/NE			00700	.08	Bertrand Combre & Julie Langou
74145	3 & 15	September 1, 1899	IRR	17	12	09	SW/NW			00700	.10	Bertrand Combree & Julie Langou
			1	<u> </u>						TOTAL: NUR	.18	
				TA	BLE II -		OSED PLA					
CERTIFICATE						r Hendrik ander H Hang Book (1997)	LEGAL DE	SCRIPT	1			
DECREE or PERMIT	POD / POA #	PRIORITY DATE	USE	TWP	RNG	SEC	QQ	DLC	GOV'T LOT	TAX LOT	ACRES	USER NAME
74145	3 & 15	September 1, 1899	IRR	17	12	0q	SW/NW			00700	.18	Bertrand Combre & Julie Langou
												DECEIVED
						-						RECEIVED
										TOTAL	.18	DEC 0 8 2023

OWRD

Notice of District Permanent Transfer Form

District Internal Notice: 2023-02

#### NOTICE OF DISTRICT INTERNAL TRANSFER (ORS 540.580)

DEC 0 8 2023

RECEIVED

DISTRICT: Swalley Irrigation District

ADDRESS: 64672 Cook Avenue, Suite 1, Bend, OR 97703 PHONE: 541/388-0658

1. WATER RIGHT: SWALLEY IRRIGATION DISTRICT CERTIFICATE(S): 74145 PRIORITY DATE: September 1, 1899

#### 2. TYPE OF CHANGE: PERMANENT CHANGE IN PLACE OF USE

#### 3. APPLICANTS(OFF):

NAME: Bertrand Combre & Julie Langou ADDRESS: 63805 W. Quail Haven Dr., Bend, OR 97703

#### 4. LOCATION OF USE: (Off Lands) AUTHORIZED POINT OF DIVERSION:

POD #3) N 985' & W 617' from the East ¼ corner, SE/NE of Section 29, T17S, R12E, W.M. (Diversion for Swalley's canal system) POD #15) Additional district diversion: NW1/4SE1/4, Section 14, T.15S., R. 12E, W.M.; 2170 feet North and 1350 feet West from the SE Corner of Section 14.

LOCATION OF AUTHORIZED PLACE OF USE (Off Lands)

Township	Range	Section	1/4 1/4	Tax Lot	# of acres irrigated	Other Use
S17	E12	08	SE/NE	00700	.08	IRR
S17	E12	09	SW/NW	00700	.10	IRR

5. RECIPIENT (ON):

NAME: Bertrand Combre & Julie Langou ADDRESS: 63805 W. Quail Haven Dr., Bend, OR 97703

#### LOCATION OF PROPOSED USE (On Lands) AUTHORIZED POINT OF DIVERSION:

POD #3) N 985' & W 617' from the East ¼ corner, SE/NE of Section 29, T17S, R12E, W.M. (Diversion for Swalley's canal system), POD #15) Additional district diversion: NW1/4SE1/4, Section 14, T.15S., R. 12E,W.M.; 2170 feet North and 1350 feet West from the SE Corner of Section 14.

NW 00700 .18 IRR
and a second

7. EXHIBITS: Maps showing the location of the present and proposed irrigated lands (On & Off Maps)

Swalley Irrigation District hereby certifies that the applicant and recipient are the deed holders of subject properties; that our files are complete with a copy of the recorded documents; that the applicant's land has been irrigated within the last five years, and that applicant and recipient hereby authorize the transfer proposed herein.

NOTICE IS HEREBY GIVEN that this proposed change is subject to the approval of the Water Resources Department and that the Water Resources Department may reject the transfer or may require mitigation to avoid injury to other water right holders.

SWALLEY IRRIGATION DISTRICT AND APPLICANT, HEREBY SWEAR THAT THE ABOVE NOTICE FOR TRANSFER OF WATER RIGHT AND THE STATEMENTS MADE ARE TRUE AND CORRECT.

APPLICANT	06/20/2023
Bertrand Combre	Date:
APPLICANT:	06/20/2023
Julie Langou	Date:
	6/21/23

Date:

1265 -

Jer Camarata, Manager, Swalley Irrigation District



Oregon Water Resources Department 725 Summer Street NE, Suite A Salem, Oregon 97301-1266 (503) 986-0900 www.wrd.state.or.us Notice of District Permanent Water Right **Transfer** 

Filing of this notice must occur prior to making the change and must be included in the district's permanent transfer application, which is due no later than the end of the calendar year.

	RECEIVED			
District: Swalle	y Irrigation District			DEC 0 8 2023
Contact Person:	Kathy Ferguson		Phone: <u>541-388-0658</u>	OWRD
Mailing Addres	s: 64672 Cook Ave., S	ste. 1		
City: <u>Bend</u>	State: OR	Zip: <u>97703</u>		
*Fax: *Optional informat	ion	*E-Mail address:	kathy@swalley.com	

District Internal Notice Number (DINN): 2023-03

# 2. PROPOSED CHANGE(S) TO WATER RIGHT(S)

Pursuant to ORS 540.580 and OAR Chapter 690, Division 385, the district is providing the Water Resources Department this notice of a proposed change in place of use prior to making the change. The district proposes to change the place of use for the following water rights:

CERTIFICATE NUMBER	PERMIT or TRANSFER NUMBER	DECREE (name, volume, and page)
74145	2022-01	Swalley Irrigation District – Vol. 12, page 282 and Vol. 16 at page 148
	-	And 396. Priority date is September 1, 1899

# **3. AUTHORIZED POINTS OF DIVERSION (POD) OR APPROPRIATION (POA)**

The authorized point(s) of diversion (POD) or appropriation (POA) for the water rights affected by this notice are as follows:

DECREE or CERTIFICATE	PERMIT or TRANSFER	POD / POA #	LOCATION - MEASURED DISTANCES
74145	2022-01	3 & 15	Swalley Main Canal - 985 ft. North & 617 ft West from the East SE
	-		Corner on Section 14
	-		

14365 -

# 5. MAPS and AUTHORIZATIONS

RECEIVED

- Enclosed is a map for the proposed change in place of use meeting the standards of OAR OWRD Chapter 690, Division 385.
- The water rights affected by this notice are not subject to forfeiture for nonuse under ORS 540.610.
- Each user affected by the proposed transfer has provided written authorization for the transfer and such authorization is on file with the district.
- The water rights affected by this change <u>do not require</u> a Land Use Compatibility Statement because ALL of the following apply: a) a change in place of use only, b) a change that does not involve the placement or modification of structures, c) the use of water is for irrigation **only** and d) the use is located within an irrigation district or an exclusive farm use zone.
- The undersigned understand and acknowledge that the proposed change in place of use is subject to the approval of the Water Resources Department. The undersigned also understand and acknowledge that if the Water Resources Department finds the change in place of use allowed by the district under this notice results in injury to an existing water right, the Department may direct the district to cease delivery of water to the proposed place of use or direct the district to mitigate the injury.

#### 6. SIGNATURES

I certify that to the best of my knowledge the information contained in this Notice of District Permanent Transfer is true and accurate.

Signature of District Manager or Authorized Representative

JER CAMPANT

Type or Print Name of District Manager or Authorized Representative

Signature of User SID

(authorized place of use)

Signature of User – Kenneth Morris / Vicki Mor (proposed place of use)

#### **INSTRUCTIONS FOR FILING NOTICE:**

1) Pursuant to OAR 690-385-4100(3), the district shall deliver this Notice Form and Map(s) to the local Watermaster *prior to* delivering water to the proposed place of use.

2) Pursuant to OAR 690-385-4100(4), the district also shall concurrently deliver a copy of only the Notice Form (the inclusion of maps is not necessary) to Oregon Water Resources Department725 Summer Street NE, Suite A Salem, OR 97301-1271

18/23

Page 3 of 3 14365 -

Mar. 2015

# RECEIVED

.

# **4. PROPOSED CHANGES TO THE WATER RIGHT**

The district proposes to change the place of use of the described water rights from the authorized location listed in Table I to the DEC 08 2023 location listed in Table II.

				TAB	LE I – A	UTHOR	RIZED PLA	CE OF	USE (POU)			
CERTIFICATE							EGAL DES	CRIPT	ION			
DECREE or PERMIT	POD / POA #	PRIORITY DATE	USE	TWP	RNG	SEC	QQ	DLC	GOV'T LOT	TAX LOT	ACRES	USER NAME
74145	3 & 15	September 1, 1899	IRR	16	12	33	NWNE			00207	.70	Kenneth & Vicki Morris
74145	3 & 15	September 1, 1899	IRR	16	12	27	SE/NE			01700	.24	Quitclaim - Swalley ID - Due
74145	3 & 15	September 1, 1899	IRR	16	12	27	SE/NE			01800	.41	Quitclaim - Swalley ID - Due
74145	3 & 15	September 1, 1899	IRR	16	12	01	SE/SE			00700	.35	Quitclaim - Swalley ID - Walton
										TOTAL:	1.70	
				TA	BLE II -	-PROPO	DSED PLAC	E OF U	SE (POU)			
CERTIFICATE	alaniya Damiya				la de la serie co	i Sugarit 1	EGAL DES	CRIPT	ION	a and a start of the		
DECREE or PERMIT	POD / POA #	PRIORITY DATE	USE	TWP	RNG	SEC	QQ	DLC	GOV'T LOT	TAX LOT	ACRES	
74145	3 & 15	September 1, 1899	IRR	16	12	33	NW/NE			00207	1.70	Kenneth & Vicki Morris
										······		
										TOTAL:		

Notice of District Permanent Transfer Form

Mar. 2015

#### NOTICE OF DISTRICT INTERNAL TRANSFER (ORS 540.580)

DISTRICT: Swalley Irrigation District ADDRESS: 64672 Cook Avenue, Suite 1, Bend, OR 97703 PHONE: 541/388-0658

1. WATER RIGHT: SWALLEY IRRIGATION DISTRICT CERTIFICATE(S): 74145 PRIORITY DATE: September 1, 1899

#### 2. TYPE OF CHANGE: PERMANENT CHANGE IN PLACE OF USE

#### 3. APPLICANTS(OFF):

NAME:Swalley Irrigation DistrictADDRESS:64672 Cook Ave., Ste. 1Bend, OR 97703

#### 4. LOCATION OF USE: (Off Lands) AUTHORIZED POINT OF DIVERSION:

POD #3) N 985' & W 617' from the East ¼ corner, SE/NE of Section 29, T17S, R12E, W.M. (Diversion for Swalley's canal system) POD #15) Additional district diversion: NW1/4SE1/4, Section 14, T.15S., R. 12E, W.M.; 2170 feet North and 1350 feet West from the SE Corner of Section 14.

#### LOCATION OF AUTHORIZED PLACE OF USE (Off Lands)

Township	Range	Section	1/4 1/4	Tax Lot	# of acres irrigated	Other Use
S16	E12	27	SE INE	01700	.24	IRR
S16	E12	27	SE/NE	01800	.41	IRR
S16	E12	01	SE/SE	00700	.35	IRR

#### **APPLICANTS(OFF)**

NAME: Kenneth & Vicki Morris

ADDRESS: 64790 Hunnell Rd, Bend, OR 97703

Township	Range	Section	1/4 1/4	Tax Lot	# of acres irrigated	Other Use
S16	E12	33	NW/NE	00207	.70	IRR

#### 5. RECIPIENT (ON):

NAME: Kenneth & Vicki Morris

ADDRESS: 64790 Hunnell Rd., Bend, OR 97703

Kenneth Morris

#### 6. LOCATION OF PROPOSED USE (On Lands) AUTHORIZED POINT OF DIVERSION:

POD #3) N 985' & W 617' from the East ¼ corner, SE/NE of Section 29, T17S, R12E, W.M. (Diversion for Swalley's canal system), POD #15) Additional district diversion: NW1/4SE1/4, Section 14, T.15S., R. 12E,W.M.; 2170 feet North and 1350 feet West from the SE Corner of Section 14.

Township	Range	Section	1/4 1/4	Tax Lot	# of acres irrigated	Other Use
S16	E12	33	NW/NE	00207	1.70	IRR

7. EXHIBITS: Maps showing the location of the present and proposed irrigated lands (On & Off Maps)

Swalley Irrigation District hereby certifies that the applicant and recipient are the deed holders of subject properties; that our files are complete with a copy of the recorded documents; that the applicant's land has been irrigated within the last five years, and that applicant and recipient hereby authorize the transfer proposed herein.

NOTICE IS HEREBY GIVEN that this proposed change is subject to the approval of the Water Resources Department and that the Water Resources Department may reject the transfer or may require mitigation to avoid injury to other water right holders.

SWALLEY IRRIGATION DISTRICT AND APPLICANT, HEREBY SWEAR THAT THE ABOVE NOTICE FOR TRANSFER OF WATER RIGHT AND THE STATEMENTS MADE ARE TRUE AND CORRECT.

**RECIPIENT/APPLICANT:** 

Vicki Morris

RECEIVED

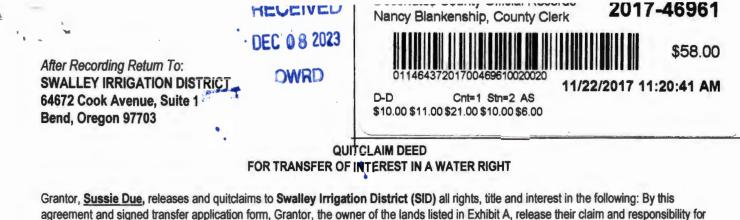
DEC 0 8 2023

OWRD

APPLICANT/DISTRICT:

Jer Camarata / Manager / Swalley Irrigation District

14365 -



1.45 acres of Swalley Irrigation District water right that are appurtenant to the lands listed in Exhibit A, to Swalley Irrigation District. Swalley Irrigation District may elect to complete the transfer application and submit it to the Water Resources Department for approval of use of the water right at a new location and/or use. Swalley Irrigation District may attach this agreement to the Oregon Water Resources Department's lease form and file with the District's annual Short Term Water Right Lease Agreement.

By entry of this deed, grantor hereby notifies any subsequent purchaser of the lands listed in Exhibit A that grantor, as owner of the subject land, approved the transfer (including a change in the place and type of use and point of diversion) of the water rights that are appurtenant to the subject land; and that upon completion of a transfer, by election of SID, the subject land no longer will have an appurtenant water right, if the transfer includes a change in the place of use.

Furthermore, upon signing of this agreement and the accompanying transfer application Sussie Due shall no longer be liable for any district assessment or charges pertaining to the 1.45 acres of water right incurred after the date of storning. The water right in question is further described as a portion of certificate # 74145, priority of 1899, located:

T16S-R12E,WM-SEC27-SE/NE-01700 .76 acre, T16S-R12E,WM-SEC27-SE/NE-01800 .69 acre


This agreement is binding upon the heirs, executors, administrators, successors, and permitted assigns of the parties to this agreement. Consideration for this Quitclaim is 0.00

assis 1/4 Date 9-26-17 Grantor:

**Sussie Due** 

State of Oregon SS. County of Deschutes

Personally appeared: Sussie Due and acknowledged the forgoing instrument to be his / her voluntary act and deed.



My commission expires 1-12-2018


Swalley Irrigation District:

Jer Camarata, General Manager

\_\_\_\_ Date\_ 10/10/17

State of Oregon SS. County of Deschutes

Personally appeared, Jer Camarata as Manager for Swalley Irrigation District, and acknowledged the forgoing instrument to be her voluntary act and deed.



Heron to therene Elame Tergeson My commission expires

Tax statement: No change.

14365

Sussie Due 21114 Tumalo Rd Bend, OR 97703

#1107

RECEIVED DEC 08 2023 OWRD

# **EXHIBIT A**

Legal Description:	Taxlot	Serial#	WR Acres:
T16S-R12E-WM-SEC27-SE/NE-01700	161227A001700	132993	.76 ac.
T16S-R12E-WM-SEC27-SE/NE-01800	161227A001800	132993	.69 ac.

Lots Eleven (11) and Twelve (12) in Block Seven (7) in the first addition to WHISPERING FIRES ESTATES according to the official plat thereof on file in the office of the County Recorder of Description County, Oregon.

SUBJECT TO: Covenants, conditions, reservations, restrictions, easements, right and rights of way and apresents of record.

TOCESHER MITS all of soller's right, title and interest in and to certain water rights, well, water essenants, service lines and so forth as set forth in a certain Joint Well Agreement dated July, 1976, a copy of which -is-attached hereto...

And recorded Mores. Ele, 19:34 Val. 31 Page 756 fer

" District Internal Notice #: T-2017-Q02

#### State of Oregon WATER RESOURCES DEPARTMENT NOTICE OF DISTRICT PERMANENT TRANSFER (ORS 540.580)

DEC 0 8 2023

RECEIVED

OWRD

E

DISTRICT: **Swalley Irrigation District** 

64672 Cook Avenue, Suite 1, Bend, OR 97703 ADDRESS: PHONE: 541/388-0658

1. WATER RIGHT: SWALLEY IRRIGATION DISTRICT CERTIFICATE(S): 74145 PRIORITY DATE: September 1, 1899

#### 2. TYPE OF CHANGE: PERMANENT CHANGE IN PLACE OF USE

#### 3. APPLICANT (OFF): NAME: **Sussie Due** ADDRESS: 21114 Tumalo Rd, Bend, OR 97703

LOCATION OF USE: (Off Lands) AUTHORIZED POINT OF DIVERSION:

POD #3) N 985' & W 617' from the East ¼ corner, SE/NE of Section 29, T17S, R12E.,W.M. (Diversion for Swalley's canal system) POD #15)Additional district diversion: NW1/4SE1/4, Section 14, T.15S., R. 12E,W.M.; 2170 feet North and 1350 feet West from the SE Corner of Section 14.

LOCATION OF AUTHORIZED PLACE OF USE (Off Lands)

Township	Range	Section	1/4 1/4	Tax Lot	# of acres irrigated	Other Use
S16	E12	27	SE/NE	01700	.76	IRR
S16	E12	27	SE/NE	01800	.69	IRR

#### 5. RECIPIENT (ON):

NAME: **Swalley Irrigation Distict** 

ADDRESS: 64672 Cook Ave., Ste. 1 Bend, OR 97703

#### LOCATION OF PROPOSED USE (On Lands) AUTHORIZED POINT OF DIVERSION:

POD #3) N 985' & W 617' from the East 1/2 corner, SE/NE of Section 29, T17S, R12E., W.M.(Diversion for Swalley's canal system), POD #15) Additional district diversion: NW1/4SE1/4, Section 14, T.15S., R. 12E, W.M.; 2170 feet North and 1350 feet West from the SE Corner of Section 14.

Township	Range	Section	1/4 1/4	Tax Lot	# of acres irrigated	Other Use
S16	E12	27	SE/NE	01700	.76	IRR
S16	E12	27	SE/NE	01800	.69	IRR

7. EXHIBITS : Maps showing the location of the present and proposed irrigated lands (On & Off Maps)

Swalley Irrigation District hereby certifies that the applicant and recipient are the deed holders of subject properties; that our files are complete with a copy of the recorded documents; that the applicant's land has been imgated within the last five years, and that applicant and recipient hereby authorize the transfer proposed herein.

NOTICE IS HEREBY GIVEN that this proposed change is subject to the approval of the Water Resources Department and that the Water Resources Department may reject the transfer or may require mitigation to avoid injury to other water right holders.

SWALLEY IRRIGATION DISTRICT AND APPLICANT, HEREBY SWEAR THAT THE ABOVE NOTICE FOR TRANSFER OF WATER RIGHT AND THE STATEMENTS MADE ARE TRUE AND CORRECT.

APPLICANT:A	9-26-17
Sussie Due	Date
RECIPIENT/DISTRICT:	10/10/17
Jer Camarata/Swalley Irrigation District	( Date



FOR TRANSFER OF INTEREST IN A WATER RIGHT

Grantor, Sussie Due, releases and guitclaims to Swalley Irrigation District (SID) all rights, title and interest in the following: By this agreement and signed transfer application form, Grantor, the owner of the lands listed in Exhibit A, release their claim and responsibility for .55 acres of Swalley Irrigation District water right that are appurtenant to the lands listed in Exhibit A, to Swalley Irrigation District. Swalley Irrigation District may elect to complete the transfer application and submit it to the Water Resources Department for approval of use of the water right at a new location and/or use. Swalley Irrigation District may attach this agreement to the Oregon Water Resources Department's lease form and file with the District's annual Short Term Water Right Lease Agreement.

By entry of this deed, grantor hereby notifies any subsequent purchaser of the lands listed in Exhibit A that grantor, as owner of the subject land, approved the transfer (including a change in the place and type of use and point of diversion) of the water rights that are appurtenant to the subject land; and that upon completion of a transfer, by election of SID, the subject land no longer will have an appurtenant water right, if the transfer includes a change in the place of use.

Furthermore, upon signing of this agreement and the accompanying transfer application Sussie Due shall no longer be liable for any district assessment or charges pertaining to the .55 acres of water right incurred after the date of signing. The water right in question is further described as a portion of certificate # 74145, priority of 1899, located:

T16S-R12E,WM-SEC27-SE/NE-01700, T16S-R12E,WM-SEC27-SE/NE-01800

This agreement is binding upon the heirs, executors, administrators, successors, and permitted assigns of the parties to this agreement. Consideration for this Quitclaim is 0.00


Grantor:

Insie Na \_\_\_\_ Date 10-30-15

Sussie Due

State of Oregon SS. County of Deschutes

Personally appeared Sussie Due\_and acknowledged the forgoing instrument to be his / her voluntary act and deed.




Katherine Elame Derguson

My commission expires\_\_\_\_\_ (-12 - 2018

Suzanne Butterfield, General Manager Date 11-9-2015

State of Oregon\_\_\_SS. County of Deschutes

Personally appeared, Suzanne Butterfield as Manager for Swalley Irrigation District, and acknowledged the forgoing instrument to be her voluntary act and deed.



My commission expires\_ 1-12-2018

14365

Tax statement: No change.

#### State of Oregon Notice #: T- 2015 - 007 WATER RESOURCES DEPARTMENT NOTICE OF DISTRICT PERMANENT TRANSFER

#### (ORS 540.580)

DISTRICT: Swalley Irrigation District ADDRESS: 64672 Cook Avenue, Suite 1, Bend, OR 97701 PHONE: 541/388-0658

1. WATER RIGHT: SWALLEY IRRIGATION DISTRICT CERTIFICATE(S): 74145 PRIORITY DATE: September 1, 1899

#### 2. TYPE OF CHANGE: PERMANENT CHANGE IN PLACE OF USE

#### 3. APPLICANT (OFF):

District Internal

NAME: Sussie Due ADDRESS: 21114 Tumalo Rd, Bend, OR 97701

4. LOCATION OF USE: AUTHORIZED POINT OF DIVERSION:

POD #3) N 985' & W 617' from the East 1/4 corner, SE/NE of Section 29, T17S, R12E., W.M. (Diversion for Swalley's canal system), POD #15) Additional district diversion: NW1/4SE1/4, Section 14, T.15S, R. 12E,W.M.; 2170 feet North and 1350 feet West from the SE Corner of Section 14.

#### LOCATION OF AUTHORIZED PLACE OF USE (Off Lands)

Township	Range	Section	1/4 1/4	Tax Lot	# of acres irrigated	Other Use
S16	E12	27	SE/NE	01700	.24	IRR
S16	E12	27	SE/NE	01800	.31	IRR

#### 5. RECIPIENT (ON):

Swalley Irrigation District NAME:

ADDRESS: 64672 Cook Ave., Suite 1, Bend, OR 97701

#### 6. LOCATION OF PROPOSED USE (On Lands)

Township	Range	Section	1/4 1/4	Tax Lot	# of acres irrigated	Other Use
S16	E12	27	SE/NE	01700	.24	IRR
S16	E12	27	SE/NE	01800	.31	IRR

7. EXHIBITS : Maps showing the location of the present and proposed irrigated lands (On & Off Maps)

Swalley Irrigation District hereby certifies that the applicant and recipient are the deed holders of subject properties; that our files are complete with a copy of the recorded documents; that the applicant's land has been irrigated within the last five years, and that applicant and recipient hereby authorize the transfer proposed herein.

NOTICE IS HEREBY GIVEN that this proposed change is subject to the approval of the Water Resources Department and that the Water Resources Department may reject the transfer or may require mitigation to avoid injury to other water right holders.

SWALLEY IRRIGATION DISTRICT AND APPLICANT, HEREBY SWEAR THAT THE ABOVE NOTICE FOR TRANSFER OF WATER RIGHT AND THE STATEMENTS MADE ARE TRUE AND CORRECT.

APPLICANT:

Sussie Due

Date

APPLICANT: Date DISTRICT: rigation District: Suzanne Butterfield, Manager Swalley Date

RECEIVED

DEC 08 2023

OWRD

Sussie Due 21114 Tumalo Rd. Bend, OR 97703

Acct: # 1107

RECEIVED DEC: 0 8 2023 OWRD

1

# **EXHIBIT** A

Legal Description:	Taxlot	Serial#	WR Acres:
T16S-R12E-WM-SEC27-SE/NE-01700	161227AD001700	132993	.24 ac.
T16S-R12E-WM-SEC27-SE/NE-01800	161227AD001800	132993	.31 ac.

Lots Eleven (11) and Twelve (12) in Block Seven (7) in the first addition to WHISEGUIG PINES EXTRES according to the official plat thereaf on file in the office of the County Recorder of Dischutes County, Oregon.

14365 -

After Recording Return To: SWALLEY IRRIGATION DISTRICT 64672 Cook Avenue, Suite 1 Bend, Oregon 97701



Cnt=1 Stn=4 SRB D-D \$10.00 \$11.00 \$21.00 \$10.00 \$6.00

#### QUITCLAIM DEED FOR TRANSFER OF INTEREST IN A WATER RIGHT

Grantor, Leroy Walton, releases and guitclaims to Swalley Irrigation District (SID) all rights, title and interest in the following: By this agreement and signed transfer application form, Grantor, the owner of the lands listed in Exhibit A, release their claim and responsibility for 1.50 acres of Swalley Irrigation District water right that are appurtenant to the lands listed in Exhibit A, to Swalley Irrigation District. Swalley Irrigation District may elect to complete the transfer application and submit it to the Water Resources Department for approval of use of the water right at a new location and/or use. Swalley Irrigation District may attach this agreement to the Oregon Water Resources Department's lease form and file with the District's annual Short Term Water Right Lease Agreement.

By entry of this deed, grantor hereby notifies any subsequent purchaser of the lands listed in Exhibit A that grantor, as owner of the subject land, approved the transfer (including a change in the place and type of use and point of diversion) of the water rights that are appurtenant to the subject land; and that upon completion of a transfer, by election of SID, the subject land no longer will have an appurtenant water right, if the transfer includes a change in the place of use.

Furthermore, upon signing of this agreement and the accompanying transfer application Leroy Walton shall no longer be liable for any district assessment or charges pertaining to the 1.50 acres of water right incurred after the date of signing. The water right in question is further described as a portion of certificate # 74145, priority of 1899, located: T16S-R12E,WM-SEC01-SE/SE-00700


This agreement is binding upon the heirs, executors, administrators, successors, and permitted assigns of the parties to this agreement. Consideration for this Quitclaim is 0.00

1 Jalta Grantor: \_\_\_\_ Date \_\_\_//\_ //7

Leroy Waltor

State of Oregon SS. County of Deschutes

Personally appeared Leroy Walton and acknowledged the forgoing instrument to be bis ther voluntary act and deed.



1-12-2018 My commission expires

Swalley Irrigation District:

Jer Camarata, General Managel

State of Oregon SS. County of Deschutes

Personally appeared, Jer Camarata as Manager for Swalley Irrigation District, and acknowledged the forgoing instrument to be her voluntary act and deed.

	OFFICIAL SEAL
	KATHERINE ELAINE FERGUSON
	NOTARY PUBLIC - OREGON
MY COMME	COMMISSION NO. 923672 SION EXPIRES JANUARY 12, 2018

1-12-201 My commission expires\_

RECEIVED DEC: 0 8 2023 OWRD

Tax statement: No change.

14365

LeRoy Walton

#1609

# Legal Description: T16S-R12E-WM-SEC01-SE/SE-00700

Taxlot 161201D000700 Serial# 130388

WR Acres: 1.50 ac.

#### PROPERTY DESCRIPTION TAX LOT 700

#### A TRACT OF LAND LOCATED IN THE SOUTHEAST QUARTER OF SECTION 1, TOWNSHIP 16 SOUTH, RANGE 12 EAST, W.M., DESCHUTES COUNTY, OREGON, BEING MORE PARTICULARLY DESCRIBED AS FOLLOWS:

Commencing at the South East Corner of Section 1, Township 16 South, Range 12 East, W.M., Deschutes County, Oregon; thence N 33°17'48" W 35.75 FT. to a REBAR on the West Line of SW 46th Street; thence along the West Line of S.W. 46th Street N 00° 21' 00" E 491.19 FT. to The True Point of Beginning being a 5/8" REBAR; thence along the West Line os S.W. 46th Street S 00° 21' 00" W for 65.00 FT to a REBAR .; thence N 87° 54' 06" W for 770.91 FT. to a REBAR; thence N 09° 49' 13" E for 493:83 FT. to a REBAR; thence S 88° 52' 43" E for 489.34 FT. to a 5/8"REBAR. thence S 00° 21'00" W for 432.93 FT. to a 5/8"REBAR; thence S 87.46 OF Lifer 2009 FT. to a 5/8' REBAR, at the True Point of Beginning, the Archive Lifer 2009 FT. to a 5/8' REBAR, at the True

14365 -

RECEIVED DEC 0 8 2023 OWRD

U,



Oregon Water Resources Department 725 Summer Street NE, Suite A Salem, Oregon 97301-1266 (503) 986-0900 www.wrd.state.or.us Notice of District Permanent Water Right

Transfer

Filing of this notice must occur prior to making the change and must be included in the district's permanent transfer application, which is due no later than the end of the calendar year.

1. APPI	LICANT INFORM	IATION	F	RECEIVED
District: Swalley Irrigation District	1 N N		C	EC 0 8 2023
Contact Person: Kathy Ferguson	144 dite	Phone: 541-388-0658		OWRD
Mailing Address: 64672 Cook Ave.,	Ste. 1		•	
City: <u>Bend</u> State: <u>OR</u>	Zip: <u>97703</u>		1	
*Fax: *Optional information	*E-Mail address:	kathy@swalley.com		

District Internal Notice Number (DINN): 2023-04

# 2. PROPOSED CHANGE(S) TO WATER RIGHT(S)

Pursuant to ORS 540.580 and OAR Chapter 690, Division 385, the district is providing the Water Resources Department this notice of a proposed change in place of use prior to making the change. The district proposes to change the place of use for the following water rights:

CERTIFICATE NUMBER	PERMIT or TRANSFER NUMBER	DECREE (name, volume, and page)
74145	2022-01	Swalley Irrigation District – Vol. 12, page 282 and Vol. 16 at page 148
	-	And 396. Priority date is September 1, 1899
	-	

# 3. AUTHORIZED POINTS OF DIVERSION (POD) OR APPROPRIATION (POA)

The authorized point(s) of diversion (POD) or appropriation (POA) for the water rights affected by this notice are as follows:

DECREE or CERTIFICATE	PERMIT or TRANSFER	POD/ POA#	LOCATION – MEASURED DISTANCES
74145	2022-01	3 & 15	Swalley Main Canal - 985 ft. North & 617 ft West from the East SE
	-		Corner on Section 14
	-		

# 5. MAPS and AUTHORIZATIONS



- Enclosed is a map for the proposed change in place of use meeting the standards of OAR Chapter 690, Division 385.
- The water rights affected by this notice are not subject to forfeiture for nonuse under ORS 540.610.
- Each user affected by the proposed transfer has provided written authorization for the transfer and such authorization is on file with the district.
- The water rights affected by this change <u>do not require</u> a Land Use Compatibility Statement because ALL of the following apply: a) a change in place of use only, b) a change that does not involve the placement or modification of structures, c) the use of water is for irrigation only and d) the use is located within an irrigation district or an exclusive farm use zone.

The undersigned understand and acknowledge that the proposed change in place of use is subject to the approval of the Water Resources Department. The undersigned also understand and acknowledge that if the Water Resources Department finds the change in place of use allowed by the district under this notice results in injury to an existing water right, the Department may direct the district to cease delivery of water to the proposed place of use or direct the district to mitigate the injury.

#### 6. SIGNATURES

I certify that to the best of my knowledge the information contained in this Notice of District Permanent Transfer is true and accurate.

Signature of District Manager or Authorized Representative

JER CAMATA

Type or Print Name of District Manager or Authorized Representative

Signature of User - SID (authorized place of use)

**Bonnie** Varner

Shawn Varner / Signature of User – (proposed place of use)

#### **INSTRUCTIONS FOR FILING NOTICE:**

1) Pursuant to OAR 690-385-4100(3), the district shall deliver this Notice Form and Map(s) to the local Watermaster prior to delivering water to the proposed place of use.

2) Pursuant to OAR 690-385-4100(4), the district also shall concurrently deliver a copy of only the Notice Form (the inclusion of maps is not necessary) to Oregon Water Resources Department725 Summer Street NE, Suite A Salem, OR 97301-1271

14365 =

# RECEIVED

DEC 08 2023

# 4. PROPOSED CHANGES TO THE WATER RIGHT

The district proposes to change the place of use of the described water rights from the authorized location listed in Table I to the location listed in Table II.

An Alta Anna Kr	and the second second			ТАВ	LE I-A	UTHOR	IZED PLA	CE OF L	JSE (POU)			
CERTIFICATE						L	EGAL DES	CRIPTI	ION			
DECREE or PERMIT	POD / POA #	PRIORITY DATE	USE	TWP	RNG	SEC	QQ	DLC	GOV'T LOT	TAX LOT	ACRES	USER NAME
74145	3 & 15	September 1, 1899	IRR	17	12	08	SW/NE			03800	.20	Shawn & Bonnie Varner
										TOTAL:	.20	
				TA	BLE II -	PROPC	SED PLAC	CE OF U	SE (POU)			
CERTIFICATE	1.1.1.1.1.1.1.1.1.1.1.1.1.1.1.1.1.1.1.	C. Stern				Î	EGAL DE	SCRIPT	ION .			
DECREE or PERMIT	POD / POA #	PRIORITY DATE	USE	TWP	RNG	SEC	QQ	DLC	GOV'T LOT	TAX LOT	ACRES	USER NAME
74145	3 & 15	September 1, 1899	IRR	17	12	08	SW/NE			03800	.20	Shawn & Bonnie Varner
										······································		
												3
(										TOTAL:	.20	

District Internal Notice #T-2023-04

#### NOTICE OF DISTRICT INTERNAL TRANSFER (ORS 540.580)



OWRD

DISTRICT: Swalley Irrigation District

ADDRESS: 64672 Cook Avenue, Suite 1, Bend, OR 97703 PHONE: 541/388-0658

1. WATER RIGHT: SWALLEY IRRIGATION DISTRICT

CERTIFICATE(S): 74145 PRIORITY DATE: September 1, 1899

#### 2. TYPE OF CHANGE: PERMANENT CHANGE IN PLACE OF USE

#### 3. APPLICANTS(OFF):

NAME: Shawn and Bonnie Varner ADDRESS: 20240 Mountain View Dr., Bend, OR 97703

#### 4. LOCATION OF USE: (Off Lands) AUTHORIZED POINT OF DIVERSION:

POD #3) N 985' & W 617' from the East ¼ corner, SE/NE of Section 29, T17S, R12E, W.M. (Diversion for Swalley's canal system) POD #15) Additional district diversion: NW1/4SE1/4, Section 14, T.15S., R. 12E, W.M.; 2170 feet North and 1350 feet West from the SE Corner of Section 14.

#### LOCATION OF AUTHORIZED PLACE OF USE (Off Lands)

Township	Range	Section	1/4 1/4	Tax Lot	# of acres irrigated	Other Use
S17	E12	08	SW/NE	03800	.20	IRR

#### 5. RECIPIENT (ON):

NAME: Shawn and Bonnie Varner ADDRESS: 20240 Mountain View Dr., Bend, OR 97703

#### 6. LOCATION OF PROPOSED USE (On Lands) AUTHORIZED POINT OF DIVERSION:

POD #3) N 985' & W 617' from the East ¼ corner, SE/NE of Section 29, T17S, R12E, W.M. (Diversion for Swalley's canal system), POD #15) Additional district diversion: NW1/4SE1/4, Section 14, T.15S., R. 12E,W.M.; 2170 feet North and 1350 feet West from the SE Corner of Section 14.

Township	Range	Section	1/4 1/4	Tax Lot	# of acres irrigated	Other Use
S17	E12	08	SW/NE	03800	.20	IRR
		ļ				

7. EXHIBITS: Maps showing the location of the present and proposed irrigated lands (On & Off Maps)

Swalley Irrigation District hereby certifies that the applicant and recipient are the deed holders of subject properties; that our files are complete with a copy of the recorded documents; that the applicant's land has been irrigated within the last five years, and that applicant and recipient hereby authorize the transfer proposed herein.

NOTICE IS HEREBY GIVEN that this proposed change is subject to the approval of the Water Resources Department and that the Water Resources Department may reject the transfer or may require mitigation to avoid injury to other water right holders.

SWALLEY IRRIGATION DISTRICT AND APPLICANT, HEREBY SWEAR THAT THE ABOVE NOTICE FOR TRANSFER OF WATER RIGHT AND THE STATEMENTS MADE ARE TRUE AND CORRECT.

APPLICANT/RECIP	IENT: Sh Z	- Brle	7/25/23
	Shawn Varner	/ Bonnie Varner	Date
DISTRICT:			-/26/23
	Jer Camarata / Manager / St	walley Irrigation District	Date

\_\_\_\_\_\_

14365 -



Oregon Water Resources Department 725 Summer Street NE, Suite A Salem, Oregon 97301-1266 (503) 986-0900 www.wrd.state.or.us Notice of District Permanent Water Right **Transfer**  OEC 08202 OWRD

Filing of this notice must occur prior to making the change and must be included in the district's permanent transfer application, which is due no later than the end of the calendar year.

# **1. APPLICANT INFORMATION**

District: Swalley Irrigation District

Contact Person: Kathy Ferguson

Phone: 541-388-0658

Mailing Address: 64672 Cook Ave., Ste. 1\_\_\_\_\_

City: Bend State: OR Zip: 97703

\*Fax: \_\_\_\_\_ \*Optional information \*E-Mail address: kathy@swalley.com

District Internal Notice Number (DINN): 2023-05

# 2. PROPOSED CHANGE(S) TO WATER RIGHT(S)

Pursuant to ORS 540.580 and OAR Chapter 690, Division 385, the district is providing the Water Resources Department this notice of a proposed change in place of use prior to making the change. The district proposes to change the place of use for the following water rights:

CERTIFICATE NUMBER	PERMIT or TRANSFER NUMBER	DECREE (name, volume, and page)
74145	2022-01	Swalley Irrigation District Vol. 12, page 282 and Vol. 16 at page 148
	-	And 396. Priority date is September 1, 1899
	-	

# 3. AUTHORIZED POINTS OF DIVERSION (POD) OR APPROPRIATION (POA)

The authorized point(s) of diversion (POD) or appropriation (POA) for the water rights affected by this notice are as follows:

DECREE or CERTIFICATE	PERMIT or TRANSFER	POD/ POA#	LOCATION - MEASURED DISTANCES
74145	2022-01	3 & 15	Swalley Main Canal - 985 ft. North & 617 ft West from the East SE
	-		Corner on Section 14
P	-		

# 4. PROPOSED CHANGES TO THE WATER RIGHT

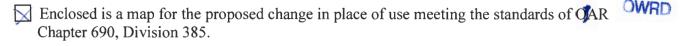
RECEIVED

The district proposes to change the place of use of the described water rights from the authorized location listed in Table I to the location listed in Table II.

				ТАВ	LE I-A	UTHOR	IZED PLA	CE OF I	JSE (POU)			
CERTIFICATE						L	EGAL DES	SCRIPTI	International and the state of the second			
	PRIORITY DATE	USE	TWP	RNG	SEC	QQ	DLC	GOV'T LOT	TAXLOT	ACRES	USER NAME	
74145	3 & 15	September 1, 1899	IRR	16	12	29	SW/SW			03600	.32	Ben & Sarah Duenwald
74145	3 & 15	September 1, 1899	IRR	16	12	30	SE/SE			03600	.22	Ben & Sarah Duenwald
										5		
			1		1				1	TOTAL:	.54	
计学 计终端分析				TA	BLE II -	PROPC	SED PLAC	CE OF U	SE (POU)			
CERTIFICATE							EGAL DE	SCRIPT	ION			
DECREE or PERMIT	POD / POA #	PRIORITY DATE	USE	TWP	RNG	SEC	QQ	DLC	GOV'T LOT	TAX LOT	ACRES	USER NAME
74145	3 & 15	September 1, 1899	IRR	16	12	30	SE/SE			03600	.54	Ben & Sarah Duenwald
												•
								1		TOTAL:	.54	

# 5. MAPS and AUTHORIZATIONS

RECEIVED



- The water rights affected by this notice are not subject to forfeiture for nonuse under ORS 540.610.
- Each user affected by the proposed transfer has provided written authorization for the transfer and such authorization is on file with the district.
- The water rights affected by this change <u>do not require</u> a Land Use Compatibility Statement because ALL of the following apply: a) a change in place of use only, b) a change that does not involve the placement or modification of structures, c) the use of water is for irrigation **only** and d) the use is located within an irrigation district or an exclusive farm use zone.
- The undersigned understand and acknowledge that the proposed change in place of use is subject to the approval of the Water Resources Department. The undersigned also understand and acknowledge that if the Water Resources Department finds the change in place of use allowed by the district under this notice results in injury to an existing water right, the Department may direct the district to cease delivery of water to the proposed place of use or direct the district to mitigate the injury.

# 6. SIGNATURES

I certify that to the best of my knowledge the information contained in this Notice of District Permanent <u>Transfer</u> is true and accurate.

Signature of District Manager or Authorized Representative

JER CAMATA, GM

Type or Print Name of District Manager or Authorized Representative

Signature of User - SID (authorized place of use)

Signature of User – I (proposed place of use)

Ben Duenwald

Signature of User – Sarah Duenwald (proposed place of use)

8/11/23

14365 -

#### NOTICE OF DISTRICT INTERNAL TRANSFER (ORS 540.580)

RECEIVED

DEC 08 2023

1

**Swalley Irrigation District** DISTRICT:

OWRD PHONE: 541/388-0658 5 ADDRESS: 64672 Cook Avenue, Suite 1, Bend, OR 97703

1. WATER RIGHT: SWALLEY IRRIGATION DISTRICT

CERTIFICATE(S): 74145 PRIORITY DATE: September 1, 1899

#### 2. TYPE OF CHANGE: PERMANENT CHANGE IN PLACE OF USE

#### 3. APPLICANTS(OFF):

NAME: Ben & Sarah Duenwald ADDRESS: 20034 Tumalo Rd., Bend, OR 97703

4. LOCATION OF USE: (Off Lands) AUTHORIZED POINT OF DIVERSION:

POD #3) N 985' & W 617' from the East 1/4 corner, SE/NE of Section 29, T17S, R12E, W.M. (Diversion for Swalley's canal system) POD #15) Additional district diversion: NW1/4SE1/4, Section 14, T.15S., R. 12E, W.M.; 2170 feet North and 1350 feet West from the SE Corner of Section 14.

LOCATION OF AUTHORIZED PLACE OF USE (Off Lands)

Township	Range	Section	1/4 1/4	Tax Lot	# of acres irrigated	Other Use
S16	E12	29	SW/SW	03600	.32	IRR
S16	E12	30	SE/SE	03600	.22	IRR

5. RECIPIENT (ON):

NAME: Ben & Sarah Duenwald ADDRESS: 20034 Tumalo Rd., Bend, OR 97703

#### LOCATION OF PROPOSED USE (On Lands) AUTHORIZED POINT OF DIVERSION:

POD #3) N 985' & W 617' from the East ¼ corner, SE/NE of Section 29, T17S, R12E, W.M. (Diversion for Swalley's canal system), POD #15) Additional district diversion: NW1/4SE1/4, Section 14, T.15S., R. 12E,W.M.; 2170 feet North and 1350 feet West from the SE Corner of Section 14.

Township	Range	Section	1/4 1/4	Tax Lot	# of acres irrigated	Other Use
S16	E12	30	SE/SE	03600	.54	IRR

7. EXHIBITS: Maps showing the location of the present and proposed irrigated lands (On & Off Maps)

Swalley Irrigation District hereby certifies that the applicant and recipient are the deed holders of subject properties; that our files are complete with a copy of the recorded documents; that the applicant's land has been irrigated within the last five years, and that applicant and recipient hereby authorize the transfer proposed herein.

NOTICE IS HEREBY GIVEN that this proposed change is subject to the approval of the Water Resources Department and that the Water Resources Department may reject the transfer or may require mitigation to avoid injury to other water right holders.

SWALLEY IRRIGATION DISTRICT AND APPLICANT, HEREBY SWEAR THAT THE ABOVE NOTICE FOR TRANSFER OF WATER RIGHT AND THE STATEMENTS MADE ARE TRUE AND CORRECT.

APPLICANT/REC	PIENT: RAD	- March D	8423
	Ben Duenwald	/ Sarah Duenwald	Date
DISTRICT:			8/11/23
	Jer Camarata / Manager / S	Swalley Irrigation District	[ Date



Oregon Water Resources Department 725 Summer Street NE, Suite A Salem, Oregon 97301-1266 (503) 986-0900 www.wrd.state.or.us Notice of District Permanent Water Right

# Transfer

Filing of this notice must occur prior to making the change and must be included in the district's permanent transfer application, which is due no later than the end of the calendar year.

# **1. APPLICANT INFORMATION**

District: Swalley Irrigation District			RECEIVED	
Contact Person: Kathy Ferguson		Phone: <u>541-388-0658</u>	DEC 0 8 2023	
Mailing Address: 64672 Cook Ave., S	Ste. 1		OWRD	•
City: <u>Bend</u> State: <u>OR</u>	Zip: <u>97703</u>			
*Fax:	*E-Mail address:	kathy@swalley.com		

\*Optional information

District Internal Notice Number (DINN): 2023-08

# 2. PROPOSED CHANGE(S) TO WATER RIGHT(S)

Pursuant to ORS 540.580 and OAR Chapter 690, Division 385, the district is providing the Water Resources Department this notice of a proposed change in place of use prior to making the change. The district proposes to change the place of use for the following water rights:

CERTIFICATE NUMBER	PERMIT or TRANSFER NUMBER	DECREE (name, volume, and page)
74145	2022-01	Swalley Irrigation District – Vol. 12, page 282 and Vol. 16 at page 148
	-	And 396. Priority date is September 1, 1899
	-	

# 3. AUTHORIZED POINTS OF DIVERSION (POD) OR APPROPRIATION (POA)

The authorized point(s) of diversion (POD) or appropriation (POA) for the water rights affected by this notice are as follows:

DECREE or CERTIFICATE	PERMIT or TRANSFER	POD / POA #	LOCATION – MEASURED DISTANCES
74145	2022-01	3 & 15	Swalley Main Canal - 985 ft. North & 617 ft West from the East SE
	-		Corner on Section 14
	-		

RECEIVED

# 4. PROPOSED CHANGES TO THE WATER RIGHT

DEC 0 8 2023

•

The district proposes to change the place of use of the described water rights from the authorized location listed in Table I to the location listed in Table II.

				TAB	LE I – A	UTHOR	IZED PLA	CE OF U	JSE (POU)			
CERTIFICATE						L	EGAL DES	CRIPTI	ON			
DECREE or PERMIT	POD / POA #	PRIORITY DATE	USE	TWP	RNG	SEC	QQ	DLC	GOV'T LOT	TAX LOT	ACRES USER NAME	USER NAME
74145	3 & 15	September 1, 1899	IRR	16	12	20	SW/NE			00500	.55	Randy Marchbanks
			-							TOTAL:	.55	
		<u>An Anna Anna Anna An</u> a		TA	BLE II –	PROPO	SED PLAC	CE OF U	SE (POU)			
CERTIFICATE						L	EGAL DES	SCRIPT	ION			
DECREE or PERMIT	POD / POA #	PRIORITY DATE	USE	TWP	RNG	SEC	QQ	DLC	GOV'T LOT	TAX LOT	ACRES	USER NAME
74145	3 & 15	September 1, 1899	IRR	16	12	20	SW/NE			00500	.55	Randy Marchbanks
										TOTAL:	.55	

14365 -

Mar. 2015

# 5. MAPS and AUTHORIZATIONS

RECEIVED DEC 0 8 2023

OWRD



- Enclosed is a map for the proposed change in place of use meeting the standards of OAR Chapter 690, Division 385.
- The water rights affected by this notice are not subject to forfeiture for nonuse under ORS 540.610.
- Each user affected by the proposed transfer has provided written authorization for the transfer and such authorization is on file with the district.
- The water rights affected by this change do not require a Land Use Compatibility Statement because ALL of the following apply: a) a change in place of use only, b) a change that does not involve the placement or modification of structures, c) the use of water is for irrigation only and d) the use is located within an irrigation district or an exclusive farm use zone.
- The undersigned understand and acknowledge that the proposed change in place of use is subject to the approval of the Water Resources Department. The undersigned also understand and acknowledge that if the Water Resources Department finds the change in place of use allowed by the district under this notice results in injury to an existing water right, the Department may direct the district to cease delivery of water to the proposed place of use or direct the district to mitigate the injury.

#### **6. SIGNATURES**

I certify that to the best of my knowledge the information contained in this Notice of District Permanent Transfer is true and accurate.

Signature of District Manager or Authorized Representative

ER CANTIAIA

Type or Print Name of District Manager or Authorized Representative

Signature of User - SID (authorized place of use)

Signature of User -Randy Marchbanks

(proposed place of use)

Signature of User -(proposed place of use)

Date

#### NOTICE OF DISTRICT INTERNAL TRANSFER (ORS 540.580)

DISTRICT: Swalley Irrigation District ADDRESS: 64672 Cook Avenue, Suite 1, Bend, OR 97703 PHONE: 541/388-0658

1. WATER RIGHT: SWALLEY IRRIGATION DISTRICT CERTIFICATE(S): 74145 PRIORITY DATE: September 1, 1899

#### 2. TYPE OF CHANGE: PERMANENT CHANGE IN PLACE OF USE

#### 3. APPLICANTS(OFF):

NAME: Randy Marchbanks ADDRESS: 65430 Swalley Rd, Bend, OR 97703

#### 4. LOCATION OF USE: (Off Lands) AUTHORIZED POINT OF DIVERSION:

POD #3) N 985' & W 617' from the East ¼ corner, SE/NE of Section 29, T17S, R12E, W.M. (Diversion for Swalley's canal system) POD #15) Additional district diversion: NW1/4SE1/4, Section 14, T.15S., R. 12E, W.M.; 2170 feet North and 1350 feet West from the SE Corner of Section 14.

#### LOCATION OF AUTHORIZED PLACE OF USE (Off Lands)

Township Range S		Section	1/4 1/4	Tax Lot	# of acres irrigated	Other Use		
S16	E12	20	SW/NE	00500	0.55	IRR		

#### 5. RECIPIENT (ON):

NAME: Randy Marchbanks ADDRESS: 65430 Swalley Rd, Bend, OR 97703

#### 6. LOCATION OF PROPOSED USE (On Lands) AUTHORIZED POINT OF DIVERSION:

POD #3) N 985' & W 617' from the East ¼ corner, SE/NE of Section 29, T17S, R12E, W.M. (Diversion for Swalley's canal system), POD #15) Additional district diversion: NW1/4SE1/4, Section 14, T.15S., R. 12E,W.M.; 2170 feet North and 1350 feet West from the SE Corner of Section 14.

Township	Range	Section	1/4 1/4	Tax Lot	# of acres irrigated	Other Use
S16	E12	20	SW/NE	00500	0.55	IRR

7. EXHIBITS: Maps showing the location of the present and proposed irrigated lands (On & Off Maps)

Swalley Irrigation District hereby certifies that the applicant and recipient are the deed holders of subject properties; that our files are complete with a copy of the recorded documents; that the applicant's land has been irrigated within the last five years, and that applicant and recipient hereby authorize the transfer proposed herein.

NOTICE IS HEREBY GIVEN that this proposed change is subject to the approval of the Water Resources Department and that the Water Resources Department may reject the transfer or may require mitigation to avoid injury to other water right holders.

SWALLEY IRRIGATION DISTRICT AND APPLICANT, HEREBY SWEAR THAT THE ABOVE NOTICE FOR TRANSFER OF WATER RIGHT AND THE STATEMENTS MADE ARE TRUE AND CORRECT.

APPLICANT: Panda Manhallando	8-25-2023
Randy Marchbanks	Date
	9/12/22

Jer Camarata / Manager / Swalley Irrigation District

14365 -

RECEIVED

DEC 08 2023

OWRD

Date



Oregon Water Resources Department 725 Summer Street NE, Suite A Salem, Oregon 97301-1266 (503) 986-0900 www.wrd.state.or.us Sabelman Notice of District Permanent Water Right

# Transfer

Phone: 541-388-0658

RECEIVED

DEC 0 8 2023

OWRD

Filing of this notice must occur prior to making the change and must be included in the district's permanent transfer application, which is due no later than the end of the calendar year.

# 1. APPLICANT INFORMATION

District: Swalley Irrigation District

Contact Person: Kathy Ferguson

Mailing Address: 64672 Cook Ave., Ste. 1\_\_\_\_

City: Bend State: OR Zip: 97703

\*Fax: \_\_\_\_\_ \*Optional information \*E-Mail address: kathy@swalley.com

District Internal Notice Number (DINN): 2023-09

# 2. PROPOSED CHANGE(S) TO WATER RIGHT(S)

Pursuant to ORS 540.580 and OAR Chapter 690, Division 385, the district is providing the Water Resources Department this notice of a proposed change in place of use prior to making the change. The district proposes to change the place of use for the following water rights:

CERTIFICATE NUMBER	PERMIT or TRANSFER NUMBER	DECREE (name, volume, and page)
74145 2022-01	Swalley Irrigation District – Vol. 12, page 282 and Vol. 16 at page 148	
	-	And 396. Priority date is September 1, 1899
	-	

# **3. AUTHORIZED POINTS OF DIVERSION (POD) OR APPROPRIATION (POA)**

DECREE or CERTIFICATE	PERMIT or TRANSFER	POD / POA #	LOCATION – MEASURED DISTANCES
74145	2022-01	3 & 15	Swalley Main Canal - 985 ft. North & 617 ft West from the East SE
	-		Corner on Section 14
	-		

# RECEIVED

# 4. PROPOSED CHANGES TO THE WATER RIGHT

DEC 0 8 2023

The district proposes to change the place of use of the described water rights from the authorized location listed in Table I to the location listed in Table II.

				TAB	LE I – A	UTHOR	IZED PLA	CE OF U	USE (POU)			
CERTIFICATE						L	EGAL DE	SCRIPT	ION			
DECREE or PERMIT	POD / POA #	PRIORITY DATE	USE	TWP	RNG	SEC	QQ	DLC	GOV'T LOT	TAX LOT	ACRES	USER NAME
74145	3 & 15	September 1, 1899	IRR	17	12	08	NE/NE			00100	.73	Matthew Sabelman
		l				<u></u>				TOTAL:	.73	
				ТА	BLE II –	PROPO	SED PLAC	CE OF U	SE (POU)			1000
CERTIFICATE						I	EGAL DE	SCRIPT	ION			
DECREE or PERMIT	POD / POA #	PRIORITY DATE	USE	TWP	RNG	SEC	QQ	DLC	GOV'T LOT	TAX LOT	ACRES	USER NAME
74145	3 & 15	September 1, 1899	IRR	17	12	08	NE/NE			00100	.73	Matthew Sabelman
					_	-				And all a state of the second s		
E												
			_							TOTAL:	.73	

# 5. MAPS and AUTHORIZATIONS

- Enclosed is a map for the proposed change in place of use meeting the standards of OAR Chapter 690, Division 385.
- The water rights affected by this notice are not subject to forfeiture for nonuse under ORS 540.610.
- $\lambda$  Each user affected by the proposed transfer has provided written authorization for the transfer and such authorization is on file with the district.
- The water rights affected by this change do not require a Land Use Compatibility Statement because ALL of the following apply: a) a change in place of use only, b) a change that does not involve the placement or modification of structures, c) the use of water is for irrigation only and d) the use is located within an irrigation district or an exclusive farm use zone.
- The undersigned understand and acknowledge that the proposed change in place of use is subject to the approval of the Water Resources Department. The undersigned also understand and acknowledge that if the Water Resources Department finds the change in place of use allowed by the district under this notice results in injury to an existing water right, the Department may direct the district to cease delivery of water to the proposed place of use or direct the district to mitigate the injury.

### **6. SIGNATURES**

I certify that to the best of my knowledge the information contained in this Notice of District Permanent Transfer is true and accurate.

Signature of District Manager or Authorized Representative

En Commin Type or Print Name of District Manager

or Authorized Representative

Signature of User - SID (authorized place of use)

Signature of User – Matthew Sabelman (proposed place of use)

Signature of User -(proposed place of use)



14365

Mar. 2015

District Internal Notice: 2023-09

#### NOTICE OF DISTRICT INTERNAL TRANSFER (ORS 540.580)

DEC 0 8 2023

OWRD

DISTRICT: Swalley Irrigation District ADDRESS: 64672 Cook Avenue, Suite 1, Bend, OR 97703 PHONE: 541/388-0658

1. WATER RIGHT: SWALLEY IRRIGATION DISTRICT CERTIFICATE(S): 74145 PRIORITY DATE: September 1, 1899

2. TYPE OF CHANGE: PERMANENT CHANGE IN PLACE OF USE

#### 3. APPLICANTS(OFF):

NAME: Matthew Sabelman ADDRESS: 63975 E Quail Haven Dr, Bend, OR 97703

#### 4. LOCATION OF USE: (Off Lands) AUTHORIZED POINT OF DIVERSION:

POD #3) N 985' & W 617' from the East ¼ corner, SE/NE of Section 29, T17S, R12E, W.M. (Diversion for Swalley's canal system) POD #15) Additional district diversion: NW1/4SE1/4, Section 14, T.15S., R. 12E, W.M.; 2170 feet North and 1350 feet West from the SE Corner of Section 14.

#### LOCATION OF AUTHORIZED PLACE OF USE (Off Lands)

00100 0.73 IRR
00100 0.75 IKK
_

#### 5. RECIPIENT (ON):

#### NAME: Matthew Sabelman ADDRESS: 63975 E Quail Haven Dr, Bend, OR 97703

## 6. LOCATION OF PROPOSED USE (On Lands) AUTHORIZED POINT OF DIVERSION:

POD #3) N 985' & W 617' from the East ¼ corner, SE/NE of Section 29, T17S, R12E, W.M. (Diversion for Swalley's canal system), POD #15) Additional district diversion: NW1/4SE1/4, Section 14, T.15S., R. 12E,W.M.; 2170 feet North and 1350 feet West from the SE Corner of Section 14.

Township	Range	Section	1/4 1/4	Tax Lot	# of acres irrigated	Other Use
S17	E12	08	NE/NE	00100	0.73	IRR
				-		

7. EXHIBITS: Maps showing the location of the present and proposed irrigated lands (On & Off Maps)

Swalley Irrigation District hereby certifies that the applicant and recipient are the deed holders of subject properties; that our files are complete with a copy of the recorded documents; that the applicant's land has been irrigated within the last five years, and that applicant and recipient hereby authorize the transfer proposed herein.

NOTICE IS HEREBY GIVEN that this proposed change is subject to the approval of the Water Resources Department and that the Water Resources Department may reject the transfer or may require mitigation to avoid injury to other water right holders.

SWALLEY IRRIGATION DISTRICT AND APPLICANT, HEREBY SWEAR THAT THE ABOVE NOTICE FOR TRANSFER OF WATER RIGHT AND THE STATEMENTS MADE ARE TRUE AND CORRECT.

APPLICANT:

Matthew Sabelman

RECIPIENT/DISTRICT:

Jer Camarata / Manager / Swalley Irrigation District

14365 -

RECEIVED

DEC 0 8 2023

OWRD



Oregon Water Resources Department 725 Summer Street NE, Suite A Salem, Oregon 97301-1266 (503) 986-0900 www.wrd.state.or.us Notice of District Permanent Water Right

# Transfer

Phone: 541-388-0658

Filing of this notice must occur prior to making the change and must be included in the district's permanent transfer application, which is due no later than the end of the calendar year.

# **1. APPLICANT INFORMATION**

District: Swalley Irrigation District

Contact Person: Kathy Ferguson

Mailing Address: 64672 Cook Ave., Ste. 1\_\_\_\_\_

City: Bend State: OR Zip: 97703

\*Fax:

\*Optional information

District Internal Notice Number (DINN): 2023-10

# 2. PROPOSED CHANGE(S) TO WATER RIGHT(S)

\*E-Mail address: kathy@swalley.com

Pursuant to ORS 540.580 and OAR Chapter 690, Division 385, the district is providing the Water Resources Department this notice of a proposed change in place of use prior to making the change. The district proposes to change the place of use for the following water rights:

CERTIFICATE NUMBER	PERMIT or TRANSFER NUMBER	DECREE (name, volume, and page)
74145 2022-01	Swalley Irrigation District – Vol. 12, page 282 and Vol. 16 at page 148	
	-	And 396. Priority date is September 1, 1899
	-	

# 3. AUTHORIZED POINTS OF DIVERSION (POD) OR APPROPRIATION (POA)

DECREE or CERTIFICATE	PERMIT or TRANSFER	POD / POA #	LOCATION – MEASURED DISTANCES
74145	2022-01	3 & 15	Swalley Main Canal - 985 ft. North & 617 ft West from the East SE
	-		Corner on Section 14
	-		

# RECEIVED

# 4. PROPOSED CHANGES TO THE WATER RIGHT

DEC 0 8 2023 The district proposes to change the place of use of the described water rights from the authorized location listed in Table I to the OWRD location listed in Table II. 4

				TAB	LE I – A	UTHOR	IZED PLA	CE OF U	USE (POU)			
CERTIFICATE						L	EGAL DE	SCRIPTI	ION			
DECREE or PERMIT	POD / POA #	PRIORITY DATE	USE	TWP	RNG	SEC	QQ	DLC	GOV'T LOT	TAX LOT	ACRES	USER NAME
74145	3 & 15	September 1, 1899	IRR	16	12	29	SE/NW			01402	.08	Donald Miller
										TOTAL	00	
				TA	DIFIL	PDODO	SED PLAC	TEOFI	SE (DOID	TOTAL:	.08	1
				IA		TROTO	SED I LA	LOFU	SE (FOU)			
CERTIFICATE						L	EGAL DE	SCRIPTI	ION			
DECREE or PERMIT	POD / POA #	PRIORITY DATE	USE	TWP	RNG	SEC	QQ	DLC	GOV'T LOT	TAX LOT	ACRES	USER NAME
74145	3 & 15	September 1, 1899	IRR	16	12	29	SE/NW			01402	.08	Donald Miller
						-						
	L									TOTAL:	.08	
										IUIAL:	.00	*

### 5. MAPS and AUTHORIZATIONS

- DEC 0 8 2023
- Enclosed is a map for the proposed change in place of use meeting the standards of OAR Chapter 690, Division 385.
- The water rights affected by this notice are not subject to forfeiture for nonuse under ORS 540.610.
- Each user affected by the proposed transfer has provided written authorization for the transfer and such authorization is on file with the district.
- The water rights affected by this change <u>do not require</u> a Land Use Compatibility Statement because ALL of the following apply: a) a change in place of use only, b) a change that does not involve the placement or modification of structures, c) the use of water is for irrigation only and d) the use is located within an irrigation district or an exclusive farm use zone.
- The undersigned understand and acknowledge that the proposed change in place of use is subject to the approval of the Water Resources Department. The undersigned also understand and acknowledge that if the Water Resources Department finds the change in place of use allowed by the district under this notice results in injury to an existing water right, the Department may direct the district to cease delivery of water to the proposed place of use or direct the district to mitigate the injury.

#### 6. SIGNATURES

I certify that to the best of my knowledge the information contained in this Notice of District Permanent Transfer is true and accurate.

Signature of District Manager or Authorized Representative

En Comment

Type or Print Name of District Manager or Authorized Representative

Signature of User - SID (authorized place of use)

n lle

Signature of User – Donald Miller (proposed place of use)

Signature of User -(proposed place of use)

Date

Date

14365 -

Mar. 2015

#### NOTICE OF DISTRICT INTERNAL TRANSFER (ORS 540.580)

OWRD

RECEIVED

DEC 0 8 2023

DISTRICT: Swalley Irrigation District ADDRESS: 64672 Cook Avenue, Suite 1, Bend, OR 97703 PHONE: 541/388-0658 •

1. WATER RIGHT: SWALLEY IRRIGATION DISTRICT CERTIFICATE(S): 74145 PRIORITY DATE: September 1, 1899

#### 2. TYPE OF CHANGE: PERMANENT CHANGE IN PLACE OF USE

#### 3. APPLICANTS(OFF):

NAME: Donald Miller ADDRESS: 20140 Putnam Ln, Bend, OR 97703

#### 4. LOCATION OF USE: (Off Lands) AUTHORIZED POINT OF DIVERSION:

POD #3) N 985' & W 617' from the East ¼ corner, SE/NE of Section 29, T17S, R12E, W.M. (Diversion for Swalley's canal system) POD #15) Additional district diversion: NW1/4SE1/4, Section 14, T.15S., R. 12E, W.M.; 2170 feet North and 1350 feet West from the SE Corner of Section 14.

#### LOCATION OF AUTHORIZED PLACE OF USE (Off Lands)

		Tax Lot	# of acres irrigated	Other Use
E12 29	SE/NW	01402	0.08	IRR
	12 29	12 29 SE/NW	12 29 SE/NW 01402	12 29 SE/NW 01402 0.08

#### 5. RECIPIENT (ON):

#### NAME: Donald Miller ADDRESS: 20140 Putnam Ln, Bend, OR 97703

#### LOCATION OF PROPOSED USE (On Lands) AUTHORIZED POINT OF DIVERSION: POD #3) N 985' & W 617' from the East ¼ corner, SE/NE of Section 29, T17S, R12E, W.M. (Diversion for Swalley's canal system) POD #15) Additional district diversion: NW1/4SE1/4, Section 14, T.15S, R, 12E.

Swalley's canal system), POD #15) Additional district diversion: NW1/4SE1/4, Section 14, T.15S., R. 12E,W.M.; 2170 feet North and 1350 feet West from the SE Corner of Section 14.

Township	Range	Section	1/4 1/4	Tax Lot	# of acres irrigated	Other Use
S16	E12	29	SE/NW	01402	0.08	IRR

7. EXHIBITS: Maps showing the location of the present and proposed irrigated lands (On & Off Maps)

Swalley Irrigation District hereby certifies that the applicant and recipient are the deed holders of subject properties; that our files are complete with a copy of the recorded documents; that the applicant's land has been irrigated within the last five years, and that applicant and recipient hereby authorize the transfer proposed herein.

NOTICE IS HEREBY GIVEN that this proposed change is subject to the approval of the Water Resources Department and that the Water Resources Department may reject the transfer or may require mitigation to avoid injury to other water right holders.

SWALLEY IRRIGATION DISTRICT AND APPLICANT, HEREBY SWEAR THAT THE ABOVE NOTICE FOR TRANSFER OF WATER RIGHT AND THE STATEMENTS MADE ARE TRUE AND CORRECT.

APPLICANT: Donald Miller	8-24-23
Donald Miller	Date
RECIPIENT/DISTRICT:	9/13/23

Jer Camarata / Manager / Swalley Irrigation District

14365 -

1

Dáte



Oregon Water Resources DepartmentRECEIVEDNotice of District725 Summer Street NE, Suite A<br/>Salem, Oregon 97301-1266<br/>(503) 986-0900<br/>www.wrd.state.or.usDEC 0 8 2023Permanent Water RightOWRDOWRDTransfer

Filing of this notice must occur prior to making the change and must be included in the district's permanent transfer application, which is due no later than the end of the calendar year.

# **1. APPLICANT INFORMATION**

District: Swalley Irrigation District

Contact Person: Kathy Ferguson

Phone: 541-388-0658

Mailing Address: 64672 Cook Ave., Ste. 1\_\_\_\_\_

City: Bend State: OR Zip: 97703

\*Fax: \_\_\_\_\_ \*Optional information \*E-Mail address: kathy@swalley.com

District Internal Notice Number (DINN): 2023-11

# 2. PROPOSED CHANGE(S) TO WATER RIGHT(S)

Pursuant to ORS 540.580 and OAR Chapter 690, Division 385, the district is providing the Water Resources Department this notice of a proposed change in place of use prior to making the change. The district proposes to change the place of use for the following water rights:

CERTIFICATE NUMBER	PERMIT or TRANSFER NUMBER	DECREE (name, volume, and page)
74145 2022-01	Swalley Irrigation District – Vol. 12, page 282 and Vol. 16 at page 148	
	-	And 396. Priority date is September 1, 1899
	-	

# 3. AUTHORIZED POINTS OF DIVERSION (POD) OR APPROPRIATION (POA)

DECREE or CERTIFICATE	PERMIT or TRANSFER	<b>POD /</b> POA #	LOCATION – MEASURED DISTANCES
74145	2022-01	3 & 15	Swalley Main Canal - 985 ft. North & 617 ft West from the East SE
	-		Corner on Section 14
	-		

RECEIVED

DEC 0 8 2023

# 4. PROPOSED CHANGES TO THE WATER RIGHT

The district proposes to change the place of use of the described water rights from the authorized location listed in Table I to the location listed in Table II.

				TAB	LE I – A	UTHOR	IZED PLA	CE OF U	JSE (POU)			
CERTIFICATE						L	EGAL DES	SCRIPTI	ION			
DECREE or PERMIT	POD / POA #	PRIORITY DATE	USE	TWP	RNG	SEC	QQ	DLC	GOV'T LOT	TAX LOT	ACRES	USER NAME
74145	3 &15	September 1, 1899	IRR	17	12	05	SW/NE			02401	1.30	Michael & Leslie Premus
				TA	BLE II –	PROPO	OSED PLAC	CE OF U	SE (POU)	TOTAL:	1.30	
CERTIFICATE						L	EGAL DES	CRIPT	ION			
DECREE or PERMIT	POD / POA #	PRIORITY DATE	USE	TWP	RNG	SEC	QQ	DLC	GOV'T LOT	TAX LOT	ACRES	USER NAME
74145	3 & 15	September 1, 1899	IRR	17	12	05	SW/NE			02401	1.30	Michael & Leslie Premus
										TOTAL:	1.30	

14365 -

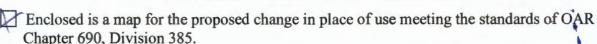
\*\*

# 5. MAPS and AUTHORIZATIONS

RECEIVED

DEC 0 8 2023

OWRD



The water rights affected by this notice are not subject to forfeiture for nonuse under ORS 540.610.

Each user affected by the proposed transfer has provided written authorization for the transfer and such authorization is on file with the district.

The water rights affected by this change <u>do not require</u> a Land Use Compatibility Statement because ALL of the following apply: a) a change in place of use only, b) a change that does not involve the placement or modification of structures, c) the use of water is for irrigation only and d) the use is located within an irrigation district or an exclusive farm use zone.

The undersigned understand and acknowledge that the proposed change in place of use is subject to the approval of the Water Resources Department. The undersigned also understand and acknowledge that if the Water Resources Department finds the change in place of use allowed by the district under this notice results in injury to an existing water right, the Department may direct the district to cease delivery of water to the proposed place of use or direct the district to mitigate the injury.

#### 6. SIGNATURES

I certify that to the best of my knowledge the information contained in this Notice of District Permanent Transfer is true and accurate.

Signature of District Manager or Authorized Representative

VER CAMANANA

Type or Print Name of District Manager or Authorized Representative

Signature of User

(authorized place of use)

Signature of User – Michael Premus (proposed place of use)

Signature of User – Leslie Premus (proposed place of use)

#### NOTICE OF DISTRICT INTERNAL TRANSFER (ORS 540.580)

RECEIVED

DEC 0 8 2023

DISTRICT: Swalley Irrigation District ADDRESS: 64672 Cook Avenue, Suite 1, Bend, OR 97703 PHONE: 541/388-0658 . OWRD

1. WATER RIGHT: SWALLEY IRRIGATION DISTRICT CERTIFICATE(S): 74145 PRIORITY DATE: September 1, 1899

#### 2. TYPE OF CHANGE: PERMANENT CHANGE IN PLACE OF USE

#### 3. APPLICANTS(OFF):

NAME: Michael Premus & Leslie Premus ADDRESS: 20220 Jonathon Ct, Bend, OR 97703

#### 4. LOCATION OF USE: (Off Lands) AUTHORIZED POINT OF DIVERSION:

POD #3) N 985' & W 617' from the East ¼ corner, SE/NE of Section 29, T17S, R12E, W.M. (Diversion for Swalley's canal system) POD #15) Additional district diversion: NW1/4SE1/4, Section 14, T.15S., R. 12E, W.M.; 2170 feet North and 1350 feet West from the SE Corner of Section 14.

#### LOCATION OF AUTHORIZED PLACE OF USE (Off Lands)

Other Use	# of acres irrigated	Tax Lot	1/4 1/4	Section	Range	Township
IRR	1.30	02401	SW/NE	05	E12	<b>S17</b>
-						

#### 5. RECIPIENT (ON):

NAME: Michael Premus & Leslie Premus ADDRESS: 20220 Jonathon Ct, Bend, OR 97703

#### LOCATION OF PROPOSED USE (On Lands) AUTHORIZED POINT OF DIVERSION: POD #3) N 985' & W 617' from the East ¼ corner, SE/NE of Section 29, T17S, R12E, W.M. (Diversion for Swalley's canal system), POD #15) Additional district diversion: NW1/4SE1/4, Section 14, T.15S., R. 12E,W.M.; 2170 feet North and 1350 feet West from the SE Corner of Section 14.

Township	Range	Section	1/4 1/4	Tax Lot	# of acres irrigated	Other Use
<b>S</b> 17	E12	05	SW/NE	02401	1.30	IRR
-					-	

7. EXHIBITS: Maps showing the location of the present and proposed irrigated lands (On & Off Maps)

Swalley Irrigation District hereby certifies that the applicant and recipient are the deed holders of subject properties; that our files are complete with a copy of the recorded documents; that the applicant's land has been irrigated within the last five years, and that applicant and recipient hereby authorize the transfer proposed herein.

NOTICE IS HEREBY GIVEN that this proposed change is subject to the approval of the Water Resources Department and that the Water Resources Department may reject the transfer or may require mitigation to avoid injury to other water right holders.

SWALLEY IRRIGATION DISTRICT AND APPLICANT, HEREBY SWEAR THAT THE ABOVE NOTICE FOR TRANSFER OF WATER RIGHT AND THE STATEMENTS MADE ARE TRUE AND CORRECT.

APPLICAN Leslie Premus Michael Premus RECIPIENT/DISTRICT: Jer Camarata / Manager / Swalley Ingation District



Oregon Water Resources Department 725 Summer Street NE, Suite A Salem, Oregon 97301-1266 (503) 986-0900 www.wrd.state.or.us Watson



Notice of District

Filing of this notice must occur prior to making the change and must be included in the district s permanent transfer application, which is due no later than the end of the calendar year.

# 1. APPLICANT INFORMATION

District: Swalley Irrigation District

Contact Person: Kathy Ferguson

Phone: <u>541-388-0658</u>

Mailing Address: 64672 Cook Ave., Ste. 1\_\_\_\_\_

City: Bend State: OR Zip

Zip: <u>97703</u>

\*Fax: \_\_\_\_\_\_ \*Optional information

District Internal Notice Number (DINN): 2023-12

# 2. PROPOSED CHANGE(S) TO WATER RIGHT(S)

\*E-Mail address: kathy@swalley.com

Pursuant to ORS 540.580 and OAR Chapter 690, Division 385, the district is providing the Water Resources Department this notice of a proposed change in place of use prior to making the change. The district proposes to change the place of use for the following water rights:

CERTIFICATE NUMBER	PERMIT or TRANSFER NUMBER	DECREE (name, volume, and page)
74145	2022-01	Swalley Irrigation District – Vol. 12, page 282 and Vol. 16 at page 148
	-	And 396. Priority date is September 1, 1899

# 3. AUTHORIZED POINTS OF DIVERSION (POD) OR APPROPRIATION (POA)

DECREE or CERTIFICATE	PERMIT or TRANSFER	POD / POA #	LOCATION – MEASURED DISTANCES
74145	2022-01	3 & 15	Swalley Main Canal - 985 ft. North & 617 ft West from the East SE
	-		Corner on Section 14
	-		

# 4. PROPOSED CHANGES TO THE WATER RIGHT

RECEIVED

The district proposes to change the place of use of the described water rights from the authorized location listed in Table I to the DEC 08 2023 location listed in Table II.

				ТАВ	LE I – A	UTHOR	IZED PLA	CE OF U	JSE (POU)			
CERTIFICATE						L	EGAL DES	CRIPTI	ON			
DECREE or PERMIT	POD / POA #	PRIORITY DATE	USE	TWP	RNG	SEC	QQ	DLC	GOV'T LOT	TAXLOT	ACRES	USER NAME
74145	3 &15	September 1, 1899	IRR	17	12	09	SW/SE			03800	0.04	Brett & Tiffani Watson
				TA	BLE II –	and the second difference on the supplice	SED PLAC			TOTAL:	0.04	
CERTIFICATE DECREE or PERMIT	POD / POA #	PRIORITY DATE	USE	TWP	RNG	L SEC	EGAL DES	DLC	GOV'T LOT	TAXLOT	ACRES	USER NAME
74145	3 & 15	September 1, 1899	IRR	17	12	09	SW/SE			03800	0.04	Brett & Tiffani Watson
		· · · · · · · · · · · · · · · · · · ·								TOTAL:	0.04	
											-	

# 5. MAPS and AUTHORIZATIONS

RECEIVED



- Enclosed is a map for the proposed change in place of use meeting the standards of OAR Chapter 690, Division 385.
- The water rights affected by this notice are not subject to forfeiture for nonuse under ORS 540.610.
- Each user affected by the proposed transfer has provided written authorization for the transfer and such authorization is on file with the district.
- The water rights affected by this change <u>do not require</u> a Land Use Compatibility Statement because ALL of the following apply: a) a change in place of use only, b) a change that does not involve the placement or modification of structures, c) the use of water is for irrigation **only** and d) the use is located within an irrigation district or an exclusive farm use zone.
  - The undersigned understand and acknowledge that the proposed change in place of use is subject to the approval of the Water Resources Department. The undersigned also understand and acknowledge that if the Water Resources Department finds the change in place of use allowed by the district under this notice results in injury to an existing water right, the Department may direct the district to cease delivery of water to the proposed place of use or direct the district to mitigate the injury.

# 6. SIGNATURES

I certify that to the best of my knowledge the information contained in this Notice of District Permanent Transfer is true and accurate.

Signature of District Manager

or Authorized Representative

FOR CANADAM

Type or Print Name of District Manager or Authorized Representative

Signature of User - (authorized place of use)

Signature of User – Brett Watson (proposed place of use)

Signature of User – Tiffani Watson (proposed place of use)

<u>9/20/23</u> Date

Date

9-14-23

Date

205ep2023 Date

14365

**District Internal** Notice: 2023-12

#### NOTICE OF DISTRICT INTERNAL TRANSFER (ORS 540.580)

RECEIVED

DEC 0 8 2023

OWRD

DISTRICT: Swalley Irrigation District 64672 Cook Avenue, Suite 1, Bend, OR 97703 ADDRESS: PHONE: 541/388-0658

1. WATER RIGHT: SWALLEY IRRIGATION DISTRICT CERTIFICATE(S): 74145 PRIORITY DATE: September 1, 1899

#### 2. TYPE OF CHANGE: PERMANENT CHANGE IN PLACE OF USE

#### 3. APPLICANTS(OFF):

NAME: **Brett Watson & Tiffani Watson** ADDRESS: 63610 Hunters Circle, Bend, OR 97701

#### 4. LOCATION OF USE: (Off Lands) AUTHORIZED POINT OF DIVERSION:

POD #3) N 985' & W 617' from the East ¼ corner, SE/NE of Section 29, T17S, R12E, W.M. (Diversion for Swalley's canal system) POD #15) Additional district diversion: NW1/4SE1/4, Section 14, T.15S., R. 12E, W.M.; 2170 feet North and 1350 feet West from the SE Corner of Section 14.

#### LOCATION OF AUTHORIZED PLACE OF USE (Off Lands)

	Section	1/4 1/4	Tax Lot	# of acres irrigated	Other Use
E12	09	SW/SE	03800	0.04	IRR
	E12	E12 09	E12 09 SW/SE	E12 09 SW/SE 03800	E12 09 SW/SE 03800 0.04

#### 5. RECIPIENT (ON):

#### NAME: **Brett Watson & Tiffani Watson** ADDRESS: 63610 Hunters Circle, Bend, OR 97701

# LOCATION OF PROPOSED USE (On Lands) AUTHORIZED POINT OF DIVERSION:

POD #3) N 985' & W 617' from the East ¼ corner, SE/NE of Section 29, T17S, R12E, W.M. (Diversion for Swalley's canal system), POD #15) Additional district diversion: NW1/4SE1/4, Section 14, T.15S., R. 12E.W.M.; 2170 feet North and 1350 feet West from the SE Corner of Section 14.

Township	Range	Section	1/4 1/4	Tax Lot	# of acres irrigated	Other Use
S17	E12	09	SW/SE	03800	0.04	IRR

7. EXHIBITS: Maps showing the location of the present and proposed irrigated lands (On & Off Maps)

Swalley Irrigation District hereby certifies that the applicant and recipient are the deed holders of subject properties; that our files are complete with a copy of the recorded documents; that the applicant's land has been irrigated within the last five years, and that applicant and recipient hereby authorize the transfer proposed herein.

NOTICE IS HEREBY GIVEN that this proposed change is subject to the approval of the Water Resources Department and that the Water Resources Department may reject the transfer or may require mitigation to avoid injury to other water right holders.

#### SWALLEY IRRIGATION DISTRICT AND APPLICANT. HEREBY SWEAR THAT THE ABOVE NOTICE FOR TRANSFER OF WATER RIGHT AND THE STATEMENTS MADE ARE TRUE AND CORRECT.

APPLICANT:	The Liver	9-14-23 2052P2
Brett Watson	Tiffani Watson	Date
RECIPIENT/DISTRICT:	6	4/20/23
Jer Camarata / Manager /	Swalley Irrigation District	Date

Jer Camarata / Manager / Swalley Irrigation District

14365 -



Oregon Water Resources Department 725 Summer Street NE, Suite A Salem, Oregon 97301-1266 (503) 986-0900 www.wrd.state.or.us Notice of District Permanent Water Right **Transfer** DEC 0 8 2023

OWRD

Filing of this notice must occur prior to making the change and must be included in the district's permanent transfer application, which is due no later than the end of the calendar year.

# **1. APPLICANT INFORMATION**

District: Swalley Irrigation District

Contact Person: Kathy Ferguson

Phone: 541-388-0658

Mailing Address: 64672 Cook Ave., Ste. 1\_\_\_\_\_

City: Bend State: OR Zip: 97703

\*Fax: \_\_\_\_\_ \*Optional information \*E-Mail address: kathy@swalley.com

District Internal Notice Number (DINN): 2023-13

# 2. PROPOSED CHANGE(S) TO WATER RIGHT(S)

Pursuant to ORS 540.580 and OAR Chapter 690, Division 385, the district is providing the Water Resources Department this notice of a proposed change in place of use prior to making the change. The district proposes to change the place of use for the following water rights:

CERTIFICATE NUMBER	PERMIT or TRANSFER NUMBER	DECREE (name, volume, and page)				
74145	2022-01	Swalley Irrigation District – Vol. 12, page 282 and Vol. 16 at page 14				
	-	And 396. Priority date is September 1, 1899				
	-					

# 3. AUTHORIZED POINTS OF DIVERSION (POD) OR APPROPRIATION (POA)

DECREE or CERTIFICATE	PERMIT or TRANSFER	POD / POA #	LOCATION – MEASURED DISTANCES
74145	2022-01	3&15	Swalley Main Canal - 985 ft. North & 617 ft West from the East SE
	-		Corner on Section 14
	-		

# 4. PROPOSED CHANGES TO THE WATER RIGHT

RECEIVED

-

The district proposes to change the place of use of the described water rights from the authorized location listed in Table I to the location listed in Table II.

				TAB	LE I – A	UTHOR	IZED PLA	CE OF U	JSE (POU)			
CERTIFICATE						L	EGAL DES	CRIPTI	ON			
DECREE or PERMIT	POD / POA #	PRIORITY DATE	USE	TWP	RNG	SEC	QQ	DLC	GOV'T LOT	TAX LOT	ACRES	UŞER NAME
74145	3 & 15	September 1, 1899	IRR	16	12	29	SE/NE			00200	0.70	Back Forty LLC
74145	3 & 15	September 1, 1899	IRR	16	12	29	SE/NE			00202	0.11	Back Forty LLC
74145	3 & 15	September 1, 1899	IRR	16	12	29	SE/NE			00203	0.19	Back Forty LLC
										TOTAL:	1.00	
				TA	BLE II –	PROPO	SED PLAC	CE OF U	SE (POU)	TOTAL.	1.00	
CERTIFICATE				-		L	EGAL DE	SCRIPTI	ION			
DECREE or PERMIT	POD / POA #	PRIORITY DATE	USE	TWP	RNG	SEC	QQ	DLC	GOV'T LOT	TAX LOT	ACRES	USER NAME
74145	3 & 15	September 1, 1899	IRR	16	12	29	SE/NE			00203	1.00	Back Forty LLC
						1						
										TOTAL:	1.00	

Notice of District Permanent Transfer Form

14365 -

# 5. MAPS and AUTHORIZATIONS

DEC 0 8 2023

RECEIVED

- Enclosed is a map for the proposed change in place of use meeting the standards of OAR OWRD Chapter 690, Division 385.
- The water rights affected by this notice are not subject to forfeiture for nonuse under ORS 540.610.
- Each user affected by the proposed transfer has provided written authorization for the transfer and such authorization is on file with the district.
- The water rights affected by this change <u>do not require</u> a Land Use Compatibility Statement because ALL of the following apply: a) a change in place of use only, b) a change that does not involve the placement or modification of structures, c) the use of water is for irrigation **only** and d) the use is located within an irrigation district or an exclusive farm use zone.
- The undersigned understand and acknowledge that the proposed change in place of use is subject to the approval of the Water Resources Department. The undersigned also understand and acknowledge that if the Water Resources Department finds the change in place of use allowed by the district under this notice results in injury to an existing water right, the Department may direct the district to cease delivery of water to the proposed place of use or direct the district to mitigate the injury.

#### 6. SIGNATURES

I certify that to the best of my knowledge the information contained in this Notice of District Permanent Transfer is true and accurate.

Signature of District Manager or Authorized Representative

On Cratmin

Type or Print Name of District Manager or Authorized Representative

Signature of User - SID (authorized place of use)

Signature of User – Back Forty LLC / Authorized Signer (proposed place of use)

Signature of User – (proposed place of use)

14365 =

**District Internal** Notice: 2023-13

#### NOTICE OF DISTRICT INTERNAL TRANSFER (ORS 540.580)

RECEIVED

DEC 0 8 2023

DISTRICT: **Swalley Irrigation District** OWRD ADDRESS: 64672 Cook Avenue, Suite 1, Bend, OR 97703 PHONE: 541/388-0658

1. WATER RIGHT: SWALLEY IRRIGATION DISTRICT CERTIFICATE(S): 74145 PRIORITY DATE: September 1, 1899

#### 2. TYPE OF CHANGE: PERMANENT CHANGE IN PLACE OF USE

#### 3. APPLICANTS(OFF):

NAME: **Back Forty LLC** ADDRESS: 20350 Tumalo Rd, Bend, OR 97701

#### 4. LOCATION OF USE: (Off Lands) AUTHORIZED POINT OF DIVERSION:

POD #3) N 985' & W 617' from the East ¼ corner, SE/NE of Section 29, T17S, R12E, W.M. (Diversion for Swalley's canal system) POD #15) Additional district diversion: NW1/4SE1/4, Section 14, T.15S., R. 12E, W.M.; 2170 feet North and 1350 feet West from the SE Corner of Section 14.

#### LOCATION OF AUTHORIZED PLACE OF USE (Off Lands)

Township	Range	Section	1/4 1/4	Tax Lot	# of acres irrigated	Other Use
S16	E12	29	SE/NE	00200	0.70	IRR
S16	E12	29	SE/NE	00202	0.11	IRR
S16	E12	29	SE/NE	00203	0.19	IRR

#### 5. RECIPIENT (ON):

NAME: **Back Forty LLC** 20350 Tumalo Rd, Bend, OR 97701 ADDRESS:

# LOCATION OF PROPOSED USE (On Lands) AUTHORIZED POINT OF DIVERSION: POD #3) N 985' & W 617' from the East ¼ corner, SE/NE of Section 29, T17S, R12E, W.M. (Diversion for

Swalley's canal system), POD #15) Additional district diversion: NW1/4SE1/4, Section 14, T.15S., R. 12E,W.M.; 2170 feet North and 1350 feet West from the SE Corner of Section 14.

Township	Range	Section	1/4 1/4	Tax Lot	# of acres irrigated	Other Use
S16	E12	29	SE/NE	00203	1.00	IRR

7. EXHIBITS: Maps showing the location of the present and proposed irrigated lands (On & Off Maps)

Swalley Irrigation District hereby certifies that the applicant and recipient are the deed holders of subject properties; that our files are complete with a copy of the recorded documents; that the applicant's land has been imgated within the last five years, and that applicant and recipient hereby authorize the transfer proposed herein.

NOTICE IS HEREBY GIVEN that this proposed change is subject to the approval of the Water Resources Department and that the Water Resources Department may reject the transfer or many require mitigation to avoid injury to other water right holders.

SWALLEY IRRIGATION DISTRICT AND APPLICANT, HEREBY SWEAR THAT THE ABOVE NOTICE FOR TRANSFER OF WATER RIGHT AND THE STATEMENTS MADE ARE TRUE AND CORRECT.

APPLICANT: Bate 24/2023 Back Forty LLC / Authorized Signer by ! Rand Campbell

**RECIPIENT/DISTRICT:** 

Jer Camarata / Manager / Swalley Irrigation District

14365 -



Oregon Water Resources Department 725 Summer Street NE, Suite A Salem, Oregon 97301-1266 (503) 986-0900 www.wrd.state.or.us Notice of District Schweizerha

# Permanent Water RightTransferRECEIVEDDEC 0 8 2023

Filing of this notice must occur prior to making the change and must be included in the district VRD permanent transfer application, which is due no later than the end of the calendar year.

# 1. APPLICANT INFORMATION

District: Swalley Irrigation District

Contact Person: Kathy Ferguson

Phone: 541-388-0658

Mailing Address: 64672 Cook Ave., Ste. 1\_\_\_\_

City: Bend State: OR Zip: 97703

\*Fax: \_\_\_\_\_ \*Optional information \*E-Mail address: kathy@swalley.com

District Internal Notice Number (DINN): 2023-14

# 2. PROPOSED CHANGE(S) TO WATER RIGHT(S)

Pursuant to ORS 540.580 and OAR Chapter 690, Division 385, the district is providing the Water Resources Department this notice of a proposed change in place of use prior to making the change. The district proposes to change the place of use for the following water rights:

CERTIFICATE NUMBER	PERMIT or TRANSFER NUMBER	DECREE (name, volume, and page)
74145	2022-01	Swalley Irrigation District – Vol. 12, page 282 and Vol. 16 at page 148
	-	And 396. Priority date is September 1, 1899
	-	

# 3. AUTHORIZED POINTS OF DIVERSION (POD) OR APPROPRIATION (POA)

DECREE or CERTIFICATE	PERMIT or TRANSFER	POD / POA #	LOCATION MEASURED DISTANCES
74145 2022-0.1 3 & 15	Swalley Main Canal - 985 ft. North & 617 ft West from the East SE		
	-		Corner on Section 14
	-		

# 4. PROPOSED CHANGES TO THE WATER RIGHT

The district proposes to change the place of use of the described water rights from the authorized location listed in Table I to the location listed in Table II.

				TAB	LE I – A	UTHOR	IZED PLA	CE OF U	JSE (POU)			
CERTIFICATE						L	EGAL DES	CRIPTI	ON			
DECREE or PERMIT	POD / POA #	PRIORITY DATE	USE	TWP	RNG	SEC	QQ	DLC	GOV'T LOT	TAXLOT	ACRES	USER NAME
74145	3 &15	September 1, 1899	IRR	17	12	16	NW/NE			00600	0.19	Crystal Schweizerhof
				TA	BLE II –	PROPO	SED PLAC	E OF U	SE (POU)	TOTAL:	0.19	
CERTIFICATE						I	EGAL DE	CRIPTI	ION			
DECREE or PERMIT	POD / POA #	PRIORITY DATE	USE	TWP	RNG	SEC	QQ	DLC	GOV'T LOT	TAXLOT	ACRES	USER NAME
74145	3 & 15	September 1, 1899		17		16	NW/NE			00600	0.19	Crystal Schweizerhof
										TOTAL:	0.19	

DEC 0 8 2023

OWRD

.

- Enclosed is a map for the proposed change in place of use meeting the standards of OAR Chapter 690, Division 385.
- The water rights affected by this notice are not subject to forfeiture for nonuse under ORS 540.610.

Each user affected by the proposed transfer has provided written authorization for the transfer and such authorization is on file with the district.

The water rights affected by this change do not require a Land Use Compatibility Statement because ALL of the following apply: a) a change in place of use only, b) a change that does not involve the placement or modification of structures, c) the use of water is for irrigation only and d) the use is located within an irrigation district or an exclusive farm use zone.

The undersigned understand and acknowledge that the proposed change in place of use is subject to the approval of the Water Resources Department. The undersigned also understand and acknowledge that if the Water Resources Department finds the change in place of use allowed by the district under this notice results in injury to an existing water right, the Department may direct the district to cease delivery of water to the proposed place of use or direct the district to mitigate the injury.

# 6. SIGNATURES

I certify that to the best of my knowledge the information contained in this Notice of District Permanent Transfer is true and accurate.

Signature of District Manager or Authorized Representative

Type or Print Name of District Manager

or Authorized Representative

Signature of User - Crystal Schweizerhof (authorized place of use)

Signature of User -(authorized place of use)

Signature of User – Crystal Schweizerhof (proposed place of use)

Signature of User -(proposed place of use)

lo/q

Date

RECEIVED Date DEC 0 8 2023

3 OWRE

14365 -

Mar. 2015

Notice of District Permanent Transfer Form

Page 3 of 3

**District Internal** Notice: 2023-14

#### NOTICE OF DISTRICT INTERNAL TRANSFER (ORS 540.580)

DISTRICT: **Swalley Irrigation District** OWRD ADDRESS: 64672 Cook Avenue, Suite 1, Bend, OR 97703 PHONE: 541/388-0658

1. WATER RIGHT: SWALLEY IRRIGATION DISTRICT CERTIFICATE(S): 74145 PRIORITY DATE: September 1, 1899

#### 2. TYPE OF CHANGE: PERMANENT CHANGE IN PLACE OF USE

#### 3. APPLICANTS(OFF):

NAME: **Crystal Schweizerhof** ADDRESS: Sector and scheme and or or of

#### 4. LOCATION OF USE: (Off Lands) AUTHORIZED POINT OF DIVERSION:

POD #3) N 985' & W 617' from the East ¼ corner, SE/NE of Section 29, T17S, R12E, W.M. (Diversion for Swalley's canal system) POD #15) Additional district diversion: NW1/4SE1/4, Section 14, T.15S., R. 12E, W.M.; 2170 feet North and 1350 feet West from the SE Corner of Section 14.

#### LOCATION OF AUTHORIZED PLACE OF USE (Off Lands)

Township	Range	Section	1/4 1/4	Tax Lot	# of acres irrigated	Other Use
S17	E12	16	NW/NE	00600	0.19	IRR

#### 5. RECIPIENT (ON):

NAME: **Crystal Schweizerhof** ADDRESS: 63560 Hunters Circle, Bend, OR 97701

#### 6. LOCATION OF PROPOSED USE (On Lands) AUTHORIZED POINT OF DIVERSION: POD #3) N 985' & W 617' from the East ¼ corner, SE/NE of Section 29, T17S, R12E, W.M. (Diversion for Swalley's canal system), POD #15) Additional district diversion: NW1/4SE1/4, Section 14, T.15S., R. 12E,W.M.; 2170 feet North and 1350 feet West from the SE Corner of Section 14.

Township	Range	Section	1/4 1/4	Tax Lot	# of acres irrigated	Other Use
S17	E12	16	NW/NE	00600	0.19	IRR

7. EXHIBITS: Maps showing the location of the present and proposed irrigated lands (On & Off Maps)

Swalley Imigation District hereby certifies that the applicant and recipient are the deed holders of subject properties; that our files are complete with a copy of the recorded documents: that the applicant's land has been irritated within the last five years, and that applicant and recipient hereby authorize the transfer proposed herein.

NOTICE IS HEREBY GIVEN that this proposed change is subject to the approval of the Water Resources Department and that the Water Resources Department may reject the transfer or may require mitigation to avoid injury to other water right holders.

SWALLEY IRRIGATION DISTRICT AND APPLICANT, HEREBY SWEAR THAT THE ABOVE NOTICE FOR TRANSFER OF WATER RIGHT AND THE STATEMENTS MADE ARE TRUE AND CORRECT.

	10-6-23
Crystal Schweizennet	Date
RECIPIENT/DISTRICT:	112/9/23
lor Commission / Managor / Swallow Irrigation District	Pate

Jer Camarata / Manager / Swalley Irrigation Distric

14365 -

DEC 0 8 2023

RECEIVED



**Oregon Water Resources Department** 725 Summer Street NE, Suite A Salem, Oregon 97301-1266 (503) 986-0900 www.wrd.state.or.us

Adam Gibert **Notice of District Permanent Water Right** 

trust

# Transfer

Filing of this notice must occur prior to making the change and must be included in the district's permanent transfer application, which is due no later than the end of the calendar year.

# **1. APPLICANT INFORMATION**

District: Swalle	ey Irrigation District			RECE	IVED	)
Contact Person	Kathy Ferguson		Phone: 541-388-0658	DECO	B 2023	3
Mailing Addres	s: 64672 Cook Ave., S	Ste. 1		OW	RD	
City: Bend	State: OR	Zip: <u>97703</u>				
*Fax:		*E-Mail address:	kathy@swalley.com			

\*Optional information

District Internal Notice Number (DINN): 2023-15

# 2. PROPOSED CHANGE(S) TO WATER RIGHT(S)

Pursuant to ORS 540.580 and OAR Chapter 690, Division 385, the district is providing the Water Resources Department this notice of a proposed change in place of use prior to making the change. The district proposes to change the place of use for the following water rights:

CERTIFICATE NUMBER	PERMIT or TRANSFER NUMBER	DECREE (name, volume, and page)
74145	2022-01	Swalley Irrigation District – Vol. 12, page 282 and Vol. 16 at page 148
	-	And 396. Priority date is September 1, 1899

# 3. AUTHORIZED POINTS OF DIVERSION (POD) OR APPROPRIATION (POA)

DECREE or CERTIFICATE	PERMIT or TRANSFER	POD / POA #	LOCATION – MEASURED DISTANCES
74145	2822-01	3 & 15	Swalley Main Canal - 985 ft. North & 617 ft West from the East SE
			Corner on Section 14
	-		

# 4. PROPOSED CHANGES TO THE WATER RIGHT

The district proposes to change the place of use of the described water rights from the authorized location listed in Table I to the location listed in Table II.

				TAB	BLE I – A	UTHOF	RIZED PLA	CE OF	USE (POU)			ć
CERTIFICATE						I	EGAL DES	SCRIPT	ION			
DECREE or PERMIT	POD / POA #	PRIORITY DATE	USE	TWP	RNG	SEC	QQ	DLC	GOV'T LOT	TAX LOT	ACRES	USER NAME
74145	3 &15	September 1, 1899	IRR	16	12	29	NE/NW			00400	0.45	Adams Gilbert Trust/Clayton Adams & Deborah Rief-Adams
-										17		
										TOTAL:	0.45	
		1		TA	BLE II -		DSED PLAC	and the App State			1	1
CERTIFICATE DECREE or PERMIT	POD / POA #	PRIORITY DATE	USE	TWP	RNG	SEC	QQ	DLC	GOV'T LOT	TAX LOT	ACRES	USER NAME
74145	3 & 15	September 1, 1899	IRR	16	12	29	NE/NW			00400	0.45	Adams Gilbert Trust/Clayton Adams & Deborah Rief-Adams
										TOTAL:	0.45	

RECEIVED

DEC 08 2023

OWRD

# 5. MAPS and AUTHORIZATIONS

- Enclosed is a map for the proposed change in place of use meeting the standards of OAR Chapter 690, Division 385.
- The water rights affected by this notice are not subject to forfeiture for nonuse under ORS 540.610.
- Each user affected by the proposed transfer has provided written authorization for the transfer and such authorization is on file with the district.
- The water rights affected by this change <u>do not require</u> a Land Use Compatibility Statement because ALL of the following apply: a) a change in place of use only, b) a change that does not involve the placement or modification of structures, c) the use of water is for irrigation **only** and d) the use is located within an irrigation district or an exclusive farm use zone.
- The undersigned understand and acknowledge that the proposed change in place of use is subject to the approval of the Water Resources Department. The undersigned also understand and acknowledge that if the Water Resources Department finds the change in place of use allowed by the district under this notice results in injury to an existing water right, the Department may direct the district to cease delivery of water to the proposed place of use or direct the district to mitigate the injury.

# 6. SIGNATURES

I certify that to the best of my knowledge the information contained in this Notice of District Permanent Transfer is true and accurate.

Signature of District Manager or Authorized Representative

En Stantin Type or Print Name of District Manager

or Authorized Representative

Signature of User - SID

(authorized place of use)

Signature of User – Adams Gilbert Trust / Clayton Adams (proposed place of use)

Signature of User – Adams Gilbert Trust / Deborah Rief-Adams (proposed place of use)

14365 - ...

RECEIVED DEC 0 8 2023

OWRD Mar. 2015 District Internal Notice: 2023-15

#### NOTICE OF DISTRICT INTERNAL TRANSFER (ORS 540.580)

RECEIVED

DEC 0 8 2023

OWRD

DISTRICT: Swalley Irrigation District

ADDRESS: 64672 Cook Avenue, Suite 1, Bend, OR 97703 PHONE: 541/388-0658

1. WATER RIGHT: SWALLEY IRRIGATION DISTRICT CERTIFICATE(S): 74145 PRIORITY DATE: September 1, 1899

#### 2. TYPE OF CHANGE: PERMANENT CHANGE IN PLACE OF USE

3. APPLICANTS(OFF):

NAME: Adams Gilbert Trust – Clayton Adams & Deborah Rief-Adams ADDRESS: 2012 - 100 - 2010 OR 97703

#### 4. LOCATION OF USE: (Off Lands) AUTHORIZED POINT OF DIVERSION:

POD #3) N 985' & W 617' from the East ¼ corner, SE/NE of Section 29, T17S, R12E, W.M. (Diversion for Swalley's canal system) POD #15) Additional district diversion: NW1/4SE1/4, Section 14, T.15S., R. 12E, W.M.; 2170 feet North and 1350 feet West from the SE Corner of Section 14.

#### LOCATION OF AUTHORIZED PLACE OF USE (Off Lands)

Township	Range	Section	1/4 1/4	Tax Lot	# of acres irrigated	Other Use	
S16	E12	29	NE/NW	00400	0.45	IRR	

#### 5. RECIPIENT (ON):

NAME: Adams Gilbert Trust – Clayton Adams & Deborah Rief-Adams ADDRESS: 20144 Elder Ln, Bend, OR 97703

#### LOCATION OF PROPOSED USE (On Lands) AUTHORIZED POINT OF DIVERSION: POD #3) N 985' & W 617' from the East ¼ corner, SE/NE of Section 29, T17S, R12E, W.M. (Diversion for Swalley's canal system), POD #15) Additional district diversion: NW1/4SE1/4, Section 14, T.15S., R. 12E,W.M.; 2170 feet North and 1350 feet West from the SE Corner of Section 14.

Range	Section	1/4 1/4	Tax Lot	# of acres irrigated	Other Use
E12	29	NE/NW	00400	0.45	IRR

7. EXHIBITS: Maps showing the location of the present and proposed irrigated lands (On & Off Maps)

Swalley Irrigation District hereby certifies that the applicant and recipient are the deed holders of subject properties; that our files are complete with a copy of the recorded documents; that the applicant's land has been irrigated within the last five years, and that applicant and recipient hereby authorize the transfer proposed herein.

NOTICE IS HEREBY GIVEN that this proposed change is subject to the approval of the Water Resources Department and that the Water Resources Department may reject the transfer or may require mitigation to avoid injury to other water right holders.

SWALLEY IRRIGATION DISTRICT AND APPLICANT, HEREBY SWEAR THAT THE ABOVE NOTICE FOR TRANSFER OF WATER RIGHT AND THE STATEMENTS MADE ARE TRUE AND CORRECT.

APPLICANT: aduns Adams Gilbert Prust / Clayton Adams Deborah Rief-Ada RECIPIENT/DISTRICT:

14365 -

Jer Camarata / Manager / Swalley Irrigation District

Mark Lee



Oregon Water Resources Department 725 Summer Street NE, Suite A Salem, Oregon 97301-1266 (503) 986-0900 www.wrd.state.or.us Notice of District Permanent Water Right RECEIVED



OWRD 4

DEC 08 2023

Filing of this notice must occur prior to making the change and must be included in the district's permanent transfer application, which is due no later than the end of the calendar year.

# **1. APPLICANT INFORMATION**

District: Swalley Irrigation District

Contact Person: Kathy Ferguson

Phone: <u>541-388-0658</u>

Mailing Address: 64672 Cook Ave., Ste. 1\_\_\_\_

City: Bend State: OR Zip: 97703

\*Fax: \_\_\_\_\_ \*Optional information \*E-Mail address: kathy@swalley.com

District Internal Notice Number (DINN): 2023-17

# 2. PROPOSED CHANGE(S) TO WATER RIGHT(S)

Pursuant to ORS 540.580 and OAR Chapter 690, Division 385, the district is providing the Water Resources Department this notice of a proposed change in place of use prior to making the change. The district proposes to change the place of use for the following water rights:

CERTIFICATE NUMBER	PERMIT or TRANSFER NUMBER	DECREE (name, volume, and page)					
74145	2022-01	Swalley Irrigation District – Vol. 12, page 282 and Vol. 16 at page 148					
	-	And 396. Priority date is September 1, 1899					
	-						

# 3. AUTHORIZED POINTS OF DIVERSION (POD) OR APPROPRIATION (POA)

DECREE or CERTIFICATE	PERMIT or TRANSFER	POD / POA #	LOCATION – MEASURED DISTANCES						
74145	2022-01	3 & 15	Swalley Main Canal - 985 ft. North & 617 ft West from the East SE						
	-		Corner on Section 14						
	-								

RECEIVED

# 4. PROPOSED CHANGES TO THE WATER RIGHT

DEC 08 2023

The district proposes to change the place of use of the described water rights from the authorized location listed in Table I to the location listed in Table II.

				ТАВ	LE I – <mark>A</mark>	UTHOR	IZED PLA	CE OF U	USE (POU)			
CERTIFICATE					1 <u>12125</u>	L	EGAL DE	SCRIPTI	ION			
DECREE or PERMIT	POD / POA #	PRIORITY DATE	USE	TWP	RNG	SEC	QQ	DLC	GOV'T LOT	TAX LOT	ACRES	USER NAME
74145	3 & 15	September 1, 1899	IRR	17	12	04	NW/SE			00511	0.43	Mark Lee
										TOTAL:	0.43	
				TA	BLE II –	PROPO	SED PLAC	CE OF U	SE (POU)			
CERTIFICATE					-	I	EGAL DE	CRIPT	ION			
DECREE or PERMIT	POD / POA #	PRIORITY DATE	USE	TWP	RNG	SEC	QQ	DLC	GOV'T LOT	TAX LOT	ACRES	USER NAME
74145	3 & 15	September 1, 1899	IRR	17	12	04	NW/SE			00511	0.43	Mark Lee
										TOTAL:	0.43	

# 5. MAPS and AUTHORIZATIONS

RECEIVED

DEC: 0 8 2023

Enclosed is a map for the proposed change in place of use meeting the standards of OAR Chapter 690, Division 385.

The water rights affected by this notice are not subject to forfeiture for nonuse under ORS 540.610.

Each user affected by the proposed transfer has provided written authorization for the transfer and such authorization is on file with the district.

The water rights affected by this change <u>do not require</u> a Land Use Compatibility Statement because ALL of the following apply: a) a change in place of use only, b) a change that does not involve the placement or modification of structures, c) the use of water is for irrigation **only** and d) the use is located within an irrigation district or an exclusive farm use zone.

The undersigned understand and acknowledge that the proposed change in place of use is subject to the approval of the Water Resources Department. The undersigned also understand and acknowledge that if the Water Resources Department finds the change in place of use allowed by the district under this notice results in injury to an existing water right, the Department may direct the district to cease delivery of water to the proposed place of use or direct the district to mitigate the injury.

## 6. SIGNATURES

I certify that to the best of my knowledge the information contained in this Notice of District Permanent Transfer is true and accurate.

Signature of District Manager or Authorized Representative

JER CANTONIA

Type or Print Name of District Manager or Authorized Representative

Signature of User - SID (authorized place of use)

Signature of User – Mark Lee (proposed place of use)

Signature of User - (proposed place of use)

7/26/23 Date

Date

District Internal Notice: 2023-17

DISTRICT:

ADDRESS:

#### NOTICE OF DISTRICT INTERNAL TRANSFER (ORS 540.580)

OWRD

64672 Cook Avenue, Suite 1, Bend, OR 97703 PHONE: 541/388-0658 1. WATER RIGHT: SWALLEY IRRIGATION DISTRICT

> CERTIFICATE(S): 74145 PRIORITY DATE: September 1, 1899

2. TYPE OF CHANGE: PERMANENT CHANGE IN PLACE OF USE

#### 3. APPLICANTS(OFF):

NAME: Mark Lee ADDRESS: 64120 Harris Way, Bend, OR 97701

**Swalley Irrigation District** 

#### 4. LOCATION OF USE: (Off Lands) AUTHORIZED POINT OF DIVERSION:

POD #3) N 985' & W 617' from the East ¼ corner, SE/NE of Section 29, T17S, R12E, W.M. (Diversion for Swalley's canal system) POD #15) Additional district diversion: NW1/4SE1/4, Section 14, T.15S., R. 12E, W.M.; 2170 feet North and 1350 feet West from the SE Corner of Section 14.

#### LOCATION OF AUTHORIZED PLACE OF USE (Off Lands)

Township	Range	Section	1/4 1/4	Tax Lot	# of acres irrigated	Other Use
S17	E12	04	NW/SE	00511	0.43	IRR
		+				

#### 5. RECIPIENT (ON):

Mark Lee NAME: ADDRESS: 64120 Harris Way, Bend, OR 97701

2170 feet North and 1350 feet West from the SE Corner of Section 14.

#### 6. LOCATION OF PROPOSED USE (On Lands) AUTHORIZED POINT OF DIVERSION: POD #3) N 985' & W 617' from the East ¼ corner, SE/NE of Section 29, T17S, R12E, W.M. (Diversion for Swalley's canal system), POD #15) Additional district diversion: NW1/4SE1/4, Section 14, T.15S., R. 12E,W.M.;

Township	Range	Section	1/4 1/4	Tax Lot	# of acres irrigated	Other Use	
S17	E12	04	NW/SE	00511	0.43	IRR	
_							

7. EXHIBITS: Maps showing the location of the present and proposed irrigated lands (On & Off Maps)

Swalley Irrigation District hereby certifies that the applicant and recipient are the deed holders of subject properties; that our files are complete with a copy of the recorded documents; that the applicant's land has been irrigated within the last five years, and that applicant and recipient hereby authorize the transfer proposed herein.

NOTICE IS HEREBY GIVEN that this proposed change is subject to the approval of the Water Resources Department and that the Water Resources Department may reject the transfer or may require mitigation to avoid injury to other water right holders.

SWALLEY IRRIGATION DISTRICT AND APPLICANT, HEREBY SWEAR THAT THE ABOVE NOTICE FOR TRANSFER OF WATER RIGHT AND THE STATEMENTS MADE ARE TRUE AND CORRECT.

APPLICANT: Mark Lee **RECIPIEN**<sup>-</sup>/DISTRICT:

Jer Camarata / Manager / Swalley Irrigation District

Date

14365 -



Oregon Water Resources Department 725 Summer Street NE, Suite A Salem, Oregon 97301-1266 (503) 986-0900 www.wrd.state.or.us Notice of District Kunze Quinn

**Permanent Water Right** 

# Transfer

Filing of this notice must occur prior to making the change and must be included in the district's permanent transfer application, which is due no later than the end of the calendar year.

# 1. APPLICANT INFORMATION

District: Swalle	y Irrigation District				D		
Contact Person:	Kathy Ferguson		Phone: 541-388-0658	0	DEC 08 20		
Mailing Addres	s: 64672 Cook Ave.,	Ste. 1		1	OWRD	••	
City: Bend	State: OR	Zip: <u>97703</u>					
*Fax: *Optional informa	tion	*E-Mail address:	kathy@swalley.com				

District Internal Notice Number (DINN): 2023-18

# 2. PROPOSED CHANGE(S) TO WATER RIGHT(S)

Pursuant to ORS 540.580 and OAR Chapter 690, Division 385, the district is providing the Water Resources Department this notice of a proposed change in place of use prior to making the change. The district proposes to change the place of use for the following water rights:

CERTIFICATE NUMBER	PERMIT or TRANSFER NUMBER	DECREE (name, volume, and page)					
74145	2022-01	Swalley Irrigation District – Vol. 12, page 282 and Vol. 16 at page 148					
	-	And 396. Priority date is September 1, 1899					
	-						

# 3. AUTHORIZED POINTS OF DIVERSION (POD) OR APPROPRIATION (POA)

DECREE or CERTIFICATE	PERMIT or TRANSFER	POD / POA,#	LOCATION – MEASURED DISTANCES
74145	2022-01	3 & 13	Swalley Main Canal - 985 ft. North & 617 ft West from the East 3E
			Corner on Section 14
	-		

## 4. PROPOSED CHANGES TO THE WATER RIGHT

The district proposes to change the place of use of the described water rights from the authorized location listed in Table I to the location listed in Table II.

				TAB	SLE I – A	UTHOR	RIZED PLA	CE OF	USE (POU)			
CERTIFICATE						L	EGAL DES	SCRIPT	ION			
DECREE or PERMIT	POD / POA #	PRIORITY DATE	USE	TWP	RNG	SEC	QQ	DLC	GOV'T LOT	TAXLOT	ACRES	USER NAME
74145	3 & 15	September 1, 1899	IRR	16	12	29	SE/NW			02100	0.10	Kunze Quinn Trust
74145	3 & 15	September 1, 1899	IRR	16	12	29	SW/NW			02100	0.20	Kunze Quinn Trust
											_	
										TOTAL:	0.30	
				TA	BLE II –	PROPC	SED PLAC	CE OF U	SE (POU)			
CERTIFICATE						I	EGAL DE	SCRIPT	ION			
DECREE or PERMIT	POD / POA #	PRIORITY DATE	USE	TWP	RNG	SEC	QQ	DLC	GOV'T LOT	TAX LOT	ACRES	USER NAME
74145	3 & 15	September 1, 1899	IRR	16	12	29	SE/NW	-		02100	0.30	Kunze Quinn Trust
	<u> </u>									TOTAL:	0.30	

RECEIVED

# DEC 0 8 2023

OWRD

RECEIVED

Enclosed is a map for the proposed change in place of use meeting the standards of OARCE 08 2023 Chapter 690, Division 385. OWRD

The water rights affected by this notice are not subject to forfeiture for nonuse under ORS X 540.610.

Each user affected by the proposed transfer has provided written authorization for the transfer and such authorization is on file with the district.

The water rights affected by this change do not require a Land Use Compatibility Statement because ALL of the following apply: a) a change in place of use only, b) a change that does not involve the placement or modification of structures, c) the use of water is for irrigation only and d) the use is located within an irrigation district or an exclusive farm use zone.

The undersigned understand and acknowledge that the proposed change in place of use is subject to the approval of the Water Resources Department. The undersigned also understand and acknowledge that if the Water Resources Department finds the change in place of use allowed by the district under this notice results in injury to an existing water right, the Department may direct the district to cease delivery of water to the proposed place of use or direct the district to mitigate the injury.

# **6. SIGNATURES**

I certify that to the best of my knowledge the information contained in this Notice of District Permanent Transfer is true and accurate.

Signature of District Manager or Authorized Representative

Type or Print Name of District Manager

or Authorized Representative

triver (. T. )

Signature of User - Kunze Quinn Trust/ Jon Kunze (authorized place of use)

Signature of User - Kunze Quinn Trust/ Maureen Quinn (authorized place of use)

Signature of User – Kunze Quinn Trust/ Jon Kunze (proposed place of use)

Signature of User - Kunze Quinn Trust/ Maureen Quinn (proposed place of use)

10/11/23

10/10

14365 -

#### NOTICE OF DISTRICT INTERNAL TRANSFER (ORS 540.580)

RECEIVED

**DEC 08 2023** 

DISTRICT: Swalley Irrigation District

ADDRESS: 64672 Cook Avenue, Suite 1, Bend, OR 97703 PHONE: 541/388-0658

OWRD

1. WATER RIGHT: SWALLEY IRRIGATION DISTRICT CERTIFICATE(S): 74145 PRIORITY DATE: September 1, 1899

#### 2. TYPE OF CHANGE: PERMANENT CHANGE IN PLACE OF USE

#### 3. APPLICANTS(OFF):

 NAME:
 Kunze Quinn Trust

 ADDRESS:
 65015 Hopper Rd, Bend, OR 97703

#### 4. LOCATION OF USE: (Off Lands) AUTHORIZED POINT OF DIVERSION:

POD #3) N 985' & W 617' from the East ¼ corner, SE/NE of Section 29, T17S, R12E, W.M. (Diversion for Swalley's canal system) POD #15) Additional district diversion: NW1/4SE1/4, Section 14, T.15S., R. 12E, W.M.; 2170 feet North and 1350 feet West from the SE Corner of Section 14.

#### LOCATION OF AUTHORIZED PLACE OF USE (Off Lands)

Township	Range	Section	1/4 1/4	Tax Lot	# of acres irrigated	Other Use
S16	E12	29	SE/NW	02100	0.10	IRR
S16	E12	29	SW/NW	02100	0.20	IRR

#### 5. RECIPIENT (ON):

NAME: Kunze Quinn Trust ADDRESS: 65015 Hopper Rd, Bend, OR 97703

#### 6. LOCATION OF PROPOSED USE (On Lands) AUTHORIZED POINT OF DIVERSION:

POD #3) N 985' & W 617' from the East ¼ corner, SE/NE of Section 29, T17S, R12E, W.M. (Diversion for Swalley's canal system), POD #15) Additional district diversion: NW1/4SE1/4, Section 14, T.15S., R. 12E,W.M.; 2170 feet North and 1350 feet West from the SE Corner of Section 14.

Township	Range	Section	1/4 1/4	Tax Lot	# of acres irrigated	Other Use
S16	E12	29	SE/NW	02100	0.30	IRR
						tan lan

7. EXHIBITS: Maps showing the location of the present and proposed irrigated lands (On & Off Maps)

Swalley Irrigation District hereby certifies that the applicant and recipient are the deed holders of subject properties; that our files are complete with a copy of the recorded documents; that the applicant's land has been irrigated within the last five years, and that applicant and recipient hereby authorize the transfer proposed herein.

NOTICE IS HEREBY GIVEN that this proposed change is subject to the approval of the Water Resources Department and that the Water Resources Department may reject the transfer or may require mitigation to avoid injury to other water right holders.

SWALLEY IRRIGATION DISTRICT AND APPLICANT, HEREBY SWEAR THAT THE ABOVE NOTICE FOR TRANSFER OF WATER RIGHT AND THE STATEMENTS MADE ARE TRUE AND CORRECT.

APPLICANT: Kunze Quinn Trust / Jon Kunze Maureen Quinn **RECIPIENT/DISTRICT:** Jer Camarata / Manager / Swalley Irrigation District 14365



Notice of District Permanent Water Right

## Transfer

Filing of this notice must occur prior to making the change and must be included in the district's permanent transfer application, which is due no later than the end of the calendar year.

<b>1. APPLICANT INFORMATION</b>
---------------------------------

\*E-Mail address: kathy@swalley.com

RECEIVED

District: Swalley Irrigation District

Contact Person: Kathy Ferguson

Phone: <u>541-388-0658</u>

OWRD

Mailing Address: 64672 Cook Ave., Ste. 1\_\_\_\_\_

City: Bend State: OR Zip: 97703

\*Fax:

\*Optional information

District Internal Notice Number (DINN): 2023-19

## 2. PROPOSED CHANGE(S) TO WATER RIGHT(S)

Pursuant to ORS 540.580 and OAR Chapter 690, Division 385, the district is providing the Water Resources Department this notice of a proposed change in place of use prior to making the change. The district proposes to change the place of use for the following water rights:

CERTIFICATE NUMBER	PERMIT or TRANSFER NUMBER	DECREE (name, volume, and page)
74145	2022-01	Swalley Irrigation District – Vol. 12, page 282 and Vol. 16 at page 148
	-	And 396. Priority date is September 1, 1899
	-	

## 3. AUTHORIZED POINTS OF DIVERSION (POD) OR APPROPRIATION (POA)

The authorized point(s) of diversion (POD) or appropriation (POA) for the water rights affected by this notice are as follows:

DECREE or CERTIFICATE	PERMIT or POD / TRANSFER POA #		LOCATION – MEASURED DISTANCES
74145 2022-01		.3 & 15	Swalley Main Canal - 985 ft. North & 617 ft West from the East SE
	-		Corner on Section 14
	-		

RECEIVED

The district proposes to change the place of use of the described water rights from the authorized location listed in Table I to the OWRD

Decrepting because of proper type of proper type of proper type of type					TAB	BLE I – A	UTHOR	NIZED PLA	CE OF U	USE (POU)			
DECREE or PERMITPOD / POA #PRIORITY DATEUSETWPRNGSECQQDLCGOVT LOTTAX LOTACRESUSER NAME741453 &15September 1, 1899IRR171216NW/NE028000.02Kenneth D. Dority741453 &15September 1, 1899IRR171216NW/NE028000.02Kenneth D. Dority741453 &15September 1, 1899IRR171216SW/NE028000.02Kenneth D. Dority741453 &15September 1, 1899IRR171216IGIG028000.02Kenneth D. Dority741453 &15September 1, 1899IRR171216IGIGIGIGIGIGIG716IGI	CERTIFICATE						I	EGAL DES	CRIPTI	ION			
1110         3 & 13         September 1, 1899         IRR         17         12         16         SW/NE         02800         0.28         Kenneth D. Dority           74145         3 & 15         September 1, 1899         IRR         17         12         16         SW/NE         02800         0.28         Kenneth D. Dority           74145         3 & 15         September 1, 1899         IRR         17         12         16         SW/NE         02800         0.28         Kenneth D. Dority           74145         3 & 15         September 1, 1899         IRR         17         12         16         SW/NE         02800         0.28         Kenneth D. Dority           74145         14         1	<b>DECREE</b> or			USE	TWP	RNG	SEC	QQ	DLC		TAX LOT	ACRES	USER NAME
Image: state of the state o	74145	3 & 15	September 1, 1899	IRR	17	12	16	NW/NE			02800	0.02	Kenneth D. Dority
TABLE II – PROPOSED PLACE OF USE (POU)         CERTIFICATE DECREE or POD / PRIORITY PERMIT       POD / PRIORITY DATE       USE       TWP RNG SEC       GOV'T DLC       GOV'T TAX LOT       ACRES       USER NAME	74145	3 & 15	September 1, 1899	IRR	17	12	16	SW/NE			02800	0.28	Kenneth D. Dority
TABLE II – PROPOSED PLACE OF USE (POU)         CERTIFICATE DECREE or POD / PRIORITY PERMIT       POD / PRIORITY DATE       USE       TWP RNG SEC       GOV'T DLC       GOV'T TAX LOT       ACRES       USER NAME													
TABLE II – PROPOSED PLACE OF USE (POU)         CERTIFICATE DECREE or POD / PRIORITY PERMIT       POD / PRIORITY DATE       USE TWP RNG SEC QQ       GOV'T DLC       TABLE II – PROPOSED PLACE OF USE (POU)													
TABLE II – PROPOSED PLACE OF USE (POU)         CERTIFICATE DECREE or POD / PRIORITY PERMIT       POD / PRIORITY DATE       USE       TWP       LEGAL DESCRIPTION         USE       TWP       RNG       SEC       QQ       DLC       GOV'T       TAX LOT       ACRES       USER NAME													
CERTIFICATE       POD /       PRIORITY       Legal description         DECREE or       POD /       PRIORITY       USE       TWP       RNG       SEC       QQ       DLC       GOV'T       ACRES       USER NAME											TOTAL:	0.30	
CERTIFICATE     POD /     PRIORITY       DECREE or     POD /       PERMIT     POA #       DATE     USE       TWP     RNG       SEC     QQ       DLC     LOT       TAX LOT     ACRES       USER NAME					ТА	BLE II –		and the state of the					
	<b>DECREE</b> or	1		TIOT	THEF	DNG				GOV'T	TAVIOT	ACDES	TOPE NAME
74145 3 & 15 September 1, 1899 IKK 17 12 10 IN W/INE 02800 0.50 Keineur D. Donty		And the set of the last		Contrada o la colocida de la contra	A configuration of the little street		1		DLC	LOI			I I I I I I I I I I I I I I I I I I I
	74145	3 & 15	September 1, 1899	IRR	17	12	10	IN W/INE			02800	0.30	Keimeur D. Donty
							-	-	-				
TOTAL: 0.30			ALCONTRACTOR OF STREET, STREET				1				TOTAL	0.30	
		<u> </u>									IUIAL.	0.50	

## 5. MAPS and AUTHORIZATIONS



OWRD

- Enclosed is a map for the proposed change in place of use meeting the standards of OAR Chapter 690, Division 385.
- The water rights affected by this notice are not subject to forfeiture for nonuse under ORS 540.610.
- Each user affected by the proposed transfer has provided written authorization for the transfer and such authorization is on file with the district.
- The water rights affected by this change <u>do not require</u> a Land Use Compatibility Statement because ALL of the following apply: a) a change in place of use only, b) a change that does not involve the placement or modification of structures, c) the use of water is for irrigation only and d) the use is located within an irrigation district or an exclusive farm use zone.

The undersigned understand and acknowledge that the proposed change in place of use is subject to the approval of the Water Resources Department. The undersigned also understand and acknowledge that if the Water Resources Department finds the change in place of use allowed by the district under this notice results in injury to an existing water right, the Department may direct the district to cease delivery of water to the proposed place of use or direct the district to mitigate the injury.

## 6. SIGNATURES

I certify that to the best of my knowledge the information contained in this Notice of District Permanent Transfer is true and accurate.

Signature of District Manager or Authorized Representative

ERCENTIAN

Type or Print Name of District Manager or Authorized Representative

Signature of User - Kenneth D. Dority (authorized place of use)

Signature of User - (authorized place of use)

Signature of User - Kenneth D. Dority (proposed place of use)

Signature of the (proposed place of use)

9/18/23 Date

Date

Date

Date

14365 -

Mar. 2015

#### NOTICE OF DISTRICT INTERNAL TRANSFER (OR\$ 540.580)

RECEIVED

DEC 08 2023

OWRD

DISTRICT: Swalley Irrigation District ADDRESS: 64672 Cook Avenue, Suite 1, Bend, OR 97703 PHONE: 541/388-0658

1. WATER RIGHT: SWALLEY IRRIGATION DISTRICT CERTIFICATE(S): 74145 PRIORITY DATE: September 1, 1899

## 2. TYPE OF CHANGE: PERMANENT CHANGE IN PLACE OF USE

#### 3. APPLICANTS(OFF):

NAME: Kenneth D. Dority ADDRESS: 20636 Kandl Ct, Bend, OR 97701

4. LOCATION OF USE: (Off Lands) AUTHORIZED POINT OF DIVERSION:

POD #3) N 985' & W 617' from the East ½ corner, SE/NE of Section 29, T17S, R12E, W.M. (Diversion for Swalley's canal system) POD #15) Additional district diversion: NW1/4SE1/4, Section 14, T.15S., R. 12E, W.M., 2170 feet North and 1350 feet West from the SE Corner of Section 14.

LOCATION OF AUTHORIZED PLACE OF USE (Off Lands)

Township	ownship Range		1/4 1/4	Tax Lot	# of acres irrigated	Other Use
\$17	E12	16	NW/NE	02800	0.02	IRR
\$17	E12	16	SW/NE	02800	0.28	IRR

5. RECIPIENT (ON):

NAME: Kenneth D. Dority ADDRESS: 20636 Kandi Ct, Bend, OR 97701

#### LOCATION OF PROPOSED USE (On Lands) AUTHORIZED POINT OF DIVERSION: POD #3) N 985' & W 617' from the East ¼ corner, SE/NE of Section 29, T17S, R12E, W.M. (Diversion for Swalley's canal system), POD #15) Additional district diversion: NW1/4SE1/4, Section 14, T.15S., R. 12E,W.M., 2170 feet North and 1350 feet West from the SE Corner of Section 14.

Other Use	# of acres imigated	Tax Lot	1/4 1/4	Section	Range	Township Range	
IRR	0.30	02800	E12 16 NW/NE 02		\$17		

7. EXHIBITS: Maps showing the location of the present and proposed irrigated lands (On & Off Maps)

Swalley Imigation District hereby certifies that the applicant and recipient are the deed holders of subject properties; that our files are complete with a copy of the recorded documents; that the applicant's land has been imigated within the last five years, and that applicant and recipient hereby authorize the transfer proposed herein.

NOTICE IS HEREBY GIVEN that this proposed change is subject to the approval of the Water Resources Department and that the Water Resources Department may reject the transfer or may require mitigation to avoid injury to other water right holders.

SWALLEY IRRIGATION DISTRICT AND APPLICANT, HEREBY SWEAR THAT THE ABOVE NOTICE FOR TRANSFER OF WATER RIGHT AND THE STATEMENTS MADE ARE TRUE AND CORRECT

APPLICANT: Her With	9/18/23
Kenneth D. Docty	Date
RECIPIENT/DISTRICT	9/26/23
Jer Carrarata / Manager Swalley Irrigation District	Date



Notice of District Permanent Water Right

Transfer

Filing of this notice must occur prior to making the change and must be included in the district's permanent transfer application, which is due no later than the end of the calendar year. **RECEIVED** 

## **1. APPLICANT INFORMATION**

DEC 0 8 2023

OWRD

District: Swalley Irrigation District

Contact Person: Kathy Ferguson

Phone: <u>541-388-0658</u>

Mailing Address: 64672 Cook Ave., Ste. 1\_\_\_\_\_

City: Bend State: OR Zip: 97703

\*E-Mail address: kathy@swalley.com

\*Fax: \*Optional information

District Internal Notice Number (DINN): 2023-20

## 2. PROPOSED CHANGE(S) TO WATER RIGHT(S)

Pursuant to ORS 540.580 and OAR Chapter 690, Division 385, the district is providing the Water Resources Department this notice of a proposed change in place of use prior to making the change. The district proposes to change the place of use for the following water rights:

CERTIFICATE NUMBER	PERMIT or DECREE TRANSFER NUMBER (name, volume, and page)			
74145	2022-01	Swalley Irrigation District – Vol. 12, page 282 and Vol. 16 at page 148		
	-	And 396. Priority date is September 1, 1899		
	-			

## 3. AUTHORIZED POINTS OF DIVERSION (POD) OR APPROPRIATION (POA)

The authorized point(s) of diversion (POD) or appropriation (POA) for the water rights affected by this notice are as follows:

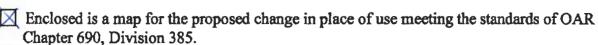
DECREE or CERTIFICATE			LOCATION - MEASURED DISTANCES
74145	2022-01	3 & 15	Swalley Main Canal - 985 ft. North & 617 ft West from the East SE
	-		Corner on Section 14

RECEIVED

The district proposes to change the place of use of the described water rights from the authorized location listed in Table I to the location listed in Table II.

				ТАВ	LE I – A	UTHOR	IZED PLA	CE OF U	USE (POU)			
CERTIFICATE						L	EGAL DES	CRIPTI	ON	_		and the second se
DECREE or PERMIT	POD / POA #	PRIORITY DATE	USE	TWP	RNG	SEC	QQ	DLC	GOV'T LOT	TAXLOT	ACRES	USER NAME
74145	3 &15	September 1, 1899	IRR	17	12	16	SW/NE			00400	0.27	Kimberly Weber Evans Trust
CERTIFICATE DECREE or PERMIT	POD / POA #	PRIORITY DATE	USE	TA	BLE II-		SED PLAC EGAL DES QQ			TOTAL: TAX LOT	0.27 ACRES	USER NAME
. 74145	3 & 15	September 1, 1899	IRR	17	12	16	SW/NE			00400	0.27	Kimberly Weber Evans Trust
										TOTAL:	0.27	

## 5. MAPS and AUTHORIZATIONS



- The water rights affected by this notice are not subject to forfeiture for nonuse under ORS 540.610.
- Each user affected by the proposed transfer has provided written authorization for the transfer and such authorization is on file with the district.
- The water rights affected by this change <u>do not require</u> a Land Use Compatibility Statement because ALL of the following apply: a) a change in place of use only, b) a change that does not involve the placement or modification of structures, c) the use of water is for irrigation only and d) the use is located within an irrigation district or an exclusive farm use zone.
- The undersigned understand and acknowledge that the proposed change in place of use is subject to the approval of the Water Resources Department. The undersigned also understand and acknowledge that if the Water Resources Department finds the change in place of use allowed by the district under this notice results in injury to an existing water right, the Department may direct the district to cease delivery of water to the proposed place of use or direct the district to mitigate the injury.

## 6. SIGNATURES

I certify that to the best of my knowledge the information contained in this Notice of District Permanent Transfer is true and accurate.

Signature of District Manager or Authorized Representative

En Church

Type or Print Name of District Manager or Authorized Representative

Signature of User - Kimberly Weber Evans (authorized place of use)

Signature of User - Kimberly Weber Evans (proposed place of use)

9/14/25 Date

Date RECEIVED

DEC 0 8 2023

OWRD

Signature of User --(proposed place of use)

14365 -

Notice of District Permanent Transfer Form

Mar. 2015

#### NOTICE OF DISTRICT INTERNAL TRANSFER (ORS 540.580)

DISTRICT: **Swalley Irrigation District** 

ADDRESS: 64672 Cook Avenue, S 7703 PHONE: 541/388-0658

1. WATER RIGHT: SWALLEY IRRIGATION DISTRICT CERTIFICATE(S): 74145 PRIORITY DATE: September 1, 1899

## 2. TYPE OF CHANGE: PERMANENT CHANGE IN PLACE OF USE

## 3. APPLICANTS(OFF):

NAME: **Kimberly Weber Evans Trust** ADDRESS: 63490 Vogt Rd, Bend, OR 97701

#### 4. LOCATION OF USE: (Off Lands) AUTHORIZED POINT OF DIVERSION:

POD #3) N 985' & W 617' from the East ¼ corner, SE/NE of Section 29, T17S, R12E, W.M. (Diversion for Swalley's canal system) POD #15) Additional district diversion: NW1/4SE1/4, Section 14, T.15S., R. 12E, W.M.; 2170 feet North and 1350 feet West from the SE Corner of Section 14.

#### LOCATION OF AUTHORIZED PLACE OF USE (Off Lands)

Township	Range	Section	1/4 1/4	Tax Lot	# of acres irrigated	Other Use
S17	E12	16	SW/NE	00400	0.27	IRR

## 5. RECIPIENT (ON):

NAME: **Kimberly Weber Evans Trust** ADDRESS: 63490 Vogt Rd, Bend, OR 97701

#### 6. LOCATION OF PROPOSED USE (On Lands) AUTHORIZED POINT OF DIVERSION: POD #3) N 985' & W 617' from the East ¼ corner, SE/NE of Section 29, T17S, R12E, W.M. (Diversion for Swalley's canal system), POD #15) Additional district diversion: NW1/4SE1/4, Section 14, T.15S., R. 12E,W.M.; 2170 feet North and 1350 feet West from the SE Corner of Section 14.

	1/4 1/4	Tax Lot	# of acres irrigated	Other Use
12 16	SW/NE	00400	0.27	IRR
	12 16	12 16 SW/NE	12 16 SW/NE 00400	12 16 SW/NE 00400 0.27

7. EXHIBITS: Maps showing the location of the present and proposed irrigated lands (On & Off Maps)

Swalley Irrigation District hereby certifies that the applicant and recipient are the deed holders of subject properties: that our files are complete with a copy of the recorded documents; that the applicant's land has been impated within the last five years, and that applicant and recipient hereby authorize the transfer proposed herein.

NOTICE IS HEREBY GIVEN that this proposed change is subject to the approval of the Water Resources Department and that the Water Resources Department may reject the transfer or may require mitigation to avoid injury to other water right holders.

SWALLEY IRRIGATION DISTRICT AND APPLICANT, HEREBY SWEAR THAT THE ABOVE NOTICE FOR TRANSFER OF WATER RIGHT AND THE STATEMENTS MADE ARE TRUE AND CORRECT.

APPLICANT: Kin land	here any	9/14/23
Kimberly Wet	ber Exans	Date
RECIPIENT/DISTRICT:	Sol	9/26/23

Jer Camarata / Manager / Swalley Irrigation District

Date

RECEIVED

DEC: 0 8 2023

OWRD

TICL				
ulte	1,	Bend,	OR	97

<sup>14365 -</sup>



Govdner Martin Notice of District Permanent Water Right



Filing of this notice must occur prior to making the change and must be included in the district's permanent transfer application, which is due no later than the end of the calendar year.

## **1. APPLICANT INFORMATION**

DEC 0 8 2023

OWRD

District: Swalley Irrigation District

Contact Person: Kathy Ferguson

Phone: 541-388-0658

Mailing Address: 64672 Cook Ave., Ste. 1\_\_\_\_\_

City: Bend State: OR Zip: 97703

\*Fax: \*Optional information

District Internal Notice Number (DINN): 2023-21

## 2. PROPOSED CHANGE(S) TO WATER RIGHT(S)

\*E-Mail address: kathy@swalley.com

Pursuant to ORS 540.580 and OAR Chapter 690, Division 385, the district is providing the Water Resources Department this notice of a proposed change in place of use prior to making the change. The district proposes to change the place of use for the following water rights:

CERTIFICATE NUMBER	PERMIT or TRANSFER NUMBER	DECREE (name, volume, and page)
74145	2022-01	Swalley Irrigation District – Vol. 12, page 282 and Vol. 16 at page 148
	-	And 396. Priority date is September 1, 1899
	-	

## 3. AUTHORIZED POINTS OF DIVERSION (POD) OR APPROPRIATION (POA)

The authorized point(s) of diversion (POD) or appropriation (POA) for the water rights affected by this notice are as follows:

DECREE or CERTIFICATE	CERTIFICATE TRANSFER POA#				LOCATION – MEASURED DISTANCES
74145			Swalley Main Canal - 985 ft. North & 617 ft West from the East SE		
	-		Corner on Section 14		
	-				

Notice of District Permanent Transfer Form

RECEIVED

The district proposes to change the place of use of the described water rights from the authorized location listed in Table I to the DEC 0 8 2023 location listed in Table II.

99 1 5 1 1 1 1 1 1 1 1 1 1 1 1 1 1 1 1 1				TAB	LE I – A	UTHOR	IZED PLA	CE OF L	ISE (POU)			
CERTIFICATE					LEGAL DESCRIPTION							
DECREE or PERMIT	POD / POA #	PRIORITY DATE	USE	TWP	RNG	SEC	QQ	DLC	GOV'T LOT	TAX LOT	ACRES	USER NAME
74145	3 &15	September 1, 1899	IRR	16	12	28	NE/SW			00500	0.09	Gardner R Martin & Daisy Lee Martin Revocable Trust
74145	3 & 15	September 1, 1899	IRR	16	12	28	NW/SW			00500	0.03	Gardner R Martin & Daisy Lee Martin Revocable Trust
								_				
										TOTAL:	0.12	
				TA	BLE II –	PROPO	SED PLAC	E OF U	SE (POU)			
CERTIFICATE						I	EGAL DES	CRIPTI	ON			
DECREE or PERMIT	POD / POA #	PRIORITY DATE	USE	TWP	RNG	SEC	QQ	DLC	GOV'T LOT	TAX LOT	ACRES	USER NAME
74145	3 & 15	September 1, 1899	IRR	16	12	28	NE/SW			00500	0.06	Gardner R Martin & Daisy Lee Martin Revocable Trust
74145	3 & 15	September 1, 1899	IRR	16	12	28	NW/SW			00500	0.06	Gardner R Martin & Daisy Lee Martin Revocable Trust
			1					1		TOTAL:	0.12	

## 5. MAPS and AUTHORIZATIONS

- Enclosed is a map for the proposed change in place of use meeting the standards of OAR Chapter 690, Division 385.
- The water rights affected by this notice are not subject to forfeiture for nonuse under ORS 540.610.
- Each user affected by the proposed transfer has provided written authorization for the transfer and such authorization is on file with the district.
- The water rights affected by this change <u>do not require</u> a Land Use Compatibility Statement because ALL of the following apply: a) a change in place of use only, b) a change that does not involve the placement or modification of structures, c) the use of water is for irrigation only and d) the use is located within an irrigation district or an exclusive farm use zone.
- The undersigned understand and acknowledge that the proposed change in place of use is subject to the approval of the Water Resources Department. The undersigned also understand and acknowledge that if the Water Resources Department finds the change in place of use allowed by the district under this notice results in injury to an existing water right, the Department may direct the district to cease delivery of water to the proposed place of use or direct the district to mitigate the injury.

### 6. SIGNATURES

I certify that to the best of my knowledge the information contained in this Notice of District Permanent Transfer is true and accurate.

Signature of District Manager or Authorized Representative

512 CANTINA

Type or Print Name of District Manager or Authorized Representative

Signature of User - SID (authorized place of use)

Signature of User - Gardner R Martin

Signature of User – Gardner R Martin Gardner R Martin & Daisy Lee Martin Revocable Trust (proposed place of use)

Signature of User - Daisy Lee Martin

Gardner R Martin & Daisy Lee Martin Revocable Trust (proposed place of use)

83

Date

8/30 2023

Date

RECEIVED

OWRD

Notice of District Permanent Transfer Form

of 3 14365 -

Mar. 2015

#### NOTICE OF DISTRICT INTERNAL TRANSFER (ORS 540.580)

DISTRICT: Swalley Irrigation District ADDRESS: 64672 Cook Avenue, Suite 1, Bend, OR 97703 PHONE: 541/388-0658

1. WATER RIGHT: SWALLEY IRRIGATION DISTRICT CERTIFICATE(S): 74145 PRIORITY DATE: September 1, 1899

### 2. TYPE OF CHANGE: PERMANENT CHANGE IN PLACE OF USE

#### 3. APPLICANTS(OFF):

NAME: Gardner R Martin & Daisy Lee Martin Revocable Trust ADDRESS: 64960 Glacier View Dr, Bend, OR 97703

#### 4. LOCATION OF USE: (Off Lands) AUTHORIZED POINT OF DIVERSION:

POD #3) N 985' & W 617' from the East ¼ corner, SE/NE of Section 29, T17S, R12E, W.M. (Diversion for Swalley's canal system) POD #15) Additional district diversion: NW1/4SE1/4, Section 14, T.15S., R. 12E, W.M.; 2170 feet North and 1350 feet West from the SE Corner of Section 14.

#### LOCATION OF AUTHORIZED PLACE OF USE (Off Lands)

Township	Range	Section	1/4 1/4	Tax Lot	# of acres irrigated	Other Use
S16	E12	28	NE/SW	00500	0.09	IRR
S16	E12	28	NW/SW	00500	.0.03	IRR

#### 5. RECIPIENT (ON):

NAME: Gardner R Martin & Daisy Lee Martin Revocable Trust ADDRESS: 64960 Glacier View Dr, Bend, OR 97703

#### LOCATION OF PROPOSED USE (On Lands) AUTHORIZED POINT OF DIVERSION:

POD #3) N 985' & W 617' from the East ¼ corner, SE/NE of Section 29, T17S, R12E, W.M. (Diversion for Swalley's canal system), POD #15) Additional district diversion: NW1/4SE1/4, Section 14, T.15S., R. 12E,W.M.; 2170 feet North and 1350 feet West from the SE Corner of Section 14.

Township Range Section	1/4 1/4	Tax Lot	# of acres irrigated	Other Use
S16 E12 28	NE/SW	00500	0.06	IRR
S16 E12 28	NW/SW	00500	0.06	IRR

7. EXHIBITS: Maps showing the location of the present and proposed irrigated lands (On & Off Maps)

Swalley Irrigation District hereby certifies that the applicant and recipient are the deed holders of subject properties; that our files are complete with a copy of the recorded documents; that the applicant's land has been irrigated within the last five years, and that applicant and recipient hereby authorize the transfer proposed herein.

NOTICE IS HEREBY GIVEN that this proposed change is subject to the approval of the Water Resources Department and that the Water Resources Department may reject the transfer or may require mitigation to avoid injury to other water right holders.

SWALLEY IRRIGATION DISTRICT AND APPLICANT, HEREBY SWEAR THAT THE ABOVE NOTICE FOR TRANSFER OF WATER RIGHT AND THE STATEMENTS MADE ARE TRUE AND CORRECT.

APPLICANT: Landrer R. Martin	priori Lee Mor	tin 8/30/2023
Gardner R Martin	Daisy Lee Martin	Date
Gardner R Martin & Daisy Lee Martin Rev	vocable Trust	^
RECIPIENT/DISTRICT:		9/13/23
Jer Camarata / Ma	anager / Swalley Irrigation District	Date

14365 -

RECEIVED

DEC 0 8 2023

OWRD



Mc Keage Notice of District Permanent Water Right

# Transfer

Filing of this notice must occur prior to making the change and must be included in the district's permanent transfer application, which is due no later than the end of the calendar year.

## **1. APPLICANT INFORMATION**

District: Swalley Irrigation District

Contact Person: Kathy Ferguson

Phone: <u>541-388-0658</u>

DEC 0 8 2023

RECEIVED

OWRD

Mailing Address: 64672 Cook Ave., Ste. 1\_\_\_\_\_

City: Bend State: OR Zip: 97703

\*Fax: \_\_\_\_\_\_ \*Optional information \*E-Mail address: kathy@swalley.com

District Internal Notice Number (DINN): 2023-22

## 2. PROPOSED CHANGE(S) TO WATER RIGHT(S)

Pursuant to ORS 540.580 and OAR Chapter 690, Division 385, the district is providing the Water Resources Department this notice of a proposed change in place of use prior to making the change. The district proposes to change the place of use for the following water rights:

CERTIFICATE NUMBER	PERMIT or TRANSFER NUMBER	DECREE (name, volume, and page)			
74145	2022-01	Swalley Irrigation District – Vol. 12, page 282 and Vol. 16 at page 148			
	-	And 396. Priority date is September 1, 1899			
	-				

## 3. AUTHORIZED POINTS OF DIVERSION (POD) OR APPROPRIATION (POA)

The authorized point(s) of diversion (POD) or appropriation (POA) for the water rights affected by this notice are as follows:

DECREE or CERTIFICATE			LOCATION – MEASURED DISTANCES
74145	2022-01	3 & 15	Swalley Main Canal - 985 ft. North & 617 ft West from the East SE
	-		Corner on Section 14
	-		

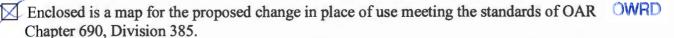
RECEIVED

The district proposes to change the place of use of the described water rights from the authorized location listed in Table I to the location listed in Table II.

				TAB	LEI-A	UTHOR	IZED PLA	CE OF U	USE (POU)			
CERTIFICATE						I	EGAL DES	CRIPT	ION			
DECREE or PERMIT	POD / POA #	PRIORITY DATE	USE	TWP	RNG	SEC	QQ	DLC	GOV'T LOT	TAXLOT	ACRES	USER NAME
74145	3 &15	September 1, 1899	IRR	17	12	04	NW/NE			00227	0.37	McKeage Bypass Trust & McKeage Survivor's Trust
74145	3 & 15	September 1, 1899	IRR	17	12	04	SW/NE			00227	0.03	McKeage Bypass Trust & McKeage Survivor's Trust
	_					PROPO		EORI	OF BOID	TOTAL:	0.40	
				TA	BLE 11-	PROPC	SED PLAC	CEOFU	SE (POU)			
CERTIFICATE						I	EGAL DE	SCRIPT	ION			
DECREE or PERMIT	POD / POA #	PRIORITY DATE	USE	TWP	RNG	SEC	QQ	DLC	GOV'T LOT	TAXLOT	ACRES	USER NAME
74145	3 & 15	September 1, 1899	IRR	17	12	04	NW/NE			00227	0.40	McKeage Bypass Trust & McKeage Survivor's Trust
						-						
	1		*	-				-				
						1		-		TOTAL:	0.40	

DEC 0 8 2023

RECEIVED



The water rights affected by this notice are not subject to forfeiture for nonuse under ORS 540.610.

Each user affected by the proposed transfer has provided written authorization for the transfer and such authorization is on file with the district.

The water rights affected by this change <u>do not require</u> a Land Use Compatibility Statement because ALL of the following apply: a) a change in place of use only, b) a change that does not involve the placement or modification of structures, c) the use of water is for irrigation **only** and d) the use is located within an irrigation district or an exclusive farm use zone.

The undersigned understand and acknowledge that the proposed change in place of use is subject to the approval of the Water Resources Department. The undersigned also understand and acknowledge that if the Water Resources Department finds the change in place of use allowed by the district under this notice results in injury to an existing water right, the Department may direct the district to cease delivery of water to the proposed place of use or direct the district to mitigate the injury.

## 6. SIGNATURES

I certify that to the best of my knowledge the information contained in this Notice of District Permanent Transfer is true and accurate.

Signature of District Manager or Authorized Representative

En Congration

Type or Print Name of District Manager or Authorized Representative

Signature of User - Colleen McKeage McKeage Bypass Trust & McKeage Survivor's Trust (authorized place of use)

Signature of User - (authorized place of use)

Signature of User – Colleen McKeage McKeage Bypass Trust & McKeage Survivor's Trust (proposed place of use)

19.23

Date

Date

Date

e under ORS

14365

Mar. 2015

#### NOTICE OF DISTRICT INTERNAL TRANSFER (ORS 540.580)

RECEIVED

DEC 08 2023

OWRD

4

DISTRICT: Swalley Irrigation District ADDRESS: 64672 Cook Avenue, Suite 1, Bend, OR 97703 PHONE: 541/388-0658

1. WATER RIGHT: SWALLEY IRRIGATION DISTRICT CERTIFICATE(S): 74145 PRIORITY DATE: September 1, 1899

2. TYPE OF CHANGE: PERMANENT CHANGE IN PLACE OF USE

#### 3. APPLICANTS(OFF):

NAME: McKeage Bypass Trust & McKeage Survivor's Trust – Colleen McKeage ADDRESS: 20585 Lowe Ln, Bend, OR 97703

#### 4. LOCATION OF USE: (Off Lands) AUTHORIZED POINT OF DIVERSION:

POD #3) N 985' & W 617' from the East ¼ corner, SE/NE of Section 29, T17S, R12E, W.M. (Diversion for Swalley's canal system) POD #15) Additional district diversion: NW1/4SE1/4, Section 14, T.15S., R. 12E, W.M.; 2170 feet North and 1350 feet West from the SE Corner of Section 14.

#### LOCATION OF AUTHORIZED PLACE OF USE (Off Lands)

Township	Range	Section	1/4 1/4	Tax Lot	# of acres irrigated	Other Use
S17	E12	04	NW/NE	00227	0.37	IRR
S17	E12	04	SW/NE	00227	.0.03	IRR

#### 5. RECIPIENT (ON):

NAME: McKeage Bypass Trust & McKeage Survivor's Trust – Colleen McKeage ADDRESS: 20585 Lowe Ln, Bend, OR 97703

#### 6. LOCATION OF PROPOSED USE (On Lands) AUTHORIZED POINT OF DIVERSION:

POD #3) N 985' & W 617' from the East ¼ corner, SE/NE of Section 29, T17S, R12E, W.M. (Diversion for Swalley's canal system), POD #15) Additional district diversion: NW1/4SE1/4, Section 14, T.15S., R. 12E,W.M.; 2170 feet North and 1350 feet West from the SE Corner of Section 14.

Township	Range	Section	1/4 1/4	Tax Lot	# of acres irrigated	Other Use
S17	E12	04	NW/NE	00227	0.40	IRR

7. EXHIBITS: Maps showing the location of the present and proposed irrigated lands (On & Off Maps)

Swalley Irrigation District hereby certifies that the applicant and recipient are the deed holders of subject properties; that our files are complete with a copy of the recorded documents; that the applicant's land has been irrigated within the last five years, and that applicant and recipient hereby authorize the transfer proposed herein.

NOTICE IS HEREBY GIVEN that this proposed change is subject to the approval of the Water Resources Department and that the Water Resources Department may reject the transfer or may require mitigation to avoid injury to other water right holders.

SWALLEY IRRIGATION DISTRICT AND APPLICANT, HEREBY SWEAR THAT THE ABOVE NOTICE FOR TRANSFER OF WATER RIGHT AND THE STATEMENTS MADE ARE TRUE AND CORRECT.

APPLICANT: aco

McKeage Bypass Trust & McKeage Survivor's Trust - Colleen McKeage

RECIPIENT/DISTRICT:

14365

Date

Jer Camarata / Manager / Swalley Irrigation District



Notice of District Anissa Wisen

**Permanent Water Right** 

## Transfer

Filing of this notice must occur prior to making the change and must be included in the district's permanent transfer application, which is due no later than the end of the calendar year.

## **1. APPLICANT INFORMATION**

District: Swalley Irrigation District

Contact Person: Kathy Ferguson

Phone: <u>541-388-0658</u>

Mailing Address: 64672 Cook Ave., Ste. 1\_\_\_\_\_

City: Bend State: OR Zip: 97703

\*E-Mail address: kathy@swalley.com

\*Fax: \_\_\_\_\_\_ \*Optional information

District Internal Notice Number (DINN): 2023-23

## 2. PROPOSED CHANGE(S) TO WATER RIGHT(S)

Pursuant to ORS 540.580 and OAR Chapter 690, Division 385, the district is providing the Water Resources Department this notice of a proposed change in place of use prior to making the change. The district proposes to change the place of use for the following water rights:

CERTIFICATE NUMBER	PERMIT or TRANSFER NUMBER	DECREE (name, volume, and page)
74145	2022-01	Swalley Irrigation District – Vol. 12, page 282 and Vol. 16 at page 148
	-	And 396. Priority date is September 1, 1899
	-	

## 3. AUTHORIZED POINTS OF DIVERSION (POD) OR APPROPRIATION (POA)

The authorized point(s) of diversion (POD) or appropriation (POA) for the water rights affected by this notice are as follows:

DECREE or CERTIFICATE	PERMIT or TRANSFER	POD / POA #	LOCATION – MEASURED DISTANCES
74145	2022-01	3 & 15	Swalley Main Canal - 985 ft. North & 617 ft West from the East SE
	-		Corner on Section 14
	-		

RECEIVED

DEC 0 8 2023

OWRD

RECEIVED

The district proposes to change the place of use of the described water rights from the authorized location listed in Table I to the location listed in Table II.

				TAE	BLE I - A	UTHOF	RIZED PLA	CEOF	USE (POU)			1
CERTIFICATE						L	EGAL DES	CRIPTI	ON			
DECREE or PERMIT	POD / POA #	PRIORITY DATE	USE	TWP	RNG	SEC	QQ	DLC	GOV'T LOT	TAXLOT	ACRES	USER NAME
74145	3 & 15	September 1, 1899	IRR	16	12	32	SE/SW			00712	0.21	Frank Hanson & Anissa Wiseman
			•							an a		
					L					TOTAL:	0.21	
				TA	BLEI	- PROPO	DSED PLA	CE OF U	SE (POU)			
CERTIFICATE						L	EGAL DE	SCRIPTI	ON			
DECREE or PERMIT	POD / POA #	PRIORITY DATE	USE	TWP	RNG	SEC	QQ	DLC	GOV'T LOT	TAXLOT	ACRES	USER NAME
74145	3 & 15	September 1, 1899	IRR	16	12	32	SE/SW			00712	0.21	Frank Hanson & Anissa Wiseman
										The second s		
		and the second			·					TOTAL:	0.21	

## 5. MAPS and AUTHORIZATIONS



OWRD

- Enclosed is a map for the proposed change in place of use meeting the standards of OAR Chapter 690, Division 385.
- The water rights affected by this notice are not subject to forfeiture for nonuse under ORS 540.610.
- Each user affected by the proposed transfer has provided written authorization for the transfer and such authorization is on file with the district.
- The water rights affected by this change <u>do not require</u> a Land Use Compatibility Statement because ALL of the following apply: a) a change in place of use only, b) a change that does not involve the placement or modification of structures, c) the use of water is for irrigation **only** and d) the use is located within an irrigation district or an exclusive farm use zone.

The undersigned understand and acknowledge that the proposed change in place of use is subject to the approval of the Water Resources Department. The undersigned also understand and acknowledge that if the Water Resources Department finds the change in place of use allowed by the district under this notice results in injury to an existing water right, the Department may direct the district to cease delivery of water to the proposed place of use or direct the district to mitigate the injury.

## 6. SIGNATURES

I certify that to the best of my knowledge the information contained in this Notice of District Permanent Transfer is true and accurate.

Signature of District Manager or Authorized Representative

JEN CONTRACT Type or Print Name of District Manager

Type or Print Name of District Manager or Authorized Representative

Signature of User - S (authorized place of user

Signature of User - Frank Hanson (proposed place of use)

Signature of User – Anissa Wiseman (proposed place of use)

10/4/23

10-4-23

14365 -

Notice of District Permanent Transfer Form

#### NOTICE OF DISTRICT INTERNAL TRANSFER (ORS 540.580)

DEC 08 2023

RECEIVED

OWRD

DISTRICT:Swalley Irrigation DistrictADDRESS:64672 Cook Avenue, Suite 1, Bend, OR 97703PHONE: 541/388-0658

1. WATER RIGHT: SWALLEY IRRIGATION DISTRICT CERTIFICATE(S): 74145 PRIORITY DATE: September 1, 1899

### 2. TYPE OF CHANGE: PERMANENT CHANGE IN PLACE OF USE

#### 3. APPLICANTS(OFF):

NAME: Frank Hanson & Anissa Wiseman ADDRESS: 20135 Rodeo Dr, Bend, OR 97703

#### 4. LOCATION OF USE: (Off Lands) AUTHORIZED POINT OF DIVERSION:

POD #3) N 985' & W 617' from the East ¼ corner, SE/NE of Section 29, T17S, R12E, W.M. (Diversion for Swalley's canal system) POD #15) Additional district diversion: NW1/4SE1/4, Section 14, T.15S., R. 12E, W.M.; 2170 feet North and 1350 feet West from the SE Corner of Section 14.

#### LOCATION OF AUTHORIZED PLACE OF USE (Off Lands)

Township	Range	Section	1/4 1/4	Tax Lot	# of acres irrigated	Other Use
S16	E12	32	SE/SW	00712	0.21	IRR
-						
					·	

#### 5. RECIPIENT (ON):

NAME: Frank Hanson & Anissa Wiseman ADDRESS: 20135 Rodeo Dr, Bend, OR 97703

#### LOCATION OF PROPOSED USE (On Lands) AUTHORIZED POINT OF DIVERSION: POD #3) N 985' & W 617' from the East ¼ corner, SE/NE of Section 29, T17S, R12E, W.M. (Diversion for Swalley's canal system), POD #15) Additional district diversion: NW1/4SE1/4, Section 14, T.15S., R. 12E,W.M.; 2170 feet North and 1350 feet West from the SE Corner of Section 14.

Township	Range	Section	1/4 1/4	Tax Lot	# of acres irrigated	Other Use
S16	E12	32	SE/SW	00712	0.21	IRR
		1				

7. EXHIBITS: Maps showing the location of the present and proposed irrigated lands (On & Off Maps)

Swalley Irrigation District hereby certifies that the applicant and recipient are the deed holders of subject properties; that our files are complete with a copy of the recorded documents; that the applicant's land has been irrigated within the last five years, and that applicant and recipient hereby authorize the transfer proposed herein.

NOTICE IS HEREBY GIVEN that this proposed change is subject to the approval of the Water Resources Department and that the Water Resources Department may reject the transfer or may require mitigation to avoid injury to other water right holders.

SWALLEY IRRIGATION DISTRICT AND APPLICANT, HEREBY SWEAR THAT THE ABOVE NOTICE FOR TRANSFER OF WATER RIGHT AND THE STATEMENTS MADE ARE TRUE AND CORRECT.

APPLICAN nissa Wiseman Tanson **RECIPIENT/DISTRICT:** 

Jer Camarata / Manager / Swalley Irrigation District



Notice of District Permanent Water Right Transfer DEC 0 8 2023

Filing of this notice must occur prior to making the change and must be included in the district  $S^{\text{WRD}}$  permanent transfer application, which is due no later than the end of the calendar year.

## 1. APPLICANT INFORMATION

District: Swalley Irrigation District

Contact Person: Kathy Ferguson

Phone: 541-388-0658

Mailing Address: 64672 Cook Ave., Ste. 1\_\_\_\_\_

City: Bend State: OR Zip: 97703

\*Fax: \_\_\_\_\_ \*Optional information \*E-Mail address: kathy@swalley.com

District Internal Notice Number (DINN): 2023-24

## 2. PROPOSED CHANGE(S) TO WATER RIGHT(S)

Pursuant to ORS 540.580 and OAR Chapter 690, Division 385, the district is providing the Water Resources Department this notice of a proposed change in place of use prior to making the change. The district proposes to change the place of use for the following water rights:

CERTIFICATE NUMBER	PERMIT or TRANSFER NUMBER	DECREE (name, volume, and page)
74145	2022-01	Swalley Irrigation District – Vol. 12, page 282 and Vol. 16 at page 148
	-	And 396. Priority date is September 1, 1899
	-	

## 3. AUTHORIZED POINTS OF DIVERSION (POD) OR APPROPRIATION (POA)

The authorized point(s) of diversion (POD) or appropriation (POA) for the water rights affected by this notice are as follows:

DECREE or CERTIFICATE	PERMIT or TRANSFER	POD / POA #	LOCATION – MEASURED DISTANCES
74145	2022-01	3 & 15	Swalley Main Canal - 985 ft. North & 617 ft West from the East SE
			Corner on Section 14
	-		

The district proposes to change the place of use of the described water rights from the authorized location listed in Table I to the location listed in Table II.

				TAE	BLE I – A	UTHOR	RIZED PLA	CEOF	USE (POU)	1		
CERTIFICATE						L	EGAL DES	SCRIPTI	ON			
DECREE or PERMIT	POD / POA #	PRIORITY DATE	USE	TWP	RNG	SEC	QQ	DLC	GOV'T LOT	TAX LOT	ACRES	USER NAME
74145	3 &15	September 1, 1899	IRR	16	12	20	NW/SE			01100	1.10	Cindy Dale
		8		TA	BLE II -		OSED PLAC			TOTAL:	1.10	
CERTIFICATE DECREE or PERMIT	POD / POA#	PRIORITY DATE	USE	TWP	RNG	SEC	EGAL DES	DLC	ON GOV'T LOT	TAX LOT	ACRES	USER NAME
74145	3 & 15	September 1, 1899	IRR	16	12	20	NW/SE			01100	1.10	Cindy Dale
		•								TOTAL:	1.10	

RECEIVED

DEC 0 8 2023

OWRD

## 5. MAPS and AUTHORIZATIONS

RECEIVED DEC 0 8 2023



Enclosed is a map for the proposed change in place of use meeting the standards of OAR OWRD Chapter 690, Division 385.

The water rights affected by this notice are not subject to forfeiture for nonuse under ORS 540.610.

Each user affected by the proposed transfer has provided written authorization for the transfer and such authorization is on file with the district.

The water rights affected by this change do not require a Land Use Compatibility Statement because ALL of the following apply: a) a change in place of use only, b) a change that does not involve the placement or modification of structures, c) the use of water is for irrigation only and d) the use is located within an irrigation district or an exclusive farm use zone.

The undersigned understand and acknowledge that the proposed change in place of use is subject to the approval of the Water Resources Department. The undersigned also understand and acknowledge that if the Water Resources Department finds the change in place of use allowed by the district under this notice results in injury to an existing water right, the Department may direct the district to cease delivery of water to the proposed place of use or direct the district to mitigate the injury.

## **6. SIGNATURES**

I certify that to the best of my knowledge the information contained in this Notice of District Permanent Transfer is true and accurate.

Signature of District Manager or Authorized Representative

ER Example

Type or Print Name of District Manager or Authorized Representative

Ń

Signature of User - Cindy Dale (authorized place of use)

Signature of User (authorized place of use

Signature of User – Cindy Dale (proposed place of use)

Signature of User -(proposed place of use)

Date

Date

Date

Notice of District Permanent Transfer Form

Page 3 of 3 14365 - Mar. 2015

#### NOTICE OF DISTRICT INTERNAL TRANSFER (ORS 540.580)

DEC 08 2023

OWRD

DISTRICT: Swalley Irrigation District ADDRESS: 64672 Cook Avenue, Suite 1, Bend, OR 97703 PHONE: 541/388-0658

1. WATER RIGHT: SWALLEY IRRIGATION DISTRICT CERTIFICATE(S): 74145 PRIORITY DATE: September 1, 1899

2. TYPE OF CHANGE: PERMANENT CHANGE IN PLACE OF USE

#### 3. APPLICANTS(OFF):

NAME: Cindy Dale ADDRESS: 65310 Swalley Rd, Bend, OR 97703

## 4. LOCATION OF USE: (Off Lands) AUTHORIZED POINT OF DIVERSION:

POD #3) N 985' & W 617' from the East ¼ corner, SE/NE of Section 29, T17S, R12E, W.M. (Diversion for Swalley's canal system) POD #15) Additional district diversion: NW1/4SE1/4, Section 14, T.15S., R. 12E, W.M.; 2170 feet North and 1350 feet West from the SE Corner of Section 14.

#### LOCATION OF AUTHORIZED PLACE OF USE (Off Lands)

				# of acres irrigated	Other Use
E12	20	NW/SE	01100	1.10	IRR
	E12	E12 20	E12 20 NW/SE	E12 20 NW/SE 01100	E12 20 NW/SE 01100 1.10

#### 5. RECIPIENT (ON):

NAME: Cindy Dale ADDRESS: 65310 Swalley Rd, Bend, OR 97703

#### LOCATION OF PROPOSED USE (On Lands) AUTHORIZED POINT OF DIVERSION: POD #3) N 985' & W 617' from the East ¼ corner, SE/NE of Section 29, T17S, R12E, W.M. (Diversion for Swalley's canal system), POD #15) Additional district diversion: NW1/4SE1/4, Section 14, T.15S., R. 12E,W.M.; 2170 feet North and 1350 feet West from the SE Corner of Section 14.

	1/4 1/4	Tax Lot	# of acres irrigated	Other Use
20	NW/SE	01100	1.10	IRR
-	20	20 NW/SE	20 NW/SE 01100	20 NW/SE 01100 1.10

7. EXHIBITS: Maps showing the location of the present and proposed irrigated lands (On & Off Maps)

Swalley Irrigation District hereby certifies that the applicant and recipient are the deed holders of subject properties; that our files are complete with a copy of the recorded documents; that the applicant's land has been irrigated within the last five years, and that applicant and recipient hereby authorize the transfer proposed herein.

NOTICE IS HEREBY GIVEN that this proposed change is subject to the approval of the Water Resources Department and that the Water Resources Department may reject the transfer or may require mitigation to avoid injury to other water right holders.

SWALLEY IRRIGATION DISTRICT AND APPLICANT, HEREBY SWEAR THAT THE ABOVE NOTICE FOR TRANSFER OF WATER RIGHT AND THE STATEMENTS MADE ARE TRUE AND CORRECT.

APPLICANT: Cindy RECIPIENT/DISTRICT:

Jer Camarata / Manager / Swalley Irrigation District

14365 -

Date



Frenk+ corol Brian Notice of District

Permanent Water Right Transfer DEC 0 8 2023

Filing of this notice must occur prior to making the change and must be included in the district with permanent transfer application, which is due no later than the end of the calendar year.

## **1. APPLICANT INFORMATION**

District: Swalley Irrigation District

Contact Person: Kathy Ferguson

Phone: 541-388-0658

Mailing Address: 64672 Cook Ave., Ste. 1\_\_\_\_\_

City: Bend State: OR Zip: 97703

\*Fax: \_\_\_\_\_\_ \*Optional information \*E-Mail address: kathy@swalley.com

District Internal Notice Number (DINN): 2023-25

## 2. PROPOSED CHANGE(S) TO WATER RIGHT(S)

Pursuant to ORS 540.580 and OAR Chapter 690, Division 385, the district is providing the Water Resources Department this notice of a proposed change in place of use prior to making the change. The district proposes to change the place of use for the following water rights:

CERTIFICATE NUMBER	PERMIT or TRANSFER NUMBER	DECREE (name, volume, and page)
74145	2022-01	Swalley Irrigation District – Vol. 12, page 282 and Vol. 16 at page 148
	-	And 396. Priority date is September 1, 1899
	-	

## 3. AUTHORIZED POINTS OF DIVERSION (POD) OR APPROPRIATION (POA)

The authorized point(s) of diversion (POD) or appropriation (POA) for the water rights affected by this notice are as follows:

DECREE or CERTIFICATE	PERMIT or TRANSFER	POD / POA #	LOCATION MEASURED DISTANCES
74145	2022-01	3 & 15	Swalley Main Canal - 985 ft. North & 617 ft West from the East SE
	-		Corner on Section 14
	-		

RECEIVED

The district proposes to change the place of use of the described water rights from the authorized location listed in Table I to the DEC 08 2023 location listed in Table II.

				TAR	ILE I - A	UTHOI	RIZED PLA	CE OF	USE (POU)		0	
CERTIFICATE						L	FGAL DES	CRIPT	ON			
DECREE or PERMIT	POD / POA #	PRIORITY DATE	USE	TWP	RNG	SEC	QQ	DLC	GOV'T LOT	TAXLOT	ACRES	USER NAME
74145	3 & 15	September 1, 1899	IRR	16	12	14	NE/NW			00700	1.82	Frank J. Brian & Carol J. Brian
74145	3 & 15	September 1, 1899	IRR	16	12	14	NE/NW			00703	.68	Frank J. Brian & Carol J. Brian
					· · · · · · · · ·					TOTAL	2.50	
1	-			TA	BLEIL	- PROPO	DSED PLA	CE OF U	SECOLO	TOTAL:	2.50	
CERTIFICATE						1	EGAL DE	CRIPT	1			1.1
DECREE or PERMIT	POD / POA #	PRIORITY DATE	USE	TWP	RNG	SEC	99	DLC	GOV'T LOT	TAXLOT	ACRES	USER NAME
74145	3 & 15	September 1, 1899	IRR	16	12	14	NE/NW			00700	.84	Frank J. Brian & Carol J. Brian
74145	3 & 15	September 1, 1899	IRR	16	12	14	NE/NW			00703	1.66	Frank J. Brian & Carol J. Brian
	1				I		1		I	TOTAL:	2.50	
		n an			n a alla 1972 colona italia anta ana a di		<u></u>	aha y 41 MARIA (C. S. S. S. S. S. S.	<u> </u>			

RECEIVED

Enclosed is a map for the proposed change in place of use meeting the standards of OAR OWRD Chapter 690, Division 385.

The water rights affected by this notice are not subject to forfeiture for nonuse under ORS 540.610.

Each user affected by the proposed transfer has provided written authorization for the transfer and such authorization is on file with the district.

The water rights affected by this change <u>do not require</u> a Land Use Compatibility Statement because ALL of the following apply: a) a change in place of use only, b) a change that does not involve the placement or modification of structures, c) the use of water is for irrigation **only** and d) the use is located within an irrigation district or an exclusive farm use zone.

The undersigned understand and acknowledge that the proposed change in place of use is subject to the approval of the Water Resources Department. The undersigned also understand and acknowledge that if the Water Resources Department finds the change in place of use allowed by the district under this notice results in injury to an existing water right, the Department may direct the district to cease delivery of water to the proposed place of use or direct the district to mitigate the injury.

## 6. SIGNATURES

I certify that to the best of my knowledge the information contained in this Notice of District Permanent Transfer is true and accurate.

Signature of District Manager or Authofized Representative

Er chutita

Type or Print Name of District Manager or Authorized Representative

Signature of User - Frank J. Brian (authorized place of use)

Cauld. Bijan

Signature of User - Carol J. Brian (authorized place of use)

Signature of User - Frank J. Brian (proposed place of use)

Carl J. Brian

Signature of User - Carol J. Brian (proposed place of use)

7/29/23 Date

9-28-23

Date

9-28.23 Date

9-28-23

9-28-23 Date

Page 3 of 3

14365 -

Mar. 2015

#### NOTICE OF DISTRICT INTERNAL TRANSFER (ORS 540.580)

RECEIVED

OWRD

DISTRICT: Swalley Irrigation District ADDRESS: 64672 Cook Avenue, Suite 1, Bend, OR 97703 PHONE: 541/388-0658

1. WATER RIGHT: SWALLEY IRRIGATION DISTRICT CERTIFICATE(S): 74145 PRIORITY DATE: September 1, 1899

## 2. TYPE OF CHANGE: PERMANENT CHANGE IN PLACE OF USE

#### 3. APPLICANTS(OFF):

NAME: Frank J. Brlan & Carol J. Brlan ADDRESS: 2423 Sound Aver Sand Ground 3

#### 4. LOCATION OF USE: (Off Lands) AUTHORIZED POINT OF DIVERSION:

POD #3) N 985' & W 617' from the East ¼ corner, SE/NE of Section 29, T17S, R12E, W.M. (Diversion for Swalley's canal system) POD #15) Additional district diversion: NW1/4SE1/4, Section 14, T.15S., R. 12E, W.M.; 2170 feet North and 1350 feet West from the SE Corner of Section 14.

#### LOCATION OF AUTHORIZED PLACE OF USE (Off Lands)

Township	Range	Section	1/4 1/4	Tax Lot	# of acres irrigated	Other Use
S16	E12	14	NE/NW	00700	1.82	IRR
S16	E12	14	NE/NW	00703	.68	IRR

#### 5. RECIPIENT (ON):

NAME: Frank J. Brian & Carol J. Brian ADDRESS: 21255 Young Ave, Bend, OR 97703

#### LOCATION OF PROPOSED USE (On Lands) AUTHORIZED POINT OF DIVERSION: POD #3) N 985' & W 617' from the East ¼ corner, SE/NE of Section 29, T17S, R12E, W.M. (Diversion for Swalley's canal system), POD #15) Additional district diversion: NW1/4SE1/4, Section 14, T.15S., R. 12E,W.M.; 2170 feet North and 1350 feet West from the SE Corner of Section 14.

Range	Section	1/4 1/4	Tax Lot	# of acres irrigated	Other Use
E12	14	NE/NW	00700	.84	IRR
E12	14	NE/NW	00703	1.66	IRR
	E12	E12 14	E12 14 NE/NW	E12 14 NE/NW 00700	E12 14 NE/NW 00700 .84

7. EXHIBITS: Maps showing the location of the present and proposed irrigated lands (On & Off Maps)

Swalley Irrigation District hereby certifies that the applicant and recipient are the deed holders of subject properties; that our files are complete with a copy of the recorded documents; that the applicant's land has been irrigated within the last five years, and that applicant and recipient hereby authorize the transfer proposed herein.

NOTICE IS HEREBY GIVEN that this proposed change is subject to the approval of the Water Resources Department and that the Water Resources Department may reject the transfer or may require mitigation to avoid injury to other water right holders.

SWALLEY IRRIGATION DISTRICT AND APPLICANT, HEREBY SWEAR THAT THE ABOVE NOTICE FOR TRANSFER OF WATER RIGHT AND THE STATEMENTS MADE ARE TRUE AND CORRECT.

APPLICANT: Frankf.Be	- Carol J. Brian	9-28-23
Frank J. Brian	Carol J. Brian	Date
RECIPIENT/DISTRICT:	×	9/29/23
Jer Camarata / Mana	ger Swalley Irrigation District	Date

<sup>14365 -</sup>



Notice of District Permanent Water Right



Filing of this notice must occur prior to making the change and must be included in the district's permanent transfer application, which is due no later than the end of the calendar year.

## **1. APPLICANT INFORMATION**

District: Swalley Irrigation District

Contact Person: Kathy Ferguson

Phone: <u>541-388-0658</u>

DEC 0 8 2023

RECEIVED

Mailing Address: 64672 Cook Ave., Ste. 1\_\_\_\_\_

City: Bend State: OR Zip: 97703

\*E-Mail address: kathy@swalley.com

\*Fax: \_\_\_\_\_ \*Optional information

District Internal Notice Number (DINN): 2023-27

## 2. PROPOSED CHANGE(S) TO WATER RIGHT(S)

Pursuant to ORS 540.580 and OAR Chapter 690, Division 385, the district is providing the Water Resources Department this notice of a proposed change in place of use prior to making the change. The district proposes to change the place of use for the following water rights:

CERTIFICATE NUMBER	PERMIT or TRANSFER NUMBER	DECREE (name, volume, and page)
74145	2022-01	Swalley Irrigation District - Vol. 12, page 282 and Vol. 16 at page 148
		And 396. Priority date is September 1, 1899

## 3. AUTHORIZED POINTS OF DIVERSION (POD) OR APPROPRIATION (POA)

The authorized point(s) of diversion (POD) or appropriation (POA) for the water rights affected by this notice are as follows:

DECREE or CERTIFICATE	PERMIT or TRANSFER	POD / POA #	LOCATION – MEASURED DISTANCES
74145	2022-01	3 & 15	Swalley Main Canal - 985 ft. North & 617 ft West from the East SE
	-		Corner on Section 14
	-		

RECEIVED

The district proposes to change the place of use of the described water rights from the authorized location listed in Table I to the location listed in Table II.

				TAI	BLE I – A	UTHO	RIZED PLA	CE OF	USE (POU)			
CERTIFICATE						L	EGAL DES	CRIPT	ION			
DECREE or PERMIT	POD / POA #	PRIORITY DATE		TWP	RNG	SEC	QQ	DLC	GOV'T LOT	TAX LOT	ACRES	USER NAME
74145	3 & 15	September 1, 1899	IRR	16	12	30	SE/SE			04700	.12	Dunn Revocable Trust – James M. Dunn & Diane L. Dunn
74145	3 & 15	September 1, 1899	IRR	16	12	29	SW/SW			04700	.38	Dunn Revocable Trust – James M. Dunn & Diane L. Dunn
										TOTAL:	0.50	
				TA	BLE II -	- PROPO	OSED PLAC	CE OF U	SE (POU)	IUIAL:	0.50	
CERTIFICATE					un de la mante en alternation de la ca	I	EGAL DES	CRIPT	ION			
DECREE or PERMIT	POD / POA #	PRIORITY DATE	USE	TWP	RNG	SEC	QQ	DLC	GOV'T LOT	TAX LOT	ACRES	USER NAME
74145	3 & 15	September 1, 1899	IRR	16	12	30	SE/SE			04700	.37	Dunn Revocable Trust – James M. Dunn & Diane L. Dunn
74145	3 & 15	September 1, 1899	IRR	16	12	29	SW/SW			04700	.13	Dunn Revocable Trust – James M. Dunn & Diane L. Dunn
					-							
										TOTAL:	0.50	
											101000	

## 5. MAPS and AUTHORIZATIONS

RECEIVED

- Enclosed is a map for the proposed change in place of use meeting the standards of OAR Chapter 690, Division 385.
- The water rights affected by this notice are not subject to forfeiture for nonuse under ORS 540.610.
- Each user affected by the proposed transfer has provided written authorization for the transfer and such authorization is on file with the district.
- The water rights affected by this change <u>do not require</u> a Land Use Compatibility Statement because ALL of the following apply: a) a change in place of use only, b) a change that does not involve the placement or modification of structures, c) the use of water is for irrigation **only** and d) the use is located within an irrigation district or an exclusive farm use zone.
- The undersigned understand and acknowledge that the proposed change in place of use is subject to the approval of the Water Resources Department. The undersigned also understand and acknowledge that if the Water Resources Department finds the change in place of use allowed by the district under this notice results in injury to an existing water right, the Department may direct the district to cease delivery of water to the proposed place of use or direct the district to mitigate the injury.

## 6. SIGNATURES

I certify that to the best of my knowledge the information contained in this Notice of District Permanent Transfer is true and accurate.

Signature of District Manager or Authorized Representative

JEn CANNA

Type or Print Name of District Manager or Authorized Representative

Signature of User - SID (authorized place of use)

Signature of User – Dunn Revocable Trust – James M. Dunn (proposed place of use)

Signature of User – Dunn Revocable Trust – Diane L. Dunn (proposed place of use)

9/20/23

Date

Date

#### NOTICE OF DISTRICT INTERNAL TRANSFER (ORS 540.580)

RECEIVED

DEC 08 2023

OWRD

DISTRICT:Swalley Irrigation DistrictADDRESS:64672 Cook Avenue, Suite 1, Bend, OR 97703PHONE: 541/388-0658

1. WATER RIGHT: SWALLEY IRRIGATION DISTRICT CERTIFICATE(S): 74145 PRIORITY DATE: September 1, 1899

#### 2. TYPE OF CHANGE: PERMANENT CHANGE IN PLACE OF USE

#### 3. APPLICANTS(OFF):

NAME: Dunn Revocable Trust – James M. Dunn & Diane L. Dunn ADDRESS: 20036 Tumalo Rd, Bend, OR 97703

#### 4. LOCATION OF USE: (Off Lands) AUTHORIZED POINT OF DIVERSION:

POD #3) N 985' & W 617' from the East ¼ corner, SE/NE of Section 29, T17S, R12E, W.M. (Diversion for Swalley's canal system) POD #15) Additional district diversion: NW1/4SE1/4, Section 14, T.15S., R. 12E, W.M.; 2170 feet North and 1350 feet West from the SE Corner of Section 14.

#### LOCATION OF AUTHORIZED PLACE OF USE (Off Lands)

Township	Range	Section	1/4 1/4	Tax Lot	# of acres irrigated	Other Use
S16	E12	30	SE/SE	04700	.12	IRR
S16	E12	29	SW/SW	04700	.38	IRR

#### 5. RECIPIENT (ON):

NAME:Dunn Revocable Trust – James M. Dunn & Diane L. DunnADDRESS:20036 Tumalo Rd, Bend, OR 97703

## 6. LOCATION OF PROPOSED USE (On Lands) AUTHORIZED POINT OF DIVERSION:

POD #3) N 985' & W 617' from the East ¼ corner, SE/NE of Section 29, T17S, R12E, W.M. (Diversion for Swalley's canal system), POD #15) Additional district diversion: NW1/4SE1/4, Section 14, T.15S., R. 12E,W.M.; 2170 feet North and 1350 feet West from the SE Corner of Section 14.

	Township	Range	Section	1/4 1/4	Tax Lot	# of acres irrigated	Other Use
S16 E12 29 SW/SW 04700 13 IBE	S16	E12	30	SE/SE	04700	.37	IRR
510 E12 25 SWIGH 04700 .15	S16	E12	29	SW/SW	04700	.13	IRR

7. EXHIBITS: Maps showing the location of the present and proposed irrigated lands (On & Off Maps)

Swalley Irrigation District hereby certifies that the applicant and recipient are the deed holders of subject properties; that our files are complete with a copy of the recorded documents; that the applicant's land has been irrigated within the last five years, and that applicant and recipient hereby authorize the transfer proposed herein.

NOTICE IS HEREBY GIVEN that this proposed change is subject to the approval of the Water Resources Department and that the Water Resources Department may reject the transfer or may require mitigation to avoid injury to other water right holders.

SWALLEY IRRIGATION DISTRICT AND APPLICANT, HEREBY SWEAR THAT THE ABOVE NOTICE FOR TRANSFER OF WATER RIGHT AND THE STATEMENTS MADE ARE TRUE AND CORRECT.

APPLICANTS mon	Darel Du	an 9/20/23
Dunn Revocable Trust - James M. Dunn	Diane L. Dunn	Date
RECIPIENT/DISTRICT:		10/4/23
Jer Camarata / Manag	er / Swalley Irrigation District	Date



Notice of District Kevin Thompson

## Permanent Water Right Transfer

DEC 08 2023

Filing of this notice must occur prior to making the change and must be included in the district's permanent transfer application, which is due no later than the end of the calendar year.

## **1. APPLICANT INFORMATION**

District: Swalley Irrigation District

Contact Person: Kathy Ferguson

Phone: <u>541-388-0658</u>

\*E-Mail address: kathy@swalley.com

Mailing Address: 64672 Cook Ave., Ste. 1\_\_\_\_\_

City: Bend State: OR Zip: 97703

\*Fax:

\*Optional information

District Internal Notice Number (DINN): 2023-28

## 2. PROPOSED CHANGE(S) TO WATER RIGHT(S)

Pursuant to ORS 540.580 and OAR Chapter 690, Division 385, the district is providing the Water Resources Department this notice of a proposed change in place of use prior to making the change. The district proposes to change the place of use for the following water rights:

CERTIFICATE NUMBER	PERMIT or TRANSFER NUMBER	DECREE (name, volume, and page)
74145	2022-01	Swalley Irrigation District – Vol. 12, page 282 and Vol. 16 at page 148
	-	And 396. Priority date is September 1, 1899
	-	

## 3. AUTHORIZED POINTS OF DIVERSION (POD) OR APPROPRIATION (POA)

The authorized point(s) of diversion (POD) or appropriation (POA) for the water rights affected by this notice are as follows:

DECREE or CERTIFICATE	PERMIT or TRANSFER	POD / POA #	LOCATION – MEASURED DISTANCES				
74145	2022-01	3 & 15	Swalley Main Canal - 985 ft. North & 617 ft West from the East SE				
	-		Corner on Section 14				
	-						

RECEIVED

The district proposes to change the place of use of the described water rights from the authorized location listed in Table I to the location listed in Table II.

				TAB	BLE I – A	UTHOR	RIZED PLA	CEOF	USE (POU)			
CERTIFICATE						L	EGAL DES	CRIPTI	ON			
DECREE or PERMIT	POD / POA #	PRIORITY DATE	USE	TWP	RNG	SEC	QQ	DLC	GOV'T LOT	TAX LOT	ACRES	
74145	3 & 15	September 1, 1899	IRR	16	12	14	NW/NE			00600	.82	Kevin D. Thompson Living Trust
										TOTAL:	0.82	
				TA	BLE II -		DSED PLAC					
CERTIFICATE DECREE or PERMIT	POD / POA #	PRIORITY DATE	USE	TWP	RNG	SEC	EGAL DES QQ	DLC	GOV'T LOT	TAXLOT	ACRES	USER NAME
74145	3 & 15	September 1, 1899	IRR	16	12	14	NW/NE			00600	.82	Kevin D. Thompson Living Trust
										TOTAL:	0.82	

.

## **5. MAPS and AUTHORIZATIONS**

RECFIVED DEC 0 8 2023

- Enclosed is a map for the proposed change in place of use meeting the standards of OAR OWRD Chapter 690, Division 385.
- The water rights affected by this notice are not subject to forfeiture for nonuse under ORS 540.610.
- Each user affected by the proposed transfer has provided written authorization for the transfer and such authorization is on file with the district.
- The water rights affected by this change do not require a Land Use Compatibility Statement because ALL of the following apply: a) a change in place of use only, b) a change that does not involve the placement or modification of structures, c) the use of water is for irrigation only and d) the use is located within an irrigation district or an exclusive farm use zone.
- The undersigned understand and acknowledge that the proposed change in place of use is subject to the approval of the Water Resources Department. The undersigned also understand and acknowledge that if the Water Resources Department finds the change in place of use allowed by the district under this notice results in injury to an existing water right, the Department may direct the district to cease delivery of water to the proposed place of use or direct the district to mitigate the injury.

## **6. SIGNATURES**

I certify that to the best of my knowledge the information contained in this Notice of District Permanent Transfer is true and accurate.

Signature of District Manager or Authorized Representative

JER CHUMMANA

Type or Print Name of District Manager or Authorized Representative

Signature of User - Kevin D. Thompson Living Trust (authorized place of use)

Signature of User -(authorized place of use)

Signature of User - Kevin D. Thompson Living Trust (proposed place of use)

Signature of User -(proposed place of use)

Notice of District Permanent Transfer Form

10/4/23

Date

Date

Page 3 of 3

Mar. 2015

#### NOTICE OF DISTRICT INTERNAL TRANSFER (ORS 540.580)

DEC 0 8 2023

RECEIVED

OWRD

DISTRICT:Swalley Irrigation DistrictADDRESS:64672 Cook Avenue, Suite 1, Bend, OR 97703PHONE: 541/388-0658

1. WATER RIGHT: SWALLEY IRRIGATION DISTRICT CERTIFICATE(S): 74145 PRIORITY DATE: September 1, 1899

## 2. TYPE OF CHANGE: PERMANENT CHANGE IN PLACE OF USE

#### 3. APPLICANTS(OFF):

NAME: Kevin D. Thompson Living Trust ADDRESS: 21455 Young Ave, Bend, OR 97703

#### 4. LOCATION OF USE: (Off Lands) AUTHORIZED POINT OF DIVERSION:

POD #3) N 985' & W 617' from the East ¼ corner, SE/NE of Section 29, T17S, R12E, W.M. (Diversion for Swalley's canal system) POD #15) Additional district diversion: NW1/4SE1/4, Section 14, T.15S., R. 12E, W.M.; 2170 feet North and 1350 feet West from the SE Corner of Section 14.

### LOCATION OF AUTHORIZED PLACE OF USE (Off Lands)

Township	Range	Section	1/4 1/4	Tax Lot	# of acres irrigated	Other Use
S16	E12	14	NW/NE	00600	.82	IRR

## 5. RECIPIENT (ON):

#### NAME: Kevin D. Thompson Living Trust ADDRESS: 21455 Young Ave, Bend, OR 97703

#### 6. LOCATION OF PROPOSED USE (On Lands) AUTHORIZED POINT OF DIVERSION:

POD #3) N 985' & W 617' from the East ¼ corner, SE/NE of Section 29, T17S, R12E, W.M. (Diversion for Swalley's canal system), POD #15) Additional district diversion: NW1/4SE1/4, Section 14, T.15S., R. 12E,W.M.; 2170 feet North and 1350 feet West from the SE Corner of Section 14.

Township	Range	Section	1/4 1/4	Tax Lot	# of acres irrigated	Other Use
S16	E12	14	NW/NE	00600	.82	IRR

7. EXHIBITS: Maps showing the location of the present and proposed irrigated lands (On & Off Maps)

Swalley Irrigation District hereby certifies that the applicant and recipient are the deed holders of subject properties; that our files are complete with a copy of the recorded documents; that the applicant's land has been irrigated within the last five years, and that applicant and recipient hereby authorize the transfer proposed herein.

NOTICE IS HEREBY GIVEN that this proposed change is subject to the approval of the Water Resources Department and that the Water Resources Department may reject the transfer or may require mitigation to avoid injury to other water right holders.

SWALLEY IRRIGATION DISTRICT AND APPLICANT, HEREBY SWEAR THAT THE ABOVE NOTICE FOR TRANSFER OF WATER RIGHT AND THE STATEMENTS MADE ARE TRUE AND CORRECT.

**APPLICANT:** 

Kevin D. Thompson Living Trust – Kevin D. Thompson

**RECIPIENT/DISTRICT:** 

10/4/23 Date

Jer Camarata / Manager / Swalley Irrigation District



Notice of District Brian Kennel

Permanent Water Right RECEIVED

# Transfer

OWRD

DEC 08 2023

Filing of this notice must occur prior to making the change and must be included in the district's permanent transfer application, which is due no later than the end of the calendar year.

# **1. APPLICANT INFORMATION**

District: Swalley Irrigation District

Contact Person: Kathy Ferguson

Phone: 541-388-0658

Mailing Address: 64672 Cook Ave., Ste. 1\_\_\_\_\_

City: Bend State: OR Zip: 97703

\*Fax:

\*E-Mail address: kathy@swalley.com

\*Optional information

District Internal Notice Number (DINN): 2023-29

# 2. PROPOSED CHANGE(S) TO WATER RIGHT(S)

Pursuant to ORS 540.580 and OAR Chapter 690, Division 385, the district is providing the Water Resources Department this notice of a proposed change in place of use prior to making the change. The district proposes to change the place of use for the following water rights:

CERTIFICATE NUMBER	PERMIT or TRANSFER NUMBER	DECREE (name, volume, and page)
74145	2022-01	Swalley Irrigation District – Vol. 12, page 282 and Vol. 16 at page 148
	-	And 396. Priority date is September 1, 1899
	-	

# 3. AUTHORIZED POINTS OF DIVERSION (POD) OR APPROPRIATION (POA)

The authorized point(s) of diversion (POD) or appropriation (POA) for the water rights affected by this notice are as follows:

DECREE or CERTIFICATE	PERMIT or TRANSFER	POD / POA #	LOCATION - MEASURED DISTANCES
74145	2022-01	3 & 15	Swalley Main Canal - 985 ft. North & 617 ft West from the East SE
	-		Corner on Section 14
	-		

The district proposes to change the place of use of the described water rights from the authorized location listed in Table I to the location listed in Table II.

				TAI	BLEI-A	UTHOR	RIZED PL	ACE OF	USE (POL)			
CERTIFICATE						L	EGAL DE	SCRIPT	ION			
DECREE or PERMIT	POD / POA #	PRIORITY DATE	USE	TWP	RNG	SEC	QQ	DLC	GOV'T LOT	TAXLOT	ACRES	USER NAME
74145	3 & 15	September 1, 1899	IRR	17	12	05	SE/SW			00700	.60	Brian Kennel & Sandra Kennel
								1				
and the second				1						TOTAL:	0.60	
				TA	BLEH	PROPO	OSED PLA	CEOFU	ISE (POU)	TO THE.	0.00	
CERTIFICATE	-					L	EGAL DE	SCRIPT	ION			
DECREE or PERMIT	POD / POA #	PRIORITY DATE	USE	TWP	RNG	SEC	QQ	DLC	GOV'T LOT	TAXLOT	ACRES	USER NAME
74145	3 & 15	September 1, 1899	IRR	17	12	05	SE/SW			00700	.60	Brian Kennel & Sandra Kennel
						-						
		L		1	1					TOTAL:	0.60	
	· · · · · · · · · · · · · · · · · · ·	·····				N WARAN	Annes , Andres ,					

RECEIVED

DEC 0 8 2023

# 5. MAPS and AUTHORIZATIONS



- Enclosed is a map for the proposed change in place of use meeting the standards of OAR Chapter 690, Division 385.
- The water rights affected by this notice are not subject to forfeiture for nonuse under ORS 540.610.
- Each user affected by the proposed transfer has provided written authorization for the transfer and such authorization is on file with the district.
- The water rights affected by this change <u>do not require</u> a Land Use Compatibility Statement because ALL of the following apply: a) a change in place of use only, b) a change that does not involve the placement or modification of structures, c) the use of water is for irrigation **only** and d) the use is located within an irrigation district or an exclusive farm use zone.

The undersigned understand and acknowledge that the proposed change in place of use is subject to the approval of the Water Resources Department. The undersigned also understand and acknowledge that if the Water Resources Department finds the change in place of use allowed by the district under this notice results in injury to an existing water right, the Department may direct the district to cease delivery of water to the proposed place of use or direct the district to mitigate the injury.

# 6. SIGNATURES

I certify that to the best of my knowledge the information contained in this Notice of District Permanent Transfer is true and accurate.

Signature of District Manager or Authorized Representative

JER CANADANA

Type or Print Name of District Manager or Authorized Representative

Signature of User - Brian Kennel (authorized place of use)

Signature of User - Sandra Kennel (authorized place of use)

Signature of User – Brian Kennel (proposed place of use)

Signature of User – Sandra Kennel (proposed place of use)

10/11/23

10/2/23

Date

019125 Date

10/2/23 Date

14365 -

District Internal Notice: 2023-29

## NOTICE OF DISTRICT INTERNAL TRANSFER (ORS 540.580)

DEC 08 2023

RECEIVED

OWRD

DISTRICT: Swalley Irrigation District ADDRESS: 64672 Cook Avenue, Suite 1, Bend, OR 97703 PHONE: 541/388-0658

1. WATER RIGHT: SWALLEY IRRIGATION DISTRICT CERTIFICATE(S): 74145 PRIORITY DATE: September 1, 1899

## 2. TYPE OF CHANGE: PERMANENT CHANGE IN PLACE OF USE

#### 3. APPLICANTS(OFF):

NAME: Brian Kennel & Sandra Kennel ADDRESS: 64021 Old Bend Redmond Hwy, Bend, OR 97703

#### 4. LOCATION OF USE: (Off Lands) AUTHORIZED POINT OF DIVERSION:

POD #3) N 985' & W 617' from the East ¼ corner, SE/NE of Section 29, T17S, R12E, W.M. (Diversion for Swalley's canal system) POD #15) Additional district diversion: NW1/4SE1/4, Section 14, T.15S., R. 12E, W.M.; 2170 feet North and 1350 feet West from the SE Corner of Section 14.

#### LOCATION OF AUTHORIZED PLACE OF USE (Off Lands)

Township	Range	Section	1/4 1/4	Tax Lot	# of acres irrigated	Other Use
S17	E12	05	SE/SW	00700	.60	IRR

## 5. RECIPIENT (ON):

NAME: Brian Kennel & Sandra Kennel ADDRESS: 64021 Old Bend Redmond Hwy, Bend, OR 97703

#### LOCATION OF PROPOSED USE (On Lands) AUTHORIZED POINT OF DIVERSION: POD #3) N 985' & W 617' from the East ¼ corner, SE/NE of Section 29, T17S, R12E, W.M. (Diversion for Swalley's canal system), POD #15) Additional district diversion: NW1/4SE1/4, Section 14, T.15S., R. 12E,W.M.; 2170 feet North and 1350 feet West from the SE Corner of Section 14.

Township	Range	Section	1/4 1/4	Tax Lot	# of acres irrigated	Other Use
S17	E12	05	SE/SW	00700	160	IRR
						-

7. EXHIBITS: Maps showing the location of the present and proposed irrigated lands (On & Off Maps)

Swalley Irrigation District hereby certifies that the applicant and recipient are the deed holders of subject properties; that our files are complete with a copy of the recorded documents; that the applicant's land has been irrigated within the last five years, and that applicant and recipient hereby authorize the transfer proposed herein.

NOTICE IS HEREBY GIVEN that this proposed charge is subject to the approval of the Water Resources Department and that the Water Resources Department may reject the transfer or may require mitigation to avoid injury to other water right holders.

SWALLEY IRRIGATION DISTRICT AND APPLICANT, HEREBY SWEAR THAT THE ABOVE NOTICE FOR TRANSFER OF WATER RIGHT AND THE STATEMENTS MADE ARE TRUE AND CORRECT.

APPLICANT: Brian Kennel Sandra **RECIPIENT/DISTRICT:** 

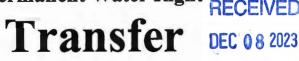
Jer Camarata / Manager / Swalley Irrigation District

<sup>14365 -</sup>



Notice of District Brian Kennel

Permanent Water Right RECEIVED



OWRD

Filing of this notice must occur prior to making the change and must be included in the district's permanent transfer application, which is due no later than the end of the calendar year.

# 1. APPLICANT INFORMATION

District: Swalley Irrigation District

Contact Person: Kathy Ferguson

Phone: 541-388-0658

Mailing Address: 64672 Cook Ave., Ste. 1\_\_\_\_\_

City: Bend State: OR Zip: 97703

\*Fax: \_\_\_\_\_

\*E-Mail address: kathy@swalley.com

\*Optional information

District Internal Notice Number (DINN): 2023-30

# 2. PROPOSED CHANGE(S) TO WATER RIGHT(S)

Pursuant to ORS 540.580 and OAR Chapter 690, Division 385, the district is providing the Water Resources Department this notice of a proposed change in place of use prior to making the change. The district proposes to change the place of use for the following water rights:

CERTIFICATE NUMBER	PERMIT or TRANSFER NUMBER	DECREE (name, volume, and page)
74145	2022-01	Swalley Irrigation District - Vol. 12, page 282 and Vol. 16 at page 148
	-	And 396. Priority date is September 1, 1899
	-	

# 3. AUTHORIZED POINTS OF DIVERSION (POD) OR APPROPRIATION (POA)

The authorized point(s) of diversion (POD) or appropriation (POA) for the water rights affected by this notice are as follows:

DECREE or CERTIFICATE	PERMIT or TRANSFER	POD / POA #	LOCATION – MEASURED DISTANCES
74145	2022-01	3 & 15	Swailey Main Canal - 983 ft. North & 617 ft West from the East SE
	-		Corner on Section 14

RECEIVED

The district proposes to change the place of use of the described water rights from the authorized location listed in Table I to the OWRD location listed in Table II.

				TAI	BLEI-A	UTHOR	RIZED PLA	CE OF	USE (POU)			
CERTIFICATE						L	EGAL DE	SCRIPTI	ON			
DECREE or PERMIT	POD / POA #	PRIORITY DATE	USE	TWP	RNG	SEC	QQ	DLC	GOV'T LOT	TAXLOT	ACRES	USER NAME
74145	3 & 15	September 1, 1899	IRR	17	12	08	SE/NE			01000	.64	Brian Kennel & Sandra Kennel
			-									
			-							118,118 A. 100		
			1		1					TOTAL:	0.64	
	~	-		ŤÅ	BLE II	PROPO	SED PLA	CE OF U	SE (POU)			
CERTIFICATE			1			L	EGAL DE	SCRIPT	ION			
DECREE or PERMIT	POD / POA #	PRIORITY DATE	USE	TWP	RNG	SEC	QQ	DLC	GOV'T LOT	TAXLOT	ACRES	USER NAME.
74145	3 & 15	September 1, 1899	IRR	17	12	08	SE/NE			01000	.64	Brian Kennel & Sandra Kennel
										- <u> </u>		
		and the second s								momit	0.01	
										TOTAL:	0.64	

# 5. MAPS and AUTHORIZATIONS



Enclosed is a map for the proposed change in place of use meeting the standards of OAR Chapter 690, Division 385.

The water rights affected by this notice are not subject to forfeiture for nonuse under ORS 540.610.

Each user affected by the proposed transfer has provided written authorization for the transfer and such authorization is on file with the district.

The water rights affected by this change do not require a Land Use Compatibility Statement because ALL of the following apply: a) a change in place of use only, b) a change that does not involve the placement or modification of structures, c) the use of water is for irrigation only and d) the use is located within an irrigation district or an exclusive farm use zone.

The undersigned understand and acknowledge that the proposed change in place of use is subject to the approval of the Water Resources Department. The undersigned also understand and acknowledge that if the Water Resources Department finds the change in place of use allowed by the district under this notice results in injury to an existing water right, the Department may direct the district to cease delivery of water to the proposed place of use or direct the district to mitigate the injury.

# **6. SIGNATURES**

I certify that to the best of my knowledge the information contained in this Notice of District Permanent Transfer is true and accurate.

Signature of District Manager or Authorized Representative

ER CHARAIN

Type or Print Name of District Manager or Authorized Representative

Signature of User - Brian Kennel (authorized place of use)

Roman

Signature of User - Sandra Kennel (authorized place of use)

Signature of User - Brian Kennel (proposed place of use)

Signature of User – Sandra Kennel (proposed place of use)

10/11/23

10/2/23 Date

10/9/23

Date

10/2/25 Date

District Internal Notice: 2023-30

## NOTICE OF DISTRICT INTERNAL TRANSFER (ORS 540.580)

DEC 0 8 2023 OWRD

RECEIVED

DISTRICT: Swalley Irrigation District ADDRESS: 64672 Cook Avenue, Suite 1, Bend, OR 97703 PHONE: 541/388-0658

1. WATER RIGHT: SWALLEY IRRIGATION DISTRICT CERTIFICATE(S): 74145 PRIORITY DATE: September 1, 1899

## 2. TYPE OF CHANGE: PERMANENT CHANGE IN PLACE OF USE

## 3. APPLICANTS(OFF):

NAME: Brian Kennel & Sandra Kennel ADDRESS: 63825 W Quail Haven Dr, Bend, OR 97703

#### 4. LOCATION OF USE: (Off Lands) AUTHORIZED POINT OF DIVERSION:

POD #3) N 985' & W 617' from the East ¼ corner, SE/NE of Section 29, T17S, R12E, W.M. (Diversion for Swalley's canal system) POD #15) Additional district diversion: NW1/4SE1/4, Section 14, T.15S., R. 12E, W.M.; 2170 feet North and 1350 feet West from the SE Corner of Section 14.

#### LOCATION OF AUTHORIZED PLACE OF USE (Off Lands)

Township	Range	Section	1/4 1/4	Tax Lot	# of acres irrigated	Other Use
S17	E12	08	SE/NE	01000	:64	IRR

#### 5. RECIPIENT (ON):

# NAME: Brian Kennel & Sandra Kennel ADDRESS: 63825 W Quall Haven Dr, Bend, OR 97703

## 6. LOCATION OF PROPOSED USE (On Lands) AUTHORIZED POINT OF DIVERSION:

POD #3) N 985' & W 617' from the East ¼ corner, SE/NE of Section 29, T17S, R12E, W.M. (Diversion for Swalley's canal system), POD #15) Additional district diversion: NW1/4SE1/4, Section 14, T.15S., R. 12E,W.M.; 2170 feet North and 1350 feet West from the SE Corner of Section 14.

Township	Range	Section	1/4 1/4	Tax Lot	# of acres irrigated	Other Use
S17	E12	08	SE/NE	01000	.64	IRR

7. EXHIBITS: Maps showing the location of the present and proposed irrigated lands (On & Off Maps)

Swalley Irrigation District hereby certifies that the applicant and recipient are the deed holders of subject properties; that our files are complete with a copy of the recorded documents; that the applicant's land has been irrigated within the last five years, and that applicant and recipient hereby authorize the transfer proposed herein.

NOTICE IS HEREBY GIVEN that this proposed change is subject to the approval of the Water Resources Department and that the Water Resources Department may reject the transfer or may require mitigation to avoid injury to other water right holders.

SWALLEY IRRIGATION DISTRICT AND APPLICANT, HEREBY SWEAR THAT THE ABOVE NOTICE FOR TRANSFER OF WATER RIGHT AND THE STATEMENTS MADE ARE TRUE AND CORRECT.

APPLICANT:	Sandra tom	10]9/23
Brian Kennel	Sandra Kerinel	Date
RECIPIENT/DISTRICT:		10/11/23
Jer Camarata / N	Manager / Swalley Irrigation District	Date

14365 -



Notice of District Permanent Water Right **Transfer** 

TSSP, LUC It RECEIVED DEC 08 2023 OWRD

Filing of this notice must occur prior to making the change and must be included in the district's permanent transfer application, which is due no later than the end of the calendar year.

# **1. APPLICANT INFORMATION**

District: Swalley Irrigation District

Contact Person: Kathy Ferguson

Phone: 541-388-0658

Mailing Address: 64672 Cook Ave., Ste. 1\_\_\_\_\_

City: Bend State: OR Zip: 97703

\*Fax: \_

\*E-Mail address: kathy@swalley.com

\*Optional information

District Internal Notice Number (DINN): 2023-31

# 2. PROPOSED CHANGE(S) TO WATER RIGHT(S)

Pursuant to ORS 540.580 and OAR Chapter 690, Division 385, the district is providing the Water Resources Department this notice of a proposed change in place of use prior to making the change. The district proposes to change the place of use for the following water rights:

CERTIFICATE NUMBER	PERMIT or TRANSFER NUMBER	DECREE (name, volume, and page)
74145	2022-01	Swalley Irrigation District – Vol. 12, page 282 and Vol. 16 at page 148
	-	And 396. Priority date is September 1, 1899

# 3. AUTHORIZED POINTS OF DIVERSION (POD) OR APPROPRIATION (POA)

The authorized point(s) of diversion (POD) or appropriation (POA) for the water rights affected by this notice are as follows:

DECREE or CERTIFICATE	PERMIT or TRANSFER	POD / POA #	LOCATION – MEASURED DISTANCES
74145	2022-01	3 & 15	Swalley Main Canal - 985 ft. North & 617 ft West from the East SE
	-		Corner on Section 14

The district proposes to change the place of use of the described water rights from the authorized location listed in Table I to the location listed in Table II.

				TAI	BLE I – A	UTHOR	RIZED PLA	ACE OF	USE (POU)			
CERTIFICATE						L	EGAL DE	SCRIPT	ION			
DECREE or PERMIT	POD / POA #	PRIORITY DATE	USE	TWP	RNG	SEC	QQ	DLC	GOV'T LOT	TAX LOT	ACRES	USER NAME
74145	3 &15	September 1, 1899	IRR	15	12	36	SE/SW			01510	.80	TSSP, LLC
										TOTAL:	0.80	
	T			TA	BLE II -		DSED PLA				1	
CERTIFICATE DECREE or PERMIT	POD / POA #	PRIORITY DATE	USE	TWP	RNG	SEC	EGAL DE	DLC	GOV'T LOT	TAXLOT	ACRES	USER NAME
74145	3 & 15	September 1, 1899	IRR	15	12	36	SE/SW			01510	.80	TSSP, LLC
										TOTAL:	0.80	

RECEIVED

# DEC 08 2023

RECEIVED

Enclosed is a map for the proposed change in place of use meeting the standards of OAR OWRD Chapter 690, Division 385.

The water rights affected by this notice are not subject to forfeiture for nonuse under ORS 540.610.

Each user affected by the proposed transfer has provided written authorization for the transfer and such authorization is on file with the district.

The water rights affected by this change <u>do not require</u> a Land Use Compatibility Statement because ALL of the following apply: a) a change in place of use only, b) a change that does not involve the placement or modification of structures, c) the use of water is for irrigation **only** and d) the use is located within an irrigation district or an exclusive farm use zone.

The undersigned understand and acknowledge that the proposed change in place of use is subject to the approval of the Water Resources Department. The undersigned also understand and acknowledge that if the Water Resources Department finds the change in place of use allowed by the district under this notice results in injury to an existing water right, the Department may direct the district to cease delivery of water to the proposed place of use or direct the district to mitigate the injury.

# 6. SIGNATURES

I certify that to the best of my knowledge the information contained in this Notice of District Permanent Transfer is true and accurate.

Signature of District Manager or Authorized Representative

Er Chronin

Type or Print Name of District Manager or Authorized Representative

Signature of User - TSSP, LLC / Authorized Signer

(authorized place of use)

Signature of User - (authorized place of use)

Signature of User – TSSP, LLC / Authorized Signer (proposed place of use)

Signature of User – (proposed place of use)

Date

Date

Date

Date

DEC

District Internal Notice: 2023-31

### NOTICE OF DISTRICT INTERNAL TRANSFER (ORS 540.580)

DISTRICT: Swalley Irrigation District ADDRESS: 64672 Cook Avenue, Suite 1, Bend, OR 97703 PHONE: 541/388-0658

1. WATER RIGHT: SWALLEY IRRIGATION DISTRICT CERTIFICATE(S): 74145 PRIORITY DATE: September 1, 1899

## 2. TYPE OF CHANGE: PERMANENT CHANGE IN PLACE OF USE

#### 3. APPLICANTS(OFF):

NAME: TSSP, LLC ADDRESS: 6135 SW 58<sup>th</sup> PI, Redmond, OR 97756

#### 4. LOCATION OF USE: (Off Lands) AUTHORIZED POINT OF DIVERSION:

POD #3) N 985' & W 617' from the East ¼ corner, SE/NE of Section 29, T17S, R12E, W.M. (Diversion for Swalley's canal system) POD #15) Additional district diversion: NW1/4SE1/4, Section 14, T.15S., R. 12E, W.M.; 2170 feet North and 1350 feet West from the SE Corner of Section 14.

#### LOCATION OF AUTHORIZED PLACE OF USE (Off Lands)

Township	Range	Section	1/4 1/4	Tax Lot	# of acres irrigated	Other Use
S15	E12	36	SE/SW	01510	.80	IRR

#### 5. RECIPIENT (ON):

NAME: TSSP, LLC ADDRESS: 6135 SW 58<sup>th</sup> Pl, Redmond, OR 97756

#### LOCATION OF PROPOSED USE (On Lands) AUTHORIZED POINT OF DIVERSION: POD #3) N 985' & W 617' from the East ¼ corner, SE/NE of Section 29, T17S, R12E, W.M. (Diversion for Swalley's canal system), POD #15) Additional district diversion: NW1/4SE1/4, Section 14, T.15S., R. 12E,W.M.; 2170 feet North and 1350 feet West from the SE Corner of Section 14.

Township	Range	Section	1/4 1/4	Tax Lot	# of acres irrigated	Other Use
S15	E12	36	SE/SW	01510	.80	IRR

7. EXHIBITS: Maps showing the location of the present and proposed irrigated lands (On & Off Maps)

Swalley Irrigation District hereby certifies that the applicant and recipient are the deed holders of subject properties; that our files are complete with a copy of the recorded documents; that the applicant's land has been irrigated within the last five years, and that applicant and recipient hereby authorize the transfer proposed herein.

NOTICE IS HEREBY GIVEN that this proposed change is subject to the approval of the Water Resources Department and that the Water Resources Department may reject the transfer or may require mitigation to avoid **RECEIVED** injury to other water right holders.

SWALLEY IRRIGATION DISTRICT AND APPLICANT, HEREBY SWEAR THAT THE ABOVE NOTICE FOR TRANSFER OF WATER RIGHT AND THE STATEMENTS MADE ARE TRUE AND CORRECT.

APPLICANT: Juli men	ben 9-28-23
TSSP, LLC / Authorized Signer	Date
RECIPIENT/DISTRICT:	9/29/23
Jer Camarata / Manager / Swalley Irrigation I	District Date

14365 -



Notice of District Permanent Water Right

# Transfer

Filing of this notice must occur prior to making the change and must be included in the district's permanent transfer application, which is due no later than the end of the calendar year.

# **1. APPLICANT INFORMATION**

District: Swalley Irrigation District

Contact Person: Kathy Ferguson

Phone: 541-388-0658

Mailing Address: 64672 Cook Ave., Ste. 1\_\_\_\_\_

City: Bend State: OR Zip: 97703

\*Fax:

\*Optional information

District Internal Notice Number (DINN): 2023-32

# 2. PROPOSED CHANGE(S) TO WATER RIGHT(S)

\*E-Mail address: kathy@swalley.com

Pursuant to ORS 540.580 and OAR Chapter 690, Division 385, the district is providing the Water Resources Department this notice of a proposed change in place of use prior to making the change. The district proposes to change the place of use for the following water rights:

CERTIFICATE NUMBER	PERMIT or TRANSFER NUMBER	DECREE (name, volume, and page)
74145	2022-01	Swalley Irrigation District – Vol. 12, page 282 and Vol. 16 at page 148
	-	And 396. Priority date is September 1, 1899

# 3. AUTHORIZED POINTS OF DIVERSION (POD) OR APPROPRIATION (POA)

The authorized point(s) of diversion (POD) or appropriation (POA) for the water rights affected by this notice are as follows:

DECREE or CERTIFICATE	PERMIT or TRANSFER	POD / POA #	LOCATION – MEASURED DISTANCES
74145	2022-01	3 & 15	Swalley Main Canal - 985 ft. North & 617 ft West from the East SE
	-		Corner on Section 14
	-		

# RECEIVED

DEC 08 2023

The district proposes to change the place of use of the described water rights from the authorized location listed in Table I to the location listed in Table II.

				TAI	BLE I – A	UTHO	RIZED PLA	CE OF	USE (POU)			
CERTIFICATE						L	EGAL DES	CRIPT	ION			
DECREE or PERMIT	POD / POA #	PRIORITY DATE	USE	TWP	RNG	SEC	QQ	DLC	GOV'T LOT	TAX LOT	ACRES	USER NAME
74145	3 & 15	September 1, 1899	IRR	17	12	17	NW/SW			00703	.15	Kenneth Sherrill
					-							
								-				
										TOTAL:	0.15	
				TA	BLE II -	- PROPO	OSED PLAC	CE OF U	ISE (POU)			
CERTIFICATE						I	EGAL DES	SCRIPT	ION			
DECREE or PERMIT	POD / POA #	PRIORITY DATE	USE	TWP	RNG	SEC	QQ	DLC	GOV'T LOT	TAX LOT	ACRES	USER NAME
74145	3 & 15	September 1, 1899	IRR	17	12	17	NW/SW			00703	.15	Kenneth Sherrill
								1		TOTAL:	0.15	
										F	RECEIVE	ED
										(	DEC 082	023
Notice of District Pe	rmanent T	ransfer Form				Pa	ge 2 of 3	1	1365		OWRE	Mar. 201

# 5. MAPS and AUTHORIZATIONS

- Enclosed is a map for the proposed change in place of use meeting the standards of OAR Chapter 690, Division 385.
- The water rights affected by this notice are not subject to forfeiture for nonuse under ORS 540.610.
- Each user affected by the proposed transfer has provided written authorization for the transfer and such authorization is on file with the district.
- The water rights affected by this change <u>do not require</u> a Land Use Compatibility Statement because ALL of the following apply: a) a change in place of use only, b) a change that does not involve the placement or modification of structures, c) the use of water is for irrigation **only** and d) the use is located within an irrigation district or an exclusive farm use zone.
- The undersigned understand and acknowledge that the proposed change in place of use is subject to the approval of the Water Resources Department. The undersigned also understand and acknowledge that if the Water Resources Department finds the change in place of use allowed by the district under this notice results in injury to an existing water right, the Department may direct the district to cease delivery of water to the proposed place of use or direct the district to mitigate the injury.

# 6. SIGNATURES

I certify that to the best of my knowledge the information contained in this Notice of District Permanent Transfer is true and accurate.

Signature of District Manager or Authorized Representative

ER CONTRACT

Type or Print Name of District Manager or Authorized Representative

Signature of User - Kenneth Sherrill (authorized place of use)

Signature of User – Kenneth Sherrill (proposed place of use)

Signature of User – (proposed place of use)

Date

22-202 Date



14365 -

- Mar. 2015

District Internal Notice: 2023-32

### NOTICE OF DISTRICT INTERNAL TRANSFER (ORS 540.580)

DISTRICT: Swalley Irrigation District ADDRESS: 64672 Cook Avenue, Suite 1, Bend, OR 97703 PHONE: 541/388-0658

1. WATER RIGHT: SWALLEY IRRIGATION DISTRICT CERTIFICATE(S): 74145 PRIORITY DATE: September 1, 1899

#### 2. TYPE OF CHANGE: PERMANENT CHANGE IN PLACE OF USE

#### 3. APPLICANTS(OFF):

NAME: Kenneth Sherrill ADDRESS: 20085 Glen Vista, Bend, OR 97701

#### 4. LOCATION OF USE: (Off Lands) AUTHORIZED POINT OF DIVERSION:

POD #3) N 985' & W 617' from the East ¼ corner, SE/NE of Section 29, T17S, R12E, W.M. (Diversion for Swalley's canal system) POD #15) Additional district diversion: NW1/4SE1/4, Section 14, T.15S., R. 12E, W.M.; 2170 feet North and 1350 feet West from the SE Corner of Section 14.

#### LOCATION OF AUTHORIZED PLACE OF USE (Off Lands)

Township	Range	Section	1/4 1/4	Tax Lot	# of acres irrigated	Other Use
S17	E12	17	NW/SW	00703	.15	IRR

#### 5. RECIPIENT (ON):

NAME: Kenneth Sherrill ADDRESS: 20085 Glen Vista, Bend, OR 97701

## 6. LOCATION OF PROPOSED USE (On Lands) AUTHORIZED POINT OF DIVERSION:

POD #3) N 985' & W 617' from the East ¼ corner, SE/NE of Section 29, T17S, R12E, W.M. (Diversion for Swalley's canal system), POD #15) Additional district diversion: NW1/4SE1/4, Section 14, T.15S., R. 12E,W.M.; 2170 feet North and 1350 feet West from the SE Corner of Section 14.

Township	Range	Section	1/4 1/4	Tax Lot	# of acres irrigated	Other Use
S17	E12	17	NW/SW	00703	.15	IRR
				1		

7. EXHIBITS: Maps showing the location of the present and proposed irrigated lands (On & Off Maps)

Swalley Irrigation District hereby certifies that the applicant and recipient are the deed holders of subject properties; that our files are complete with a copy of the recorded documents; that the applicant's land has been irrigated within the last five years, and that applicant and recipient hereby authorize the transfer proposed herein.

RECEIVED

OWRD

NOTICE IS HEREBY GIVEN that this proposed change is subject to the approval of the Water Resources Department and that the Water Resources Department may reject the transfer or may require mitigation to avoid DEC 08 2023 injury to other water right holders.

SWALLEY IRRIGATION DISTRICT AND APPLICANT, HEREBY SWEAR THAT THE ABOVE NOTICE FOR TRANSFER OF WATER RIGHT AND THE STATEMENTS MADE ARE TRUE AND CORRECT.

APPLICANT: Shurill Kenneth Sherril

RECIPIENT/DISTRICT:

Date

Jer Camarata / Manager / Swalley Irrigation District

<sup>14365 -</sup>



Notice of District FSMHP,LL

**Permanent Water Right** 

# Transfer

Filing of this notice must occur prior to making the change and must be included in the district's permanent transfer application, which is due no later than the end of the calendar year.

# **1. APPLICANT INFORMATION**

District: Swalley Irrigation District

Contact Person: Kathy Ferguson

Phone: 541-388-0658

Mailing Address: 64672 Cook Ave., Ste. 1\_\_\_\_\_

City: Bend State: OR Zip: 97703

\*Fax:

\*E-Mail address: kathy@swalley.com

\*Optional information

District Internal Notice Number (DINN): 2023-33

# 2. PROPOSED CHANGE(S) TO WATER RIGHT(S)

Pursuant to ORS 540.580 and OAR Chapter 690, Division 385, the district is providing the Water Resources Department this notice of a proposed change in place of use prior to making the change. The district proposes to change the place of use for the following water rights:

CERTIFICATE NUMBER	PERMIT or TRANSFER NUMBER	DECREE (name, volume, and page)
74145	2022-01	Swalley Irrigation District – Vol. 12, page 282 and Vol. 16 at page 148
	-	And 396. Priority date is September 1, 1899
	-	

# 3. AUTHORIZED POINTS OF DIVERSION (POD) OR APPROPRIATION (POA)

The authorized point(s) of diversion (POD) or appropriation (POA) for the water rights affected by this notice are as follows:

DECREE or CERTIFICATE	PERMIT or TRANSFER	POD / POA #	LOCATION – MEASURED DISTANCES
74145	2022-01	3 & 15	Swalley Main Canal - 985 ft. North & 617 ft West from the East SE
	-		Corner on Section 14
	-		

14365 -

RECEIVED

DEC 08 2023

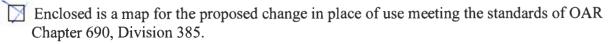
The district proposes to change the place of use of the described water rights from the authorized location listed in Table I to the location listed in Table II.

				TAF	BLE I – A	UTHO	RIZED PLA	CE OF	USE (POU)	)		
CERTIFICATE						I	EGAL DES	SCRIPT	ION			
DECREE or PERMIT	POD / PRIORITY POA # DATE	USE	TWP	RNG	SEC	QQ	DLC	GOV'T LOT	TAX LOT	ACRES	USER NAME	
74145	3 & 15	September 1, 1899	IRR	17	12	03	NE/SW			00102	.69	F.S.M.H.P, LLC
74145	3 & 15	September 1, 1899	IRR	17	12	03	NW/SW			00102	1.22	F.S.M.H.P, LLC
74145	3 & 15	September 1, 1899	IRR	17	12	03	SW/SW			00102	.04	F.S.M.H.P, LLC
										TOTAL:	1.95	
				TA	BLE II-	- PROPO	OSED PLA	CE OF U	ISE (POU)			
CERTIFICATE				1		I	EGAL DE	SCRIPT	ION	4		
DECREE or PERMIT	POD / POA #	PRIORITY DATE	USE	TWP	RNG	SEC	QQ	DLC	GOV'T LOT	TAX LOT	ACRES	USER NAME
74145	3 & 15	September 1, 1899	IRR	17	12	03	NE/SW			00102	.88	F.S.M.H.P, LLC
74145	3 & 15	September 1, 1899	IRR	17	12	03	NW/SW			00102	1.02	F.S.M.H.P, LLC
74145	3 & 15	September 1, 1899	IRR	17	12	03	SW/SW			00102	.05	F.S.M.H.P, LLC
										TOTAL:	1.95	
										IOTAL.	1.75	

RECEIVED

# Notice of District Permanent Transfer Form

# 5. MAPS and AUTHORIZATIONS



- The water rights affected by this notice are not subject to forfeiture for nonuse under ORS 540.610.
- Each user affected by the proposed transfer has provided written authorization for the transfer and such authorization is on file with the district.
- The water rights affected by this change <u>do not require</u> a Land Use Compatibility Statement because ALL of the following apply: a) a change in place of use only, b) a change that does not involve the placement or modification of structures, c) the use of water is for irrigation **only** and d) the use is located within an irrigation district or an exclusive farm use zone.
- The undersigned understand and acknowledge that the proposed change in place of use is subject to the approval of the Water Resources Department. The undersigned also understand and acknowledge that if the Water Resources Department finds the change in place of use allowed by the district under this notice results in injury to an existing water right, the Department may direct the district to cease delivery of water to the proposed place of use or direct the district to mitigate the injury.

# 6. SIGNATURES

I certify that to the best of my knowledge the information contained in this Notice of District Permanent Transfer is true and accurate.

Signature of District Manager or Authorized Representative

En chim M

Type or Print Name of District Manager or Authorized Representative

Signature of User - F.S.M.H.P, LLC / Authorized Signer (authorized place of use)

un

Signature of User - F.S.M.H.P., LLC / Authorized Signer (proposed place of use)

Signature of User – (proposed place of use)

DEC 08 2023

Date

District Internal Notice: 2023-33

## NOTICE OF DISTRICT INTERNAL TRANSFER (ORS 540.580)

DISTRICT:Swalley Irrigation DistrictADDRESS:64672 Cook Avenue, Suite 1, Bend, OR 97703PHONE: 541/388-0658

1. WATER RIGHT: SWALLEY IRRIGATION DISTRICT CERTIFICATE(S): 74145 PRIORITY DATE: September 1, 1899

#### 2. TYPE OF CHANGE: PERMANENT CHANGE IN PLACE OF USE

#### 3. APPLICANTS(OFF):

RECEIVED

NAME: F.S.M.H.P, LLC ADDRESS: 64100 N Hwy 97 #22, Bend, OR 97701

OWRD

DEC 08 2023

## 4. LOCATION OF USE: (Off Lands) AUTHORIZED POINT OF DIVERSION:

POD #3) N 985' & W 617' from the East ¼ corner, SE/NE of Section 29, T17S, R12E, W.M. (Diversion for Swalley's canal system) POD #15) Additional district diversion: NW1/4SE1/4, Section 14, T.15S., R. 12E, W.M.; 2170 feet North and 1350 feet West from the SE Corner of Section 14.

## LOCATION OF AUTHORIZED PLACE OF USE (Off Lands)

Township	Range	Section	1/4 1/4	Tax Lot	# of acres irrigated	Other Use	
S17	E12	03	NE/SW	00102	.69	IRR	
S17	E12	03	NW/SW	00102	1.22	IRR	
S17	E12	03	SW/SW	00102	.04	IRR	

## 5. RECIPIENT (ON):

NAME: F.S.M.H.P, LLC ADDRESS: 64100 N Hwy 97 #22, Bend, OR 97701

## 6. LOCATION OF PROPOSED USE (On Lands) AUTHORIZED POINT OF DIVERSION:

POD #3) N 985' & W 617' from the East ¼ corner, SE/NE of Section 29, T17S, R12E, W.M. (Diversion for Swalley's canal system), POD #15) Additional district diversion: NW1/4SE1/4, Section 14, T.15S., R. 12E,W.M.; 2170 feet North and 1350 feet West from the SE Corner of Section 14.

Township	Range	Section	1/4 1/4	Tax Lot	# of acres irrigated	Other Use
<b>S</b> 17	E12	03	NE/SW	00102	.88	IRR
S17	E12	03	NW/SW	00102	1.02	IRR
S17	E12	03	SW/SW	00102	.05	IRR

7. EXHIBITS: Maps showing the location of the present and proposed irrigated lands (On & Off Maps)

Swalley Irrigation District hereby certifies that the applicant and recipient are the deed holders of subject properties; that our files are complete with a copy of the recorded documents; that the applicant's land has been irrigated within the last five years, and that applicant and recipient hereby authorize the transfer proposed herein.

NOTICE IS HEREBY GIVEN that this proposed change is subject to the approval of the Water Resources Department and that the Water Resources Department may reject the transfer or may require mitigation to avoid injury to other water right holders.

SWALLEY IRRIGATION DISTRICT AND APPLICANT, HEREBY SWEAR THAT THE ABOVE NOTICE FOR TRANSFER OF WATER RIGHT AND THE STATEMENTS MADE ARE TRUE AND CORRECT.

APPLICANT F.S.M.H.P, LLC / Authorized Signer **RECIPIENT/DISTRICT:** 

Jer Camarata / Manager / Swalley Irrigation District

14365 -



Notice of District Danvel Dritiz Permanent Water Right

# Transfer

Filing of this notice must occur prior to making the change and must be included in the district's permanent transfer application, which is due no later than the end of the calendar year.

# **1. APPLICANT INFORMATION**

District: Swalley Irrigation District

Contact Person: Kathy Ferguson

Phone: <u>541-388-0658</u>

Mailing Address: 64672 Cook Ave., Ste. 1\_\_\_\_\_

City: Bend State: OR Zip: 97703

\*Fax: \_\_\_\_\_ \*Optional information \*E-Mail address: kathy@swalley.com

District Internal Notice Number (DINN): 2023-34

# 2. PROPOSED CHANGE(S) TO WATER RIGHT(S)

Pursuant to ORS 540.580 and OAR Chapter 690, Division 385, the district is providing the Water Resources Department this notice of a proposed change in place of use prior to making the change. The district proposes to change the place of use for the following water rights:

CERTIFICATE NUMBER	PERMIT or TRANSFER NUMBER	DECREE (name, volume, and page)
74145	2022-01	Swalley Irrigation District – Vol. 12, page 282 and Vol. 16 at page 148
	-	And 396. Priority date is September 1, 1899

# 3. AUTHORIZED POINTS OF DIVERSION (POD) OR APPROPRIATION (POA)

The authorized point(s) of diversion (POD) or appropriation (POA) for the water rights affected by this notice are as follows:

DECREE or CERTIFICATE	PERMIT or TRANSFERPOD / POA #		LOCATION – MEASURED DISTANCES
74145	2022-01	3 & 15	Swalley Main Canal - 985 ft. North & 617 ft West from the East SE
	-		Corner on Section 14
	-		

# RECEIVED

DEC 08 2023

The district proposes to change the place of use of the described water rights from the authorized location listed in Table I to the location listed in Table II.

				TAI	BLE I - A	UTHOR	RIZED PLA	CE OF	USE (POU)			
CERTIFICATE			1			L	EGAL DES	SCRIPT	ION			Paul Andrew Contraction of the later
DECREE or PERMIT	POD / POA #	PRIORITY DATE	USE	TWP	RNG	SEC	QQ	DLC	GOV'T LOT	TAXLOT	ACRES	USER NAME
74145	3 & 15	September 1, 1899	IRR	16	12	20	SW/NE			00701	.24	Chassen Ortiz & Daniel Ortiz
										·····		
				-								
		Letter and the second								TOTAL:	.24	
	122		1.1	TA	BLE II -	- PROPO	DSED PLA	CE OF U	ISE (POU)			
CERTIFICATE						I	EGAL DE	SCRIPT	ION		I	
DECREE or PERMIT	POD / POA #	PRIORITY DATE	USE	TWP	RNG	SEC	QQ	DLC	GOV'T LOT	TAXLOT	ACRES	USER NAME
74145	3 & 15	September 1, 1899	IRR	16	12	20	SW/NE			00701	.24	Chassen Ortiz & Daniel Ortiz
										presenter i e con		
								1		TOTAL:	.24	
		Rev								IOTAL.		

Notice of District Permanent Transfer Form 143

14365 -

Page 2 of 3

# 5. MAPS and AUTHORIZATIONS

Enclosed is a map for the proposed change in place of use meeting the standards of OAR Chapter 690, Division 385.

The water rights affected by this notice are not subject to forfeiture for nonuse under ORS 540.610.

Each user affected by the proposed transfer has provided written authorization for the transfer and such authorization is on file with the district.

The water rights affected by this change <u>do not require</u> a Land Use Compatibility Statement because ALL of the following apply: a) a change in place of use only, b) a change that does not involve the placement or modification of structures, c) the use of water is for irrigation **only** and d) the use is located within an irrigation district or an exclusive farm use zone.

The undersigned understand and acknowledge that the proposed change in place of use is subject to the approval of the Water Resources Department. The undersigned also understand and acknowledge that if the Water Resources Department finds the change in place of use allowed by the district under this notice results in injury to an existing water right, the Department may direct the district to cease delivery of water to the proposed place of use or direct the district to mitigate the injury.

# 6. SIGNATURES

I certify that to the best of my knowledge the information contained in this Notice of District Permanent Transfer is true and accurate.

Signature of District Manager or Authorized Representative

JER CANADATA

Type or Print Name of District Manager or Authorized Representative

Signature of User Chassen Ortiz

(authorized place of use)

1

Signature of User - Daniel Ortiz (authorized place of use)

Signature of User - Chassen Ortiz

Signature of User - Chassen Ortiz (proposed place of use)

Signature of User - Daniel Ortiz

(proposed place of use)

10/11/23 Date

10-11.23 Date

0-11-23 Date

10-11.23 Date

RECEIVED 10-11-23 <del>D</del>EC 08 2023 Date OWRD

14365 -

District Internal Notice: 2023-34

### NOTICE OF DISTRICT INTERNAL TRANSFER (ORS 540.580)

DISTRICT:Swalley Irrigation DistrictADDRESS:64672 Cook Avenue, Suite 1, Bend, OR 97703PHONE: 541/388-0658

1. WATER RIGHT: SWALLEY IRRIGATION DISTRICT CERTIFICATE(S): 74145 PRIORITY DATE: September 1, 1899

## 2. TYPE OF CHANGE: PERMANENT CHANGE IN PLACE OF USE

#### 3. APPLICANTS(OFF):

NAME: Chassen Ortiz & Daniel Ortiz ADDRESS: 203145Walley Rd. Sond OR 97703

### 4. LOCATION OF USE: (Off Lands) AUTHORIZED POINT OF DIVERSION:

POD #3) N 985' & W 617' from the East ¼ corner, SE/NE of Section 29, T17S, R12E, W.M. (Diversion for Swalley's canal system) POD #15) Additional district diversion: NW1/4SE1/4, Section 14, T.15S., R. 12E, W.M.; 2170 feet North and 1350 feet West from the SE Corner of Section 14.

## LOCATION OF AUTHORIZED PLACE OF USE (Off Lands)

Township	Range	Section	1/4 1/4	Tax Lot	# of acres irrigated	Other Use	
S16	E12	20	SW/NE	00701	24	IRR	

#### 5. RECIPIENT (ON):

#### NAME: Chassen Ortiz & Daniel Ortiz ADDRESS: 20311 Swalley Rd, Bend, OR 97703

#### 6. LOCATION OF PROPOSED USE (On Lands) AUTHORIZED POINT OF DIVERSION:

POD #3) N 985' & W 617' from the East ¼ corner, SE/NE of Section 29, T17S, R12E, W.M. (Diversion for Swalley's canal system), POD #15) Additional district diversion: NW1/4SE1/4, Section 14, T.15S., R. 12E,W.M.; 2170 feet North and 1350 feet West from the SE Corner of Section 14.

Township	Range	Section	1/4 1/4	Tax Lot	# of acres irrigated	Other Use
S16	E12	20	SW/NE	00701	.24	IRR

7. EXHIBITS: Maps showing the location of the present and proposed irrigated lands (On & Off Maps)

Swalley Irrigation District hereby certifies that the applicant and recipient are the deed holders of subject properties; that our files are complete with a copy of the recorded documents; that the applicant's land has been irrigated within the last five years, and that applicant and recipient hereby authorize the transfer proposed herein.

NOTICE IS HEREBY GIVEN that this proposed change is subject to the approval of the Water Resources Department and that the Water Resources Department may reject the transfer or may require mitigation to avoid injury to other water right holders.

# SWALLEY IRRIGATION DISTRICT AND APPLICANT, HEREBY SWEAR THAT THE ABOVE NOTICE FOR TRANSFER OF WATER RIGHT AND THE STATEMENTS MADE ARE TRUE AND CORRECT.

APPLICANT	(26)	10.11.23
Chassen Ortiz	Daniel Ortiz	Date
RECIPIENT/DISTRICT:	6	10/1/23
Jer Camarata / M	anager / Swalley Irrigation District	Date

14365 -

RECEIVED

DEC 08 2023



Notice of District Permanent Water Right

Transfer

Filing of this notice must occur prior to making the change and must be included in the district's permanent transfer application, which is due no later than the end of the calendar year.

# **1. APPLICANT INFORMATION**

District: Swalley Irrigation District

Contact Person: Kathy Ferguson

Phone: 541-388-0658

Mailing Address: 64672 Cook Ave., Ste. 1\_\_\_\_\_

City: Bend State: OR Zip: 97703

\*Fax:

\*Optional information

District Internal Notice Number (DINN): 2023-35

# 2. PROPOSED CHANGE(S) TO WATER RIGHT(S)

\*E-Mail address: kathy@swalley.com

Pursuant to ORS 540.580 and OAR Chapter 690, Division 385, the district is providing the Water Resources Department this notice of a proposed change in place of use prior to making the change. The district proposes to change the place of use for the following water rights:

CERTIFICATE NUMBER	PERMIT or TRANSFER NUMBER	DECREE (name, volume, and page)					
74145	2022-01	Swalley Irrigation District – Vol. 12, page 282 and Vol. 16 at page 148					
	-	And 396. Priority date is September 1, 1899					
	-						

# 3. AUTHORIZED POINTS OF DIVERSION (POD) OR APPROPRIATION (POA)

The authorized point(s) of diversion (POD) or appropriation (POA) for the water rights affected by this notice are as follows:

DECREE or CERTIFICATE	PERMIT or TRANSFER	POD / POA #	LOCATION – MEASURED DISTANCES						
74145	2022-01	3 & 15	Swalley Main Canal - 985 ft. North & 617 ft West from the East SE						
	-		Corner on Section 14						

RECEIVED

DEC 08 2023

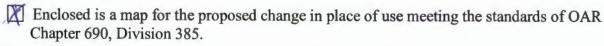
14365 <sup>OWRD</sup>

The district proposes to change the place of use of the described water rights from the authorized location listed in Table I to the location listed in Table II.

				TAB	LEI-A	UTHOR	IZED PLA	CEOFI	USE (POU)			
CERTIFICATE						1	EGAL DE	SCRIPT	ION			
DECREE or PERMIT	POD / POA #	PRIORITY DATE	USE	TWP	RNG	SEC	QQ	DLC	GOV'T LOT	TAX LOT	ACRES	USER NAME
74145	3 & 15	September 1, 1899	IRR	16	12	27	SW/SE	-	1.0	00602	.53	Larry & Candice Baldwin
74145	3 & 15	September 1, 1899	IRR	17	12	20	NE/NE			000409	.25	Quitclaim - Swalley ID - Dopu = La
				-				-		TOTAL:	.78	
				TA	BLE II -	PROPO	SED PLAC	CE OF U	SE (POU)		7.00	
CERTIFICATE		1	LEGAL DESCRIPTION									
DECREE or PERMIT	POD / POA #	PRIORITY DATE	USE	TWP	RNG	SEC	QQ	DLC	GOV'T LOT	TAXLOT	ACRES	USER NAME
74145	3 & 15	September 1, 1899	IRR	16	12	27	SW/SE	-	1	00602	.78	Larry & Candice Baldwin
				-		1		-			DEAF	
							-	-			RECE	
								1			DEC 08	2023
								-			OWF	D
			-					-				
				1						TOTAL:	78	

14365 -

# 5. MAPS and AUTHORIZATIONS



The water rights affected by this notice are not subject to forfeiture for nonuse under ORS 540.610.

Each user affected by the proposed transfer has provided written authorization for the transfer and such authorization is on file with the district.

The water rights affected by this change <u>do not require</u> a Land Use Compatibility Statement because ALL of the following apply: a) a change in place of use only, b) a change that does not involve the placement or modification of structures, c) the use of water is for irrigation **only** and d) the use is located within an irrigation district or an exclusive farm use zone.

The undersigned understand and acknowledge that the proposed change in place of use is subject to the approval of the Water Resources Department. The undersigned also understand and acknowledge that if the Water Resources Department finds the change in place of use allowed by the district under this notice results in injury to an existing water right, the Department may direct the district to cease delivery of water to the proposed place of use or direct the district to mitigate the injury.

## 6. SIGNATURES

I certify that to the best of my knowledge the information contained in this Notice of District Permanent Transfer is true and accurate.

Signature of District Manager or Authorized Representative

CANADAIA En

Type or Print Name of District Manager or Authorized Representative

All

Signature of User - Larry Allen Baldwin (authorized place of use)

and

Signature of User - Candice L. Baldwin (authorized place of use)

Signature of User – Larry Allen Baldwin (proposed place of use)

Signature of User – Candice L. Baldwin (proposed place of use)

10/23/23

RECEIVED

DEC 08 2023

OWRD

Date

0-23-2

<u>0-23-2</u> Date

10-23.2 Date

Mar. 2015

District Internal Notice: #2023-35

## NOTICE OF DISTRICT INTERNAL TRANSFER (ORS 540.580)

DISTRICT: Swalley Irrigation District

ADDRESS: 64672 Cook Avenue, Suite 1, Bend, OR 97703 PHONE: 541/388-0658

1. WATER RIGHT: SWALLEY IRRIGATION DISTRICT CERTIFICATE(S): 74145 PRIORITY DATE: September 1, 1899

## 2. TYPE OF CHANGE: PERMANENT CHANGE IN PLACE OF USE

#### 3. APPLICANTS(OFF):

NAME: Swalley Irrigation District ADDRESS: 64672 Cook Ave., Ste. 1, Bend, OR 97703

## 4. LOCATION OF USE: (Off Lands) AUTHORIZED POINT OF DIVERSION:

POD #3) N 985' & W 617' from the East ¼ corner, SE/NE of Section 29, T17S, R12E, W.M. (Diversion for Swalley's canal system) POD #15) Additional district diversion: NW1/4SE1/4, Section 14, T.15S., R. 12E, W.M.; 2170 feet North and 1350 feet West from the SE Corner of Section 14.

LOCATION OF AUTHORIZED PLACE OF USE (Off Lands)

Township	Range	Section	1/4 1/4	Tax Lot	# of acres irrigated	Other Use
S17	E12	20	NE/NE	00409	.25	IRR

#### APPLICANTS(OFF):

NAME: Larry & Candice Baldwin ADDRESS: 64815 Half Mile Lane, Bend, OR 97703

LOCATION OF AUTHORIZED PLACE OF USE (Off Lands)

Township	Range	Section	1/4 1/4	Tax Lot	# of acres irrigated	Other Use
S16	E12	27	SW/SE	00602	.53	IRR

5. RECIPIENT (ON): Larry & Candice Baldwin ADDRESS: 64815 Half Mile Lane, Bend, OR 97703

#### 6. LOCATION OF PROPOSED USE (On Lands) AUTHORIZED POINT OF DIVERSION:

POD #3) N 985' & W 617' from the East ¼ corner, SE/NE of Section 29, T17S, R12E, W.M. (Diversion for Swalley's canal system), POD #15) Additional district diversion: NW1/4SE1/4, Section 14, T.15S., R. 12E,W.M.; 2170 feet North and 1350 feet West from the SE Corner of Section 14.

Township	Range	Section	1/4 1/4	Tax Lot	# of acres irrigated	Other Use
S7/	E P	17	NW/SW	00703	.78	IRR

## 7. EXHIBITS: Maps showing the location of the present and proposed irrigated lands (On & Off Maps)

Swalley Irrigation District hereby certifies that the applicant and recipient are the deed holders of subject properties; that our files are complete with a copy of the recorded documents; that the applicant's land has been irrigated within the last five years, and that applicant and recipient hereby authorize the transfer proposed herein.

NOTICE IS HEREBY GIVEN that this proposed change is subject to the approval of the Water Resources Department and that the Water Resources Department may reject the transfer or may require mitigation to avoid injury to other water right holders.

SWALLEY IRRIGATION DISTRICT AND APPLICANT, HEREBY SWEAR THAT THE ABOVE NOTICE FOR TRANSFER OF WATER RIGHT AND THE STATEMENTS MADE ARE TRUE AND CORRECT.

APPLICANT: Bold	Carden Bo	en 10-23-23
Larry Baldwin	/ Candice Baldwin	Date
RECIPIENT/DISTRICT:		10/23/23
Jer Camarata / Man	ager / Swalley Irrigation District 1 4	4365 - Date

After Recording Return To: SWALLEY IRRIGATION DISTRICT 64572 Cook Avenue, Suite 1 Bend, Oregon 97703

.....

Deschutes County Official Records	2022-38964
D-D Stn=6 AT 10/2	27/2022 01:48 PM
\$20.00 \$11.00 \$10.00 \$61.00 \$6.00	\$108.00
I, Steve Dennison, County Clerk for Deschur certify that the instrument identified herein Official Records. Steve Dennison - Coun	was recorded in the

#### QUITCLAIM DEED FOR TRANSFER OF INTEREST IN A WATER RIGHT

Grantor, <u>Empire A, LLC</u>, hereby releases and quitclaims to Swalley Irrigation District (SID) all rights, title and interest in the following: By this agreement and signed transfer application form, Grantor, the owner of the lands listed in Exhibit A ("Grantor Land"), release their claim and responsibility for a total of <u>0.25 acres</u> of water right that are appurtenant to Grantor Land, to SID. SID may elect to complete the transfer application and submit it to the Water Resources Department for approval of use of the water right at a new location and/or use. SID may attach this agreement to the Oregon Water Resources Department's lease form and file with the District's annual Short Term Water Right Lease Agreement.

By entry of this deed, Grantor hereby notifies any subsequent purchaser of the Grantor Land that Grantor, as owner of such land, approved the transfer (including a change in the place and type of use and point of diversion) of the water rights that are appurtenant to Grantor Land; and that upon completion of a transfer, by election of SID, Grantor Land no longer will have 0.25 acres of appurtenant water right, if the transfer includes a change in the place of use.

Furthermore, upon signing of this agreement and the accompanying transfer application, Grantor shall no longer be liable for any District assessment or charges pertaining to the total of 0 0.25 acres of water right quit claimed hereunder and incurred after the date of signing of this agreement. The water right in question is further described as a portion of certificate # 74145, priority of 1899, located: T178-R12E, WM-SEC20-NE/NE-00409 - 0.25 acres (Deschutes County, Oregon).

This agreement is binding upon the heirs, executors, administrators, successors, and permitted assigns of the parties to this agreement. Consideration for this Quitciaim is \$0.00

Grantor: Empire A, LLC

Authorized Signer for Empire A, LLC

State of <u>Oregon</u> SS. County of <u>Deschutes</u>

Personally appeared before me, (DiHizm. Charles Bormerf and acknowledged the forgoing instrument to be his voluntary act and deed.



Jer Camarata, General Manager

avren

My commission expires\_ 9 /

RECEIVED DEC 0 8 2023 OWRD

Date

State of <u>Gregent</u> SS.County of <u>Derchutes</u> Personally appeared, Jer Camarate, as Manager for Swalley Infgation District, and acknowledged the forgoing instrument to be her voluntary act and deed.



My commission expires.

Tax statement: No change.

Date \$13/22

14365 -

# **EXHIBIT** A

Account # EM2252

٩,

Empire A, LLC 20310 Empire Ave Bend, OR 97703

Legal Description: 17-12-20-NE/NE-00409 - 0.25 acres

Taxlot 171220NENE00409 Serial# 188718 WR Acres: 0.25

(Deschutes County, Oregon)

We are giving permission to have .25 acres of water rights Quitclaimed off the property at 20310 Empire Ave, Bend, Oregon 97703 As of this date we are the legal owners of this property.

Bonne ) ellion

Authorized Signer for Empire A, LLC

8|3/2022

Date

Date

DEC 08 2023

District Internal Notice #: T-2022-03

#### NOTICE OF DISTRICT INTERNAL TRANSFER (ORS 540.580)

DISTRICT: Swalley Irrigation District ADDRESS: 64672 Cook Avenue, Suite 1, Bend, OR 97703 PHONE: 541/388-0658

1. WATER RIGHT: SWALLEY IRRIGATION DISTRICT CERTIFICATE(S): 74145 PRIORITY DATE: September 1, 1899

## 2. TYPE OF CHANGE: PERMANENT CHANGE IN PLACE OF USE

#### 3. APPLICANTS(OFF):

NAME: Empire A, LLC ADDRESS: 20310 Empire Ave, Bend, OR 97703

4. LOCATION OF USE: (Off Lands) AUTHORIZED POINT OF DIVERSION:

POD #3) N 985' & W 617' from the East ¼ corner, SE/NE of Section 29, T17S, R12E, W.M. (Diversion for Swalley's canal system) POD #15) Additional district diversion: NW1/4SE1/4, Section 14, T.15S., R. 12E, W.M.; 2170 feet North and 1350 feet West from the SE Corner of Section 14.

#### LOCATION OF AUTHORIZED PLACE OF USE (Off Lands)

Township	Range	Section	1/4 1/4	Tax Lot	# of acres irrigated	Other Use
817	E12	20	NE/NE	00409	0.25	IRR

5. RECIPIENT (ON):

NAME: Swalley Irrigation District

ADDRESS: 64672 Cook Ave., Ste. 1, Bend, OR 97703

#### 6. LOCATION OF PROPOSED USE (On Lands) AUTHORIZED POINT OF DIVERSION:

POD #3) N 985' & W 617' from the East ¼ corner, SE/NE of Section 29, T17S, R12E, W.M. (Diversion for Swalley's canal system), POD #15) Additional district diversion: NW1/4SE1/4, Section 14, T.15S., R. 12E,W.M.; 2170 feet North and 1350 feet West from the SE Corner of Section 14.

Township	Range	Section	<b>%</b> %	Tax Lot	# of acres irrigated	Other Use
<b>S17</b>	E12	20	NE/NE	00409	0.25	IRR

7. EXHIBITS: Maps showing the location of the present and proposed irrigated lands (On & Off Maps)

Swailey Infgation District hereby certifies that the applicant and recipient are the deed holders of subject properties; that our files are complete with a copy of the recorded documents; that the applicant's land has been irrigated within the last five years, and that applicant and recipient hereby authorize the transfer proposed herein.

RECEIVED

DEC 08 2023

OWRD

NOTICE IS HEREBY GIVEN that this proposed change is subject to the approval of the Water Resources Department and that the Water Resources Department may reject the transfer or may require mitigation to avoid injury to other water right holders.

SWALLEY IRRIGATION DISTRICT AND APPLICANT, HEREBY SWEAR THAT THE ABOVE NOTICE FOR TRANSFER OF WATER RIGHT AND THE STATEMENTS MADE ARE TRUE AND CORRECT.

APPLICANT: William	- Bannette	8-3-2022
Authorized Signer for Emp	ire A, LLC	Date
		9/1/22
RECIPIENT/DISTRICT: Jer Camarata- Mai	nager / Similiey Irrigation District	Date
	14365 -	



Notice of District Richard Franks

**Permanent Water Right** 



Filing of this notice must occur prior to making the change and must be included in the district's permanent transfer application, which is due no later than the end of the calendar year.

# **1. APPLICANT INFORMATION**

District: Swalley Irrigation District

Contact Person: Kathy Ferguson

Phone: <u>541-388-0658</u>

Mailing Address: 64672 Cook Ave., Ste. 1\_\_\_\_\_

City: <u>Bend</u> State: <u>OR</u> Zip: <u>97703</u>

\*Fax:

\*Optional information

District Internal Notice Number (DINN): 2023-36

# 2. PROPOSED CHANGE(S) TO WATER RIGHT(S)

\*E-Mail address: kathy@swalley.com

Pursuant to ORS 540.580 and OAR Chapter 690, Division 385, the district is providing the Water Resources Department this notice of a proposed change in place of use prior to making the change. The district proposes to change the place of use for the following water rights:

CERTIFICATE NUMBER	PERMIT or TRANSFER NUMBER	DECREE (name, volume, and page)
74145	2022-01	Swalley Irrigation District – Vol. 12, page 282 and Vol. 16 at page 148
	-	And 396. Priority date is September 1, 1899
	-	

# 3. AUTHORIZED POINTS OF DIVERSION (POD) OR APPROPRIATION (POA)

The authorized point(s) of diversion (POD) or appropriation (POA) for the water rights affected by this notice are as follows:

DECREE or CERTIFICATE			LOCATION – MEASURED DISTANCES			
74145 202	2022-01	3 & 15	Swalley Main Canal - 985 ft. North & 617 ft West from the East SE			
	-		Corner on Section 14			
	-					

# RECEIVED

# DEC 08 2023

The district proposes to change the place of use of the described water rights from the authorized location listed in Table I to the location listed in Table II.

				TAE	BLE I – A	UTHO	RIZED PLA	CE OF	USE (POU)			
CERTIFICATE						L	EGAL DES	SCRIPT	ION			
DECREE or PERMIT	POD / POA #	PRIORITY DATE	USE	TWP	RNG	SEC	QQ	DLC	GOV'T LOT	TAX LOT	ACRES	USER NAME
74145	3 & 15	September 1, 1899	IRR	16	12	20	NW/SE			01105	.30	Richard Franks & Colleen Franks
						<u> </u>				TOTAL:	.30	
				TA	BLE II	- PROPO	OSED PLA	CE OF L	USE (POU)			
CERTIFICATE						L	EGAL DE	SCRIPT	ION			
DECREE or PERMIT	POD / POA #	PRIORITY DATE	USE	TWP	RNG	SEC	QQ	DLC	GOV'T LOT	TAX LOT	ACRES	USER NAME
74145	3 & 15	September 1, 1899	IRR	16	12	20	NW/SE			01105	.30	Richard Franks & Colleen Franks
							I	I		TOTAL:	.30	

RECEIVED

DEC 08 2023

OWRD

14365 -

# 5. MAPS and AUTHORIZATIONS

Enclosed is a map for the proposed change in place of use meeting the standards of OAR Chapter 690, Division 385.

The water rights affected by this notice are not subject to forfeiture for nonuse under ORS 540.610.

Each user affected by the proposed transfer has provided written authorization for the transfer and such authorization is on file with the district.

The water rights affected by this change <u>do not require</u> a Land Use Compatibility Statement because ALL of the following apply: a) a change in place of use only, b) a change that does not involve the placement or modification of structures, c) the use of water is for irrigation **only** and d) the use is located within an irrigation district or an exclusive farm use zone.

The undersigned understand and acknowledge that the proposed change in place of use is subject to the approval of the Water Resources Department. The undersigned also understand and acknowledge that if the Water Resources Department finds the change in place of use allowed by the district under this notice results in injury to an existing water right, the Department may direct the district to cease delivery of water to the proposed place of use or direct the district to mitigate the injury.

# 6. SIGNATURES

I certify that to the best of my knowledge the information contained in this Notice of District Permanent Transfer is true and accurate.

Signature of District Manager or Authorized Representative

JEN CAMPATA

Type or Print Name of District Manager or Authorized Representative

Signature of User - Richard Franks (authorized place of use)

Foraubs alleen

Signature of User - Colleen Franks (authorized place of use)

Signature of User – Richard Franks (proposed place of use)

Open tocant

Signature of User – Colleen Franks (proposed place of use)

10/13/23 Date RECEIVED DEC 08 2023

OWRD

10-12-23 Date

<u>10-12-23</u> Date

<u>10-12-23</u> Date

<u>10-12-3</u>3 Date

14365 - Mar. 2015

## NOTICE OF DISTRICT INTERNAL TRANSFER (ORS 540.580)

DISTRICT: Swalley Irrigation District ADDRESS: 64672 Cook Avenue, Suite 1, Bend, OR 97703 PHONE: 541/388-0658

1. WATER RIGHT: SWALLEY IRRIGATION DISTRICT CERTIFICATE(S): 74145 PRIORITY DATE: September 1, 1899

## 2. TYPE OF CHANGE: PERMANENT CHANGE IN PLACE OF USE

#### 3. APPLICANTS(OFF):

NAME: Richard Franks & Colleen Franks ADDRESS: 20250 Birdsong Ln, Bend, OR 97703

#### 4. LOCATION OF USE: (Off Lands) AUTHORIZED POINT OF DIVERSION:

POD #3) N 985' & W 617' from the East ¼ corner, SE/NE of Section 29, T17S, R12E, W.M. (Diversion for Swalley's canal system) POD #15) Additional district diversion: NW1/4SE1/4, Section 14, T.15S., R. 12E, W.M.; 2170 feet North and 1350 feet West from the SE Corner of Section 14.

## LOCATION OF AUTHORIZED PLACE OF USE (Off Lands)

Township	Range	Section	1/4 1/4	Tax Lot	# of acres irrigated	Other Use
S16	E12	20	NW/SE	01105	.30	IRR

# 5. RECIPIENT (ON):

#### NAME: Richard Franks & Colleen Franks ADDRESS: 20250 Birdsong Ln, Bend, OR 97703

#### LOCATION OF PROPOSED USE (On Lands) AUTHORIZED POINT OF DIVERSION: POD #3) N 985' & W 617' from the East ¼ corner, SE/NE of Section 29, T17S, R12E, W.M. (Diversion for Swalley's canal system), POD #15) Additional district diversion: NW1/4SE1/4, Section 14, T.15S., R. 12E,W.M.;

Swalley's canal system), POD #15) Additional district diversion: NW1/4SE1/4, Section 14, T.15S., R. 12E,W.M.; 2170 feet North and 1350 feet West from the SE Corner of Section 14.

Township	Range	Section	1/4 1/4	Tax Lot	# of acres irrigated	Other Use
S16	E12	20	NW/SE	01105	.30	IRR
		1				

7. EXHIBITS: Maps showing the location of the present and proposed irrigated lands (On & Off Maps)

Swalley Irrigation District hereby certifies that the applicant and recipient are the deed holders of subject properties; that our files are complete with a copy of the recorded documents; that the applicant's land has been irrigated within the last five years, and that applicant and recipient hereby authorize the transfer proposed herein.

NOTICE IS HEREBY GIVEN that this proposed change is subject to the approval of the Water Resources Department and that the Water Resources Department may reject the transfer or may require mitigation to avoid injury to other water right holders.

SWALLEY IRRIGATION DISTRICT AND APPLICANT, HEREBY SWEAR THAT THE ABOVE NOTICE FOR TRANSFER OF WATER RIGHT AND THE STATEMENTS MADE ARE TRUE AND CORRECT.

APPLICANT:		10-12-23
Richard Franks	Colleen Franks	Date
RECIPIENT/DISTRICT:	Tranks	10-12-23
Jer Camarata / Manag	er / Swalley Irrigation District	Date
200	5 10/18/23	14365 -

DEC 08 2023



Notice of District Permanent Water Right

# Transfer

Filing of this notice must occur prior to making the change and must be included in the district's permanent transfer application, which is due no later than the end of the calendar year.

# 1. APPLICANT INFORMATION

District: Swalley Irrigation District

Contact Person: Kathy Ferguson

Phone: 541-388-0658

Mailing Address: 64672 Cook Ave., Ste. 1\_\_\_\_\_

City: Bend State: OR Zip: 97703

\*Fax: \_

\*Optional information

District Internal Notice Number (DINN): 2023-37

# 2. PROPOSED CHANGE(S) TO WATER RIGHT(S)

\*E-Mail address: kathy@swalley.com

Pursuant to ORS 540.580 and OAR Chapter 690, Division 385, the district is providing the Water Resources Department this notice of a proposed change in place of use prior to making the change. The district proposes to change the place of use for the following water rights:

CERTIFICATE NUMBER	PERMIT or TRANSFER NUMBER	DECREE (name, volume, and page)
74145	2022-01	Swalley Irrigation District – Vol. 12, page 282 and Vol. 16 at page 148
	-	And 396. Priority date is September 1, 1899
	-	

# 3. AUTHORIZED POINTS OF DIVERSION (POD) OR APPROPRIATION (POA)

The authorized point(s) of diversion (POD) or appropriation (POA) for the water rights affected by this notice are as follows:

DECREE or CERTIFICATE	PERMIT or TRANSFER	POD / POA #	LOCATION – MEASURED DISTANCES
74145	2022-01	3 & 15	Swalley Main Canal - 985 ft. North & 617 ft West from the East SE
	-		Corner on Section 14
	-		

RECEIVED

DEC 08 2023

## **4. PROPOSED CHANGES TO THE WATER RIGHT**

The district proposes to change the place of use of the described water rights from the authorized location listed in Table I to the location listed in Table II.

				TAI	BLE I – A	UTHO	RIZED PLA	ACE OF	USE (POU			
CERTIFICATE						L	EGAL DE	SCRIPT	ION			
DECREE or PERMIT	POD / POA #	PRIORITY DATE	USE	тwр	RNG	SEC	QQ	DLC	GOV'T LOT	TAX LOT	ACRES	USER NAME
74145	3 &15	September 1, 1899	IRR	17	12	16	SW/SE			01800	.10	Robert Reader & Christine Reader Revocable Trust
						-						
			-		-							
					-							
						and the second sec				TOTAL:	.10	
				TA	BLE II -	- PROPO	OSED PLA	CE OF U	USE (POU)			
CERTIFICATE						I	EGAL DE	SCRIPT	ION			
DECREE or PERMIT	POD / POA #	PRIORITY DATE	USE	TWP	RNG	SEC	QQ	DLC	GOV'T LOT	TAX LOT	ACRES	USER NAME
74145	3 & 15	September 1, 1899	IRR	17	12	16	SW/SE			01800	.10	Robert Reader & Christine Reader Revocable Trust
					-							
				and the party of the second						TOTAL:	.10	and the state of t
										REC	EIVED	
											0 8 2023	

OWRD

## 5. MAPS and AUTHORIZATIONS

- Enclosed is a map for the proposed change in place of use meeting the standards of OAR Chapter 690, Division 385.
- The water rights affected by this notice are not subject to forfeiture for nonuse under ORS 540.610.
- Each user affected by the proposed transfer has provided written authorization for the transfer and such authorization is on file with the district.
- The water rights affected by this change <u>do not require</u> a Land Use Compatibility Statement because ALL of the following apply: a) a change in place of use only, b) a change that does not involve the placement or modification of structures, c) the use of water is for irrigation **only** and d) the use is located within an irrigation district or an exclusive farm use zone.
- The undersigned understand and acknowledge that the proposed change in place of use is subject to the approval of the Water Resources Department. The undersigned also understand and acknowledge that if the Water Resources Department finds the change in place of use allowed by the district under this notice results in injury to an existing water right, the Department may direct the district to cease delivery of water to the proposed place of use or direct the district to mitigate the injury.

## 6. SIGNATURES

I certify that to the best of my knowledge the information contained in this Notice of District Permanent Transfer is true and accurate.

Signature of District Manager or Authorized Representative

JER CHMAN

Type or Print Name of District Manager or Authorized Representative

Signature of User - Robert Reader

(authorized place of use)

Signature of User - Christine Reader (authorized place of use)

Signature of User - Robert Reader (proposed place of use)

Signature of User – Christine Reader (proposed place of use)

10/18/23

RECEIVED

DEC 08 2023

OWRD

10-16-2023 Date

 $\frac{16 - 2023}{\text{Date}}$ 

-'<u>3-202</u> Date

<u>'0-,0-2023</u> Date

#### NOTICE OF DISTRICT INTERNAL TRANSFER (ORS 540.580)

	ey Irrigation District Cook Avenue, Suite 1, Bend, OR 97703	PHONE: 541/388-0658	
1. WATER RIGHT:	SWALLEY IRRIGATION DISTRICT CERTIFICATE(S): 74145 PRIORITY DATE	September 1, 1899	RECEIVED
2. TYPE OF CHANG	E: PERMANENT CHANGE IN PLACE OF U	SE	DEC 08 2023
3. APPLICANTS(OF	F): Pohert Pooder & Christine Pooder Poussehle	Truch	OWRD

#### NAME: Robert Reader & Christine Reader Revocable Trust ADDRESS: 20630 Whitewing Ct, Bend, OR 97701

#### 4. LOCATION OF USE: (Off Lands) AUTHORIZED POINT OF DIVERSION:

POD #3) N 985' & W 617' from the East ¼ corner, SE/NE of Section 29, T17S, R12E, W.M. (Diversion for Swalley's canal system) POD #15) Additional district diversion: NW1/4SE1/4, Section 14, T.15S., R. 12E, W.M.; 2170 feet North and 1350 feet West from the SE Corner of Section 14.

#### LOCATION OF AUTHORIZED PLACE OF USE (Off Lands)

Township	Range	Section	1/4 1/4	Tax Lot	# of acres irrigated	Other Use
S17	E12	16	SW/SE	01800	.10	IRR

#### 5. RECIPIENT (ON):

NAME: Robert Reader & Christine Reader Revocable Trust ADDRESS: 20630 Whitewing Ct, Bend, OR 97701

#### 6. LOCATION OF PROPOSED USE (On Lands) AUTHORIZED POINT OF DIVERSION:

POD #3) N 985' & W 617' from the East ¼ corner, SE/NE of Section 29, T17S, R12E, W.M. (Diversion for Swalley's canal system), POD #15) Additional district diversion: NW1/4SE1/4, Section 14, T.15S., R. 12E,W.M.; 2170 feet North and 1350 feet West from the SE Corner of Section 14.

Township	Range	Section	1/4 1/4	Tax Lot	# of acres irrigated	Other Use
S17	E12	16	SW/SE	01800	.10	IRR
The second se						

7. EXHIBITS: Maps showing the location of the present and proposed irrigated lands (On & Off Maps)

Swalley Irrigation District hereby certifies that the applicant and recipient are the deed holders of subject properties; that our files are complete with a copy of the recorded documents; that the applicant's land has been irrigated within the last five years, and that applicant and recipient hereby authorize the transfer proposed herein.

NOTICE IS HEREBY GIVEN that this proposed change is subject to the approval of the Water Resources Department and that the Water Resources Department may reject the transfer or may require mitigation to avoid injury to other water right holders.

SWALLEY IRRIGATION DISTRICT AND APPLICANT, HEREBY SWEAR THAT THE ABOVE NOTICE FOR TRANSFER OF WATER RIGHT AND THE STATEMENTS MADE ARE TRUE AND CORRECT.

APPLICANT Date Robert Reade RECIPIENT/DISTRICT:

Jer Camarata / Manager / Swalley Irrigation District



Oregon Water Resources Department 725 Summer Street NE, Suite A Salem, Oregon 97301-1266 (503) 986-0900 www.wrd.state.or.us Notice of District Brodie Meyer

**Permanent Water Right** 



Filing of this notice must occur prior to making the change and must be included in the district's permanent transfer application, which is due no later than the end of the calendar year.

## **1. APPLICANT INFORMATION**

 Contact Person: Kathy Ferguson
 Phone: 541-388-0658

 Mailing Address: 64672 Cook Ave., Ste. 1\_\_\_\_
 City: Bend
 State: OR
 Zip: 97703

 \*Fax: \_\_\_\_\_\_\*Pax: \_\_\_\_\_\_\_\_
 \*E-Mail address: kathy@swalley.com

District Internal Notice Number (DINN): 2023-38

**District:** Swalley Irrigation District

## 2. PROPOSED CHANGE(S) TO WATER RIGHT(S)

Pursuant to ORS 540.580 and OAR Chapter 690, Division 385, the district is providing the Water Resources Department this notice of a proposed change in place of use prior to making the change. The district proposes to change the place of use for the following water rights:

CERTIFICATE NUMBER	PERMIT or TRANSFER NUMBER	DECREE (name, volume, and page)
74145	2022-01	Swalley Irrigation District – Vol. 12, page 282 and Vol. 16 at page 148
	-	And 396. Priority date is September 1, 1899
	-	

## **3. AUTHORIZED POINTS OF DIVERSION (POD) OR APPROPRIATION (POA)**

The authorized point(s) of diversion (POD) or appropriation (POA) for the water rights affected by this notice are as follows:

DECREE or CERTIFICATE	PERMIT or TRANSFER	POD / POA #	LOCATION – MEASURED DISTANCES
74145	2022-01	3 & 15	Swalley Main Canal - 985 ft. North & 617 ft West from the East SE
	-	1	Corner on Section 14
	-		

RECEIVED

DEC 08 2023

OWRD

Notice of District Permanent Transfer Form

## 4. PROPOSED CHANGES TO THE WATER RIGHT

The district proposes to change the place of use of the described water rights from the authorized location listed in Table I to the location listed in Table II.

		n i go o roman anna Calmanaga ga anna anna anna	and the state	TAE	BLE I – A	UTHO	RIZED PLA	CE OF	USE (POU)			
CERTIFICATE						L	EGAL DES	SCRIPT	ION			
DECREE or PERMIT	POD / POA #	PRIORITY DATE	USE	TWP	RNG	SEC	QQ	DLC	GOV'T LOT	TAX LOT	ACRES	USER NAME
74145	3 &15	September 1, 1899	IRR	16	12	20	SW/NE			00400	.54	Brodie Meyer
CERTIFICATE DECREE or	POD /	PRIORITY		TA	BLE II -		DSED PLA			TOTAL:	.54	
PERMIT	POD/ POA#	DATE	USE	TWP	RNG	SEC	QQ	DLC	LOT	TAX LOT	ACRES	USER NAME
74145	3 & 15	September 1, 1899	IRR	16	12	20	SW/NE			00400 	.54	Brodie Meyer
							and the second			TOTAL.		

RECEIVED

DEC 08 2023

OWRD

## 5. MAPS and AUTHORIZATIONS

Enclosed is a map for the proposed change in place of use meeting the standards of OAR Chapter 690, Division 385.

The water rights affected by this notice are not subject to forfeiture for nonuse under ORS 540.610.

Each user affected by the proposed transfer has provided written authorization for the transfer and such authorization is on file with the district.

The water rights affected by this change do not require a Land Use Compatibility Statement because ALL of the following apply: a) a change in place of use only, b) a change that does not involve the placement or modification of structures, c) the use of water is for irrigation only and d) the use is located within an irrigation district or an exclusive farm use zone.

The undersigned understand and acknowledge that the proposed change in place of use is subject to the approval of the Water Resources Department. The undersigned also understand and acknowledge that if the Water Resources Department finds the change in place of use allowed by the district under this notice results in injury to an existing water right, the Department may direct the district to cease delivery of water to the proposed place of use or direct the district to mitigate the injury.

## **6. SIGNATURES**

I certify that to the best of my knowledge the information contained in this Notice of District Permanent Transfer is true and accurate.

Signatúre of District Manager or Authorized Representative

JER CAMMANA

Type or Print Name of District Manager or Authorized Representative

Signature of User - Brodie Meyer (authorized place of use)

Signature	of	User	-
(authorized)	Blace	e of use	)

Signature of User – Brodie Meyer

(proposed place of use)

Signature of User -(proposed place of use)

0/18

RECEIVED DEC 08 2023

OWRD

Date

Date

Notice of District Permanent Transfer Form

14365 -

Mar. 2015

#### NOTICE OF DISTRICT INTERNAL TRANSFER (ORS 540.580)

DISTRICT:Swalley Irrigation DistrictADDRESS:64672 Cook Avenue, Suite 1, Bend, OR 97703PHONE: 541/388-0658

1. WATER RIGHT: SWALLEY IRRIGATION DISTRICT CERTIFICATE(S): 74145 PRIORITY DATE: September 1, 1899

#### 2. TYPE OF CHANGE: PERMANENT CHANGE IN PLACE OF USE

#### 3. APPLICANTS(OFF):

NAME: Brodie Meyer ADDRESS: 65456 Swalley Rd, Bend, OR 97703

#### 4. LOCATION OF USE: (Off Lands) AUTHORIZED POINT OF DIVERSION:

POD #3) N 985' & W 617' from the East ¼ corner, SE/NE of Section 29, T17S, R12E, W.M. (Diversion for Swalley's canal system) POD #15) Additional district diversion: NW1/4SE1/4, Section 14, T.15S., R. 12E, W.M.; 2170 feet North and 1350 feet West from the SE Corner of Section 14.

#### LOCATION OF AUTHORIZED PLACE OF USE (Off Lands)

Other Use	# of acres irrigated	Tax Lot	1/4 1/4	Section	Range	Township
IRR	.54	00400	SW/NE	20	E12	S16
				++		

#### 5. RECIPIENT (ON):

NAME: Brodie Meyer ADDRESS: 65456 Swalley Rd, Bend, OR 97703

## 6. LOCATION OF PROPOSED USE (On Lands) AUTHORIZED POINT OF DIVERSION:

POD #3) N 985' & W 617' from the East ¼ corner, SE/NE of Section 29, T17S, R12E, W.M. (Diversion for Swalley's canal system), POD #15) Additional district diversion: NW1/4SE1/4, Section 14, T.15S., R. 12E,W.M.; 2170 feet North and 1350 feet West from the SE Corner of Section 14.

Township	Range	Section	1/4 1/4	Tax Lot	# of acres irrigated	Other Use
S16	E12	20	SW/NE	00400	.54	IRR
		1				

7. EXHIBITS: Maps showing the location of the present and proposed irrigated lands (On & Off Maps)

Swalley Irrigation District hereby certifies that the applicant and recipient are the deed holders of subject properties; that our files are complete with a copy of the recorded documents; that the applicant's land has been irrigated within the last five years, and that applicant and recipient hereby authorize the transfer proposed herein.

NOTICE IS HEREBY GIVEN that this proposed change is subject to the approval of the Water Resources Department and that the Water Resources Department may reject the transfer or may require mitigation to avoid injury to other water right holders.

SWALLEY IRRIGATION DISTRICT AND APPLICANT, HEREBY SWEAR THAT THE TRANSFER OF WATER RIGHT AND THE STATEMENTS MADE ARE TRUE AND C		DEC 08 2023
APPLICANT:	10/11/23	ÓWRD
Brodie Meyer	Date	
RECIPIENT/DISTRICT:	10/13/2	3
Jer Camarata / Manager Lowalley Irrigation District	Date	



Oregon Water Resources Department 725 Summer Street NE, Suite A Salem, Oregon 97301-1266 (503) 986-0900 www.wrd.state.or.us Notice of District Permanent Water Right



Filing of this notice must occur prior to making the change and must be included in the district's permanent transfer application, which is due no later than the end of the calendar year.

## **1. APPLICANT INFORMATION**

District: Swalley Irrigation District

Contact Person: Kathy Ferguson

Phone: 541-388-0658

Mailing Address: 64672 Cook Ave., Ste. 1\_\_\_\_\_

City: Bend State: OR Zip: 97703

\*Fax:

\*Optional information

District Internal Notice Number (DINN): 2023-39

## 2. PROPOSED CHANGE(S) TO WATER RIGHT(S)

\*E-Mail address: kathy@swalley.com

Pursuant to ORS 540.580 and OAR Chapter 690, Division 385, the district is providing the Water Resources Department this notice of a proposed change in place of use prior to making the change. The district proposes to change the place of use for the following water rights:

CERTIFICATE NUMBER	PERMIT or TRANSFER NUMBER	DECREE (name, volume, and page)
74145	2022-01	Swalley Irrigation District – Vol. 12, page 282 and Vol. 16 at page 148
	-	And 396. Priority date is September 1, 1899
	-	

## 3. AUTHORIZED POINTS OF DIVERSION (POD) OR APPROPRIATION (POA)

The authorized point(s) of diversion (POD) or appropriation (POA) for the water rights affected by this notice are as follows:

DECREE or CERTIFICATE	PERMIT or TRANSFER	POD / POA #	LOCATION – MEASURED DISTANCES
74145	2022-01	3 & 15	Swalley Main Canal - 985 ft. North & 617 ft West from the East SE
	-		Corner on Section 14

RECEIVED

DEC 08 2023

OWRD

14365

## 4. PROPOSED CHANGES TO THE WATER RIGHT

The district proposes to change the place of use of the described water rights from the authorized location listed in Table I to the location listed in Table II.

				TAI	BLE I – A	UTHO	RIZED PLA	<b>CE OF</b>	USE (POU)			
CERTIFICATE						L	EGAL DE	SCRIPT	ION			
DECREE or PERMIT	<b>POD /</b> <b>POA #</b>	PRIORITY DATE	USE	TWP	RNG	SEC	QQ	DLC	GOV'T LOT	TAX LOT	ACRES	USER NAME
74145	3 &15	September 1, 1899	IRR	17	12	08	SW/NE			03700	.12	Thomas Hanna & Vicky Hanna
CERTIFICATE				TA	ABLE II -		DSED PLA			TOTAL:	.12	
DECREE or PERMIT	POD / POA #	PRIORITY DATE	USE	TWP	RNG	SEC	QQ	DLC	GOV'T LOT	TAX LOT	ACRES	USER NAME
74145	3 & 15	September 1, 1899	IRR	17	12	08	SW/NE			03700	.12	Thomas Hanna & Vicky Hanna
										TOTAL:	.12	

RECEIVED

DEC 08 2023

OWRD

## 5. MAPS and AUTHORIZATIONS

] Enclosed is a map for the proposed change in place of use meeting the standards of OAR Chapter 690, Division 385.

The water rights affected by this notice are not subject to forfeiture for nonuse under ORS 540.610.

Each user affected by the proposed transfer has provided written authorization for the transfer and such authorization is on file with the district.

The water rights affected by this change <u>do not require</u> a Land Use Compatibility Statement because ALL of the following apply: a) a change in place of use only, b) a change that does not involve the placement or modification of structures, c) the use of water is for irrigation **only** and d) the use is located within an irrigation district or an exclusive farm use zone.

The undersigned understand and acknowledge that the proposed change in place of use is subject to the approval of the Water Resources Department. The undersigned also understand and acknowledge that if the Water Resources Department finds the change in place of use allowed by the district under this notice results in injury to an existing water right, the Department may direct the district to cease delivery of water to the proposed place of use or direct the district to mitigate the injury.

## 6. SIGNATURES

I certify that to the best of my knowledge the information contained in this Notice of District Permanent Transfer is true and accurate.

Signature of District Manager or Authorized Representative

EN CAMMANA

Type or Print Name of District Manager or Authorized Representative

ala km

Signature of User - Thomas Hanna (authorized place of use)

Signature of User - Vicky Hanna (authorized place of use)

I a likeli

Signature of User - Thomas Hanna (proposed place of use)

Signature of User + Vicky Hanna (proposed place of use)

RECEIVED

DEC 08 2023

OWRD

Date

Date

14365 -

#### NOTICE OF DISTRICT INTERNAL TRANSFER (ORS 540,580)

DISTRICT: **Swalley Irrigation District** 64672 Cook Avenue, Suite 1, Bend, OR 97703 ADDRESS: PHONE: 541/388-0658

1. WATER RIGHT: SWALLEY IRRIGATION DISTRICT CERTIFICATE(S): 74145 PRIORITY DATE: September 1, 1899

#### 2. TYPE OF CHANGE: PERMANENT CHANGE IN PLACE OF USE

#### 3. APPLICANTS(OFF):

NAME: Thomas Hanna & Vicky Hanna ADDRESS: 63839 Scenic Dr, Bend, OR 97703

#### 4. LOCATION OF USE: (Off Lands) AUTHORIZED POINT OF DIVERSION:

POD #3) N 985' & W 617' from the East 1/4 corner, SE/NE of Section 29, T17S, R12E, W.M. (Diversion for Swalley's canal system) POD #15) Additional district diversion: NW1/4SE1/4, Section 14, T.15S., R. 12E, W.M.: 2170 feet North and 1350 feet West from the SE Corner of Section 14.

#### LOCATION OF AUTHORIZED PLACE OF USE (Off Lands)

Township	Range	Section	1/4 1/4	Tax Lot	# of acres irrigated	Other Use
S17	E12	08	SW/NE	03700	.12	IRR

#### 5. RECIPIENT (ON):

#### NAME: **Thomas Hanna & Vicky Hanna** 63839 Scenic Dr. Bend, OR 97703 ADDRESS:

#### 6. LOCATION OF PROPOSED USE (On Lands) AUTHORIZED POINT OF DIVERSION:

POD #3) N 985' & W 617' from the East ¼ corner, SE/NE of Section 29, T17S, R12E, W.M. (Diversion for Swalley's canal system), POD #15) Additional district diversion: NW1/4SE1/4, Section 14, T.15S., R. 12E,W.M.; 2170 feet North and 1350 feet West from the SE Corner of Section 14.

Township	Range	Section	1/4 1/4	Tax Lot	# of acres irrigated	Other Use
S17	E12	08	SW/NE	03700	.12	IRR
						0

7. EXHIBITS: Maps showing the location of the present and proposed irrigated lands (On & Off Maps)

Swalley Irrigation District hereby certifies that the applicant and recipient are the deed holders of subject properties; that our files are complete with a copy of the recorded documents: that the applicant's land has been impated within the last five years, and that applicant and recipient hereby authorize the transfer proposed herein.

NOTICE IS HEREBY GIVEN that this proposed change is subject to the approval of the Water Resources Department and that the Water Resources Department may reject the transfer or may require mitigation to avoid injury to other water right holders.

SWALLEY IRRIGATION DISTRICT AND APPLICANT, HEREBY SWEAR THAT THE ABOVE NOTICE FOR TRANSFER OF WATER RIGHT AND THE STATEMENTS MADE ARE TRUE AND CORRECT.

APPLICANT:	. Imm	Mick llop	OWRD
The	omas Hanna	Vicky Hanna	Date
RECIPIENT/DISTRIC			10/10/23
	Jer Camarata / Manar	per / Swalley Irrigation District	Date

Jer Camarata / Manager / Swalley Irrigation District

14365 -

RECEIVED

DEC 08 2023



Oregon Water Resources Department 725 Summer Street NE, Suite A Salem, Oregon 97301-1266 (503) 986-0900 www.wrd.state.or.us Notice of District Deloves Permanent Water Right



Filing of this notice must occur prior to making the change and must be included in the district's permanent transfer application, which is due no later than the end of the calendar year.

## **1. APPLICANT INFORMATION**

District: Swalley Irrigation District

Contact Person: Kathy Ferguson

Phone: 541-388-0658

Mailing Address: 64672 Cook Ave., Ste. 1\_\_\_\_\_

City: Bend State: OR Zip: 97703

\*Fax:

\*Optional information

District Internal Notice Number (DINN): 2023-40

## 2. PROPOSED CHANGE(S) TO WATER RIGHT(S)

\*E-Mail address: kathy@swalley.com

Pursuant to ORS 540.580 and OAR Chapter 690, Division 385, the district is providing the Water Resources Department this notice of a proposed change in place of use prior to making the change. The district proposes to change the place of use for the following water rights:

CERTIFICATE PERMIT or NUMBER TRANSFER NUME		DECREE (name, volume, and page)
74145	2022-01	Swalley Irrigation District - Vol. 12, page 282 and Vol. 16 at page 148
	-	And 396. Priority date is September 1, 1899
	-	

## 3. AUTHORIZED POINTS OF DIVERSION (POD) OR APPROPRIATION (POA)

The authorized point(s) of diversion (POD) or appropriation (POA) for the water rights affected by this notice are as follows:

DECREE or CERTIFICATE	PERMIT or TRANSFER	POD / POA #	LOCATION – MEASURED DISTANCES
74145	2022-01	3 & 15	Swalley Main Canal - 985 ft. North & 617 ft West from the East SE
	-		Corner on Section 14
	-		

RECEIVED

DEC 08 2023

OWRD

## 4. PROPOSED CHANGES TO THE WATER RIGHT

The district proposes to change the place of use of the described water rights from the authorized location listed in Table I to the location listed in Table II.

				TAI	BLE I - A	UTHOR	RIZED PLA	CE OF	USE (POU	0		
CERTIFICATE	Provide provide and a second second					L	EGAL DES	SCRIPTI	ION			
DECREE or PERMIT	POD / POA #	PRIORITY DATE	USE	TWP	RNG	SEC	QQ	DLC	GOV'T LOT	TAXLOT	ACRES	USER NAME
74145	3 & 15	September 1, 1899	IRR	17	12	05	SW/SW			00900	.17	Delmar & Delores Kennel Joint Trust
	-											
										TOTAL:	.17	
				TA	BLE II -	- PROPO	OSED PLA	CE OF U	ISE (POU)			
CERTIFICATE						I	EGAL DE	SCRIPT	ION			-
DECREE or PERMIT	POD / POA #	PRIORITY DATE	USE	TWP	RNG	SEC	QQ	DLC	GOV'T LOT	TAXLOT	ACRES	USER NAME
74145	3 & 15	September 1, 1899	IRR	17	12	05	SW/SW			00900	.17	Delmar & Delores Kennel Joint Trust
		- Action								TOTAL:	.17	
										RECEIVED	F	RECEIVED
										DEC 08 2023		DEC 08 2023
Notice of District Pe	ermanent T	ransfer Form	14:	365	_	Pa	age 2 of 3			OWRD		Mar. 2015

## 5. MAPS and AUTHORIZATIONS

- Enclosed is a map for the proposed change in place of use meeting the standards of OAR Chapter 690, Division 385.
- The water rights affected by this notice are not subject to forfeiture for nonuse under ORS 540.610.

Each user affected by the proposed transfer has provided written authorization for the transfer and such authorization is on file with the district.

The water rights affected by this change <u>do not require</u> a Land Use Compatibility Statement because ALL of the following apply: a) a change in place of use only, b) a change that does not involve the placement or modification of structures, c) the use of water is for irrigation **only** and d) the use is located within an irrigation district or an exclusive farm use zone.

The undersigned understand and acknowledge that the proposed change in place of use is subject to the approval of the Water Resources Department. The undersigned also understand and acknowledge that if the Water Resources Department finds the change in place of use allowed by the district under this notice results in injury to an existing water right, the Department may direct the district to cease delivery of water to the proposed place of use or direct the district to mitigate the injury.

## 6. SIGNATURES

I certify that to the best of my knowledge the information contained in this Notice of District Permanent Transfer is true and accurate.

Signature of District Manager or Authorized Representative

 $\frac{\int F_{\text{Type or Print Name of District Manager}}{Type or Print Name of District Manager}$ 

Type or Print Name of District Manager or Authorized Representative

Johnes Kennel

Signature of User - Delmar & Delores Kennel Joint Trust – Delores Kennel (authorized place of use)

Signature of User - (authorized place of use)

Dolmens Kenne

Signature of User – Delmar & Delores Kennel Joint Trust – Delores Kennel (proposed place of use)

Signature of User – (proposed place of use)

10/18/23

RECEIVED

DEC 08 2023

OWRD

Date

Date

10/13/23 Date

Date

14365 - <sub>Ma</sub>

Mar. 2015

#### NOTICE OF DISTRICT INTERNAL TRANSFER (ORS 540.580)

DISTRICT: Swalley Irrigation District ADDRESS: 64672 Cook Avenue, Suite 1, Bend, OR 97703 PHONE: 541/388-0658

1. WATER RIGHT: SWALLEY IRRIGATION DISTRICT CERTIFICATE(S): 74145 PRIORITY DATE: September 1, 1899

#### 2. TYPE OF CHANGE: PERMANENT CHANGE IN PLACE OF USE

#### 3. APPLICANTS(OFF):

NAME: Delmar & Delores Kennel Joint Trust ADDRESS: 64050 Hwy 20, Bend, OR 97703

#### 4. LOCATION OF USE: (Off Lands) AUTHORIZED POINT OF DIVERSION:

POD #3) N 985' & W 617' from the East ¼ corner, SE/NE of Section 29, T17S, R12E, W.M. (Diversion for Swalley's canal system) POD #15) Additional district diversion: NW1/4SE1/4, Section 14, T.15S., R. 12E, W.M.; 2170 feet North and 1350 feet West from the SE Corner of Section 14.

#### LOCATION OF AUTHORIZED PLACE OF USE (Off Lands)

Township	Range	Section	1/4 1/4	Tax Lot	# of acres irrigated	Other Use
S17	E12	05	SW/SW	00900	.17	IRR
	74 - 14					

RECEIVED

#### 5. RECIPIENT (ON):

NAME: Delmar & Delores Kennel Joint Trust ADDRESS: 64050 Hwy 20 Bend, OR 97703 DEC 08 2023

OWRD

#### LOCATION OF PROPOSED USE (On Lands) AUTHORIZED POINT OF DIVERSION: POD #3) N 985' & W 617' from the East ¼ corner, SE/NE of Section 29, T17S, R12E, W.M. (Diversion for Swalley's canal system), POD #15) Additional district diversion: NW1/4SE1/4, Section 14, T.15S., R. 12E,W.M.; 2170 feet North and 1350 feet West from the SE Corner of Section 14.

Township	Range	Section	1/4 1/4	Tax Lot	# of acres irrigated	Other Use
S17	E12	05	SW/SW	00900	.17	IRR

7. EXHIBITS: Maps showing the location of the present and proposed irrigated lands (On & Off Maps)

Swalley Irrigation District hereby certifies that the applicant and recipient are the deed holders of subject properties; that our files are complete with a copy of the recorded documents; that the applicant's land has been irrigated within the last five years, and that applicant and recipient hereby authorize the transfer proposed herein.

NOTICE IS HEREBY GIVEN that this proposed change is subject to the approval of the Water Resources Department and that the Water Resources Department may reject the transfer or may require mitigation to avoid injury to other water right holders.

SWALLEY IRRIGATION DISTRICT AND APPLICANT, HEREBY SWEAR THAT THE ABOVE NOTICE FOR TRANSFER OF WATER RIGHT AND THE STATEMENTS MADE ARE TRUE AND CORRECT.

APPLICANT: Dolmes Kennel	10 13/23
Delmar & Delores Kennel Joint Trust – Delores Kennel	Date
RECIPIENT/DISTRICT:	10/18/23
Jer Camarata / Manager / Swalley Irrigation District	/ Date



Oregon Water Resources Department 725 Summer Street NE, Suite A Salem, Oregon 97301-1266 (503) 986-0900 www.wrd.state.or.us Notice of District Permanent Water Right



Filing of this notice must occur prior to making the change and must be included in the district's permanent transfer application, which is due no later than the end of the calendar year.

## **1. APPLICANT INFORMATION**

	Phone: <u>541-388-0658</u>	
Ste. 1		
Zip: <u>97703</u>		RECEIVED
*E-Mail address:	kathy@swalley.com	DEC 08 2023
	Ste. 1 Zip: <u>97703</u>	

District Internal Notice Number (DINN): 2023-41

## 2. PROPOSED CHANGE(S) TO WATER RIGHT(S)

Pursuant to ORS 540.580 and OAR Chapter 690, Division 385, the district is providing the Water Resources Department this notice of a proposed change in place of use prior to making the change. The district proposes to change the place of use for the following water rights:

CERTIFICATE NUMBER	PERMIT or TRANSFER NUMBER	DECREE (name, volume, and page)
74145	2022-01	Swalley Irrigation District – Vol. 12, page 282 and Vol. 16 at page 148
	-	And 396. Priority date is September 1, 1899
	-	

## 3. AUTHORIZED POINTS OF DIVERSION (POD) OR APPROPRIATION (POA)

The authorized point(s) of diversion (POD) or appropriation (POA) for the water rights affected by this notice are as follows:

DECREE or CERTIFICATE	PERMIT or TRANSFER	POD / POA #	LOCATION - MEASURED DISTANCES
74145	2022-01	3 & 15	Swalley Main Canal - 985 ft. North & 617 ft West from the East SE
	-		Corner on Section 14
	-		

## 4. PROPOSED CHANGES TO THE WATER RIGHT

The district proposes to change the place of use of the described water rights from the authorized location listed in Table I to the location listed in Table II.

				TAI	BLE I – A	AUTHOI	RIZED PLA	<b>CEOF</b>	USE (POU)			
CERTIFICATE						L	EGAL DES	SCRIPT	ION			
DECREE or PERMIT	POD / POA #	PRIORITY DATE	USE	TWP	RNG	SEC	QQ	DLC	GOV'T LOT	TAXLOT	ACRES	USER NAME
74145	3 & 15	September 1, 1899	IRR	16	12	21	NE/NW			00203	.95	Dry Fly Trust – Marco & Mallory Ugas - Trustee
										TOTAL:	.95	
				TA	BLEII	- PROPO	DSED PLA	CE OF U	ISE (POU)			
CERTIFICATE						I	EGAL DE	SCRIPT	ION			
DECREE or PERMIT	POD / POA #	PRIORITY DATE	USE	TWP	RNG	SEC	QQ	DLC	GOV'T LOT	TAX LOT	ACRES	USER NAME
74145	3 & 15	September 1, 1899	IRR	16	12	21	NE/NW			00203	.95	Dry Fly Trust – Marco & Mallory Ugas - Trustee
										TOTAL:	.95	
		······································										
											RECEI	/ED

- Page 2 of 3

## 5. MAPS and AUTHORIZATIONS

Enclosed is a map for the proposed change in place of use meeting the standards of OAR Chapter 690, Division 385.

The water rights affected by this notice are not subject to forfeiture for nonuse under ORS 540.610.

Each user affected by the proposed transfer has provided written authorization for the transfer and such authorization is on file with the district.

The water rights affected by this change <u>do not require</u> a Land Use Compatibility Statement because ALL of the following apply: a) a change in place of use only, b) a change that does not involve the placement or modification of structures, c) the use of water is for irrigation only and d) the use is located within an irrigation district or an exclusive farm use zone.

The undersigned understand and acknowledge that the proposed change in place of use is subject to the approval of the Water Resources Department. The undersigned also understand and acknowledge that if the Water Resources Department finds the change in place of use allowed by the district under this notice results in injury to an existing water right, the Department may direct the district to cease delivery of water to the proposed place of use or direct the district to mitigate the injury.

## 6. SIGNATURES

I certify that to the best of my knowledge the information contained in this Notice of District Permanent Transfer is true and accurate.

22

Signature of District Manager or Authorized Representative

Jan Committee

Type or Print Name of District Manager or Authorized Representative

Signature of User - Dry Fly Trust - Marco & Mallory Ugas - Trustee (authorized place of use)

Signature of User - Dry fily Trust - Marco & Mallory Ugas - Trustee (authorized place of use)

Signature of User – Dry Fly Trust – Marco & Mallory Ugas - Trustee (proposed place of use)

Signature of User – Dry Fly Trust – Marco & Mallory Ugas - Trustee (proposed place of use)

10/18/23

RECEIVED DEC 08 2023

OWRD

#### NOTICE OF DISTRICT INTERNAL TRANSFER (ORS 540.580)

DISTRICT:Swalley Irrigation DistrictADDRESS:64672 Cook Avenue, Suite 1, Bend, OR 97703PHONE: 541/388-0658

1. WATER RIGHT: SWALLEY IRRIGATION DISTRICT CERTIFICATE(S): 74145 PRIORITY DATE: September 1, 1899

#### 2. TYPE OF CHANGE: PERMANENT CHANGE IN PLACE OF USE

#### 3. APPLICANTS(OFF):

NAME: Dry Fly Trust – Marco & Mallory Ugas - Trustee ADDRESS: 20470 Swalley Rd, Bend, OR 97703

#### 4. LOCATION OF USE: (Off Lands) AUTHORIZED POINT OF DIVERSION:

POD #3) N 985' & W 617' from the East ¼ corner, SE/NE of Section 29, T17S, R12E, W.M. (Diversion for Swalley's canal system) POD #15) Additional district diversion: NW1/4SE1/4, Section 14, T.15S., R. 12E, W.M.; 2170 feet North and 1350 feet West from the SE Corner of Section 14.

#### LOCATION OF AUTHORIZED PLACE OF USE (Off Lands)

Township	Range	Section	1/4 1/4	Tax Lot	# of acres irrigated	Other Use
S16	E12	21	NE/NW	00203	.95	IRR

## RECEIVED

5. RECIPIENT (ON):

NAME: Dry Fly Trust – Marco & Mallory Ugas - Trustee ADDRESS: 20470 Swalley Rd, Bend, OR 97703

OWRD

DEC 08 2023

 LOCATION OF PROPOSED USE (On Lands) AUTHORIZED POINT OF DIVERSION: POD #3) N 985' & W 617' from the East ¼ corner, SE/NE of Section 29, T17S, R12E, W.M. (Diversion for Swalley's canal system), POD #15) Additional district diversion: NW1/4SE1/4, Section 14, T.15S., R. 12E,W.M.; 2170 feet North and 1350 feet West from the SE Corner of Section 14.

Township	Range	Section	1/4 1/4	Tax Lot	# of acres irrigated	Other Use
S16	E12	21	NE/NW	00203	.95	IRR
						- 10 - 10 - 10 - 10 - 10 - 10 - 10 - 10
			and the second second			

7. EXHIBITS: Maps showing the location of the present and proposed irrigated lands (On & Off Maps)

Swalley Irrigation District hereby certifies that the applicant and recipient are the deed holders of subject properties; that our files are complete with a copy of the recorded documents; that the applicant's land has been irrigated within the last five years, and that applicant and recipient hereby authorize the transfer proposed herein.

NOTICE IS HEREBY GIVEN that this proposed change is subject to the approval of the Water Resources Department and that the Water Resources Department may reject the transfer or may require mitigation to avoid injury to other water right holders.

SWALLEY IRRIGATION DISTRICT AND APPLICANT, HEREBY SWEAR THAT THE ABOVE NOTICE FOR TRANSFER OF WATER RIGHT AND THE STATEMENTS MADE ARE TRUE AND CORRECT.

APPLICANT:	porphance last	10/18/23
Dry Fly Trust – Marco Ugas	Mallory Ugas	Date
RECIPIENT/DISTRICT:		10/18/23
Jer Camarata / Manager / Swa	alley Irrigation District	'Date

Jer<sub>c</sub>Camarata / Manager / Swalley Irrigation District **14365** -

#### NOTICE OF DISTRICT INTERNAL TRANSFER (ORS 540.580)

#### DISTRICT: Swalley Irrigation District ADDRESS: 64672 Cook Avenue, Suite 1, Bend, OR 97703 PHONE: 541/388-0658

1. WATER RIGHT: SWALLEY IRRIGATION DISTRICT CERTIFICATE(S): 74145 PRIORITY DATE: September 1, 1899

#### 2. TYPE OF CHANGE: PERMANENT CHANGE IN PLACE OF USE

#### 3. APPLICANTS(OFF):

NAME: Jacob Hartley & Jacqueline Smith ADDRESS: 65175 Swalley Rd, Bend, OR 97703

#### 4. LOCATION OF USE: (Off Lands) AUTHORIZED POINT OF DIVERSION:

POD #3) N 985' & W 617' from the East ¼ corner, SE/NE of Section 29, T17S, R12E, W.M. (Diversion for Swalley's canal system) POD #15) Additional district diversion: NW1/4SE1/4, Section 14, T.15S., R. 12E, W.M.; 2170 feet North and 1350 feet West from the SE Corner of Section 14.

#### LOCATION OF AUTHORIZED PLACE OF USE (Off Lands)

Township	Range	Section	1/4 1/4	Tax Lot	# of acres irrigated	Other Use
S16	E12	29	NE/NW	00200	.35	IRR

#### 5. RECIPIENT (ON):

NAME: Jacob Hartley & Jacqueline Smith ADDRESS: 65175 Swalley Rd, Bend, OR 97703

#### 6. LOCATION OF PROPOSED USE (On Lands) AUTHORIZED POINT OF DIVERSION:

POD #3) N 985' & W 617' from the East ¼ corner, SE/NE of Section 29, T17S, R12E, W.M. (Diversion for Swalley's canal system), POD #15) Additional district diversion: NW1/4SE1/4, Section 14, T.15S., R. 12E,W.M.; 2170 feet North and 1350 feet West from the SE Corner of Section 14.

Township	Range	Section	1/4 1/4	Tax Lot	# of acres irrigated	Other Use
S16	E12	29	NE/NW	00200	.35	IRR
_						

7. EXHIBITS: Maps showing the location of the present and proposed irrigated lands (On & Off Maps)

Swalley Irrigation District hereby certifies that the applicant and recipient are the deed holders of subject properties; that our files are complete with a copy of the recorded documents; that the applicant's land has been irrigated within the last five years, and that applicant and recipient hereby authorize the transfer proposed herein.

NOTICE IS HEREBY GIVEN that this proposed change is subject to the approval of the Water Resources Department and that the Water Resources Department may reject the transfer or may require mitigation to avoid injury to other water right holders.

# SWALLEY IRRIGATION DISTRICT AND APPLICANT, HEREBY SWEAR THAT THE ABOVE NOTICE FOR TRANSFER OF WATER RIGHT AND THE STATEMENTS MADE ARE TRUE AND CORRECT.

APPLICANT: Jacob Hartley Jacqueline Smith Date RECIPIENT/DISTRICT: Jer Camarata / Manager / Swalley Irrigation District Date 14365 -

OWRD

#### NOTICE OF DISTRICT INTERNAL TRANSFER (ORS 540.580)

DISTRICT: Swalley Irrigation District

ADDRESS: 64672 Cook Avenue, Suite 1, Bend, OR 97703 PHONE: 541/388-0658

1. WATER RIGHT: SWALLEY IRRIGATION DISTRICT CERTIFICATE(S): 74145 PRIORITY DATE: September 1, 1899

#### 2. TYPE OF CHANGE: PERMANENT CHANGE IN PLACE OF USE

#### 3. APPLICANTS(OFF):

NAME: Mose Lenowitz ADDRESS: 64320 Old Bend Redmond Hwy, Bend, OR 97703

4. LOCATION OF USE: (Off Lands) AUTHORIZED POINT OF DIVERSION:

POD #3) N 985' & W 617' from the East ¼ corner, SE/NE of Section 29, T17S, R12E, W.M. (Diversion for Swalley's canal system) POD #15) Additional district diversion: NW1/4SE1/4, Section 14, T.15S., R. 12E, W.M.; 2170 feet North and 1350 feet West from the SE Corner of Section 14.

LOCATION OF AUTHORIZED PLACE OF USE (Off Lands)

Township	Range	Section	1/4 1/4	Tax Lot	# of acres irrigated	Other Use
S17	E12	05	NW/NE	01900	.46	IRR
		+ +				

5. RECIPIENT (ON):

NAME: Mose Lenowitz ADDRESS: 64320 Old Bend Redmond Hwy, Bend, OR 97703

#### 6. LOCATION OF PROPOSED USE (On Lands) AUTHORIZED POINT OF DIVERSION:

POD #3) N 985' & W 617' from the East ¼ corner, SE/NE of Section 29, T17S, R12E, W.M. (Diversion for Swalley's canal system), POD #15) Additional district diversion: NW1/4SE1/4, Section 14, T.15S., R. 12E,W.M.; 2170 feet North and 1350 feet West from the SE Corner of Section 14.

Township	Range	Section	1/4 1/4	Tax Lot	# of acres irrigated	Other Use
S17	E12	05	NW/NE	01900	.46	IRR

7. EXHIBITS: Maps showing the location of the present and proposed irrigated lands (On & Off Maps)

Swalley Irrigation District hereby certifies that the applicant and recipient are the deed holders of subject properties; that our files are complete with a copy of the recorded documents; that the applicant's land has been irrigated within the last five years, and that applicant and recipient hereby authorize the transfer proposed herein.

NOTICE IS HEREBY GIVEN that this proposed change is subject to the approval of the Water Resources Department and that the Water Resources Department may reject the transfer or may require mitigation to avoid injury to other water right holders.

SWALLEY IRRIGATION DISTRICT AND APPLICANT, HEREBY SWEAR THAT THE ABOVE NOTICE FOR TRANSFER OF WATER RIGHT AND THE STATEMENTS MADE ARE TRUE AND CORRECT.

DEC 0820 OWRD

Date

14365 -

RECEIVE

APPLIC Mose Lenowitz

RECIPIENT/DISTRICT:

Jer Camarata / Manager / Swalley Irrigation District

RECEIVE

DEC 082(

OWRD

District Internal Notice: 2023-45

#### NOTICE OF DISTRICT INTERNAL TRANSFER (ORS 540.580)

#### DISTRICT: Swalley Irrigation District

ADDRESS: 64672 Cook Avenue, Suite 1, Bend, OR 97703 PHONE: 541/388-0658

1. WATER RIGHT: SWALLEY IRRIGATION DISTRICT CERTIFICATE(S): 74145 PRIORITY DATE: September 1, 1899

2. TYPE OF CHANGE: PERMANENT CHANGE IN PLACE OF USE

#### 3. APPLICANTS(OFF):

NAME: Gary & Jill Johansen ADDRESS: 64325 Schibel Rd, Bend, OR 97703

#### 4. LOCATION OF USE: (Off Lands) AUTHORIZED POINT OF DIVERSION:

POD #3) N 985' & W 617' from the East ¼ corner, SE/NE of Section 29, T17S, R12E, W.M. (Diversion for Swalley's canal system) POD #15) Additional district diversion: NW1/4SE1/4, Section 14, T.15S., R. 12E, W.M.; 2170 feet North and 1350 feet West from the SE Corner of Section 14.

#### LOCATION OF AUTHORIZED PLACE OF USE (Off Lands)

Township	Range	Section	1/4 1/4	Tax Lot	# of acres irrigated	Other Use
S17	E12	05	NW/NW	02002	.33	IRR
						-

#### 5. RECIPIENT (ON):

NAME: Gary & Jill Johansen ADDRESS: 64325 Schibel Rd, Bend, OR 97703

#### 6. LOCATION OF PROPOSED USE (On Lands) AUTHORIZED POINT OF DIVERSION:

POD #3) N 985' & W 617' from the East ¼ corner, SE/NE of Section 29, T17S, R12E, W.M. (Diversion for Swalley's canal system), POD #15) Additional district diversion: NW1/4SE1/4, Section 14, T.15S., R. 12E,W.M.; 2170 feet North and 1350 feet West from the SE Corner of Section 14.

Township	Range	Section	1/4 1/4	Tax Lot	# of acres irrigated	Other Use
S17	E12	05	NW/NW	02002	.33	IRR
	1					

7. EXHIBITS: Maps showing the location of the present and proposed irrigated lands (On & Off Maps)

Swalley Irrigation District hereby certifies that the applicant and recipient are the deed holders of subject properties; that our files are complete with a copy of the recorded documents; that the applicant's land has been irrigated within the last five years, and that applicant and recipient hereby authorize the transfer proposed herein.

NOTICE IS HEREBY GIVEN that this proposed change is subject to the approval of the Water Resources Department and that the Water Resources Department may reject the transfer or may require mitigation to avoid injury to other water right holders.

SWALLEY IRRIGATION DISTRICT AND APPLICANT, HEREBY SWEAR THAT THE ABOVE NOTICE FOR TRANSFER OF WATER RIGHT AND THE STATEMENTS MADE ARE TRUE AND CORRECT.

APPLICANT: Date Jill Johansen Garv Johansen RECIPIENT/DISTRICT: Jer Camarata / Manager / Swalley Irrigation District

14365

#### NOTICE OF DISTRICT INTERNAL TRANSFER (ORS 540.580)

DISTRICT: Swalley Irrigation District

ADDRESS: 64672 Cook Avenue, Suite 1, Bend, OR 97703 PHONE: 541/388-0658

1. WATER RIGHT: SWALLEY IRRIGATION DISTRICT CERTIFICATE(S): 74145 PRIORITY DATE: September 1, 1899

#### 2. TYPE OF CHANGE: PERMANENT CHANGE IN PLACE OF USE

#### 3. APPLICANTS(OFF):

NAME: Swalley Irrigation District ADDRESS: 64672 Cook Ave., Ste. 1, Bend, OR 97703

#### 4. LOCATION OF USE: (Off Lands) AUTHORIZED POINT OF DIVERSION:

POD #3) N 985' & W 617' from the East ¼ corner, SE/NE of Section 29, T17S, R12E, W.M. (Diversion for Swalley's canal system) POD #15) Additional district diversion: NW1/4SE1/4, Section 14, T.15S., R. 12E, W.M.; 2170 feet North and 1350 feet West from the SE Corner of Section 14.

LOCATION OF AUTHORIZED PLACE OF USE (Off Lands)

Township	Range	Section	1/4 1/4	Tax Lot	# of acres irrigated	Other Use
S16	E12	29	SW/SW	03402	1.00	IRR

#### 5. RECIPIENT (ON): Walter C. & Jacqueline A. Babcock Trust ADDRESS: 20050 Tumalo Rd, Bend, OR 97703

#### 6. LOCATION OF PROPOSED USE (On Lands) AUTHORIZED POINT OF DIVERSION:

POD #3) N 985' & W 617' from the East ¼ corner, SE/NE of Section 29, T17S, R12E, W.M. (Diversion for Swalley's canal system), POD #15) Additional district diversion: NW1/4SE1/4, Section 14, T.15S., R. 12E,W.M.; 2170 feet North and 1350 feet West from the SE Corner of Section 14.

Township	Range	Section	1/4 1/4	Tax Lot	# of acres irrigated	Other Use
SIG	<b>3</b> 2	29	NW/SW	03400	1.00	IRR

7. EXHIBITS: Maps showing the location of the present and proposed irrigated lands (On & Off Maps)

Swalley Irrigation District hereby certifies that the applicant and recipient are the deed holders of subject properties; that our files are complete with a copy of the recorded documents; that the applicant's land has been irrigated within the last five years, and that applicant and recipient hereby authorize the transfer proposed herein.

NOTICE IS HEREBY GIVEN that this proposed change is subject to the approval of the Water Resources Department and that the Water Resources Department may reject the transfer or may require mitigation to avoid injury to other water right holders.

SWALLEY IRRIGATION DISTRICT AND APPLICANT, HEREBY SWEAR THAT THE ABOVE NOTICE FOR TRANSFER OF WATER RIGHT AND THE STATEMENTS MADE ARE TRUE AND CORRECT.

APPLICANT / a C. B. C. B. C. B. C. B. Guelone Bulco	P i de dete
Walter C. Babcock - Trustee // Jacqueline A. Babcock - Trustee	Date
RECIPIENT/DISTRICT:	11/20/23
Jer Camarata / Manager / Swalley Irrigation District	Daté
	RECEIVED
	DEC 08 2023
4 4 4 4 4 4	

14365 -


OWRD

**Deschutes County Official Records** 

Steve Dennison, County Clerk 2023-26608

After Recording Return To: SWALLEY IRRIGATION DISTRICT 64672 Cook Avenue, Suite 1 Bend, Oregon 97703





QUITCLAIM DEED

## FOR TRANSFER OF INTEREST IN A WATER RIGHT

Grantors, <u>Ryan & Randi Duble</u>, releases and quitclaims to Swalley Irrigation District (SID) all rights, title and interest in the following: By this agreement and signed transfer application form, Grantor, the owner of the lands listed in Exhibit A, release their claim and responsibility for a total of <u>1.00 acres</u> of Swalley Irrigation District water right that are appurtenant to the lands listed in Exhibit A, to Swalley Irrigation District. Swalley Irrigation District may elect to complete the transfer application and submit it to the Water Resources Department for approval of use of the water right at a new location and/or use. Swalley Irrigation District may attach this agreement to the Oregon Water Resources Department's lease form and file with the District's annual Short Term Water Right Lease Agreement.

By entry of this deed, grantor hereby notifies any subsequent purchaser of the lands listed in Exhibit A that grantor, as owner of the subject land, approved the transfer (including a change in the place and type of use and point of diversion) of the water rights that are appurtenant to the subject land; and that upon completion of a transfer, by election of SID, the subject land no longer will have an appurtenant water right, if the transfer includes a change in the place of use.

Furthermore, upon signing of this agreement and the accompanying transfer application **Ryan & Randi Duble** shall no longer be liable for any District assessment or charges pertaining to the total of **1.00 acres** of water right incurred after the date of signing. The water right in question is further described as a portion of certificate # 74145, priority of 1899, located:

#### T16S-R12E,WM-SEC29-SW/SW-03402 - 1.00 acres

This agreement is binding upon the heirs, executors, administrators, successors, and permitted assigns of the parties to this agreement. Consideration for this Quitclaim is 0.00

Grantors:	10-25-23
Ryan Duble	
Randi Duble	10/25/23
State of <u>Oregon</u> SS. County of <u>Deschutes</u>	
Personally appeared Ryan & Randi Duble and acknowledged the forgoing instrument to be dis / her voluntary act and Katherune Ele	and Verguson
OFFICIAL STAMP KATHERINE ELAINE FERGUSON NOTARY PUBLIC - OREGON COMMISSION NO. 1019428 MY COMMISSION EXPIRES DECEMBER 1, 2025	2-1-2025
	RECEIVED
Swalley Irrigation District: Date 10 23 23	DEC 08 2023
Date	DEL US LUCS
Jer Camarata, General Manager	OWRD
State of <u>Oregon</u> _SS.County of <u>Deschutes</u> Personally appeared, <u>Jer Camarata</u> , as Manager for Swalley Irrigation District, and acknowledged the forgoing instrument to be he	$\sim$
OFFICIAL STAMP Jatherine Elaenel	- Terguson
KATHERINE ELAINE FERGUSON	5
COMMISSION NO. 1019428	Tax statement: No chang
MY COMMISSION EXPIRES DECEMBER 1 2025	

District Internal Notice #: QC - 04

#### NOTICE OF DISTRICT PERMANENT TRANSFER (ORS 540.580)

DISTRICT: Swalley Irrigation District

ADDRESS: 64672 Cook Avenue, Suite 1, Bend, OR 97703 PHONE: 541-388-0658

- 1. WATER RIGHT: SWALLEY IRRIGATION DISTRICT CERTIFICATE(S): 74145 PRIORITY DATE: September 1, 1899
- 2. TYPE OF CHANGE: PERMANENT CHANGE IN PLACE OF USE

#### 3. APPLICANT (OFF):

NAME: Ryan & Randi Duble ADDRESS: 20046 Tumalo Rd. Bend, OR 97703

#### 4. LOCATION OF USE: AUTHORIZED POINT OF DIVERSION:

POD #3) N 985' & W 617' from the East ¼ corner, SE/NE of Section 29, T17S, R12E, W.M. (Diversion for Swalley's canal system), POD #15) Additional district diversion: NW1/4SE1/4, Section 14, T.15S, R. 12E, W.M.; 2170 feet North and 1350 feet West from the SE Corner of Section 14.

### LOCATION OF AUTHORIZED PLACE OF USE (Off Lands)

Township	Range	Section	1/4 1/4	Tax Lot	# of acres irrigated	Other Use
T16S	E12	29	SW/SW	03402	1.00	IRR

5

#### . RECIPIENT (ON):

NAME: Swalley Irrigation District ADDRESS: 64672 Cook Ave., Ste. 1, Bend, OR 97703

#### 6. LOCATION OF PROPOSED USE (On Lands)

Township	Range	Section	1/4 1/4	Tax Lot	# of acres irrigated	Other Use
T16S	E12	29	SW/SW	03402	1.00	IRR
						···· *** ···

Swalley Irrigation District hereby certifies that the applicant are the deed holders of subject properties; that our files are complete with a copy of the recorded documents; that the applicant's land has been irrigated within the last five years, and that applicant and recipient hereby authorize the transfer proposed herein.

NOTICE IS HEREBY GIVEN that this proposed change is subject to the approval of the Water Resources Department and that the Water Resources Department may reject the transfer or may require mitigation to avoid injury to other water right holders.

SWALLEY IRRIGATION DISTRICT AND APPLICANT, HEREBY SWEAR THAT THE ABOVE NOTICE FOR OWRD TRANSFER OF WATER RIGHT AND THE STATEMENTS MADE ARE TRUE AND CORRECT. **APPLICANT:** Ryan Duble Randi Duble DISTRICT/ RECIPIENT: Jer Camarata, Manager, Swalley Irrigation District

## **EXHIBIT** A

#### Account # DU2732

#### Legal Description: T16S-R12E-WM-SEC29-SW/SW-03402

TaxlotSerial#16-12-24-00-0.3402265265

WR Acres: 1.00

RECEIVED

DEC 08 2023

OWRD

All of that property described in Document No. 2017-30344 of Deschutes County Official Records, Deschutes County, Oregon.

EXCEPTING THEREFROM a portion of Lot 2 and a portion of Lot 3, North Star, Deschutes County, Oregon, the boundaries of said property being more particularly described as follows:

Commencing at the most Southerly corner of Lot 3, North Star, Deschutes County, Oregon; thence along the Southeasterly line of said plat of North Star North 57°22'36" East 174.15 feet to the TRUE POINT OF BEGINNING; thence leaving said Southeasterly line North 32°36'54" West 130.25 feet; thence North 55°53'27" East 60.02 feet; thence South 32°36'54" East 131.81 feet to the aforementioned Southeasterly line of North Star; thence along said Southeasterly line South 57°22'36" West 60.00 feet to the TRUE POINT OF BEGINNING and the terminus of this description.

TOGETHER WITH a portion of Lot 2, North Star, Deschutes County, Oregon, the boundaries of said property being more particularly described as follows:

Commencing at the most Southerly comer of Lot 3, North Star, Deschutes County, Oregon; thence along the Southeasterly line of said plat of North Star North 57\*22'36" East 234.15 feet; thence leaving said Southeasterly line North 32\*36'54" West 131.81 feet to the TRUE POINT OF BEGINNING; thence North 32\*36'54" West 673.04 feet; thence North 57\*23'06" East 97.30 feet; thence South 33\*30'11" East 581.38 feet; thence South 06\*30'55" East 100.34 feet; thence South 55\*53'27" West 62.19 feet to the TRUE POINT OF BEGINNING and the terminus of this description.

We are requesting the 1.00 acres of water rights be quitclaimed back to Swalley Irrigation District.

As of this date we are the legal owners of this property.

/ Randi Duble Ryan Du

#### NOTICE OF DISTRICT INTERNAL TRANSFER (ORS 540.580)

DISTRICT: Swalley Irrigation District ADDRESS: 64672 Cook Avenue, Suite 1, Bend, OR 97703 PHONE: 541/388-0658

1. WATER RIGHT: SWALLEY IRRIGATION DISTRICT CERTIFICATE(S): 74145 PRIORITY DATE: September 1, 1899

#### 2. TYPE OF CHANGE: PERMANENT CHANGE IN PLACE OF USE

#### 3. APPLICANTS(OFF):

NAME: Kayla Jeffrey

ADDRESS: 64415 Old Bend Redmond Hwy, Bend OR 97703

4. LOCATION OF USE: (Off Lands) AUTHORIZED POINT OF DIVERSION: POD #3) N 985' & W 617' from the East ¼ corner, SE/NE of Section 29, T17S, R12E, W.M. (Diversion for Swalley's canal system) POD #15) Additional district diversion: NW1/4SE1/4, Section 14, T.15S., R. 12E, W.M.; 2170 feet North and 1350 feet West from the SE Corner of Section 14.

#### LOCATION OF AUTHORIZED PLACE OF USE (Off Lands)

Other Use	# of acres irrigated	Tax Lot	1/4 1/4	Section	Range	Township
IRR	.51	00706	SE/SW	32	E12	S16
-						

#### 5. RECIPIENT (ON):

#### NAME: Kayla Jeffrey ADDRESS: 64415 Old Bend Redmond Hwy, Bend, OR 97703

#### LOCATION OF PROPOSED USE (On Lands) AUTHORIZED POINT OF DIVERSION: POD #3) N 985' & W 617' from the East ¼ corner, SE/NE of Section 29, T17S, R12E, W.M. (Diversion for Swalley's canal system), POD #15) Additional district diversion: NW1/4SE1/4, Section 14, T.15S., R. 12E,W.M.; 2170 feet North and 1350 feet West from the SE Corner of Section 14.

Township	Range	Section	1/4 1/4	Tax Lot	# of acres irrigated	Other Use
S16	E12	32	SE/SW	00706	.51	IRR
	110					

7. EXHIBITS: Maps showing the location of the present and proposed irrigated lands (On & Off Maps)

Swalley Irrigation District hereby certifies that the applicant and recipient are the deed holders of subject properties; that our files are complete with a copy of the recorded documents; that the applicant's land has been irrigated within the last five years, and that applicant and recipient hereby authorize the transfer proposed herein.

NOTICE IS HEREBY GIVEN that this proposed change is subject to the approval of the Water Resources Department and that the Water Resources Department may reject the transfer or may require mitigation to avoid injury to other water right holders.

SWALLEY IRRIGATION DISTRICT AND APPLICANT, HEREBY SWEAR THAT THE ABOVE NOTICE FOR TRANSFER OF WATER RIGHT AND THE STATEMENTS MADE ARE TRUE AND CORRECT.

APPLICANT:	11/2/23
Kayla Jeffrey	, Date
RECIPIENT/DISTRICT:	11/29/23
Jer Camarata / Manager / Swalley Irrigation District	/ Date

RECEIVED

DEC 08 2023

OWRD

#### NOTICE OF DISTRICT INTERNAL TRANSFER (ORS 540.580)

#### DISTRICT: **Swalley Irrigation District**

64672 Cook Avenue, Suite 1, Bend, OR 97703 ADDRESS: PHONE: 541/388-0658

1. WATER RIGHT: SWALLEY IRRIGATION DISTRICT

CERTIFICATE(S): 74145 PRIORITY DATE: September 1, 1899

#### 2. TYPE OF CHANGE: PERMANENT CHANGE IN PLACE OF USE

#### 3. APPLICANTS(OFF):

**Kayla Jeffrey** NAME:

#### ADDRESS: 64405 Old Bend Redmond Hwy, Bend OR 97703

4. LOCATION OF USE: (Off Lands) AUTHORIZED POINT OF DIVERSION: POD #3) N 985' & W 617' from the East ¼ corner, SE/NE of Section 29, T17S, R12E, W.M. (Diversion for Swalley's canal system) POD #15) Additional district diversion: NW1/4SE1/4, Section 14, T.15S., R. 12E, W.M.; 2170 feet North and 1350 feet West from the SE Corner of Section 14.

#### LOCATION OF AUTHORIZED PLACE OF USE (Off Lands)

.11 IRR
_

5. RECIPIENT (ON):

## RECEIVED

NAME: **Kayla Jeffrey** ADDRESS: 64405 Old Bend Redmond Hwy, Bend, OR 97703

DEC 08 2023 OWRD

LOCATION OF PROPOSED USE (On Lands) AUTHORIZED POINT OF DIVERSION: POD #3) N 985' & W 617' from the East ¼ corner, SE/NE of Section 29, T17S, R12E, W.M. (Diversion for Swalley's canal system), POD #15) Additional district diversion: NW1/4SE1/4, Section 14, T.15S., R. 12E,W.M.; 2170 feet North and 1350 feet West from the SE Corner of Section 14.

Township	Range	Section	1/4 1/4	Tax Lot	# of acres irrigated	Other Use
S16	E12	32	SE/SW	00713	.11	IRR

7. EXHIBITS: Maps showing the location of the present and proposed irrigated lands (On & Off Maps)

Swalley Irrigation District hereby certifies that the applicant and recipient are the deed holders of subject properties; that our files are complete with a copy of the recorded documents; that the applicant's land has been irrigated within the last five years, and that applicant and recipient hereby authorize the transfer proposed herein.

NOTICE IS HEREBY GIVEN that this proposed change is subject to the approval of the Water Resources Department and that the Water Resources Department may reject the transfer or may require mitigation to avoid injury to other water right holders.

SWALLEY IRRIGATION DISTRICT AND APPLICANT, HEREBY SWEAR THAT THE ABOVE NOTICE FOR TRANSFER OF WATER RIGHT AND THE STATEMENTS MADE ARE TRUE AND CORRECT.

APPLICANT:	11	21	23
Kayla Jeffrey	1	Date	в
RECIPIENT/DISTRICT:	4/-	29/2	3
Jer Camarata / Manager / Swalley Irrigation District			Date

RECEIVED DEC 08 2023

OWRD

## 4. PROPOSED CHANGES TO THE WATER RIGHT

The district proposes to change the place of use of the described water rights from the authorized location listed in Table I to the location listed in Table II.

## TABLE I – AUTHORIZED PLACE OF USE (POU)

				LEGAL DESCRIPTION								
	POD / POA #	PRIORITY DATE	USE	TWP	RNG	SEC	QQ	DLC	GOV'T LOT	TAXLOT	ACRES	USER NAME
74145	3 & 15	September 1, 1899	IRR	17	12	08	SE/NE			00700	.08	Bertrand Cornbre & Julie Langou
74145	3 & 15	September 1, 1899	IRR	17	12	09	SW/NW			00700	.10	Bertrand Combre & Julie Langou
74145	3 & 15	September 1, 1899	IRR	16	12	33	NW/NE			00207	.70	Kenneth & Vicki Morris
74145	3 & 15	September 1, 1899	IRR	16	12	27	SE/NE			01700	.24	Quitclaim - Swalley ID - Due
74145	3 & 15	September 1, 1899	IRR	16	12	27	SE/NE			01800	.41	Quitclaim - Swalley ID - Due
74145	3 & 15	September 1, 1899	IRR	16	12	01	SE/SE	-		00700	.35	Quitclaim - Swalley ID - Walton
74145	3 & 15	September 1, 1899	IRR	17	12	08	SW/NE			03800	.20	Shawn & Bonnie Varner
74145	3 & 15	September 1, 1899	IRR	16	12	29	SW/SW			03600	.32	Ben & Sarah Duenwald
74145	3 & 15	September 1, 1899	IRR	16	12	30	SE/SE			03600	.22	Ben & Sarah Duenwald
74145	3 & 15	September 1, 1899	IRR	16	12	20	SW/NE			00500	.55	Randy Marchbanks
74145	3 & 15	September 1, 1899	IRR	17	12	08	NE/NE			00100	.73	Matthew Sabelman
74145	3 & 15	September 1, 1899	IRR	16	12	29	SE/NW			01402	.08	Donald Miller
74145	3 & 15	September 1, 1899	IRR	17	12	05	SW/NE			02401	1.30	Michael & Leslie Premus
74145	3 & 15	September 1, 1899	IRR	17	12	09	SW/SE			03800	.04	Brett & Tiffani Watson
74145	3 & 15	September 1, 1899	IRR	16	12	29	SE/NE			00200	.70	Back Forty LLC
74145	3 & 15	September 1, 1899	IRR	16	12	29	SE/NE			00202	.11	Back Forty LLC
74145	3 & 15	September 1, 1899	IRR	16	12	29	SE/NE			00203	.19	Back Forty LLC
74145	3 & 15	September 1, 1899	IRR	17	12	16	NW/NE	-		00600	.19	Crystal Schweizerhof
74145	3 & 15	September 1, 1899	IRR	16	12	29	NE/NW			00400	.45	Adams Gilbert Trust/Clayton Adams & Deborah Rief-Adams
74145	3 & 15	September 1, 1899	IRR	17	12	04	NW/SE			00511	.43	Mark Lee
74145	3 & 15	September 1, 1899	IRR	16	12	29	SE/NW			02100	.10	Kunze Quinn Trust
74145	3 & 15	September 1, 1899	IRR	16	12	29	SW/NW			02100	.20	Kunze Quinn Trist
74145	3 & 15	September 11, 1899	IRR	17	12	16	NW/NE			02800	.02	Kenneth D. Dority
74145	3 & 15	September 1, 1899	IRR	17	12	16	SW/NE			02800	.28	Kenneth D. Dority
74145	3 & 15	September 1, 1899	IRR	17	12	16	SW/NE			00400	.27	Kimberly Weber Evans Trust

74145	3 & 15	September 1, 1899	IRR	16	12	28	NE/SW		00500	.09	Gardner R Martin & Daisy Lee Martin Revocable Trust
74145	3 & 15	September 1, 1899	IRR	16	12	28	NW/SW		00500	.03	Gardner R Martin & Daisy Lee Martin Revocable Trust
74145	3 & 15	September 1, 1899	IRR	17	12	04	NW/NE		00227	.37	McKeage Bypass Trust & McKeage Survivors Trust
74145	3 & 15	September 1, 1899	IRR	17	12	04	SW/NE		00227	.03	McKeage Bypass Trust & McKeage Survivors Trust
74145	3 & 15	September 1, 1899	IRR	16	12	32	SE/SW		00712	.21	Frank Hanson & Anissa Wisema
74145	3 & 15	September 1, 1899	IRR	16	12	20	NW/SE		01100	1.10	Cindy Dale
74145	3 & 15	September 1, 1899	IRR	16	12	14	NE/NW		00700	1.82	Frank J. Brian & Carol J. Brian
74145	3 & 15	September 1, 1899	IRR	16	12	14	NE/NW		00703	.68	Frank J. Brian & Carol J. Brian
74145	3 & 15	September 1, 1899	IRR	16	12	30	SE/SE		04700	.12	Dunn Revocable Trust – James M Dunn & Diane L Dunn
74145	3 & 15	September 1, 1899	IRR	16	12	29	SW/SW		04700	.38	Dunn Revocable Trust – James I Dunn & Diane L Dunn
74145	3 & 15	September 1, 1899	IRR	16	12	14	NW/NE		00600	.82	Kevin D. Thompson Living Trus
74145	3 & 15	September 1, 1899	IRR	17	12	05	SE/SW		00700	.60	Brian & Sandra Kennel
74145	3 & 15	September 1, 1899	IRR	17	12	08	SE/NE		01000	.64	Brian & Sandra Kennel
74145	3 & 15	September 1, 1899	IRR	15	12	36	SE/SW		01510	.80	TSSP, LLC
74145	3 & 15	September 1, 1899	IRR	17	12	17	NW/SW		00703	.15	Kenneth Sherrill
74145	3 & 15	September 1, 1899	IRR	17	12	03	NE/SW		00102	.69	F.S.M.H.P, LLC
74145	3 & 15	September 1, 1899	IRR	17	12	03	NW/SW		00102	1.22	F.S.M.H.P, LLC
74145	3 & 15	September 1, 1899	IRR	17	12	03	SW/SW		00102	.04	F.S.M.H.P, LLC
74145	3 & 15	September 1, 1899	IRR	16	12	20	SW/NE		00701	.24	Chassen & Daniel Ortiz
74145	3 & 15	September 1, 1899	IRR	16	12	27	SW/SE		00602	.53	Larry & Candice Baldwin
74145	3 & 15	September 1, 1899	IRR	17	12	20	NE/NE		00409	.25	Quitclaim – Swalley ID – Empir A
74145	3 & 15	September 1, 1899	IRR	16	12	20	NW/SE		01105	.30	Richard & Colleen Franks
74145	3 & 15	September 1, 1899	IRR	17	12	16	SW/SE		01800	.10	Robert Reader & Christine Read Revocable Trust
74145	3 & 15	September 1, 1899	IRR	16	12	20	SW/NE		00400	.54	Brodie Meyer
74145	3 & 15	September 1, 1899	IRR	17	12	08	SW/NE		03700	.12	Thomas & Vicky Hanna
74145	3 & 15	September 1, 1899	IRR	17	12	05	SW/SW		00900	.17	Delmar & Delores Kennel Joint Trust
74145	3 & 15	September 1, 1899	IRR	16	12	21	NE/NW		00203	.95	Dry Fly Trust – Marco & Mallo Ugas - Trustee
74145	3 & 15	September 1, 1899	IRR	16	12	29	NE/NW	RECEIVED	00200	.35	Jacob Hartley & Jacqueline Smith
74145	3 & 15	September 1, 1899	IRR	17	12	05	NW/NW	TLOLIVED	02002	.33	Gary & Jill Johansen
74145	R-11	September 1, 1899	IRR	16	12	29	SW/SW	DEC 08 2023	03402	1.00	Ryan & Randi Duble

OWRD

11000

								TOTAL:	24.01	1
										å .
4145	3 & 15	September 1, 1899	IRR	16	12	32	SE/SW	00713	.11	Kayla Jeffrey
4145	3 & 15	September 1, 1899	IRR	16	12	32	SE/SW	00706	.51	Kayla Jeffrey
145	3 & 15	September 1, 1899	IRR	17	12	05	NW/NE	01900	.46	Mose Lenowitz

# RECEIVED DEC 0 8 2023 OWRD

8

RECEIVED

OWRD \*

				TA	BLE II -	- PROP	OSED PLA	CE OF U	SE (POU)			
CERTIFICATE					_	1	EGAL DES	1		1		
DECREE or PERMIT	POD / POA #	PRIORITY DATE	USE	TWP	RNG	SEC	QQ	DLC	GOV'T LOT	TAX LOT	ACRES	, USER NAME
74145	3 & 15	September 1, 1899	IRR	17	12	09	SW/NW			00700	.18	Bertrand Combre & Julie Langou
74145	3 & 15	September 1, 1899	IRR	16	12	33	NW/NE			00207	1.70	Kenneth & Vicki Morris
74145	3 & 15	September 1, 1899	IRR	17	12	08	SW/NE			03800	.20	Shawn & Bonnie Varner
74145	3 & 15	September 1, 1899	IRR	16	12	30	SE/SE			03600	.54	Ben & Sarah Duenwald
74145	3 & 15	September 1, 1899	IRR	16	12	20	SW/NE			00500	.55	Randy Marchbanks
74145	3 & 15	September 1, 1899	IRR	17	12	08	NE/NE			00100	.73	Matthew Sabelman
74145	3 & 15	September 1, 1899	IRR	16	12	29	SE/NW			01402	.08	Donald Miller
74145	3 & 15	September 1, 1899	IRR	17	12	05	SW/NE			02401	1.30	Michael & Leslie Premus
74145	3 & 15	September 1, 1899	IRR	17	12	09	SW/SE			03800	.04	Brett & Tiffani Watson
74145	3 & 15	September 1, 1899	IRR	16	12	29	SE/NE			00203	1.00	Back Forty LLC
74145	3 & 15	September 1, 1899	IRR	17	12	16	NW/NE			00600	.19	Crystal Schweizerhof
74145	3 & 15	September 1, 1899	IRR	16	12	29	NE/NW			00400	.45	Adams Gilbert Trust/Clayton Adams & Deborah Rief-Adams
74145	3 & 15	September 1, 1899	IRR	17	12	04	NW/SE			00511	.43	Mark Lee
74145	3 & 15	September 1, 1899	IRR	16	12	29	SE/NW			02100	.30	Kunze Quinn Trust
74145	3 & 15	September 1, 1899	IRR	17	12	16	NW/NE			02800	.30	Kenneth D. Dority
74145	3 & 15	September 1, 1899	IRR	17	12	16	SW/NE			00400	.27	Kimberly Weber Evans Trust
74145	3 & 15	September 1, 1899	IRR	16	12	28	NE/SW			00500	.06	Gardner R Martin & Daisy Lee Martin Revocable Trust
74145	3 & 15	September 1, 1899	IRR	16	12	28	NW/SW			00500	.06	Gardner R Martin & Daisy Lee Martin Revocable Trust
74145	3 & 15	September 1, 1899	IRR	17	12	04	NW/NE			00227	.40	McKeage Bypass Trust & McKeage Survivors Trust
74145	3 & 15	September 1, 1899	IRR	16	12	32	SE/SW			00712	.21	Frank Hanson & Anissa Wiseman
74145	3 & 15	September 1, 1899	IRR	16	12	20	NW/SE			01100	1.10	Cindy Dale
74145	3 & 15	September 1, 1899	IRR	16	12	14	NE/NW			00700	.84	Frank J. Brian & Carol J. Brian
74145	3 & 15	September 1, 1899	IRR	16	12	14	NE/NW			00703	1.66	Frank J. Brian & Carol J. Brian
74145	3 & 15	September 1, 1899	IRR	16	12	30	SE/SE			04700	.37	Dunn Revocable Trust – James M. Dunn & Diane L Dunn
74145	3 & 15	September 1, 1899	IRR	16	12	29	SW/SW			04700	.13	Dunn Revocable Trust – James M. Dunn & Diane L Dunn
74145	3 & 15	September 1, 1899	IRR	16	12	14	NW/NE			00600	.82	Kevin D. Thompson Living Trust
74145	3 & 15	September 1, 1899	IRR	17	12	05	SE/SW			00700	.60	Brian & Sandra Kennel
74145	3 & 15	September 1, 1899	IRR	17	12	08	SE/NE			01000	.64	Brian & Sandra Kennel

								TOTAL:	24.01	
74145	3 & 15	September 1, 1899	IRR	16	12	32	SE/SW	00713	.11	Kayla Jeffrey
74145	3 & 15	September 1, 1899	IRR	16	12	32	SE/SW	00706	.51	Kayla Jeffrey
74145	3 & 15	September 1, 1899	IRR	17	12	05	NW/NE	01900	.46	Mose Lenowitz
74145	<b>R-11</b>	September 1, 1899	IRR	16	12	29	NW/SW	03400	1.00	Walter & Jacqueline Babcock Trust
74145	3 & 15	September 1, 1899	IRR	17	12	05	NW/NW	02002	.33	Gary & Jill Johansen
74145	3 & 15	September 1, 1899	IRR	16	12	29	NE/NW	00200	.35	Jacob Hartley & Jacqueline Sm
74145	3 & 15	September 1, 1899	IRR	16	12	21	NE/NW	00203	.95	Dry Fly Trust – Marco & Mallo Ugas - Trustee
74145	3 & 15	September 1, 1899	IRR	17	12	05	SW/SW	00900	.17	Delmar & Delores Kennel Joint Trust
74145	3 & 15	September 1, 1899	IRR	17	12	08	SW/NE	03700	.12	Thomas & Vicky Hanna
74145	3 & 15	September 1, 1899	IRR	16	12	20	SW/NE	00400	.54	Brodie Meyer
74145	3 & 15	September 1, 1899	IRR	17	12	16	SW/SE	01800	.10	Robert Reader & Christine Reader Revocable Trust
74145	3 & 15	September 1, 1899	IRR	16	12	20	NW/SE	01105	.30	Richard & Colleen Franks
74145	3 & 15	September 1, 1899	IRR	16	12	27	SW/SE	00602	.78	Larry & Candice Baldwin
74145	3 & 15	September 1, 1899	IRR	16	12	20	SW/NE	00701	.24	Chassen & Daniel Ortiz
74.145	3 & 15	September 1, 1899	IRR	17	12	03	SW/SW	00102	.05	F.S.M.H.P, LLC
74145	3 & 15	September 1, 1899	IRR	17	12	03	NW/SW	00102	1.02	F.S.M.H.P, LLC
74145	3 & 15	September 1, 1899	IRR	17	12	03	NE/SW	00102	.88	F.S.M.H.P, LLC
74145	3 & 15	September 1, 1899	IRR	17	12	17	NW/SW	00703	.15	Kenneth Sherrill
74145	3 & 15	September 1, 1899	IRR	15	12	36	SE/SW	01510	.80	TSSP, LLC

RECEIVED

DEC 0 8 2023

OWRD

ą