T-14056

Erstrict

T-14056

hange in PO	DESCRIPTION Name of Stream_N_F	OF WATER RIGHT(S)			Date 7- <u>18 1014-</u> <u>8-15-2077-</u>	FEES PAID Amount # 1,360.00 610.00	Receipt # 138774 138930
ate Filed 7 28 2027	Use Supplemente		_County_Malper	X			
nitial notice date 81212022	Quantity of water (CFS)		No. of Acres				
PPD issued date	Name of ditch	Per #_ 516707	Cert #7408D	DD Date			
D issued date D notice date	App# 521304	Per # 57807	Cert #4081	PR Date PR Date		FEES REFU	NDED
Date of FO 2-13-2023 Vol 127 Page 419-421	App#	Per #	Cert #	PR Date	 Date	Amount	Receipt #
	App#	Per #	Cert #	and the second	and the second s		neeenpe #
	App#	Per #	Cert #				
C-Date 10 -1 - 2024							
COBU due date 10-1-2025							
COBU Received date							
Certificate issued							
					-		
ssignments:				_			
				_			
rigation District				-			
gent							
WRE							
WRE							
WRE C's list							





Water Resources Department North Mall Office Building 725 Summer St NE, Suite A Salem, OR 97301 Phone 503 986-0900 Fax 503 986-0904 www.oregon.gov/owrd

February 13, 2023

VALE OREGON IRRIGATION DISTRICT 521 A STREET WEST VALE, OR 97918

REFERENCE: District Transfer T-14056

Enclosed is a copy of the final order approving your District Transfer.

The time allowed to complete the transfer is specified in the final order. You are required to submit a claim of beneficial use to this Department within one year of the date you complete the change(s) or within one year of the completion date authorized final order whichever comes first. If necessary, you may request more time by filing for transfer extension. All extensions are subject to approval.

To file a claim please include:

- 1. A CLAIM OF BENEFICIAL USE form
- 2. A CLAIM OF BENEFICIAL USE SITE REPORT
- A Claim of Beneficial Use Map (this map does not need to be prepared by a Certified Water Rights Examiner (CWRE))

All forms needed to file a claim for a district transfer are available at

https://www.oregon.gov/OWRD/programs/WaterRights/Transfers/DistTransfer/Pages/Forms.aspx

If you have any questions related to the approval of this transfer, you may contact your caseworker Ann Reece by telephone at (503) 979-3214 or by e-mail at <u>Ann.L.Reece@water.oregon.gov</u>.

Sincerely,

Nila Kamis Water Right Services Support Transfers and Conservation Section

cc: Jered L. Hoshaw, Watermaster Dist. # 9 (via email) Enclosure

BEFORE THE WATER RESOURCES DEPARTMENT OF THE STATE OF OREGON

In the Matter of Transfer Application T-14056, Malheur County FINAL ORDER APPROVING A DISTRICT PERMANENT TRANSFER FOR PLACE OF USE

Authority

Oregon Revised Statutes (ORS) 540.570 to 540.580 establish the process in which a district may submit a request to transfer a water right within district boundaries. Oregon Administrative Rule (OAR) Chapter 690, Division 385 implements the statutes and provides the Department's procedures and criteria for evaluating district transfer applications.

Applicant

VALE OREGON IRRIGATION DISTRICT 521 A ST WEST VALE, OR 97918

Findings of Fact

- On July 28, 2022, VALE OREGON IRRIGATION DISTRICT (VOID) filed a district transfer application to permanently change the place of use under Certificates 74080 and 74081. The Department assigned the application number T-14056.
- Notice of the District Permanent Transfer Application was published on August 2, 2022, pursuant to ORS 540.580 and OAR 690-385-4400. No comments were filed in response to the notices.
- The U.S. Bureau of Reclamation was notified of the transfer application on August 2, 2022; no comments were received within 90 days of the notification.
- On August 16, 2022, VOID amended their application to include missing items and to correct a scrivener's error.
- 5. On January 23, 2023, VOID amended the map.
- The portion of the first right to be transferred is as follows:
 Certificate: 74080 in the name of U.S. BUREAU OF RECLAMATION and VALE OREGON IRRIGATION DISTRICT (perfected under Permit S-7867)

Use: IRRIGATION of 2.2 acres

This final order in a contested case and is subject to judicial review by the Court of Appeals under ORS 183.482. Any petition for judicial review must be filed within the 60-day time period specified by ORS 183.482(1). Pursuant to ORS 536.075(2) and OAR 137-003-0675, you may petition for judicial review or petition the Director for reconsideration of this order. A petition for reconsideration may be granted or denied by the Director, and if no action is taken within 60 days following the date the petition was filed, the petition shall be deemed denied.

Within 20 days after this final order is issued (i.e., mailing date), the district or any protestant may file with the commission exceptions to the final order. The commission shall issue an order granting or denying the exceptions within 30 days after receiving the exceptions. ORS 540.580(10).

T-14056-District Permanent-ord.alr Page 1 of 4 Special Order Volume 127, Page 418

Priority Dates: MAY 10, 1926 & JANUARY 11, 1927

Limits/Duty: One half of the stored water available each year from Warmsprings Reservoir (Permit No. R-457), which is to be released into the Malheur River and rediverted therefrom through Vale Oregon Project main canal at a maximum rate of 600 CUBIC FEET PER SECOND.

> All of the drainage water, seepage water, return flow, and waste water from the Vale Oregon Project, estimated to be 200 CUBIC FEET PER SECOND to be used in Warmsprings Irrigation District under contract between that District and the United States under which the Warmsprings District is to accept such return flow from the Vale Oregon Project and allow the United States, in return, an equivalent amount of stored water and natural flow from the Malheur River.

The amount of water used for irrigation, together with the amount secured under any other right existing for the same lands, is limited to a diversion of shall be limited to a diversion of not to exceed 4.5 ACRE-FEET per acre for each acre irrigated during the irrigation season of each year.

Source: The MALHEUR RIVER, tributary to the SNAKE RIVER

Authorized Points of Diversion:

Twp	Rng	Mer	Sec	Q-Q	Measured Distances
20 S	41 E	WM	31	NW SE	VALE PROJECT MAIN CANAL: 1200 FEET NORTH AND 300 FEET EAST FROM THE S¼ CORNER OF SECTION 31
23 S	37 E	W.M	8	SW SW	WARMSPRINGS DAM *should be NW SE

Authorized Place of Use:

IRRIGATION									
Twp	Rng	Mer	Sec	Q-Q	Acres	Tax Lot	Water User	Notice	
16 S	44 E	WM	31	NE SW	2.2	1500	ERSTROM	N/A	

7. Transfer Application T-14056 proposes to change the place of use to:

Proposed Place of Use:

				IRF	RIGATION	V		
Twp	Rng	Mer	Sec	Q-Q	Acres	Tax Lot	Water User	Notice
16 S	44 E	WM	31	SE SW	1.6	5700	ERSTROM	N/A
16 S	44 E	WM	31	SW SE	0.6	5700	ERSTROM	N/A
				Total:	2.2			

8. The portion of the second right to be transferred is as follows:

Certificate: 74081 in the name of U.S. BUREAU OF RECLAMATION and VALE OREGON IRRIGATION DISTRICT (perfected under Permit S-16707)

Use: SUPPLEMENTAL IRRIGATION of 0.8 acres

Priority Dates: DECEMBER 16, 1931 (stored water)

NOVEMBER 29, 1945 (direct flow)

- Limits/Duty: The amount of water used for supplemental irrigation, together with the amount secured under any other right existing for the same lands, is limited to a diversion of ONE-FORTIETH of one cubic foot per second, or the equivalent for each acre irrigated during the irrigation season of each year.
- Source: NORTH FORK MALHEUR RIVER, tributary to the MALHEUR RIVER, and BELUAH RESERVOIR (A.K.A AGENCY VALLEY RESERVOIR, Permit R-671)

Twp	Rng	Mer	Sec	Q-Q	Measured Distances
19 S	37 E	WM	15	SW SE	AGENCY VALLEY DAM
20 S	41 E	WM	31	NW SE	VALE PROJECT MAIN CANAL: 1200 FEET NORTH AND 300 FEET EAST FROM THE S% CORNER OF SECTION 31

Authorized Points of Diversion:

Authorized Place of Use:

			SL	JPPLEME	NTAL IR	RIGATION	1	
Twp	Rng	Mer	Sec	Q-Q	Acres	Tax Lot	Water User	Notice
16 S	44 E	WM	31	NE SW	2.2	1500	ERSTROM	N/A

9. Transfer Application T-14056 proposes to change the place of use to:

Proposed Place of Use:

SUPPLEMENTAL IRRIGATION									
Twp	Rng	Mer	Sec	Q-Q	Acres	Tax Lot	Water User	Notice	
16 S	44 E	WM	31	SE SW	1.6	5700	ERSTROM	N/A	
16 S	44 E	WM	31	SW SE	0.6	5700	ERSTROM	N/A	
				Total:	2.2				

- The Department finds that the district permanent transfer application was submitted according to ORS 540.580 and OAR 690-385-4000, contains the information required under OARs 690-385-4200 and 690-385-2000, and includes maps meeting the requirements of OARs 690-385-4300 and 690-385-2200.
- 11. The Department finds that the proposed district permanent transfer meets all the criteria set forth in ORS 540.580 and OAR 690-385-4000.
- 12. The water right is subject to transfer as defined in OAR 690-385-0100(17).
- The proposed change in places of use will not result in enlargement of the right as defined in OAR 690-385-0100(4).
- The proposed change in place of use will not result in injury to other water rights as defined in OAR 690-385-0100(6).
- Any other applicable requirements for district permanent water right transfers are met as required in OAR 690-385-4500.

Conclusions of Law

The proposed changes in place of use as proposed in Transfer Application T-14056 comply with and satisfy the requirements of ORS 540.580 and OAR 690-385-4500.

Now, therefore, it is ORDERED:

- The proposed changes in place of use to the water rights evidenced by Certificates 74080 and 74081 are approved.
- The places of use from which the water rights are transferred off by Transfer T-14056 shall no longer be irrigated and are cancelled from Certificates 74080 and 74081.
- The right to the use of the water at the places of use NOT modified by this order is restricted to beneficial and is subject to all other conditions and limitations contained in Certificates 74080 and 74081.
- 4. The water user shall maintain and operate the existing measurement device and shall make such improvements as may be required by the Department.
- Full beneficial use of the water shall be made, consistent with the terms of this order, on or before October 1, 2024. A Claim of Beneficial Use shall be submitted by VOID to the Department within one year after the deadline for completion of the changes and full beneficial use of the water.
- Water right Certificates 74080 and 74081 are modified. After satisfactory proof of completion has been determined by the Department, superseding water right certificates will be issued when the Department determines it is necessary for record keeping.

FEB 1 3 2023 Dated in Salem, Oregon on Lisa J. Jaramillo, Transfer and Conservation Section Manager, for

Douglas E. Woodcock, Acting Director Oregon Water Resources Department

Mailing Date: FEB 1 4 2023

REECE Ann L * WRD

From: Sent: To: Subject: Attachments: Vale Oregon Irrigation District <void@fmtc.com> Monday, January 23, 2023 10:29 AM REECE Ann L * WRD Re: Transfer T-14056 Map 16-44-31.pdf

Its me again :)

I've attached a new map for Erstrom, other documents should be the same. I kept the water right over the pond just in case and enlarged the removal 1.9 acres to 2.2 acres.

Let me know if you need anything else.

From: "REECE" <Ann.L.REECE@water.oregon.gov> To: "Vale Oregon Irrigation District" <void@fmtc.com> Sent: Tuesday, January 3, 2023 12:29:58 PM Subject: Transfer T-14056

Hi Jessi,

Happy New Year!

I reviewed the watermaster review, and he had concerns about the 0.3 acres in the NE corner of the NESW being able to be dried up because there is waste/run off water catch pond of the off lands. Since the acres surrounding the 0.3 acre OFF lands (which sounds like a low spot) are irrigated from the same source (the district right) as the OFF acers, he is concerned that the 0.3 acre will continue to receive water. If that parcel can't be dried up, it may need to be removed from the transfer. What do you think? Ann



Best Regards,



Ann Reece

District Tranfser Program Advisor Oregon Water Resources Department 725 Summer St NE Suite A | Salem OR 97301 Phone: (503) 979-3214

DEPARTMENT ann.l.reece@water.oregon.gov

https://www.oregon.gov/OWRD/programs/WaterRights/Transfers/DistTransfer

Integrity | Service | Technical Excellence | Teamwork | Forward-Looking

****Teleworking *** Mon, Tu, Wed, Thurs 7:00 to 4:45; Fri 7:00 to 11AM ****

Please Note: Under Oregon Law, messages to and from this e-mail address may be available to the public.

16 South, 44 East, Section 31 (NE, SW)



22, 3:30 PM				Tr	ansfer Fee Cal	culation for Permane	ent District Transfer					
									al Main		Help	
Or Tra	egon Wate ansfer Fee	Calculation	Department for Perman	ent District Trans	fer		ę		@ Retur	n (9	Contact	us
Today's Date: M	Anday Augus	st 1, 2022				Fee Calculation	-idoste				0	
			- to - data fact up 1	to 1 cfc)		\$1,360.00	ŕ				RECEIVED	OWRD
			water right for up			\$610.00	r				E CE	OWRD
		ghts included in t					5				R	2
				a NON-Irrigation use.			Auc	t				
Check this I	bax if you prop	ose to change th	e place of use for	an irrigation use			Evstre	Amount		010		
	atal andificato	on uses included also covers the s	ame land as an ir	ncluded primary right, only	list the primary.	,	~	×¥		*		
Only list a sup	plemental righ	t if ONLY the sup	plemental is movi Total cfs in the	ng (to a "like" primary.) If certificate does			3	*				
Certificate #	Total acres in the water right	# of acres to be transferred	water right certificate	OR not list cfs,enter 1/cfs per acre	Transfer cfs	-	rans fer	Account				
74080	32000	2.2	600		0.04125		5	Acco				
		(main second	Participant and the second			1	15		++++			
	production		-	guarda and		1	L.					
	in contraction of the second	And the second second	france .	Francisco	-	1	1					1
	-	1	provide the same	gam and and	-	1	1				1	
Luce sector i	L	L	1			1	1360 OURD				H	2
[I management			-	SUC	5				AUG 1 1 2022 1: 9318
-		1.	And and	Antonio I in a		-	K 3	Explanation			Ħ	1 1 202 9318
Province -	F		L		-	-		an			4	- 0
	-	-	T	1	-	-	₩	d i			C.	90
-			[ũ 🔨			A	AU Initiali.
1 minut	-						0	17	111	1	4	lit
Total Transfor	CFS(rounded	t up to the next w	hole cfs):1.00			\$1,970.00	2025471				A	П
Total Transier						W11010100						
Subtotal:						\$1,970.00	ACC -					





Water Resources Department

725 Summer St NE, Suite A Salem, OR 97301 (503) 986-0900 Fax (503) 986-0904

August 1, 2022

VALE OREGON IRRIGATION DISTRICT 521 A STREET WEST VALE, OR 97918

Reference: District Permanent Transfer T-14056

On July 28, 2022, we received your district transfer application requesting PLACE OF USE changes. The application was accompanied by \$1360.00. Your receipt number 138774 is enclosed.

By copy of this letter, we are asking the Watermaster for their report regarding the potential for injury to existing water rights which may be caused by the change.

This application will be published on the Department's weekly notice dated August 2, 2022, viewable at http://apps.wrd.state.or.us/apps/misc/wrd notice view/?notice id=21. A copy of the application can be assessed through this public notice link. Pursuant to Oregon administrative rules, the Department is requesting public comments on the recently filed district transfer application listed above. Comments may be submitted by any interested persons within 30 days of the weekly notice publication date. Comments must be received by the Department on or before September 1, 2022. For details on how to file comments please refer to the Department's weekly notice. Details for filing protests, if applicable, are also noted on the weekly notice.

If you have any questions, please call the Transfer Section, (503) 979-9931.

cc: Watermaster # 9, Jered L. Hoshaw (via email) Bureau of Reclamation File

Enclosure

	STATE OF OREGON WATER RESOURCES DEPART 725 Summer St. N.E. Ste. A		
RECEIPT #	138930 (503) 986-0900 / (503) 986-0904 (fax)	INVOICE #	
RECEIVED FR	OM: Vale Oregon Trigation	APPLICATION	
BY:	District General Account	PERMIT	
CASH: (CHECK:# OTHEB: (IDENTIFY)	TRANSFER	T-14056
	CHECK:# OTHER: (IDENTIFY) X 9318	TOTAL REC'D	\$ 610.00
1083	TREASURY 4170 WRD MISC CASH A	ССТ	
0407	COPIES		S
	_ OTHER: (IDENTIFY)		\$
0243 1/51	Lease 0244 Muni Water Mgmt. Plan 024	E Cons Water	
0245 031			_
	4270 WRD OPERATING A		
0.407	MISCELLANEOUS 4/6/1/D		s
0407	COPY & TAPE FEES		5
0410	RESEARCH FEES		s
0408	MISC REVENUE: (IDENTIFY)		\$
TC162	DEPOSIT LIAB. (IDENTIFY)		s
0240	EXTENSION OF TIME		RECORD FEE
	WATER RIGHTS: EXAM FEE		S
0201	SURFACE WATER S	0202	\$
0203	GROUND WATER \$	0204	
0205	TRANSFER \$ 610.00		
	WELL CONSTRUCTION EXAM FEE	0219	LICENSE FEE
0218	VELL DRILL CONSTRUCTOR S	0220	s
	OTHER (IDENTIFY)		
0536	TREASURY 0437 WELL CONST. STAF	RT FEE	
0211	WELL CONST START FEE \$	CARD	
0210	MONITORING WELLS \$	CARD	
	_ OTHER (IDENTIFY)		
0607	TREASURY 0467 HYDRO ACTIVITY	LIC NUMBER	
0233	POWER LICENSE FEE (FW/WRD)		S
0231	HYDRO LICENSE FEE (FW/WRD)		\$
	HYDRO APPLICATION		\$
	TREASURY OTHER / RDX		
FUND	TITLE		
OBJ. CO	DE VENDOR #		
DESCRIP			\$
		10	
1.	38930 DATED: 08/15/22 BY:	110-	- 7
RECEIPT:	38930 DATED: 06/15/23 ву:	0112	
Dis	tribution - White Copy - Customer, Yellow Copy - Fiscal, Blue (Copy - File, Buff Co	py - Fiscal

Cash in Bank - Gener T-14056 Erstrom

610.00

OWRD

RECEIVED

610.00 9318

8/11/2022

Oregon Water Resources Department

Transfer Remaining Balance - Erstrom T-14056

	STATE OF OREGON
	WATER RESOURCES DEPARTMENT
	THE CALL OF ME CALL
RECEIPT #	138774 SALEM, OR 97301-4172 INVOICE #
RECEIVED FR	OM: Vale Oregon (rigation APPLICATION
BY:	DISTUCT: Concident PERMIT
CACIL	TRANSFER 7-14056
CASH: (CHECK:# OTHER: (IDENTIFY)
	M 9303 TOTAL REC'D \$ 1,360.00
1083	TREASURY 4170 WRD MISC CASH ACCT
0407	COPIES \$
	_ OTHER: (IDENTIFY) \$
0243 I/S I	Lease 0244 Muni Water Mgmt. Plan 0245 Cons. Water
	4270 WRD OPERATING ACCT
	MISCELLANEOUS 4/6/10
0407	COPY & TAPE FEES
0410	RESEARCH FEES S
0408	MISC REVENUE: (IDENTIFY) \$
TC162	DEPOSIT LIAB. (IDENTIFY) \$
0240	EXTENSION OF TIME
	WATER RIGHTS: EXAM FEE RECORD FEE
0201	SURFACE WATER \$ 0202
0203	GROUND WATER \$ 0204 \$
0205	TRANSFER \$ 1,360.00
	WELL CONSTRUCTION EXAM FEE LICENSE FEE
0218	WELL DRILL CONSTRUCTOR \$ 0219 \$
	LANDOWNER'S PERMIT 0220 \$
	OTHER (IDENTIFY)
Income	
0536	TREASURY 0437 WELL CONST. START FEE
0211	WELL CONST START FEE \$ CARD#
0210	MONITORING WELLS S CARD#
	_ OTHER (IDENTIFY)
0607	TREASURY 0467 HYDRO ACTIVITY LIC NUMBER
0233	POWER LICENSE FEE (FW/WRD) \$
0231	HYDRO LICENSE FEE (FW/WRD)
	HYDRO APPLICATION \$
Lessen	TREASURY OTHER / RDX
FUND	TITLE
OBJ. COL	DE VENDOR #
DESCRIP	PTION \$
	12
1.	38774 DATED: 07/28/22 BY: 0300
IECEIPT:	38774 DATED: 07/28/22 ву: Оди
Dist	tribution - White Copy - Customer, Yellow Copy - Fiscal, Blue Copy - File, Buff Copy - Fiscal

Cash in Bank - Gener Erstrom, Pat

1,360.00

7/25/2022

OWRD

RECEIVED

9303 1,360.00

Pat Erstrom

VALE OREGON IRRIGATION DISTRICT Oregon Water Resources Department



Oregon Water Resources Department 725 Summer Street NE, Suite A RECEIVED Salem Oregon 97301-1266 (503) 986-0900 www.wrd.state.or.us

Application for

District Permanent

Water Right

Transfer

JUL 2 8 2022

OWRD

Please type or print legibly in dark ink. If your application is incomplete or inaccurate, we will return it to you. If any requested information does not apply to your application, insert "N/A" to indicate "Not Applicable." As you complete this form, please refer to notes and guidance included on the application. A summary of review criteria and procedures that are generally applicable to the application is available at www.wrd.state.or.us/OWRD/PUBS/forms.shtml#app criteria review.

Change in Place of Use Only

IRRIGATION DISTRIC	Vale Oregon I	PHONE NO. 541-473-3243	ADDITIONAL CONTACT NO.	
ADDRESS 521 A Stree	tW			FAX NO. 541-473-2562
Vale	STATE	ZIP 97918	E-MAIL void@fmtc.c	om

1B. AGENT INFORMATION

		PHONE NO.	ADDITIONAL CONTACT NO.
			FAX NO.
STATE	ZIP	E-MAIL	
	STATE	STATE ZIP	

DEPARTMENT ELECTRONICALLY. COPIES OF THE FINAL ORDER DOCUMENTS WILL ALSO BE MAILED.

2. PROPOSED CHANGE(S) TO WATER RIGHT(S)

. List all water rights to be affected by this transfer. Indicate the certificate, permit, decree or other identifying number(s) in the table below: (Attach additional pages as necessary.)

	Certificate	Permit / Previous Transfer	Decree
1.	74080	-	
2.	74081	-	
3.			
4.		-	
5.		-	
6.		-	

District Permanent Transfer Application

Page 1 of 2 Erstrom, Pat

14056 April 2017 .

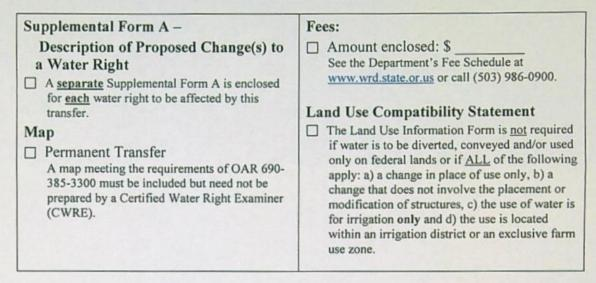
RECEIVED

JUL 2 8 2022

OWRD

3. ATTACHMENTS

Check each of the following attachments included with this application. The application will be returned if all required attachments are not included.



4. SIGNATURES

The district certifies the following:

- The water rights proposed for transfer are water rights subject to transfer and are not subject to forfeiture for nonuse under ORS 540.610;
- (2) Each user affected by the proposed transfer has provided written authorization for the transfer and such authorization is on file with the district; and
- (3) On behalf of the district, I affirm to the best of my knowledge the information contained in this application is true and accurate.

District Manager signature	name (print)	date
Tone Henry	Jessi Hansen	7.20.202
Authorized District Representative signature	name (print)	date
at Goneran	Pat Erstrom	7.20.22
Authorized Owner signature	name (print)	date
Answered each question complet		ure you have:
Tool, dod all the associated attaches	ents.	
 Included all the required attachm 		

uthorized Owner Signature	Name (print)	Date
		14056
District Permanent Transfer Application	Page 2 of 2	April 2017

/ Priority				12		and the second second		the second s		
# Date	Use	TWP	RNG	SEC	QQ	DLC	Gov't Lot	Tax Lot	Acres	User Name
1926 & 1927	IRR	16	44	31	NESW			1500	2.20	Erstrom, Pat
1931 & 1945	IRR	16	44	31	NESW			1500	2.20	Erstrom, Pat
									Image: state stat	

TABLE 1 - AUTHORIZED PLACE OF USE

FROM

то

т	R	S	QQ	Acres Available	т	R	S	QQ	Acres Available	

RECEIVED

OWRD

/ Priority # Date 1926 & 1927 1926 & 1927	Use IRR IRR	TWP	RNG	LEGAL I	QQ	DLC	Gov't Lot	Tax Lot	Acres	User Name
# Date 1926 & 1927	IRR	16		SEC	QQ	DLC	1000000	Tax Lot	Acres	User Name
			44							
			44							
1926 & 1927	IRR	10		31	SESW			5700	1.60	Erstrom, Pat
		16	44	31	SWSE			5700	0.60	Erstrom, Pat
										Erstrom, Pat
1926 & 1927	IRR	16	44	31	SWSE			5700	0.60	Erstrom, Pat
	1926 & 1927 1926 & 1927 1926 & 1927									

TABLE 1 - PROPOSED PLACE OF USE

56

140

RECEIVED

JUL 2 8 2022

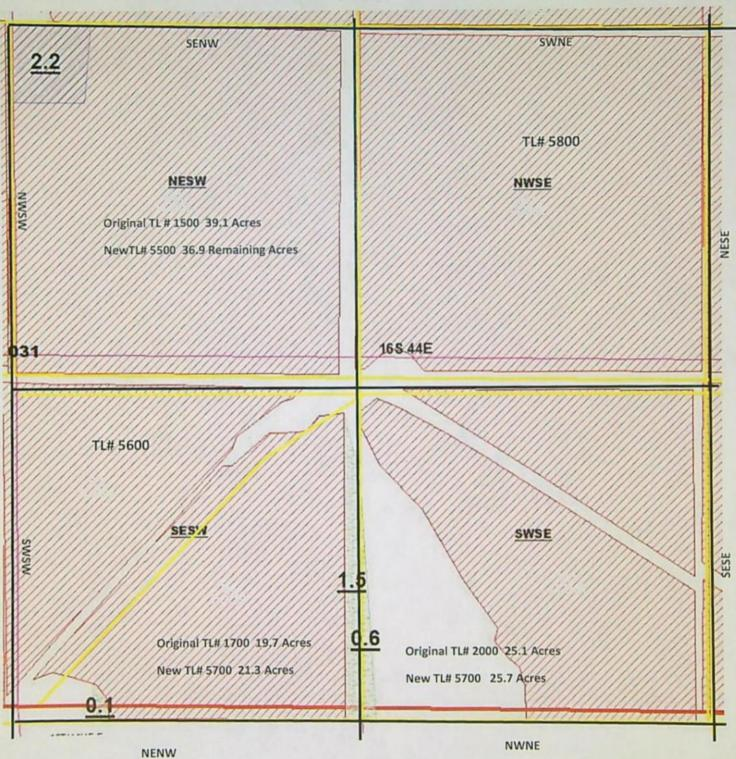
OWRD

Vale Oregon Irrigation District



T 16 R 44 Sec 31

Erstrom, Pat



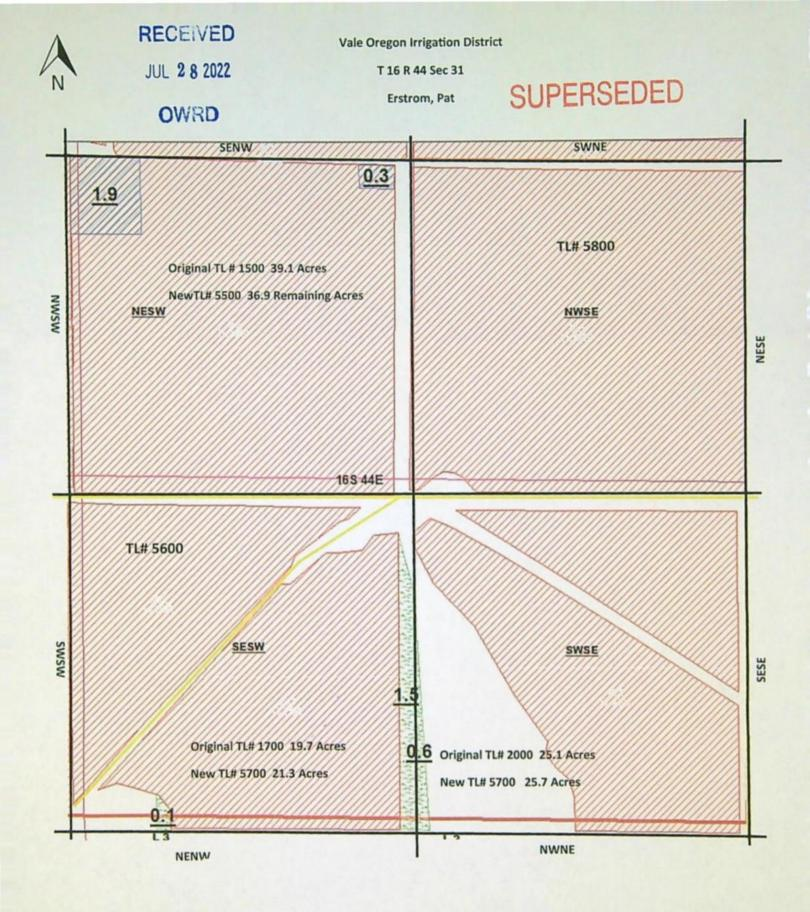
 Legend


 PE_Remaining_83.9 Acres

 PE_OFF_ 2.2 Acres TL #5500

 PE_ON_2.2 Acres TL #5700

		On	Off	
Certificate:	74080 (IR) 74081 (IS)	2.2 ac	2.2 ac	





			On	Off	
14	Certificate: 056	74080 (IR) 74081 (IS)	2.2 ac	2.2 ac	

A Main 🛛 Help

Oregon Water Resources Department Transfer Fee Calculation for Permanent District Transfer O Return

Today's Date:	Monday, July	18, 2022				Fee Calculation
Base Fee (incl	udes one type	of change to one	water right for up	to 1 cfs)		\$1,360.00
Enter total nu	mber of water	rights included in	transfer. 1			\$0.00
Check this	box if you prop	pose to change th	e place of use for	a NON-irrigation use.		
Check this	box if you prop	pose to change th	e place of use for	an irrigation use		
(If a suppleme	ental certificate		same land as an ir	ncluded primary right, only ng (to a "like" primary.) If certificate does OR not list cfs,enter 1/ cfs per acre	list the primary.) Transfer cfs	
74080	32000	2.2	800		0.055]
	1		1			
Contraction of the second						
-	-	-	-			
		presentation in the second		and the second second		j
	E		provide a second	provide and provide and a]
-	I management		la contraction de la contracti			1
Total Transfor	CES(rounded	up to the next wh	ole cfs)-1.00			
	Crotrounded	up to the next wi	iolo (ioj, 1.00			
Subtotal:						\$1,360.00

RECEIVED JUL 2 8 2022

OWRD

Checklist for District Transfer Intake – Division 385

-14056

Permanent or Non-Use district transfers are for POU ONLY.

<u>Temporary</u> district transfers can include changes in POD/POA (to facilitate a change in POU) and are limited to a single year.

Please assure a "Supplemental Form A" is included for each water right involved, and that all required attachments are completed and included,

Note: Generally speaking, we prefer not to return district applications for deficiencies; if it is questionable, please check with the District Transfer Program advisor before returning the application.

Identify the type of district transfer application. (Note: a "District Notice" is not an application, but at the after the end of the irrigation season, District Permanent Applications may include copies of prior District Notices.)

Sometimes districts inadvertently use parts of two different types of transfer forms when filing. If not sure if a district is submitting a Transfer Notice or a District Transfer, or if not sure if a district is submitting a District Temporary or District Permanent Transfer, or not sure if a district is submitting a regular transfer or a District Transfer, **please contact Ann or Joan**.

Is the use proposed for transfer irrigation or supp'l irrigation? If not please contact Ann or Joan.

These items need to be included in the district transfer application:

Transfer Application communicating rights affected and includes signature.

POU listing - both "authorized/from" and "proposed/to". Multiple formats accepted.

POD/POA listing - if temporary - both "authorized/from" and proposed/to"

Land Use Information Form – <u>Not required if</u> (a) for place of use change only (b) existing and proposed water use is located entirely w/in EFU or w/in an irrigation district (c) The change does not involve the placement or modification of structures, including but no limited to water diversions, impoundments, distribution facilities, water wells and well houses and (d) application involves irrigation water uses ONLY.

Maps - – both "authorized/from" and "proposed/to" (From and to can be on same map.) NOTE- districts are authorized to submit the maps in multiple digital formats and often submit maps via email. If maps are not submitted, please contact Ann or Joan.

Appropriate Fees

n

4

70

See Ann 7.2 Acres