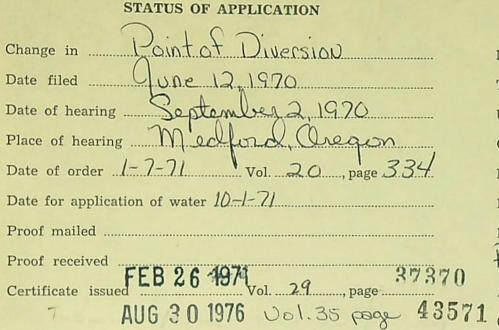


2403



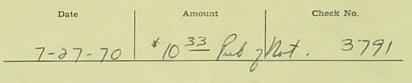
DESCRIPTION OF WATER RIGHT

Name of stream E. FK. Evans Creek Trib. of . County of)rrigation 0 Use Quantity of water 0.335 cts No. of acres Mayfield Name of ditch 1888 Date of priority Finis Mayfield In name of Roque River Adjudication, Vol. 4, page 18. col. 2 Certificate cancelled shu Notation made on record by

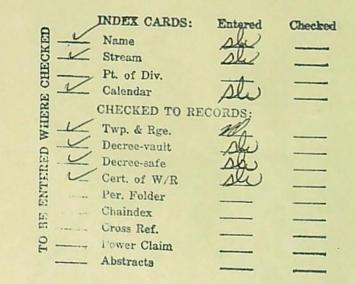
Date Amount Receipt No. 6/12/70 2500 192114 6/12/70 35.030N 19245 TOTAL 19245 7-27-70 81 Cert. Fee

FEES PAID

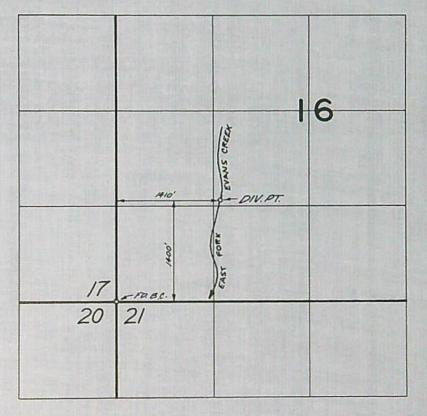
FEES REFUNDED



REMARKS



T. 34 S. R. 2 W. W.M.



FINAL PROOF SURVEY

TRANSFER No. 24-03 Application No. _____ Permit No. _____ IN NAME OF

MILO & FRANCES HANKS

Surveyed JULY 30 19.74, by D. NORBY

PTS 1974 B CRK

	Court-1M-12-43
	STATE OF OREGON
	CERTIFICATE OF WATER RIGHT This Is to Certify, That Finis Mayfield
	of Beagle , State of Oregon , has a right to the use of the waters of East Fork Evans Creek, a tributary of Evans Creek
	for the purpose of irrigation of the acres and Domestic and Stock use
	and that said right has been confirmed by decree of the Circuit Court of the State of Oregon for Jackson County, and the said decree entered of record at Salem, in the Order Record of the STATE ENGINEER, in Volume 4, at page 1; that the priority of the right thereby confirmed dates from 1888;
	that the amount of water to which such right is entitled, for the purposes aforesaid, is limited to an amount actually beneficially used for said purposes, and shall not exceed Second. (Pt of Div. located) with NESMING of Section 16, Jo. 345, R. Z. V. M. Div. Pt., located. 300 ft. S. & 1200 ft. W. from N/4 Cor. Sec. 16 A description of the lands irrigated under such right, and to which the water is appurtenant (or, if for other purposes, the place where such water is put to beneficial use), is as follows:
	 30 10 acres in SE¹ SW¹ 5 acres in SW¹ SW¹ 5 acres in SE¹ NW¹ 6.0 19 acres in NE¹ SW¹ 1 acre in NW¹ SW¹ 1 acre in NW¹ SW¹ T. 34 S., R. 2 W., W. M.
	Ficate of water right issued to <u>Finis Marfield</u> and recorded at page <u>$/6/52$</u> , $\frac{13}{2000}$, State Record of Water Right Certificates, confirms the right to the use of $\frac{13}{2000}$, $\frac{1}{2} \frac{5}{1000} \frac{1}{40^2}$ acres. A change in the right to the use of water appendent for irrigation of <u>40^2</u> acres. Subsequently, the point of diversion and the right to
water	ior irrigation of <u>70-</u> acres. Subsequently, the point of diversion and ment to

the use of water appurtenant to 20° acres was transforred by order of the State Engineer the

entered <u>Jonvery</u> 7, 19 <u>71</u>. This certificate is issued to confirm the remaining right to $D_{mn} \notin S \cdot I_{oc} \not L_{u} s \not z$ the use of water for irrigation and supersedes the certificate heretofore issued to

Finis Mayfield

And said right shall be subject to all other conditions and limitations contained in said decree. The right to the use of the water for the purposes aforesaid is restricted to the lands or place of use herein described.

WITNESS the signature of the State Engineer, affixed

this 39 day of September

. 19 49 .

GHAS. E. STRICKLIN

State Engineer

Recorded in State Record of Water Right Certificates, Volume 33, page 16152

Court-1M-12-43 STATE OF OREGON COUNTY OF JACKSON CERTIFICATE OF WATER RIGHT & Frances Hanks Citis 23 to Certify, That 20257 Evans Creek Rd., Central Point , has a right to the use of of Pencio , State of Oregon the waters of East Fork Evans Creek, a tributary of Evans Creek for the purpose of irrigation of garage and Bonestic and Stock use and that said right has been confirmed by decree of the Circuit Court of the State of Oregon for County, and the said decree entered of record at Salem, in the Order Record of the STATE ENGLNEER, in Volume 4, at page 1; that the priority of the right thereby confirmed dates from 1883; that the amount of water to which such right is entitled, for the purposes aforesaid, is limited to an amount actually beneficially used for said purposes, and shall not exceed cubic for per second. (Pt of Div. located) within NE's this of Section 16, Tp. 345, R. 2 V., V.M. Die Pl, locate 1 300 (1. S. & 1200 (1. W. Croin N /4 Corr Sec. A description of the lands irrigated under such right, and to which the water is appurtenant (or, if for other purposes, the place where such water is put to beneficial use), is as follows: 1400' N & 1410' E SW COR Sec 16 5) 3.0 10 cores in Su Sug ceres in SW a 8. cores in C acres in Mil Sur l core in Mil Sur Section 16, 13 SESW 7 T. 34 S., R. 2 W., W. M. This certificate is issued to confirm a change in pt of d:v approved by an order of the State Engineer entered $\frac{1971}{1971}$, and supersedes certificate of water right heretofore issued to Finns May field, and recorded at page 16152, Volume , State Record of Water Right Certificates. Timis Maxfreta And said right shall be subject to all other conditions and umitations contained in suite access. The right to the use of the water for the purposes aforesaid is restricted to the lands or place of use herein described. WITNESS the signature of the State Engineer, affixed , 19 49. this 35 day of September Gillo De State Engineer Recorded in State Record of Water Right Certificates, Volume 🚙 , page 10152

BEFORE THE STATE ENGINEER OF OREGON

Jackson County

IN THE MATTER OF THE APPLICATION) OF MILO K. AND FRANCES JEAN HANKS) FOR THE APPROVAL OF A CHANGE IN) POINT OF DIVERSION OF WATER FROM) EAST FORK EVANS CREEK)

1217

ORDER APPROVING TRANSFER NO. 2403

On June 12, 1970, Milo K. and Frances Jean Hanks filed an application in the office of the State Engineer for the approval of a change in point of diversion of water from East Fork Evans Creek, pursuant to the provisions of ORS 540.510 to 540.530.

By Decree of the Circuit Court for Jackson County, Oregon, entered April 26, 1919, In the Matter of the Determination of the Relative Rights to the Use of the Waters of Rogue River and its Tributaries, a water right was established in the name of Finis Mayfield for the use of the waters of East Fork Evans Creek for the irrigation of, among other lands, 13.0 acres in NE% SW% and 7.0 acres in SE% SW%, Section 16, Township 34 South, Range 2 West, W.M., with a date of priority of 1888. This right is evidenced by certificate recorded at page 16152, Volume 13, State Record of Water Right Certificates. These lands are irrigated by means of the Mayfield Ditch from a point of diversion located 300 feet south and 1200 feet west from the N% corner of Section 16 being within the NE% NW% of Section 16, Township 34 South, Range 2 West, W.M.

The applicants herein, owners of the lands above described, propose to irrigate these lands from a point of diversion to be located 1150 feet south and 1500 feet east from the W% corner of Section 16 being within the NE% SW% of Section 16, Township 34 South, Range 2 West, W.M.

Notice of the filing of the application was given by publication

setting forth a time and place certain for hearing objections to the proposed change in point of diversion of water, if any there were, namely: at the county courthouse in Medford, Oregon, on September 2, 1970, at 9:30 a.m. The notice was published in the <u>Ashland Daily</u> <u>Tidings</u>, a newspaper printed and having general circulation in Jackson County, Oregon, for a period of three weeks in the issues of July 10, 17, and 24, 1970. The date set for hearing in said notice was not less than thirty days after the last publication of the notice.

Mr. David C. Hendrix, Watermaster of District No. 13, has filed a report to the effect that the proposed change in point of diversion of water may be made without injury to existing rights.

No objections having been filed and it appearing that the proposed change in point of diversion of water may be made without injury to existing rights, the application should be approved.

NOW, THEREFORE, it hereby is ORDERED that the change in point of diversion of water from East Fork Evans Creek, to-wit:

> From a point located 300 feet south and 1200 feet west from the N¼ corner of Section 16 being within the NE¼ NW¼ of Section 16, Township 34 South, Range 2 West, W.M.

To a point to be located 1150 feet south and 1500 feet east from the WX corner of Section 16 being within the NE% SW% of Section 16, Township 34 South, Range 2 West, W.M.

for the irrigation of 13.0 acres in NE% SW% and 7.0 acres in SE% SW%, Section 16, Township 34 South, Range 2 West, W.M., with a date of priority of 1888, is approved.

It is FURTHER ORDERED that the construction work shall be completed and the change in point of diversion of water made on or before October 1, 1971.

It is FURTHER ORDERED that the quantity of water diverted at the new point of diversion shall not exceed the quantity of water available at the old point of diversion and shall not exceed 0.335

cubic foot per second.

- - -

It is FURTHER ORDERED that the following provisions shall be effective when in the judgement of the watermaster it becomes necessary to install headgates and measuring devices.

> That the diversion works shall include an in-line flow meter, a weir, or other suitable device for measuring the water to which the applicant is entitled.

That the type and plans of the measuring device be approved by the watermaster before the beginning of construction work and that the weir or measuring device be installed under the general supervision of said watermaster.

It is FURTHER ORDERED that certificate of water right heretofore issued to Finis Mayfield and recorded at page 16152, Volume 13, State Record of Water Right Certificates, is canceled and in lieu thereof a new certificate be issued covering the balance of the lands not involved in this proceeding and upon receipt of proof satisfactory to the State Engineer of completion of the authorized change in point of diversion, a certificate of water right shall be issued to Milo K. and Frances Jean Hanks confirming said change in point of diversion.

Dated at Salem, Oregon, this 7th day of January, 1971.

/s/ CHRIS L. WHEELER State Engineer

STATE OF OREGON

COUNTY OF JACKSON

CERTIFICATE OF WATER RIGHT

This Is to Certify, That .Finis Mayfield

of Beagle

, State of Oregon

, has a right to the use of

the waters of East Fork Evans Creek, a tributary of Evans Creek

for the purpose of irrigation of 40 acres and Domestic and Stock use

and that said right has been confirmed by decree of the Circuit Court of the State of Oregon for Jackson County, and the said decree entered of record at Salem, in the Order Record of the STATE ENGINEER, in Volume 4, at page 1; that the priority of the right thereby confirmed dates from 1888;

that the amount of water to which such right is entitled, for the purposes aforesaid, is limited to an amount actually beneficially used for said purposes, and shall not exceed 0.67 cubic foot per second.

A description of the lands irrigated under such right, and to which the water is appurtenant (or, if for other purposes, the place where such water is put to beneficial use), is as follows:

3.0 10 acres in SE¹/₄ SW¹/₄. - 7.0
5 acres in SW¹/₄ SW¹/₄
5 acres in SE¹/₄ NW¹/₄.
6.0 19 acres in NE¹/₄ SW¹/₄. - 13.0
1 acre in NW¹/₄ SW¹/₄.
Section 16,
T. 34 S., R. 2 W., W. M.

And said right shall be subject to all other conditions and limitations contained in said decree. The right to the use of the water for the purposes aforesaid is restricted to the lands or place of use herein described.

WITNESS the signature of the State Engineer, affixed

this 30 day of September , 1949.

,---

CHAS. E. STRICKLIN

State Engineer

Recorded in State Record of Water Right Certificates, Volume 13 , page 16152

FIDAVIT OF PUBLICATION

SS.

TATE OF OREGON.

County of Jackson,

I, Claudia M., Horton ..., being first duly sworn, depose and say that I am the printer of the ASHLAND TIDINGS, a daily newspaper of general circulation, printed and published in Ashland, in the aforesaid county and state; that such newspaper is made up of at least four pages of five columns of at least 17¾ inches in depth, or if smaller pages, then comprising an equivalent amount of type matter; that said newspaper was regularly and uninterruptedly published for at least one year immediately proceeding the first publication of the attached notice, and has more than 200 bona fied subscribers within the county in which it is published; that the notice of which the one hereto attached is a true and correct copy, viz;

NOTICE OF FILING APPLICATION FOR A CHANGE IN POINT OF DIVERSION OF WATER

Notice is given hereby that Milo K. and Frances Jean Hanks have filed an application for the approval of a change in point of diversion of water from East Fork Evans Creek.

In the Rogue River Adjudication proceedings a water right was established in the name of Finis Mayfield for the use of the waters of East Fork Evans Creek for the irrigation of, among other lands, 13.0 acres in NE¼ SW¼ and 7.0 acres in SE¼ SW¼, Sec. 16, T. 34 S., R. 2 W., W.M., with a date of priority of 1888. These lands are irrigated by means of the Mayfield Ditch from a point of diversion located 300 ft. S and 1200 ft. W from the N1/4 corner of Sec. 16 being within the NE1/4 NW1/4 of Sec. 16, T. 34 S., R. 2 W., W.M. -The applicants herein, owners of the

lands above described, propose to irrigate these lands from a point of diversion to be loated 1150 ft. S and 1500 ft. E from the W1/4 corner of Sec. 16 being within the NE¼ SW¼ of Sec. 16, T. 34 S., R. 2 W., W.M. All persons interested are notified

hereby that a hearing will be held at the county courthouse at Medford, Oregon, on September 2, 1970, at 9:30 a.m. All objections to the proposed change, if any there are, will be heard at said time and place. Any and all objections shall be prepared in writing, one copy to be served on Milo K. and Frances Jean Hanks, 20257 Evans Creek Road, Central Point, Oregon, and one copy filed with the State Engineer, Salem, Oregon, together with a \$5 filing fee at least 10 days prior to the date set for hearing. If no objections are filed, the application may be approved by the State Engineer without a hearing.

Dated at Salem, Oregon, this 29th day of June, 1970. CHRIS L. WHEELER State Engineer

spaper once a week for nencing with the issue and ending with the ... 197.0.... .22.01.

egal rate was made for

et an. of J.m. 19.7.0. n. Hand.

July 10, 17, 24 -Notary Public for Oregon.

(My commission expires SEPT, .2, 1972......)

was published in the regu successiv dated the ... 19.51 ... d issue dated ... 21, th ...

That the price actual That a reduction of \$ charitable purposes.

Subscribed and swor

FIDAVIT OF PUBLICATION

SS.

TATE OF OREGON.

County of Jackson,

I. Claudia M. Horton ..., being first duly sworn, depose and say that I am the printer of the ASHLAND TIDINGS, a daily newspaper of general circulation, printed and published in Ashland, in the aforesaid county and state; that such newspaper is made up of at least four pages of five columns of at least 17¾ inches in depth, or if smaller pages, then comprising an equivalent amount of type matter; that said newspaper was regularly and uninterruptedly published for at least one year immediately proceeding the first publication of the attached notice, and has more than 200 bona fied subscribers within the county in which it is published; that the notice of which the one hereto attached is a true and correct copy, viz;

NOTICE OF FILING APPLICATION FOR A CHANGE IN POINT OF DIVERSION OF WATER

Notice is given hereby that Milo K. and Frances Jean Hanks have filed an application for the approval of a change in point of diversion of water from East Fork Evans Creek.

In the Rogue River Adjudication proceedings a water right was established in the name of Finis Mayfield for the use of the waters of East Fork Evans Creek for the irrigation of, among other lands, 13.0 acres in NE1/4 SW1/4 and 7.0 acres in SE1/4 SW1/4, Sec. 16, T. 34 S., R. 2 W., W.M., with a date of priority of 1888. These lands are irrigated by means of the Mayfield Ditch from a point of

Ashland Junior High School. at 8:30 and little league at 9:30, at Thursday mornings, with T-Ball The teams play on Tuesday and

Kieling, a double. triple and double; and Matt Levison, a homer; Joe Sayre, a homer and triple; Rick Cottle, a homer and double; Mark homers; Kevin Krumdieck, a were Dan Fortmiller, with two Leading hitters in the games 1-8

was published in the regular and entire issue of said newspaper once a week for

That the price actually charged for this notice was \$... 22, 67...... That a reduction of \$. None..... from the legal rate was made for charitable purposes. dauden la

Subscribed and sworn to before me this, R. 4, day of J. 1970. . Anton . M. Agood

Notary Public for Oregon.

. Mexten ...

(My commission expires SEP.I, .2, 1972.....)