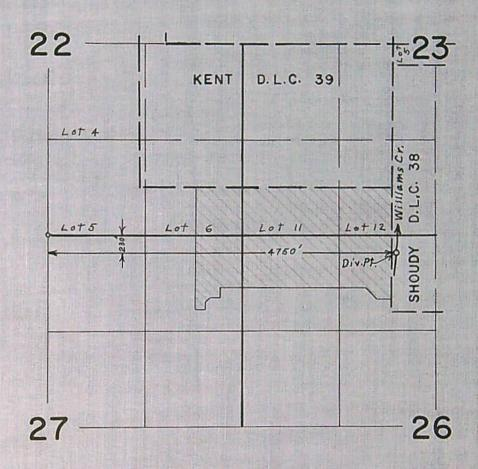
2413

		1110				
STATUS OF APPLICATION	DESCRIPTION O	FEES PAID				
		<u> </u>	Date	Amount	Receipt No.	
Change in Point of Diversion	Name of stream	ams Creek	7/6/70	25.00	19848	
Date filed 6,1970 ember 17	Trib. of		7/6/20	30.00 PON	19849	
Date of hearing September 3,1970	Use Orrigation		TOTAL			
Place of hearing Tranta Lass Oregon	Quantity of water 0.47c+5 No. of acres 36= Name of ditch Dixon - Sparlin Ditch		12-8-70	\$1 Cert. Fee	From Pub	
Date of order 1-20-71 Vol. 20 , page 357			10-28-76	1.00	56642	
Date for application of water 10-1-7/	Date of priority 6 Uly 15, 1913			FEES REFUNDED		
Proof mailed	In name of Mary Junha	- J.H. Gotcher - J.H. Miller - arlin - Albert Bigelow	Date	Amount	Check No.	
Proof received	Adjudication, Vol, page		12-8-70	\$6.19 Pub. 71	lot 4001	
Certificate issue MAR 29 1971 _{Vol.} 29 page 37485 Field For ADD 1976 36 43998 45404	App. No. 3084 Per. No. 188 Cert. No. 7059			0		
Certificate issue NUV 23 1976 36 43998 Field For APR 12 1978 71 37 45404	Certificate cancelled					
AFR 12 1710/12 5	Notation made on record by	slu ,				
			INDE	X CARDS: Entered	Checked	
			Nam	N) 1		
REMARKS			Street Street			
			HO Pt. o	of Div.		
		%	0	CKED TO RECORDS:		
			Twp		_	
		11016	Deci	ree-safe		
		W.R.I.S.	Cert	Folder NW		
		Assembled 3/31/85 by CLD	Cha	-1-		
		Enteredby	— Cro.	er Claim		
		Verifiedby	Abs	tracts	, =	

T.38S. R.5W. W.M.



FINAL PROOF SURVEY

Application No. Permit No. 2413

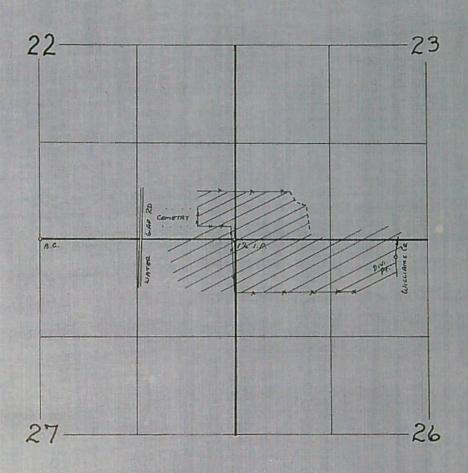
NAME OF

HENRY L. & WANDA G. McALMOND

May 22, 1975 L. E. Gould

Surveyed Oct. 4, 1974, by Larry M. Toll

T. 38 S., R. 5 W., W. M.



FINAL PROOF SURVEY

Application No	NAME	Permit I	No	
FIELD	Copy	FOR	Re-I	۵
Surveyed	19	by		

STATE OF OREGON

COUNTY OF

JOSEPHINE

CERTIFICATE OF WATER RIGHT

This Is to Certify, That

H. L. MCALMOND

of 16955 Water Gap Rd., Williams , State of Oregon, 97544 , has made proof to the satisfaction of the Water Resources Director, of a right to the use of the waters of Williams Creek

a tributary of Applegate River irrigation of 36.2 acres

for the purpose of

under Permit No. E-188 and that said right to the use of said waters has been perfected in accordance with the laws of Oregon; that the priority of the right hereby confirmed dates from

that the amount of water to which such right is entitled and hereby confirmed, for the purposes aforesaid, is limited to an amount actually beneficially used for said purposes, and shall not exceed 0.47 cubic foot per second

or its equivalent in case of rotation, measured at the point of diversion from the stream. The point of diversion is located in the NE +NWA as prai w/m Shoudy DLC 38 Sec 26 T385 R5W WM; 230'5 & 4750'E from the N/4 cor Sec 27

The amount of water used for irrigation, together with the amount secured under any other right existing for the same lands, shall be limited to one-eightieth of one cubic foot per second per acre,

conform to such reasonable rotation system as may be ordered by the proper state officer. A description of the place of use under the right hereby confirmed, and to which such right

is appurtenant, is as follows:

3.0 acres SE' SE' Section 22 12.0 acres SW4 SW4 Section 23 21.2 acres NW4 NW4 Section 26

T 28 S. R. 5 W. W. M.

This certicate is issued to correct & supersede certificate of water right recorded on page 43998, Volume 36, SRWRE so as to describe the point of diversion.

The issuance of this superseding certificate does not confirm the status of the water right in reference to ONS 540.610.

James E. Sexson

Water Resources Director

STATE OF OREGON


COUNTY OF JOSEPHINE

CERTIFICATE OF WATER RIGHT

OLIVIII ICAIL OF WATER MIGHT
H. L. McAlmond
This is to Certify, That GEORGE SPARLIN AND ALBERT BIGELOW
of Provolt Williams, State of Oregon 97544, has made proto the satisfaction of the STATE ENGINEER of Oregon, of a right to the use of the waters Main Williams Creek
a tributary of for the purpose of Irrigation 36.2 accounder Permit No. E 188 of the State Engineer, and that said right to the use of said water has been perfected in accordance with the laws of Oregon; that the priority of the right here confirmed dates from July 15, 1913:
that the amount of water to which such right is entitled and hereby confirmed, for the purpos aforesaid, is limited to an amount actually beneficially used for said purposes, and shall not exceed on the per second;
The use hereunder for irrigation shall conform to such reasonable rotation system as may ordered by the proper state officer. The amount of water used for irrigation, together with the amount secured under any oth right existing for the same lands, shall be limited to one-eightieth of one cubic foot per second p acre, or its equivalent in case of rotation. A description of the lands irrigated under the right hereby confirmed, and to which su right is appurtenant (or, if for other purposes, the place where the water is put to benefice use), is as follows: 3 acres in SEISE, Section 22, 12 acres in SEISE, Section 23
23 acres in NE NW. 40 acres in NW NW. 30 acres in SW NW. 22 acres in SE NW. 10 acres in NE SW. 40 acres in NW SW. 30 acres in SW SW. 5 acres in SE SW. Section 26, T. 38 S. R. 5 W. W. M., being a total of 215 acres, in Josephine County, Oregon.
3.0 SESE Sec Z 2
12.0 SWSW
Sec23
tof div. for 25.6 oc. of above 21.2 NWNW
5p. Or. Vot. 7, p. 3+2 Sec 26

This certificate is issued to confirm a change in of of div approved by

This certificate is issued to confirm a change in of of oil approved by an order of the State Engineer entered entered



BEFORE THE STATE ENGINEER OF OREGON Josephine County

IN THE MATTER OF THE APPLICATION
OF WILLIS R. NEWSOM FOR THE APPROVAL OF A CHANGE IN POINT OF
DIVERSION OF WATER FROM WILLIAMS
CREEK

ORDER APPROVING TRANSFER NO. 2413

On July 6, 1970, Willis R. Newsom filed an application in the office of the State Engineer for the approval of a change in point of diversion of water from Williams Creek, pursuant to the provisions of ORS 540.510 to 540.530.

Certificate of water right issued to Mary J. John, J. F.

Gotcher, J. H. Miller, George Sparlin and Albert Bigelow and recorded at page 7059, Volume 7, State Record of Water Right Certificates, confirms a right to the use of not to exceed 2.70 cubic feet per second of water from Williams Creek for the irrigation of, among other lands, 3.0 acres in SE% SE%, Section 22, 12.0 acres in SW% SW%, Section 23, and 21.2 acres in NW% NW%, Section 26, Township 38 South, Range 5 West, W.M., with a date of priority of July 15, 1913. These lands are irrigated by means of the Dixon-Sparlin Ditch from a point of diversion located 680 feet north and 200 feet east from the SW corner of Section 35 being within the SW% SW% of Section 35, Township 38 South, Range 5 West. W.M.

The applicant herein, owner of the lands above described, proposes to irrigate these lands from a point of diversion to be located 250 feet south and 200 feet west from the N% corner of Section 26 being within the NE% NW% of Section 26, Township 38 South, Range 5 West, W.M.

Notice of the filing of the application was given by publication setting forth a time and place certain for hearing objections

to the proposed change in point of diversion of water, if any there were, namely: at the county courthouse in Grants Pass, Oregon, on Movember 17, 1970, at 9:30 a.m. The notice was published in the Illinois Valley News, a newspaper printed and having general circulation in Josephine County, Oregon, for a period of three weeks in the issues of September 24, October 1 and 8, 1970. The date set for hearing in said notice was not less than thirty days after the last publication of the notice.

Mr. Robert B. Steimer, Watermaster District No. 14, has filed a report to the effect that the proposed change in point of diversion may be made without injury to existing rights.

No objections having been filed and it appearing that the proposed change in point of diversion may be made without injury to existing rights, the application should be approved.

NOW, THEREFORE, it hereby is ORDERED that the proposed change in point of diversion of water from Williams Creek, to-wit:

From a point located 680 feet north and 200 feet east from the SW corner of Section 35 being within the SW% SW% of Section 35, Township 38 South, Range 5 West, W.M.

To a point to be located 250 feet south and 200 feet west from the N¼ corner of Section 26 being within the NE¼ NW¼ of Section 26, Township 38 South, Range 5 West, W.M.

for the irrigation of 3.0 acres in SE% SE%, Section 22, 12.0 acres in SW% SW%, Section 23, and 21.2 acres in NW% NW%, Section 26, Township 38 South, Range 5 West, W.M., with a date of priority of July 15, 1913, is approved.

It is FURTHER ORDERED that the construction work shall be completed and the change in point of diversion of water made on or before October 1, 1971.

It is FURTHER ORDERED that the quantity of water diverted at the new point of diversion shall not exceed the quantity of water

available at the old point of diversion and shall not exceed 0.47 cubic foot per second.

It is FURTHER ORDERED that the following provisions shall be effective when in the judgement of the watermaster it becomes necessary to install headgates and measuring devices.

That the diversion works shall include an in-line flow meter, a weir, or other suitable device for measuring the water to which the applicant is entitled.

That the type and plans of the measuring device be approved by the watermaster before the beginning of construction work and that the weir or measuring device be installed under the general supervision of said watermaster.

It is FURTHER ORDERED that certificate of water right heretofore issued to Mary J. John, J. F. Gotcher, J. H. Miller, George
Sparlin and Albert Bigelow and recorded at page 7059, Volume 7, State
Record of Water Right Certificates, is canceled and in lieu thereof
a new certificate be issued covering the balance of the lands not
involved in this proceeding and upon receipt of proof satisfactory
to the State Engineer of completion of the authorized change in point
of diversion, a certificate of water right shall be issued to Willis
R. Newsom confirming the change in point of diversion.

Dated at Salem, Oregon, this 20th day of January, 1971.

/s/ CHRIS L. WHEELER State Engineer

STATE OF OREGON

Superseded by

COUNTY OF JOSEPHINE

COUNTY OF

CERTIFICATE OF WATER RIGHT

This is to Certify, That

MARY J. JOHN, J. H. GOTCHER, J. H. MILLER, GEORGE SPARLIN, AND ALBERT BIGELOW

of Provolt , State of Oregon , has made proof to the satisfaction of the STATE ENGINEER of Oregon, of a right to the use of the waters of Main Williams Greek 178.8 Provolt , has made proof

a tributary of ----- for the purpose of Irrigation of under Permit No. E 188 of the State Engineer, and that said right to the use of said waters has been perfected in accordance with the laws of Oregon; that the priority of the right hereby confirmed dates from July 15, 1913;

that the amount of water to which such right is entitled and hereby confirmed, for the purposes aforesaid, is limited to an amount actually beneficially used for said purposes, and shall not exceed and oubic feet per second; 2,245 2.25

The use hereunder for irrigation shall conform to such reasonable rotation system as may be ordered by the proper state officer.

The amount of water used for irrigation, together with the amount secured under any other right existing for the same lands, shall be limited to one-eightieth of one cubic foot per second per acre, or its equivalent in case of rotation.

A description of the lands irrigated under the right hereby confirmed, and to which such right is appurtenant (or, if for other purposes, the place where the water is put to beneficial use), is as follows:

23 acres in NELWA, 40 acres in NWINWA, 30 acres in SWINWA, 22 acres in SELWA, 10 acres in NELWA, 50 acres in SWINWA, 5 acres in SELWA, Section 26, T. 38 S. R. 5 W. W. M., being a total of 215 acres, in Josephine County, Oragon . 1 heren 3. 17 . orden et house

23° acres in HE4NW4

18 E ES " NHA NW4

03 STANWA

03 STANWA

04 STANWA

18 S 300 4 4 5 W4 5W4 " SE4 5x04 Vand - Sp. Od. val. 7 p. 34 24 Sec 26 T 385 R. 5 W. W.M.

D.v.Pt Swasn'A Sec 35, Lot 1 (NE' NW') Sec. 26 T 385 R 5 W.W.M.

D.v.Pts loc: 680' N & 200' E from the Sw Cor Sec. 35 8; 250' N.

\$150' W from 514 Sec. SECor. Lot 1 (NE' NW') Sec. 21

Certificate of water right issued to George Sparlin & Albert Bige low and recorded at page 7059

approved irrigation of 362 acres was changed by order of the State Engineer entered January 20, copportuent to

-RHEA LUPER

State Engineer.

Recorded in State Record of Water Right Certificates, Volume 7, page 7059

2.70 . 0.455 2.245 2.15 363 170 0

PROPERTY OF STREET

State Fraincer.

LEGAL NOTICE

NOTICE OF FILING APPLICATION FOR A CHANGE IN POINT OF DIVERSION OF WATER

Notice is given hereby that Willis R. Newsom has filed an application for the approval of a change in point of diversion of water from Williams Creek.

Certificate of water right issued to Mary J. John J. H. Gotcher, J. H. Miller, George Sparlin and Albert Bigelow and recorded at page 7059, Volume 7, State Record of Water Right Certificates, confirms a right to the use of 2.70 cubic feet per second of water from Williams Creek for the irrigation of, among other lands, 3.0 acres in SE¼ SE¼, Sec. 22, 12.0 acres in SW1/4 SW1/4, Sec. 23, and 21.2 acres in NW1/4 NW1/4, Sec. 26, T. 38 S., R. 5 W., W.M., with a date of priority of July 15, 1913. These lands are irrigated by means of the Dixon-Sparlin Ditch from a point of diversion located 680 ft. N and 200 fb. E from the SW corner of Sec. 35 being within the SW1/4 SW1/4 of Sec. 35, T. 38 S., R. 5 W., W.M.

The applicant herein, owner of the lands above described, proposes to irrigate these lands from a point of diversion to be located 250 ft. S and 200 ft. W from the N1/4 corner of Sec. 26 being within the NE¼ NW¼ of Sec. 26, T. 38 S., R. 5 W.,

W.M.

All persons interested are notified hereby that a hearing will be held at the county courthouse at Grants Pass, Oregon, on November 17, 1970, at 9:30 a.m. All objections to the proposed change, if any there are, will be heard at said time and place. Any and all objections shall be prepared in writing, one copy to be served on Willis R. Newsom, 18151 Williams Hwy., Grants Pass, Oregon, and one copy filed with the State Engineer, Salem. Oregon, together with a \$5 filing fee at least 10 days prior to the date set for hearing. If no objections are filed, the application may be approved by the State Engineer without a hearing.

Dated at Salem, Oregon, this 15th day of September, 1970. CHRIS L. WHEELER

State Engineer

21-3tc

Affidavit of Publication

STATE OF OREGON, County of Josephine I, Robert I. Grant , being first duly sworn, depose and say I am the foreman of the printers of the Illinois Valley News, a newspaper of general circulation printed and published at Cave Junction in the aforesaid county and state, as defined in Section 58, Oregon Laws, that local motice on filing apprication a printed copy of which is hereto annexed, was published in the entire issue of said newspaper for successive and consecutive .W.e.c.k.l.y. issues on the following dates: Sept 24,1970- Oct.1, & 8,1970 Subscribed and sworn to before me this of Closenter 1970 Notary Public for Oregon. (My Commission expires

STATE ENGINEER SALEM, OREGON

LEGAD NOTICE

NOTICE OF FILING APPLICATION FOR A CHANGE IN POINT OF DIVERSION OF WATER

Notice is given hereby that Willis R. Newsom has filed an application for the approval of a change in point of diversion of water from Williams Creek.

Certificate of water right issued to Mary J. John, J. H. Gotcher, J. H. Miller, George Sparlin and Albert Bigelow and recorded at page 7059, Volume 7, State Record of Water Right Certificates, confirms a right to the use of 2.70 cubic feet per second of water from Williams Creek for the irrigation of, among other lands, 3.0 acres in SE¼ SE¼, Sec. 22, 12.0 acres in SW1/4 SW1/4, Sec. 23, and 21.2 acres in NW4 NW4, Sec. 26, T. 38 S., R. 5 W., W.M., with a date of priority of July 15, 1913. These lands are irrigated by means of the Dixon-Sparlin Ditch from a point of diversion located 680 ft. N and 200 ft. E from the SW corner of Sec. 35 being within the SW1/4 SW1/4 of Sec. 35, T. 38 S., R. 5 W., W.M.

The applicant herein, owner of the lands above described, proposes to irrigate these lands from a point of diversion to be located 250 ft. S and 200 ft. W from the N¼ corner of Sec. 26 being within the NE¼ NW¼ of Sec. 26, T. 38 S., R. 5 W., W.M.

All persons interested are notified hereby that a hearing will be held at the county courthouse at Grants Pass, Oregon, on September 23, 1970. at 9:30 a.m. All objections to the proposed change, if any there are, will be heard at said time and place. Any and all objections shall be prepared in writing, one copy to be served on Willis R. Newsom, 18151 Williams Hwy., Grants Pass, Oregon, and one copy filed with a \$5 filing fee at least 10 days prior to the date set for hearing. If no objections are filed, the application may be approved by the State Engineer without a hearing.

Dated at Salem, Oregon, this 17th day of July, 1970.

CHRIS L. WHEELER State Engineer

Publish July 23, 30, and August 6, 1970

Affidavit of Publication

STATE OF OREGON,
County of Josephine

RECEIVED
SEP 14 1970
STATE ENGINEER
SALEM OREGON

RECEIVED
SEP 9 1970
STATE ENGINEER
SALEM, OREGON