# STATUS OF APPLICATION Change in Point of Diversion Date filed September 4, 1970 Date of hearing Marchen 12, 1970 Place of hearing Medford Ore Date of order 2-23.21 Vol. 20, page 426. Date for application of water 10-1-21Proof mailed Proof received Certificate issued Max. 29, 1971 Vol. 29, page 37482 5 mmy 11/1/219-30-50.35 43648


# DESCRIPTION OF WATER RIGHT

3443

Name of stream ENANS Creek Trib. of <u>County of Ackson</u> Use <u>Orrigation</u> Quantity of water <u>0.067cfs</u> No. of acres 4<sup>2</sup> Name of ditch <u>lesse</u> <u>Neathammer</u> Date of priority <u>May 1, 1899</u> In name of <u>Desse Neathammer</u> RequeRiver Adjudication, Vol. <u>13</u>, page <u>381</u> App. No. <u>Per. No.</u> <u>Cert. No. 32774</u> Certificate cancelled

## Notation made on record by .....


### FEES PAID



#### FEES REFUNDED

Date	Amount	Check No.
and the second se		

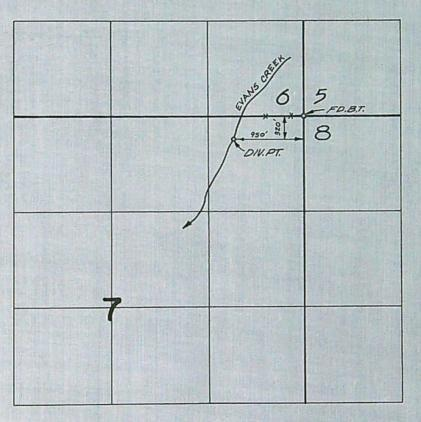
REMARKS



SP\*44048-119

CCB

# T. 35 S. R.3 W. W.M.



# FINAL PROOF SURVEY

TRANSFER No. 2443 Application No. \_\_\_\_\_ Permit No. \_\_\_\_\_ IN NAME OF

THEODORE B. CHENEY

Surveyed UULY 26. 1974, by . D. NORBY

#### STATE OF OREGON

COUNTY OF JACKSON

## CERTIFICATE OF WATER RIGHT

This Is to Certify, That

THEODORE B. CHENEY

of 265 Murphy Gulch Road, Rogue River , State of Oregon, 97537 a right to the use of the waters of Evans Creek

, has

a tributary of Rogue River irrigating 4.0 acres for the purpose of

and that said right has been confirmed by decree of the Circuit Court of the State of Oregon for Jackson County, and the said decree entered of record at Salem, in the Order Record of the WATER RESOURCES DIRECTOR, in Volume 16, at page 523; that the priority of the right thereby confirmed dates from May 1, 1899;

that the amount of water to which such right is entitled, for the purposes aforesaid, is limited to an amount actually beneficially used for said purposes, and shall not exceed 0.067 cubic foot per second.

The point of diversion is located in the NEX, Section 7, T. 35 S., R. 3 W., W.M., 320 feet South and 950 feet West from the NE Corner of Section 7.

A description of the place of use under the right, and to which such right is appurtenant, is as follows:

#### 4.0 acres NE% NE% Section 7 T. 35 S., R. 3 W., W. M.

This certificate is issued to confirm a change in point of diversion approved by an order of the State Engineer entered February 23, 1971 and together with certificate 37482 supersedes certificate of water right heretofore issued to Jesse Neathamer and recorded at Page 32774, Volume 24, State Record of Water Right Certificates.

And said right shall be subject to all other conditions and limitations contained in said decree. The right to the use of the water for the purposes aforesaid is restricted to the lands or place of use herein described., and is subject to the existing minimum flow policies established by the Water WITNESS the signature of the Water Resources Director, affixed

Policy Review Board.

1.

this date September 30 , 19 76.

James E. Sexaon

Water Resources Director

Recorded in State Record of Water Right Certificates, Volume 35 , page 43648

## BEFORE THE STATE ENGINEER OF OREGON Jackson County

IN THE MATTER OF THE APPLICATION ) OF THEODORE B. CHENEY FOR THE AP- ) PROVAL OF A CHANGE IN POINT OF ) DIVERSION OF WATER FROM EVANS ) CREEK )

ORDER APPROVING TRANSFER NO. 2443

On September 4, 1970, Theodore B. Cheney filed an application in the office of the State Engineer for the approval of a change in point of diversion of water from Evans Creek, pursuant to the provisions of ORS 540.510 to 540.530.

By Decree of the Circuit Court for Jackson County, Oregon, entered January 10, 1940, In the Matter of the Determination of the Relative Rights to the Use of the Waters of Rogue River and its Tributaries, a water right was established in the name of Jesse Neathammer for the use of the waters of Evans Creek for the irrigation of, among other lands, 4.0 acres in NE% NE%, Section 7, Township 35 South, Range 3 West, W.M., with a date of priority of May 1, 1899. This right is evidenced by certificate recorded at page 32774, Volume 24, State Record of Water Right Certificates. These lands are irrigated by means of the Jesse Neathammer Ditch from a point of diversion located 450 feet north and 200 feet west from the center % corner of Section 5 being within the SE% NW% of Section 5, Township 35 South, Range 3 West, W.M.

The applicant herein, contract purchaser of the lands above described, proposes to irrigate these lands from a point of diversion to be located 450 feet south and 1130 feet west from the NE corner of Section 7 being within the NE% NE% of Section 7, Township 35 South, Range 3 West, W.M.

Notice of the filing of the application was given by publication setting forth a time and place certain for hearing objections to the proposed change in point of diversion of water, if any there were, namely: at the county courthouse in Medford, Oregon, on November 12, 1970, at 9:30 a.m. The notice was published in <u>The Times</u>, a newspaper printed and having general circulation in Jackson County, Oregon, for a period of three weeks in the issues of September 18, 25, and October 2, 1970. The date set for hearing in said notice was not less than thirty days after the last publication of the notice.

Mr. David C. Hendrix, Watermaster of District No. 13, has filed a report to the effect that the proposed change in point of diversion of water may be made without injury to existing rights.

Lon and Hazel M. Chamberlain, contract sellers of the land involved, has submitted written approval of the change in point of diversion.

No objections having been filed and it appearing that the proposed change in point of diversion of water may be made without injury to existing rights, the application should be approved.

NOW, THEREFORE, it hereby is ORDERED that the change in point of diversion of water from Evans Creek, to-wit:

From a point located 450 feet north and 200 feet west from the center ¼ corner of Section 5 being within the SE¼ NW¼ of Section 5, Township 35 South, Range 3 West, W.M.

To a point to be located 450 feet south and 1130 feet west from the NE corner of Section 7 being within the NE% NE% of Section 7, Township 35 South, Range 3 West, W.M.

for the irrigation of 4.0 acres in NE% NE%, Section 7, Township 35 South, Range 3 West, W.M., with a date of priority of May 1, 1899, is approved.

It is FURTHER ORDERED that the construction work shall be completed and the change in point of diversion of water made on or before October 1, 1971.

It is FURTHER ORDERED that the quantity of water diverted

at the new point of diversion shall not exceed the quantity of water available at the old point of diversion and shall not exceed 0.067 cubic foot per second.

It is FURTHER ORDERED that the following provisions shall be effective when in the judgement of the watermaster it becomes necessary to install headgates and measuring devices.

> That the diversion works shall include an in-line flow meter, a weir, or other suitable device for measuring the water to which the applicant is entitled.

That the type and plans of the measuring device be approved by the watermaster before the beginning of construction work and that the weir or measuring device be installed under the general supervision of said watermaster.

It is FURTHER ORDERED that certificate of water right heretofore issued to Jesse Neathammer and recorded at page 32774, Volume 24, State Record of Water Right Certificates, is canceled, and in lieu thereof a new certificate be issued covering the balance of the lands not involved in this proceeding, and upon receipt of proof satisfactory to the State Engineer of completion of the authorized change in point of diversion, a certificate of water right shall be issued to Theodore 8. Cheney confirming said change in point of diversion.

Dated at Salem, Oregon, this 23rd day of February, 1971.

/s/ CHRIS L. WHEELER State Engineer

## AFFIDAVIT OF PUBLICATION

STATE OF OREGON 88. COUNTY OF JACKSON

I, Leland Morgan, being first duly sworn, depose and say that I am editor of The Times, a newspaper printed and published at Rogue River in Jackson County, State of Oregon; that the

Notice of Filing Application For A Change in Point of Water Diversion: Theodire B. Cheney

was published once a week in said newspaper for 3

consecutive weeks, and that publication dates were Sept.18,1970; Sept.25,1970; and Oct.2,1970.

Leland Worgen

Subscribed and sworn to before me this 3day of & cloker , 1970

Aarethy D. McOuat Notary Public of Oregon My commission expires 5-18 1972

ECEI STATE ENGINEER SALEM. OREGON

#### Notice of Filing Application

#### For a Change in Point of **Diversion of Water**

Notice is given hereby that Theodore B. Cheney has filed an application for the approval of a change in point of diversion of water from Evans Creek.

In the Rogue River Adjudication proceedings, a water right was established in the name of Jesse Neathammer for the use of the waters of Evans Creek for the irrigation of, among other lands, 4.0 acres in NE1/4 NE1/4. Sec. 7, T. 35 S., R. 3 W., W.M., with a date of priority of May 1, 1899. These lands are irrigated by means of . the Jess Neathammer Ditch from a point of diversion located 450 ft. N. and 200 ft. W from the center 1/4 corner of Sec. 5 being within the SE1/4 NW1/4 of Sec. 5, T. 35 S., R. 3 W., W.M.

The applicant herein, contract purchaser of the lands above described, proposes to irrigate these lands from a point of diversion to be located 450 ft. S and 1130 ft. W from the NE corner of Sec. 7 being within the NE1/4 NE1/4 of Sec. 7, T. 35 S., R. 3 W., W. M.

All persons interested are notified hereby that a hearing will be held at the county courthouse at Medford, Oregon, on November 12, 1970, at 9:30 a.m. All objections to the proposed change, if any there are, will be heard at said time and place. Any and all objections shall be prepared in writing, one copy to be served on Theodore B. Cheney, Rt. 1, Box 93. Rogue River, Oregon, and one copy filed with the State Engineer, Salem, Oregon, together with a \$5 filing fee a t least 10 days prior to the date set for hearing. If no objections are filed, the application may be approved by the State Engineer without a hearing,

Dated ac Salein, Gregon, this 8th day of September, 1970.

CHRIS L. WHEELER State Engineer

## STATE OF OREGON

#### COUNTY OF

JACKSON

# CERTIFICATE OF WATER RIGHT

This Is to Certify, That JESSE NEATHAMER,

of Rogue River

, State of Oregon

, has a right

for the purpose of

to the use of the waters of Evans Creek

a tributary of Rogue River

irrigation of 39.0 acros and that said right has been confirmed by decree of the Circuit Court of the State of Oregon for Jackson County, and the said decree entered of record at Salem, in the Order Record of the STATE ENGINEER, in Volume 16, at page 523; that the priority of the right thereby confirmed dates from May 1, 1899;

that the amount of water to which such right is entitled, for the purposes aforesaid, is limited to an amount actually beneficially used for said purposes, and shall not exceed 0.65 cubic foot per second.

The point of diversion is located in the SEL NML, Section 5. T. 35 S., R. 3 W., W.M.

A description of the place of use under the right, and to which such right is appurtenant, is as follows:

10.0 acres in  $NM_{4}^{1}$   $SM_{4}^{1}$ 5.2 acres in  $SM_{4}^{1}$   $SM_{4}^{1}$ Section 5.

1.6 acres in  $NE_{4}^{1}$   $SE_{4}^{1}$ 18.2 acres in  $SE_{4}^{1}$   $SE_{4}^{1}$ Section 6.

4.0 acres in NE<sup>1</sup>/<sub>4</sub> NE<sup>1</sup>/<sub>4</sub> Section 7. T. 35 S., R. 3 W., W.M.

And said right shall be subject to all other conditions and limitations contained in said decree. The right to the use of the water for the purposes aforesaid is restricted to the lands or place of use herein described.

WITNESS the signature of the State Engineer, affixed

this date January 5

, 1966 .

CHRIS L. WHEELER

State Engineer

Recorded in State Record of Water Right Certificates, Volume 24 , page 32774