2750

	STATUS OF APPLICATION	DESCRIPTION OF	WATER RIGHT
	Change in Point of Disersion	Name of stream Evans	Creek
	Date filed	Trib. of	County of Jackson
	Date of hearing May 8, 1973 9:30 a.m.	Use Irrigation	0.5
	Place of hearing Medad - County Counthouse	Quantity of water	No. of acres 92
	Date of order 3-22-74 Vol. 24 , page 196-8	Name of ditch Vroman	, ditch
	Date for application of water 10-1-74	Date of priority 1902	
	Proof mailed	In name of Paul S. Rogne River Suplemental Adjudication	Seeley
	Proof received MAV 9.1.1075		
LL	Certificate issued MAY 21 1975 of 34 page 42160 MAY 25 1979 For 48012	App. No	
	MAY 23 1313 Thursday 18012	Certificate cancelled	
		Notation made on record by	
	REMARI	KS	
			See also M-204
			•

FEES PAID

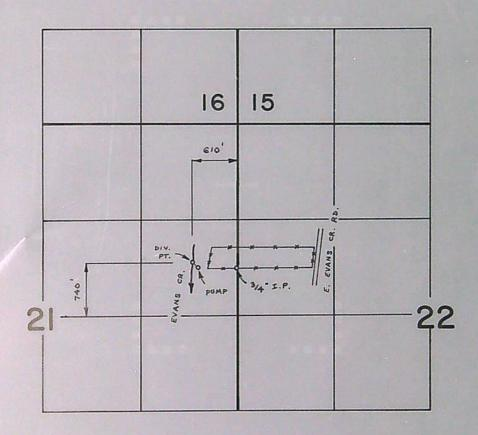
Date	Amount	Receipt No.		
1-17-73	25.00	32148		
1-17-73	40,00 PON	32149		
TOTAL				
3-30-73	*プ ^世 Cert. Fee	From Pub & Not.		

FEES REFUNDED

Date	Amount	Check No.


	THE STATE OF	INDEX CARDS:	Entered	Checked
E	-	Name	WH	
30	-	Stream	TO H_	
릨		Pt. of Div.	-+	
E E	-	Calendar		
ER	./	CHECKED TO RE	CORDS:	
WH	-	Twp. & Rge.	MI	
0	Y	Decree-vault	WH	-
RE	-1	Decree-safe	WH	
TE		Cert, of W/R	MAK	
EN	-	Per. Felder		
BE		Chaindex		
O	The second secon	Cros Ref.		
H		Power sim		-
	-	Abstracts	manufactured to the last of th	descriptions of

T.35S., R.4W., W.M.



FINAL PROOF SURVEY

Transfer Applicati				nit No	0.
			RUTH		
Surveyed	DEC	. 8	19 ⁷⁷ by	В.	SUND



COUNTY OF JACKSON

CERTIFICATE OF WATER RIGHT

This Is to Certify, That PAUL S. SEELEY

6381 E. EVANS Creek RD.

of 1834 SW Vista Avenue; Portland , State of Oregon , has a right to the use of the waters of Evans Creek

a tributary of Rogue River 9.5 for the purpose of

and that said right has been confirmed by decree of the Circuit Court of the State of Oregon for Jackson

County, and the said decree entered of record at Salem, in the Order Record of the STATE ENGINEER, in Volume 16, at page 523; that the priority of the right thereby confirmed dates from 1902

that the amount of water to which such right is entitled, for the purposes aforesaid, is limited to an amount actually beneficially used for said purposes, and shall not exceed cubic per second; fava:/cb/e at the or:g:na/ point of diversion; o.llo

SETNE * Sec // T 355 RAWWM, Vromon D:teh-1200' N

E' 100' W from the E'/4 cor Sec //

The point of diversion is located in the SEX NEX, Section 21, T. 35 S., R. 4 W., W. M. 740 ft N AND 610 ft W from E'14 COR Sec 21

A description of the place of use under the right, and to which such right is appurtenant, is as follows:

9.5 acres in lot 6

(SE's NE's, Section 21, and SEZ 21

8.4 acres in Lot 13

(SE's SW's, Section 15)

10.0 acres in Lot 14

(NE's NW's and NW's NW's

Section 22)

5.9 acres in Lot 15

(NW's, Section 22)


7.0 acres in Lot 16

(S's NW's, Section 22)

2.0 acres in that part of

This certificate is issued to confirm a change in point of diversion approved by an order of the WRD entered MARCH 1974 and together with certificate of water right recorded on Page 42160, Volume 34, SRWRC supersedes certificate of water right recorded on Page 40379, Volume 32, SRWRC.

The issuance of this superseding certificate does not confirm the status of the water right in reference to ORS 540.610.



Beginning at point on the North line of Section 15, T. 35 S., R. 4 W., W. M., which is 708 feet West of the NE Corner thereof; thence South 419.5 feet; thence North 83 degrees 15 minutes West to the center of Evans Creek; thence in a Northeasterly direction along said Creek to the North line of Section 15; thence East to the point of beginning.

An order of the State Engineer entered December 19, 1973, approves a change in point of diversion for the irrigation of 24.8 acres. This certificate is issued to confirm the remaining right and supersedes the certificate heretofore issued to Paul S. Seeley and recorded at page 36817, State Record of Water Right Certificates.

And said right shall be subject to all other conditions and limitations contained in said decree.

The right to the use of the water for the purposes aforesaid is restricted to the lands or place of use herein described.

this date May 24, , 19 74

Chris L. Wheeler

State Engineer

Recorded in State Record of Water Right Certificates, Volume 32

2 , page 40379

STATE OF OREGON

COUNTY OF JACKSON

CERTIFICATE OF WATER RIGHT

This Is to Certify, That

PAUL S. SEELEY

of 1834 S. W. Vista Avenue, Portland to the use of the waters of Evans Creek

, State of Oregon , has a right

a tributary of Rogue River 65.0 domestic, stock and irrigation of 74.5 acres

for the purpose of

and that said right has been confirmed by decree of the Circuit Court of the State of Oregon for Jackson County, and the said decree entered of record at Salem, in the Order Record of the STATE ENGINEER, in Volume 16, at page 523; that the priority of the right thereby confirmed dates from 1902

that the amount of water to which such right is entitled, for the purposes aforesaid, is limited to an amount actually beneficially used for said purposes, and shall not exceed to cubic feet per second

The point of diversion is located in the SEM NEM, Section 11, T. 35 S., R. 4 W., W. M.

A description of the place of use under the right, and to which such right is appurtenant, is as follows:

9.5 acres in Lot 6 (SEM NEM, Section 21, and SWM NWM, Section 22)

20.5 acres in Lot 10 (SW)4 SW)4 and SE)4 SW)4 Section 15) 4.3 acres in Lot 11

(NW/4 SW/4, Section 15) 8.4 acres in Lot 13

(SE% SW%, Section 15) 10.0 acres in Lot 14 (NE% NW% and NW% NW% Section 22)

5.9 acres in Lot 15 (NW)4, Section 22)

7.0 acres in Lot 16 (S% NW)4, Section 22) 2.0 acres in that part of

Lot 19 (SWM SWM, Section 22)

South of a line 440 feet South of and parallel to the North line of said Lot 19.

All above Lot designations are in Pleasant Valley Farm Tracts, as designated, numbered and described on the official plat thereof now on record in the office of the County Clerk of Jackson County.

6.9 acres in N/2 NEW
Section 15
T. 35 S., R. 4 W., W. M.
being within the following described tract:

tratestion of 74.5 seres

Beginning at a point on the North line of Section 15, T. 35 S., R. 4 W., W. M. which is 708 feet West of the NE Corner thereof; thence South 419.5 feet; thence North 83° 15' West to the center of Evans Creek; thence in a Northeasterly direction along said Creek to the North line of Section 15; thence East to the point of beginning.

ear confirmed by decree of the Circus Court of the Suite of Gregos for the and the cust decree entered of record as Salera to the Order theorem of a Polyme IF or page 525 that the prices of the cate the cate thereby 1902

deal of carter to which such express entailed for the servers of ready, a lacinitie at miles beauty had a lacinity beauty and for sold propagate, and should not exceed A. 2h could be been por

ale 10%, Constan 11, T. 35 1., . 4 2., v. v.

interestration of the annual derivator by

2.5 crist in Lot 6

(La LEM, Section 21, red

20.5 cores in Lot 10

(C. LEM et al LEM STAL

Decition 15)

(We do not enter the

An order of the State Engineer entered March 22 1974, approved a change in pl. of Div. for the irrigation of 9.5 acres. This certificate is issued to confirm the remaining right and supersedes the certificate heretofore issued to Paul S. Seeley and recorded at page 36817. State Record of Water Right Certificates.

And said right shall be subject to all other conditions and limitations contained in said decree.

The right to the use of the water for the purposes aforesaid is restricted to the lands or place of use herein described.

WITNESS the signature of the State Engineer, affixed

this date July 6

CHRIS L. WHEELER

State Engineer

Recorded in State Record of Water Right Certificates, Volume

28 , page 36817

BEFORE THE STATE ENGINEER OF OREGON

Jackson County

IN THE MATTER OF THE APPLICATION OF JOHN D. AND RUTH V. BOYD FOR THE APPROVAL OF A CHANGE IN POINT OF DIVERSION OF WATER FROM EVANS CREEK

ORDER APPROVING TRANSFER NO. 2750

On January 17, 1973, John D. and Ruth V. Boyd filed an application in the office of the State Engineer for the approval of a change in point of diversion of water from Evans Creek, pursuant to the provisions of ORS 540.510 to 540.530.

The applicants herein, owners of the lands above described, propose to irrigate these lands from a point of diversion to be located 630 feet

North and 440 feet West from the East & corner of Section 21, being within the SE4 NE4, Section 21, Township 35 South, Range 4 West, W.M.

Notice of the filing of the application was given by publication setting forth a time and place certain for hearing objections to the proposed change in point of diversion of water, if any there were, namely: at the

county courthouse in Medford, Oregon on May 8, 1973 at 9:30 a.m. The notice was published in the Medford Mail Tribune, a newspaper printed and having general circulation in Jackson County, Oregon, for a period of three weeks in the issues of March 14, 21, and 28, 1973. The date set for hearing in said notice was not less than thirty days after the last publication of the notice.

Mr. David C. Hendrix, Watermaster of District No. 13, has filed a report to the effect that the proposed change in point of diversion of water may be made without injury to existing rights.

No objections having been filed and it appearing that the proposed change in point of diversion may be made without injury to existing rights, the application should be approved.

NOW, THEREFORE, it hereby is ORDERED that the change in point of diversion of water from Evans Creek, to wit:

From a point located 1200 feet North and 100 feet West from the East & corner of Section 11, being within the SE% NE% of Section 11, Township 35 South, Range 4 West, W.M.

To a point to be located 630 feet North and 440 feet West from the East $\frac{1}{4}$ corner of Section 21, being within the SE $\frac{1}{4}$ NE $\frac{1}{4}$ of Section 21, Township 35 South, Range 4 West, W.M.

for the irrigation of 2.9 acres in SE¹/₄ NE¹/₄, Section 21, and 6.6 acres in SW¹/₄ NW¹/₄, Section 22, Township 35 South, Range 4 West, W.M., with a date of priority of 1902, is approved.

It is FURTHER ORDERED that the construction work shall be completed and the change in point of diversion of water made on or before October 1, 1974.

It is FURTHER ORDERED that the quantity of water diverted at the new point of diversion shall not exceed the quantity of water available at the old point of diversion, and shall not exceed 0.16 cubic foot per second.

It is FURTHER ORDERED that the following provisions shall be effective when in the judgement of the watermaster it becomes necessary to

install headgates and measuring devices.

That the diversion works shall include an in line flow meter, a weir, or other suitable device for measuring the water to which the applicant is entitled.

That the type and plans of the measuring device be approved by the watermaster before the beginning of construction work and that the weir or measuring device be installed under the general supervision of said watermaster.

It is FURTHER ORDERED that certificate of water right heretofore issued to Paul S. Seeley and recorded at page 36817, Volume 28, State Record of Water Right Certificates, is canceled, and in lieu thereof, a new certificate be issued covering the balance of the lands not involved in this proceeding and upon receipt of proof satisfactory to the State Engineer of completion of the authorized change in point of diversion, a certificate of water right shall be issued to John D. and Ruth V. Boyd confirming the change in point of diversion.

Dated at Salem, Oregon, this 22nd day of March, 1974.

/s/ CHRIS L. WHEELER State Engineer

NOTICE OF FILING APPLICATION FOR A CHANGE IN POINT OF DIVERSION OF WATER

NOTICE is given hereby that John D, and Ruth V. Boyd have filed an application for the approval of a change in point of diversion of water from Evans Creek.

In the Rogue River Adjudication proceedings a water right was established in the name of Paul S. Seeley for the use of the waters of Evans Creek for the irrigation of, among other lands, 5.6 acres in SW14 NW14, Section 22, and 2.9 acres in SE14, NE14 of Section 21, Township 35 South, Range 4 West, W.M., with a date of priority of 1902.

The water is conveyed to these lands by means of the Vroman Ditch from a point of diversion 1200 feet North and 100 feet West from the East ¼ corner of Section 11, being within the SE¼ NE¼ of Section 11, Township 35 South, Range 4

West, W.M.

The applicant herein, owner of the

West, W.M.

The applicant herein, owner of the lands above described, proposes to convey water to these lands by means of a pumping plant located at a point 630 feet North and 440 feet West from the East ½ corner of Section 21, being within the SE½ NE½, Section 21, Township 35 South, Range 4 West, W.M.

All persons interested are notifed hereby that a hearing will be held at the county courthouse at Medford, Oregon, on May 8, 1973, at 9:30 a.m. All objections to the proposed change, if any there are, will be heard at said time and place. Any and all objections shall be prepared in writing, one copy to be served on John D. and Ruth V. Boyd. 6381 East Evans Creek Road, Rogue River, Oregon, and one copy filed with the State Engineer, Salem, Oregon, together with a \$5 filing fee, at least 10 days prior to the date set for hearing. Administrative rules pertaining to the filing of a protest will be furnished by the State Engineer upon request. If no objections are filed, the application may be approved by the State Engineer without a hearing.

Dated at Salem, Oregon, this 7th gineer without a hearing.
Dated at Salem, Oregon, this 7th
day of March, 1973.
CHRIS L. WHEELER

State Engineer

State of Oregon, County of Jackson

Affidavit of Jublication ECEIVED

MAR 29 1973

STATE ENGINEER

SALEM. OREG
1. Evalynne D. Smith being first duly
sworn, depose and say that I am the
Principal Clerk ADVERTISING MANAGER, PRINCIPAL CLERK, PRINTER OR PRINTER'S FOREMAND
of Medford Mail Tribune, a newspaper of general circulation, as defined by ORS 193,010 and 193,020; printed and published at Medford in the aforesaid county and state;
that the Notice of Filling Application for a Chang
Pt. of Div John D. Boyd , a printed copy of which is hereto annexed, was published in the entire issue of said newspaper
for successive and consecutive Weeks in the
following issues March 14, 21, 28, 1973
Charles of Issues in which the Same was published)
Subscribed and sworn to before me this 28th day of March, 19 73
HOTART PUBLIC YOR OREGON
My Commission expires 16th day of October / 19 73