2610 Richard L. Brown DFAIR Daks Drive Medford, Aregon 9750 MT7 UPPER ApplesATE JACKSOUVILLE OR 97530

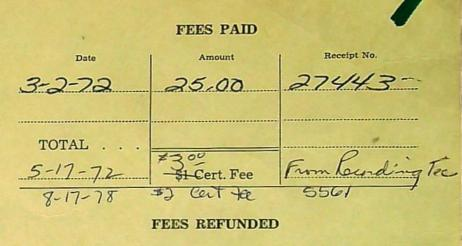
STATUS OF APPLICATION
Change in Place of Use
Date filed MARCH 2, 1972
Date of hearing
Place of hearing
Date of order <u>5-18-72</u> Vol. 22, page 41
Date for application of water 10-1-73 NOV 18 1977 AUG 3 1978
Proof mailed NUV 10 19/7 AUG 3 1978
Proof received
Certificate issued Vol. 30, page 38.928 SEP 15 1978 39 un 46390

CITA MALO OT A DOT Y

Check 9-5-78

2610

DESCRIPTION OF WATER RIGHT
Name of stream Apple gate River Trib. of County of JackSon
Trib. of
Use Irrigation
Quantity of water No. of acres 7
Name of ditch Comstock ditch
Date of priority 1876
In name of James F. & Glenna H. Corson
Roque River Adjudication, Vol. 4, page 22 col 2
App. No Per. No Cert. No. 36461
Certificate cancelled
Notation made on record by



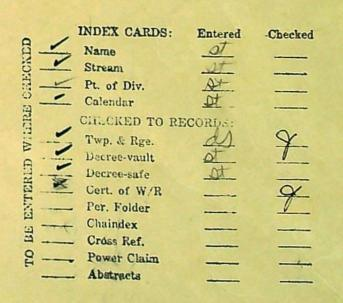
Date Amount Check No. 9-12-79 1.50 3716 5-17-72 20° 4744

SP+44048-116

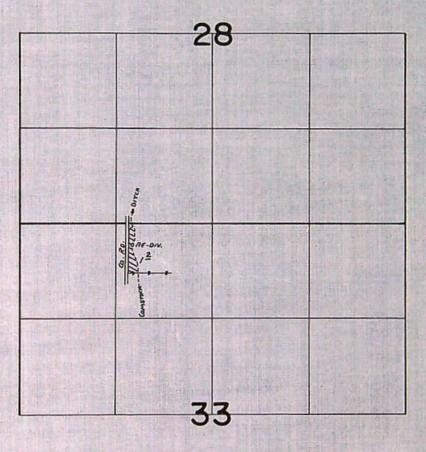
REMARKS

Tract # 2 on Cert.# 36461 Canceled by Sp. Dr. Vol. 19 pg 154 SEE T-4519, 5-5200, T-5212, T-5390 Assembled 9-12-84 by XH Entered Stor

~



T.39S.,R.3W.,W.M.



FINAL PROOF SURVEY

Application No. 2610 IN NAME OF

RICHARD L BROWN

STATE OF OREGON

COUNTY OF

JACKSON

Superseded by Cert. No. 38775 500 V22 PH

4

CERTIFICATE OF WATER RIGHT

This Is to Certify, That

Richard L. Brown JAMES F. and GLENNA H. CORSON-

% Mrs. Lee Gallaher 1580 Cady Rd

530 , State of Oregon 97. ; has a right

of Route 2, Box 361, Jacksonville to the use of the waters of Applegate River

a tributary of Rogue River irrigation of 61.0 acres, <u>domestic and stock use in Tract No. 1</u>, and <u>Placer</u> * and that said right has been confirmed by decree of the Circuit Court of the State of Oregon for Courts and the said decree entered of record at Salem, in the Order Record of Jackson the STATE ENGINEER, in Volume 4 , at page 1 ; that the priority of the right thereby confirmed dates from 1876;

that the amount of water to which such right is entitled, for the purposes aforesaid, is limited to an amount actually beneficially used for said purposes, and shall not exceed 1153 cubic feet por--second for Tract No. 1, and 6.67 cubic feet per second for Tract No. 2

0.03 cfs

The point of diversion is located in the SW1 SW1, Section 5, T. 40 S., R. 3 W., W. M.

A description of the place of use under the right, and to which such right is appurtenant, is as follows:

-Tract No. 1-

-6.0 acres NEL SWL -22.4 acres SEL SWL -Section 28 1.2 25-3 acres NEL NWL 7.3 acres SEL NWL Section 33 T. 39 S., R. 3 W., W. M.

-Tract No. 2

-Placer Mines in E2 SW1--Section 28 -Tract 2 and El Nul Cancelled-sp. or Rec. Vol. 19 P. 1.5 4 Section 33 T. 39 S. R. 3 W. W. M.

This certificate is issued to confirm a change in place of use and point of diversion approved by an order of the Water Resources Director entered <u>May 18,1972</u> and together with certificate of water right recorded on page <u>36778</u>, Volume <u>30</u>, SRWRC supersedes certificate of water right recorded on page <u>36461</u>, Volume <u>28</u>, SRWRC.

And said right shall be subject to all other conditions and minimumous contained The right to the use of the water for the purposes aforesaid is restricted to the lands or place of use herein described. WITNESS the signature of the State Engineer, affixed

this date

CHRIS L. WHEELER State Engineer

October 28

, 1969 .

Recorded in State Record of Water Right Certificates, Volume 28 , page 36461-

STATE OF OREGON

COUNTY OF

JACKSON

CERTIFICATE OF WATER RIGHT

This Is to Certify, That

COURT-IM-4-64

JAMES F. and GLENNA H. CORSON

of Route 2, Box 361, Jacksonville to the use of the waters of Applegate River -

, State of Oregon -

1,475

, has a right

a tributary of Rogue River -irrigation of 61.0 acres, domestic and stock use in Tract No. 1, and Placer * and that said right has been confirmed by decree of the Circuit Court of the State of Oregon for County, and the said decree entered of record at Salem, in the Order Record of Jackson , at page 1 ; that the priority of the right thereby the STATE ENGINEER, in Volume 4 confirmed dates from 1876;

that the amount of water to which such right is entitled, for the purposes aforesaid, is limited to an amount actually beneficially used for said purposes, and shall not exceed 4.53 cubic feet per second for Tract No. 1, and 6.67 cubic feet per second for Tract No. 2

The point of diversion is located in the SW1 SW1, Section 5, T. 40 S., R. 3 W., W. M.

A description of the place of use under the right, and to which such right is appurtenant, is as follows:

Tract No. 1

6.0 acres $NE_{4}^{1} SW_{4}^{1}$ 22.4 acres $SE_{4}^{1} SW_{4}^{1}$ Section 28 253 acres NEL NWL 23.6 7.3 acres SEt NWt 1 . Section 33 T. 39 S., R. 3 W., W. M.

Certificate of water right issued to James F. and Genna H. Corson and recorded at page 36461, Volume 28, State Record of Water Right Certificates, confirms the right to the use of domestic i stock. A special order of the Stote Engineer water for irrigation of <u>61.0</u> acres A change in the right to the use of water entered Dec. 9, 1969 canceled the right for mining. appurtement to <u>\$1.7</u> acres was approved by order of the State Engineer entered Man 18 , mining 5 19 72. This certificate is issued to confirm the remaining right to the use of water for

domestic & sheck irrigation and supersedes the certificate heretofore issued to James F. & Genna H.

Ine right to the use of the water for the purposes aforesaid is restricted to the lands or place of use herein described. WITNESS the signature of the State Engineer, affixed

> this date October 28 , 1969-

CHRIS L. WHEELER. State Engineer

38718

Recorded in State Record of Water Right Certificates, Volume -28 , page 36461

BEFORE THE STATE ENGINEER OF OREGON

Jackson County

IN THE MATTER OF THE APPLICATION) OF RICHARD L. BROWN FOR THE APPROVAL) OF A CHANGE IN PLACE OF USE OF WATER) FROM APPLEGATE RIVER)

ORDER APPROVING TRANSFER NO. 2610

On March 2, 1972, Richard L. Brown filed an application in the office of the State Engineer for the approval of a change in place of use of water from Applegate River, pursuant to the provisions of ORS 540.510 to 540.530.

Certificate of water right issued to James F. Corson and recorded at page 36461, Volume 28, State Record of Water Right Certificates, confirms a right to the use of not to exceed 1.53 cubic feet per second of water from Applegate River for the irrigation of, among other lands, 1.7 acres in NE% NW%, Section 33, Township 39 South, Range 3 West, W.M., with a date of priority of 1876.

The applicant herein, owner of the lands above described, proposes to transfer the water right therefrom, without loss of priority to 1.7 acres in NE% NW%, Section 33, Township 39 South, Range 3 West, W.M.

Notice by publication as provided by ORS 540.520 was not given in connection with this application for the reason that said section provides notice is not required on an application for a change in place of use of water.

Mr. David C. Hendrix, Watermaster of District No. 13, has filed a statement to the effect that the proposed change in place of use of water may be made without injury to existing rights.

No objections having been filed and it appearing that the proposed change in place of use of water may be made without injury to existing rights, the application should be approved. NOW, THEREFORE, it hereby is ORDERED that the proposed change in place of use of water is approved and the water right hereinbefore described as appurtenant to 1.7 acres in NE% NW%, Section 33, Township 39 South, Range 3 West, W.M., with date of priority of 1876, be severed therefrom and simultaneously and without loss of priority transferred to 1.7 acres in NE% NW%, Section 33, Township 39 South, Range 3 West, W.M.

It is FURTHER ORDERED that said water so transferred shall be applied to beneficial use on or before October 1, 1973.

It is FURTHER ORDERED that certificate of water right heretofore issued to James F. Corson and recorded at page 36461, Volume 28, State Record of Water Right Certificates, is canceled and in lieu thereof a new certificate be issued covering the balance of the lands not involved in this proceeding, and upon receipt of proof satisfactory to the State Engineer of application of water to beneficial use, a certificate of water right shall be issued to Richard L. Brown confirming the extent to which the water has been applied beneficially.

Dated at Salem, Oregon, this 18th day of May, 1972.

CHRIS L. WHEELER State Engineer

BEFORE THE STATE ENGINEER OF OREGON

Jackson County

IN THE MATTER OF THE APPLICATION) OF RICHARD L. BROWN FOR THE APPROVAL) OF A CHANGE IN PLACE OF USE OF WATER) FROM APPLEGATE RIVER)

DRDER APPROVING TRANSFER NO. 2610

On March 2, 1972, Richard L. Brown filed an application in the office of the State Engineer for the approval of a change in place of use of water from Applegate River, pursuant to the provisions of ORS 540.510 to 540.530.

Certificate of water right issued to James F. Corson and recorded at page 36461, Volume 28, State Record of Water Right Certificates, confirms a right to the use of not to exceed 1.53 cubic feet per second of water from Applegate River for the irrigation of, among other lands, 1.7 acres in NE% NW%, Section 33, Township 39 South, Range 3 West, W.M., with a date of priority of 1876.

The applicant herein, owner of the lands above described, proposes to transfer the water right therefrom, without loss of priority to 1.7 acres in NE% NW%, Section 33, Township 39 South, Range 3 West, W.M.

Notice by publication as provided by DRS 540.520 was not given in connection with this application for the reason that said section provides notice is not required on an application for a change in place of use of water.

Mr. David C. Hendrix, Watermaster of District No. 13, has filed a statement to the effect that the proposed change in place of use of water may be made without injury to existing rights.

No objections having been filed and it appearing that the proposed change in place of use of water may be made without in jury to existing rights, the application should be approved. NOW, THEREFORE, it hereby is ORDERED that the proposed change in place of use of water is approved and the water right hereinbefore described as appurtenant to 1.7 acres in NE% NW%, Section 33, Township 39 South, Range 3 West, W.M., with date of priority of 1876, be severed therefrom and simultaneously and without loss of priority transferred to 1.7 acres in NE% NW%, Section 33, Township 39 South, Range 3 West, W.M.

It is FURTHER ORDERED that said water so transferred shall be applied to beneficial use on or before October 1, 1973.

It is FURTHER ORDERED that certificate of water right heretofore issued to James F. Corson and recorded at page 36461, Volume 28, State Record of Water Right Certificates, is canceled and in lieu thereof a new certificate be issued covering the balance of the lands not involved in this proceeding, and upon receipt of proof satisfactory to the State Engineer of application of water to beneficial use, a certificate of water right shall be issued to Richard L. Brown confirming the extent to which the water has been applied beneficially.

Dated at Salem, Gregon, this 18th day of May, 1972.

CHRIS L. WHEELER State Engineer