STATUS OF APPLICATION Point of Diversion Change in Date filed August 30,1971 Date of hearing january 26, 1972 Place of hearing Comercon Date of order Jan 27, 1972 Vol. 21 page 392 Proof mailed Proof received Certificate issued MAR ? 7 1972 AUG 29 1988 57587 purvey 1177

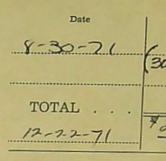
DESCRIPTION OF WATER RIGHT			
Name of stream John Day River			
Trib. of County of Grant			
Use Draigation			
Trib. of County of Grant Use County of Grant Quantity of water No. of acres 40			
Name of ditch Upper McHaley Date of priority 1870			
Date of priority 1870			
In name of R.R. MCHaley			
In name of R.R. MCHaley John Day RiAdjudication, Vol., page 555			
App. No Per. No Cert. No. 2552(
Certificate cancelled			
Notation made on record by			


2566

REMARKS

P.O. Box 277 Prairie City, Ore. 97811

 11100 1.0
 for the second s
The second secon
 Entered
 Et
Verified
 DV DV
/ emails
And an and an





0	INDEX CA
- E	Name
- SCH	Stream
	Pt. of Div.
	Calendar
ERI	CHECKED
NH /	Twp. & Rge
	Decree-vaul
SEI	Decree-safe
LEI	Cert. of W/
N	Per. Folder
BEI	Chaindex
B	Cross Ref.
To	Power Clain
	Abstracts

FEES PAID Amount Receipt No. 25339 afined 9-10- 71 1 55.00 30- P.O.N. -♥ Z. → Cert. Fee

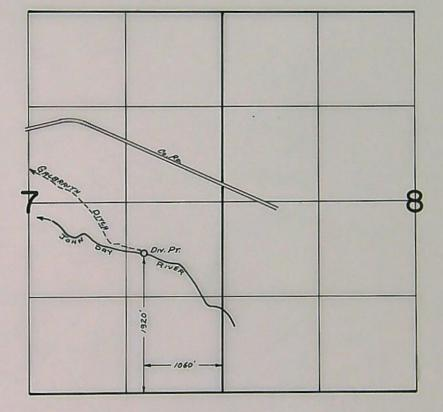
From Pub

FEES REFUNDED

Amount Check No. \$ 7.53 Pul 4513

ARDS:	Entered	Checked
⊽.		
TO RE	CORDS:	
ge. ult	for	
fe		
V/R	t	
er	-tra-	
im		

T.I3S.,R.34E.,W.M.



FINAL PROOF SURVEY

Transfer No. 2566 Application No. Permit No. IN NAME OF

ROBERT JOHNSON

Surveyed Aug. 27. 19.81., by S. C. BROWN

41023A-1576-565 200m 4MT

11	Crest-IN-IA-
	AL JESOS
	STATE OF OREGON Spec. Dr. V.2/p. 396
	COUNTY OF GRANE
	CERTIFICATE OF WATER RIGHT
	This Is to Certify, That Robert Johnson
	of Pale Ban St. Prairie Othy , State of Oregan . 97869, has a right to the use of
11	the waters of John Day River - trib Columbia River
11	for the purpose of Irrightion-ng 4.0 acres 20 to
11	and that said right has been confirmed by decree of the Circuit Court of the State of Oregon for County, and the said decree entered of record at Salem, in the Order Record of the STATE ENGINEER, in Volume 15, at page 161. ; that the priority of the right thereby confirmed dates from 1670
11	that the amount of water to which such right is entitled, for the purposes aforesaid, is limited to an amount actually beneficially used for said purposes, and shall not exceed 1/40 ouble foot per second per acre irrigated from April 1 to Septs 30 forther limited to one acre- foot per acre-per calender month to July 1 and 3/4 acre-foot per acre the second total five acre-foot per acre for second, measured at point of diversion, is in A description of the lands irrigated under such right, and to which the water is appurtenant (or, if for other purposes, the place where such water is put to beneficial use), is as follows:
Ai	D. PT NETA SETA Section 7, TISS, R 34E, WM; 1920'N.] 1060' W. from SE Corner Section 7
	1.8 20 acres in Highl 1.5 40 acres in Shiftle 0.7 30 acres in Shiftle T. 13 5. R. 33 K. M. M.
	torre bas
	(HOTE: This land has a supplemental supply from Slaughter House Gulch under numerous unnamed ditches with priority of 1872.)
	under manapous unitanes with proprity of 15/2.7
	0 -7507
	(-57587
	1 2166
*	
-	7= 2566

This certificate is issued to confirm a change in POD approved by an order of the Water Resources Director entered 127/12, and together with certificate 38303 State Record of Water Right Certificates supersedes certificate 25526.

The issuance of this superseding certificate does not confirm the status of the water right in regard to the provisions of ORS 540.610 pertaining to forfeiture or abandonment.

STATE OF OREGON

COUNTY OF GRANT

CERTIFICATE OF WATER RIGHT

Chis Is to Certify, The R. R. MORALIEY

of P. O. Box 51, Prairie City to the use of the unsters of John Da John Day River

, State of Oregon

, has a right

a tributary of Columbia River

COURT-ING-6-6

for the purpose of

irrigation of 5.0 acres and that said right has been confirmed by decree of the Circuit Court of the State of Oregon for County, and the said decree entered of record at Salem, in the Order Record of Grant the STATE ENGINEER, in Volume 15 , at page 461 ; that the priority of the right thereby confirmed dates from 1870

that the amount of water to which such right is entitled, for the purposes aforesaid, is limited to an emount actually beneficially used for said purposes, and shall not exceed one-fortieth cubic foot per second per sore irrighted from April 1 to September 30; further limited to one sore foot per sore per calendar month to July 1 and three-fourth sore foot per sore thereafter; total five sore feet per sore for season, measured at point of diversion

The point of diversion is located in the MMA SMMA, Section 7, T. 13 S., R. 34 E., W. H. Diversion point located: 3050 feet South and 370 feet East from MW Corner, Section 7. A description of the place of use under the right, and to which such right is appurtenant, is as follows:

> 0.2 acre MAK SEK 2.5 sores SWA SEA 2.3 acres SEM SEM Section 2 T. 13 S., R. 33 E., W. M.

(NOTE: This land has a supplemental supply from Slaughter House Culch under numerous unnamed ditches with priority of 1872.)

Certificate of water right issued to R. R. McHaley and recorded at page 25526, Volume 17, State Record of Water Right Certificates, confirms the right to the use of water for irrigation of 9.0 acres. Subsequently, the change in point of diversion for the irrigation of 4.0 acres was approved by order of the State Engineer entered January 27, 1972. This certificate is issued to confirm the remaining right to the use of water for irrigation and supersedes the certificate heretofore issued to R. R. McHaley. And said right shall be subject to all other conditions and limitations contained in said decree.

The right to the use of the water for the purposes aforesaid is restricted to the lands or place of uss herein described.

WITNESS the signature of the State Engineer, affixed

this date March 27 , 1972 .

CHRIS L. WREELER

State Engineer

Recorded in State Record of Water Right Certificates, Volume 30 , page 38303

BEFORE THE STATE ENGINEER OF OREGON

Call Tele tell could a new Grant County of revise of the

Circulation in Sizer County, Intert.	The pariod of these works
IN THE MATTER OF THE APPLICATION)
OF R. O. STANCLIFF FOR THE APPROVAL)
OF A CHANGE IN POINT OF DIVERSION) ORDER APPROVING
OF WATER FROM JOHN DAY RIVER) TRANSFER ND. 2566

On August 30, 1971, R. O. Stancliff filed an application in the office of the State Engineer for the approval of a change in point of diversion of water from John Day River, pursuant to the provisions of ORS 540.510 to 540.530.

Certificate of water right issued to R. R. McHaley and recorded at page 25526, Volume 17, State Record of Water Right Certificates, confirmed a right to the use of not to exceed 0.225 cubic foot per second of water from John Day River for the irrigation of among other lands, .7 of an acre in SE% SE%, 1.50 acres in SW% SE% and 1.8 acres in NW% SE% of Section 2, Township 13 South, Range 33 East, W.M., with a date of priority of 1870. These lands are irrigated by means of the Upper McHaley Ditch from a point of diversion located 3050 feet south and 370 feet east from the NW corner of Sec. 7 being within the NW% SW% of Sec. 7, Township 13 South, Range 34 East, W.M.

The applicant herein, owner of the lands above described proposes to divert the water for irrigation through Galbraith Ditch from a point of diversion to be located 3250 ft. South and 3950 feet E from the NW corner of Section 7, being within the NW% SE% of Section 7, Township 13 South, Range 34 East, W.M.

Notice of the filing of the application was given by publication setting forth a time and place certain for hearing objections to the proposed change in point of diversion of water, if any there were, namely: at the county courthouse at Canyon City, Oregon, on January 26. 1972, at 9:30 a.m. The notice was published in the <u>Grant County</u> <u>Blue Mountain Eagle</u>, a newspaper printed and having general circulation in Grant County, Oregon, for a period of three weeks in the issues of December 2, 9, & 16, 1971. The date set for hearing in said notice was not less than thirty days after the last publication of the notice.

Mr. Howard Daggett, Watermaster of District No. 4, has filed a report to the effect that the proposed change in point of

diversion may be made without injury to existing rights.

No objections having been filed and it appearing that the proposed change in point of diversion may be made without injury to ' existing rights, the application should be approved.

NOW, THEREFORE, it hereby is ORDERED that the proposed change in point of diversion of water from John Day River, to-wit:

From a point located 3050 feet South and 370 feet East from the NW corner of Section 7, being within the NW% SW% of Section 7, Township 13 South, Range 34 East, W.M.

> To a point to be located 3250 feet South and 3950 feet East from the NW corner of Section 7, being within the NWMA SEMA of Section 7, Township 13 South, Range 34 East, W.M.

for the irrigation of .7 of an acre in SE¼ SE¼, 1.50 acres in SW¼ SE¼ and 1.8 acres in NW¼ SE¼ of Section 2, Township 13 South, Range 33 East, W.M., with a date of priority of 1870, is approved.

It is FURTHER ORDERED that the construction work shall be completed and the change in point of diversion of water made on or before October 1, 1972.

It is FURTHER DRDERED that the quantity of water diverted at the new point of diversion shall not exceed the quantity of water available at the old point of diversion, and shall not exceed 0.10 cubic foot per second.

343

It is FURTHER ORDERED that the following provisions shall be effective when in the judgement of the watermaster it becomes necessary to install headgates and measuring devices.

That the diversion works shall include an in-line flow meter, a weir, or other suitable device for measuring the water to which the applicant is entitled.

- · ·

That the type and plans of the measuring device be approved by the watermaster before the beginning of construction work and that the weir or measuring device be installed under the general supervision of said watermaster.

It is FURTHER ORDERED that certificate of water right heretofore issued to R. R. McHaley and recorded at page 25526, Volume 17, State Record of Water Right Certificates is canceled and in lieu thereof a new certificate be issued covering the balance of the lands not involved in this proceeding and upon receipt of proof satisfactory to the State Engineer of completion of the authorized change in point of diversion, a certificate of water right shall be issued to R. O. Stancliff confirming the change in point of diversion.

Dated at Salem, Oregon, this 27th day of January, 1972.

have Lorhele

i squate secondos is anticipante in aviadaterrante i squate secondo fi totenses (formater (formater)) estater s. w.t.

AFFIDAVIT OF PUBLICATION

STATE OF OREGON

County of Grant

I, _______, being first duly sworn, depose and say that I am the owner, editor, publisher, manager, principal clerk of the GRANT COUNTY BLUE MOUNTAIN EAGLE, a newspaper of general circulation, as defined by ORS 193.010 and 193.020; printed and published at John Day, in the

aforesaid county and state; that the Nouse of Librig application of Water in Point of Quersian ., a printed copy of which is hereto at-Staucht

tached, was published in the entire issue of said newspaper for three

successive and consecutive weeks in the following issues:

SS.

december 2 Decenelier 19/7/ all centrer and

Subscribed and sworn to before me this

19.7/

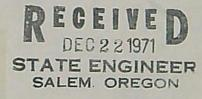
Notary Public for Oregon

day of Nere

_, 19/3.

My commission expires May, 20

Cost of this publication was \$ 20.47



NOTICE OF FILING APPLICATION FOR A CHANGE IN POINT OF DIVERSION OF WATER

Notice is given hereby that R. O. Stancliff has filed an application for the approval of a change in point of diversion of water from John Day River.

In the John Day River Adjudication proceedings, a water right was established in the name of R. R. McHaley for the use of the waters of John Day River for the irrigation of, among other lands, 1.8 acres in NW 1/4 SE 1/4, 1.5 acres in SW 1/4 SE 1/4, and 0.7 acre in SE 1/4 SE 1/4, Sec. 2, T. 13 S., R. 33 E., W.M., with a date of priority of 1870. These lands are irrigated by means of the Upper McHaley Ditch from a point of diversion located 3050 feet south and 370 feet east from the NW corner of Sec. 7 being within the NW 1/4 SW 1/4 of Sec. 7, T. 13 S., R. 34 E., W.M. The applicant herein, owner of the lands

The applicant herein, owner of the lands above described, proposes to irrigate these lands by means of the Galbraith Ditch from a point of diversion to be located 3250 ft. S and 3950 ft. E from the NW corner of Sec. 7 being within the NW-1/4 SE 1/4 of Sec. 7, T. 13 S., R. 34 E., W.M.

All persons interested are notified hereby that a hearing will be held at the county courthouse at Canyon City, Ore-gon, on January 26, 1972, at 9:30 a.m. All objections to the proposed change, if any there are, will be heard at said time and place. Any and all objections shall be prepared in writing, one copy to be served on R. O. Stancliff, P. O. Box 277, Prairie City, Oregon and one copy filed with the State Engineer, Salem, Oregon, together with a \$5 filing fee at least 10 days prior to the date set for hearing. If no objections are filed, the application may be approved by the State Engineer without a hearing. Administrative rules pertaining to the filing of a protest will be furnished by the State Engineer upon request.

Dated at Salem, Oregon, this 22nd day of November, 1971.

CHRIS L. WHEELER State Engineer 48-50