55 Dack frest Bax 151 92148 Vambill Ore

and a state

2865

duplicate

DESCRIPTION OF WATER RIGHT

Change in <u>USe</u>	N
Date filed July 20, 1973	I
Date of hearing $-2-5-74$	τ
Place of hearing MEMinnville	Ģ
Date of order 2-15-74 Vol. 24, page 110	ľ
Date for application of water $10 - 1 - 75$	I
Proof mailed	I
Proof received	
Certificate FSued 9 1989 Vol. page 59989	1
Survey 11/74	ſ


STATUS OF APPLICATION

Name of stream <u>Ao, Yambill River</u>
Trib. of
Use Irrigation
Quantity of water No. of acres 52
Name of ditch
Date of priority June 27, 1939
In name of Beb B. Webb
Adjudication, Vol, page
App. No. 18230 Per. No. 13891 Cert. No. 15582
Certificate cancelled
Notation made on record by

DK Cert

REMARKS

See T-4158 APOD



ne	Stream
WN	Pt. of Div. Calendar
	CHECKED TO
1	Twp. & Rge.
	Decree-vault
	Decree-safe
we	Cert. of W/R
we	Per. Folder
	Chaindex
	Cross Ref.
·····	Power Claim
	Abstructor

Date

7-20-73

7-20-73

TOTAL . .


Date

2-6-74

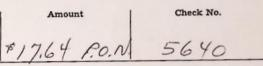
2-6-74

chill of 88 minut

FEES PAID

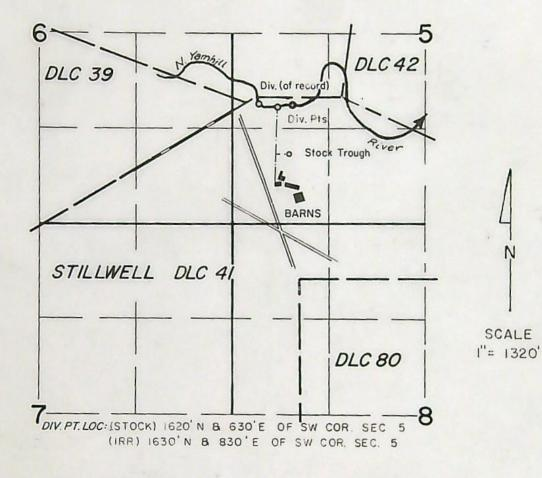


FEES REFUNDED

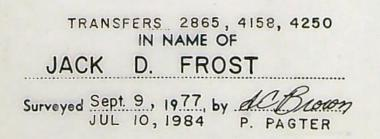


SP*70822-119

T. 3S., R. 4 W., W. M.



FINAL PROOF SURVEY



BEFORE THE STATE ENGINEER OF OREGON

Yamhill County

IN THE MATTER OF THE APPLICATION OF JACK D. FROST FOR THE APPROVAL OF A CHANGE IN USE OF WATER FROM NORTH YAMHILL RIVER

ORDER APPROVING TRANSFER NO. 2865

On July 20, 1973, Jack D. Frost filed an application in the office of the State Engineer for the approval of a change in use of water from North Yamhill River, pursuant to the provisions of ORS 540.510 to 540.530.

Certificate of water right issued to Bob B. Webb and recorded at page 15582, Volume 13, State Record of Water Right Certificates, confirms a right to the use of not to exceed 0.28 cubic foot per second of water from North Yamhill River for the irrigation of, among other lands, 5.0 acres in SW¹/₄ SW¹/₄, Section 5, Township 3 South, Range 4 West, W.M., with a date of priority of June 27, 1939. These lands are irrigated from a point of diversion located 1700 feet North and 370 feet East from the Southwest corner of Section 5, being within the NW¹/₄ SW¹/₄, Section 5, Township 3 South, Range 4 West, W.M.

The applicant herein, owner of the land above described, proposes to transfer the water right therefrom, without loss of priority, from irrigation to stock use within the SW_{4}^{1} , Section 5, Township 3 South, Range 4 West, W.M.

Notice of the filing of the application was given by publication setting forth a time and place certain for hearing objections to the proposed change in use of water, if any there were, namely: at the county courthouse in McMinnville, Oregon, on February 5, 1974, at 9:30 a.m. The notice was published in the Carlton-Yamhill Review, a newspaper printed and having general circulation in Yamhill County, Oregon, for a period of three weeks in the issues of December 13, 20 and 27, 1973. The date set for hearing in said notice was not less than thirty days after the last publication of the notice.

BULAT SATINA

MOTTODUCA

Mr. Clayton J. Gardner, Watermaster of District No. 1, has filed a report to the effect that the proposed change in use of water may be made without injury to existing rights.

No objections having been filed and it appearing that the proposed change in use may be made without injury to existing rights, the application should be approved.

Harry H. Williams, contract seller, has submitted written approval of the proposed change in use.

NOW, THEREFORE, it hereby is ORDERED that the change in use of water is approved and the water right hereinbefore described as appurtenant to irrigation of 5.0 acres in SW2 SW2, Section 5, Township 3 South, Range 4 West, W.M., with a date of priority of June 27, 1939, be severed therefrom and simultaneously and without loss of priority transferred to stock use within the SW2 SW2, Section 5, Township 3 South, Range 4 West, W.M.

It is FURTHER ONDERED that said water so transferred shall be applied to beneficial use on or before October 1, 1975.

It is FURTHER ORDERED that the quantity of water diverted for stock use shall not exceed 0.06 cubic foot per second.

It is FURTHER ORDERED that the following provisions shall be carried out prior to the diverting of water at the new point of diversion as herein confirmed.

> That the diversion works shall include an in line flow meter, a weir, or other suitable device for measuring the water to which the applicant is entitled.

> That the type and plans of the measuring device be approved by the watermaster before the beginning of construction work and that the weir or measuring device be installed under the general supervision of said watermaster.

REERS FALLES

MOTTOD LIA

MAC NO

It is FURTHER ORDERED that certificate of water right heretofore issued to Bob B. Webb and recorded at page 15582, Volume 13, State Record of Water Right Certificates, is canceled, and upon receipt of proof satisfactory to the State Engineer of application of water to beneficial use, a certificate of water right shall be issued to Jack D. Frost confirming the extent to which the water has been applied beneficially and including the balance of the lands not involved in this proceeding.

Dated at Salem, Oregon, this 15th day of February, 1974.

WTT COLLOW

MILLERS FALLS

Gibrallar Onion Skin

/s/ CHRIS L. WHEELER State Engineer

STATE OF OREGON

COUNTY OF YAMHILL TO YTCHOO

CERTIFICATE OF WATER RIGHT

This Is to Certify, That BOB, B., WEBB

of Route 1, Yamhill , State of Oregon , has made proof to the satisfaction of the STATE ENGINEER of Oregon, of a right to the use of the waters of

a tributary of Impigation Yambill River, a tributary of Willamette River irrigation

for the purpose of

under Permit No. 13891 of the State Engineer, and that said right to the use of said waters has been perfected in accordance with the laws of Oregon; that the priority of the right hereby confirmed dates from June 27, 1939

that the amount of water to which such right is entitled and hereby confirmed, for the purposes aforesaid, is limited to an amount actually beneficially used for said purposes, and shall not exceed 0.28 cubic foot per second 0.22 cfs

or its equivalent in case of rotation, measured at the point of diversion from the stream. The point of diversion is located in the NW SW1, Section 5, Township 3 South, Range 4 West, W. M.

The amount of water used for irrigation, together with the amount secured under any other right existing for the same lands, shall be limited to one-eightleth of one cubic foot per second per acre or its equivalent for each acre irrigated and shall be further limited to a diversion of not to exceed $2\frac{1}{2}$ acre feet per acre for each acre irrigated during the irrigation season of each year,

Testern

172

and shall

conform to such reasonable rotation system as may be ordered by the proper state officer. A description of the place of use under the right hereby confirmed, and to which such right is appurtenant, is as follows: สองนี้เรียวเอน ...

1.6 acres in NE¹/₄ SW¹/₄, as projected on Wm. D. Stillwell D.L.C. 41 1.3 acres in SE¹/₄ SW¹/₄, as projected on Wm. D. Stillwell D.L.C. 41 15.6 acres in SW¹/₄ SW¹/₄, as projected on Wm. D. Stillwell D.L.C. 41 O.3 acre in NE¹/₄ SE¹/₄, as projected on Wm. D. Stillwell D.L.C. 41 3.2 acres in SE¹/₄ SE¹/₄, as projected on Wm. D. Stillwell D.L.C. 41 Section 6, Township 3 South, Range 4 West, W. M. 22.25 5,0

0.06 cfs 27 gpm

> The right to the use of the water for the purposes aforesaid is restricted to the lands or place of use herein described.

> > ious in this 1st day of March

WITNESS the signature of the State Engineer, affixed

CHAS. E. STRICKLIN

State Engineer

, 194 9

Recorded in State Record of Water Right Certificates, Volume 13 , page 15582

PUBLIC NOTICE

NOTICE OF FILING APPLICATION FOR A CHANGE IN USE OF WATER

Notice is given hereby that Jack D. Frost has filed an application for the approval of a change in use of water from N. Yamhill River.

Certificate of water right issued to Bob B. Webb and recorded at page 15582, Volume 13, State Record of Water Right Certificates, confirms a right to the use of 0.28 cubic foot per second of water from the North Yamhill River for the irrigation of, among other lands, 5.0 acres in SW¼ SW¼, Sec. 5, T. 3 S., R. 4 W., W.M., with a date of priority of June 27, 1939.

The applicant herein, constract purchaser of the lands above described, proposes to change the use heretofore made of water from irrigation to stock use.

All persons interested are notified hereby that a hearing will be held at the County Courthouse at McMinnville on February 5, 1974, at 9:30 a.m. All objections to the proposed change, if any there are, will be heard at said time and place. Any and all objections shall be prepared in writing, one copy to be served on Jack D. Frost, Rt. 1, Box 151, Yamhill, Oregon, and one copy filed with the State Engineer, Salem, Oregon, together with a \$5 filing fee at least 10 days prior to the date set for hearing. If no GINEER objections are filed, the application may be approved by the State Engineer without a hearing. Dated at Salem, Oregon, this

Dated at Salem, Oregon, this 7th day of December, 1974. CHRIS L. WHEELER

State Engineer Date of First Publication:

December 13, 1973 Date of Last Publication: December 27, 1973 AFFIDAVIT OF PUBLICATION

STATE OF OREGON, COUNTY OF YAMHILL

I, Harriet J. Miller , being
first duly sworn, depose and say that I am the
of the CARLTON-YAMHILL REVIEW, a newspaper of general circulation
printed and published at Carlton, in the aforesaid county and state, as defined
in Section 58, Oregon Laws, that NOTICE FOR JACK D. FROST
FILING (state engineer) a printed copy of which is hereto annexed,
was published in the entire issue of said newspaper for three

successive and consecutive weeks in the following issues:

D	ecember 13	1973		
D	ecember 20	1973		
D	ecember 27	1973	,	
(Signed)	Har	nich	J. mil	ler
Subscribed and sv	vorn to before r	ne this	18th	day of
January	1	19,74		1
	the	Am.	Comp	The
			Notary Publ	ic for Oregon

7-12-76 (My Commission expires.)



AFFIDAVIT OF PUBLICATION

STATE OF OREGON, COUNTY OF YAMHILL Ss.

I, Harriet J. Miller being
first duly sworn, depose and say that I am the
of the CARLTON-YAMHILL REVIEW, a newspaper of general circulation
printed and published at Carlton, in the aforesaid county and state, as defined
in Section 58, Oregon Laws, that NOTICE FOR JACK D. FROST
FILING (state engineer) a printed copy of which is hereto annexed,
was published in the entire issue of said newspaper for three
successive and consecutive weeks in the following issues:
December 13, 1973
December 20, 1973
December 27, 1973
(Signed) Harriet Miller
Subscribed and sworn to before me this 18th
January 19,74 Junt M. Complex for Oregon
(My Commission expires 7-12-76))

JAN 2 2 1974 STATE ENGINEER SALEM, OREGON

RECEIVED