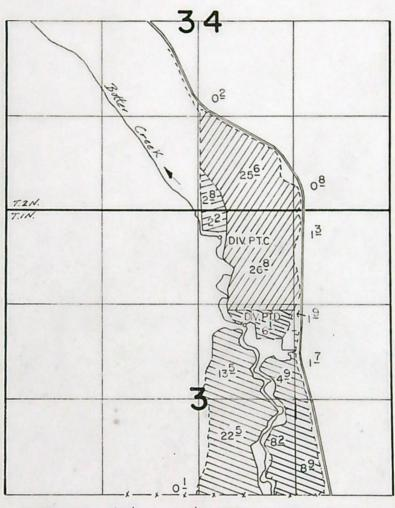

2944

| STATUS OF APPLICATION | DESCRIPTION OF WATER RIGHT | FEES P. | AID |
|--|--|--|---|
| Change in POINT of PIVERSION POUR Date filed 12-4-73 Date of hearing 5-13-75 12-1278 Place of hearing Approx, Organi Date of order 9-17-79 Vol. 32 page 38 4 Date for application of water 10-1-70 Proof mailed MAY 1 2 1989 JAN 1 2 1990 Proof received | Name of stream BUTTER CREEK Trib. of County of MORROW Use ERRIGATION, DOMESTIC & STOCK Quantity of water No. of acres 1275 Name of ditch Date of priority 1872, 1890, 1896 In name of W.J. Wattenburger Butter Creek Adjudication, Vol. 1, page 273 | 12-4-73 30.00 3-28-74 40.00 f. 7-19-79 75-50 TOTAL 8/4/74 75-50 8-13-76 40-6 6-20-40-71-10-5 40-6 FEES REFU | 37642 20.10. 39273 12913 12913 120m 55529 120m 55529 120m 55529 120m 55529 120m 55529 |
| Certificate issued 12 1999. Vol. page 61997 64173 Contaction of the contaction of th | App. No. Per. No. Cert. No. 2765 Certificate cancelled Notation made on record by | po H 43 06 PO D 15 22 PO 34 50 PO 0 15 22 PO 34 50 PO 0 15 20 PO 0 | Checked (Transfer 222 to recording Checked H H H H H H H H H H H H H |
| Transfer 3333 involves part of same right See File No T-3333 for priority-location finis | Stream Pt. of Div. Calendar CHECKED TO RECORDS Twp, & Rge. Decree-vault Cert. of W/R Per. Folder Chaindex Exp. Cross Cet. | Twp. & Rge. Decree-vault Decree-safe Cert. of W/R Per. Folder Chaindex Cross Ref. Power Claim Abstracts | |

T. 182N., R. 27E., W.M.





DIV. PT.C LOC. 370'S. 8. 300'E. FROM NI/4 COR. SEC. 3. DIV. PT.D LOC. 1600'S. 8. 630'E. FROM NI/4 COR. SEC. 3.

FINAL PROOF SURVEY

UNDER



TRANSFER 2944

EDWARD BURL WATTENBURGER, JR.

Surveyed .2-8 ... 19.78 , by .R.F. BARWIN V. L. CHURCH

STATE OF OREGON

COUNTIES OF MORROW AND UMATILLA

CERTIFICATE OF WATER RIGHT

THIS CERTIFICATE ISSUED TO

Superseded by Cert. No. 104173

EDWARD BURL WATTENBERGER, JR STAR ROUTE ECHO, OREGON 97826

confirms the right to use the waters of BUTTER CREEK, a tributary of UMATILLA RIVER, for the purpose of IRRIGATING 127.5 ACRES.

The right has been confirmed by decree of the Circuit Court of the State of Oregon for UMATILLA County. The decree is of record at Salem, in the Order Record of the WATER RESOURCES DIRECTOR, in Volume 3, at page 250. The date of priority is 1872 FOR TRACT 1, 1890 FOR TRACT 2, AND 1896 FOR TRACT 3.

The right is limited to not more than 2.53 CUBIC FEET PER SECOND, IF AVAILABLE AT THE ORIGIONAL POINTS OF DIVERSION, IDENTIFIED AS POINTS A AND B HEREIN, BEING; 0.10 CFS TRACT 1, 1.12 CFS TRACT 2, AND 1.31 CFS TRACT 3.

The points of diversion are located as follows:

A - SE 1/4 NE 1/4, SECTION 15, B - SW 1/4 NE 1/4, SECTION 10, C - NW 1/4 NE 1/4, SECTION 3, D - SW 1/4 NE 1/4, SECTION 3, T 1 N, R 27 E, W.M.; A - 1650 FEET SOUTH & 1250 FEET WEST FROM NE CORNER OF SECTION 15, B - 10 FEET NORTH & 2000 FEET WEST FROM E 1/4 CORNER OF SECTION 10, C - 370 FEET SOUTH & 300 FEET EAST, D - 1600 FEET SOUTH & 630 FEET EAST, BOTH FROM N 1/4 CORNER SECTION 3.

The amount of water used for irrigation, together with the amount secured under any other right existing for the same lands, shall be limited to a diversion of not to exceed 4.0 acre-feet per acre for each acre irrigated during the irrigation season of each year.

A description of the place of use under the right, and to which such right is appurtenant, is as follows:

SEE NEXT PAGE

| | TRACT 1 | TRACT 2 | TRACT 3 |
|-------------------|-----------|------------|------------|
| NW 1/4 SE 1/4 | | 0.2 ACRE | |
| SW 1/4 SE 1/4 | 2.8 ACRES | 25.6 ACRES | |
| SE 1/4 SE 1/4 | | 0.8 ACRE | |
| SECTION 34 | | | |
| T 2 N, R 27 E, WM | | | |
| NE 1/4 NE 1/4 | | 1.3 ACRES | |
| NW 1/4 NE 1/4 | 2.2 ACRES | 26.8 ACRES | |
| SW 1/4 NE 1/4 | | 1.9 ACRES | 24.5 ACRES |
| SE 1/4 NE 1/4 | | | 1.7 ACRES |
| NE 1/4 SE 1/4 | | | 8.9 ACRES |
| NW 1/4 SE 1/4 | | | 30.7 ACRES |
| NE 1/4 SE 1/4 | | | 0.1 ACRE |
| SECTION 3 | 5.0 | 56.6 | 65.9 |
| T 1 N. R 27 E. WM | | | |

This certificate is issued to confirm ADDITIONAL POINTS OF DIVERSION AND A CHANGE IN PLACE OF USE approved by an order of the Water Resources Director entered SEPTEMBER 17, 1979, and together with certificate 61998, supersedes certificate 2705, State Record of Water Right Certificates.

The issuance of this superseding certificate does not confirm the status of the water right in regard to the provisions of ORS 540.610 pertaining to forfeiture or abandonment.

The right to the use of the water for the above purpose is restricted to beneficial use on the lands or place of use described and shall be subject to all other conditions and limitations contained in said decree.

WITNESS the signature of the Water Resources Director, affixed this date JULY 21, 1989.

/s/ WILLIAM H. YOUNG
Water Resources Director

Recorded in State Record of Water Right Certificates numbered 61997

T-2944.BE

BEFORE THE WATER RESOURCES DIRECTOR OF OREGON

MORROW COUNTY

IN THE MATTER OF THE APPLICATION OF)
EDWARD BURL WATTENBURGER, JR., FOR)
APPROVAL OF CHANGES IN PLACE OF USE)
AND POINT OF DIVERSION OF WATER)

ORDER APPROVING TRANSFER NO. 2944 AND RECINDING PRIOR ORDER

On December 4, 1973, an application was filed in the office of the Water Resources Director by Edward Burl Wattenburger, Jr., for approval of changes in place of use and point of diversion of water from Butter Creek, pursuant to the provisions of ORS 540.510 to 540.530.

The certificate recorded at page 2705, Volume 3, State Record of Water Right Certificates, in the name of W.J. Wattenburger, describes a right which includes the use of not to exceed 0.10 cubic foot per second with a priority date of 1872, 1.12 cubic feet per second with a priority date of 1890, and 1.31 cubic feet per second with a priority date of 1896, all from Butter Creek, for stock and for irrigation of a certain 127.5 acres, being 26.5 acres in SW4 SE4 and 2.0 acres in SE4 SE4 of Section 34, Township 2 North, Range 27 East, W.M.; 1.0 acre in NE4 NE4, 23.0 acres in NW4 NE4, 23.0 acres in SW4 NE4, 3.0 acres in SE4 NE4, 10.0 acres in NE4 SE4 and 39.0 acres in NW4 SE4 of Section 3, Township 1 North, Range 27 East, W.M.

Water for the said right is diverted at two points: (a) 1650 feet South and 1250 feet West from the Northeast Corner of Section 15, being within the SE4 NE4 of Section 15, Township 1 North, Range 27 East, W.M.; and (b) 10 feet North and 2000 feet West from the East Quarter Corner of Section 10, being within the SW4 NE4 of Section 10, Township 1 North, Range 27 East, W.M.

The applicant herein, owner of the lands above described, proposes changes in place of use and point of diversion, without loss of priority, to thereafter irrigate a certain 4.0 acres in SW4 SE4 of said Section 34, and 1.0 acres in NW4 NE4 of said Section 3 with a priority date of 1872; a certain 0.4 acre in SE4 SE4 of said Section 34, 1.0 acre in NE4 NE4, 9.3 acres in NW4 NE4, 16.9 acres in SW4 NE4, 3.3 acres in SE4 NE4, 10.5 acres in NE4 SE4 and 15.2 acres in NW4 SE4 of said Section 3 with a priority date of 1890; and 29.4 acres in SW4 SE4 of said Section 34 10.1 acres in NW4 NE4, 6.9 acres in SW4 NE4 and 19.5 acres in NW4 SE4 of said Section 3 with a priority date of 1896, from the points of diversion (a) and (b), described above, and two additional points of diversion: (c) 320 feet South and 2400 feet West from the Northeast Corner of Section 3, being within the NW4 NE4 of Section 3, Township 1

Range 27 East, W.M.; and (d) 1500 feet South and 2180 feet West from the Northeast Corner of Section 3, being within the SW4 NE4 of said Section 3.

Notice of the application, pursuant to ORS 540.520(2), was published in the Heppner Gazette-Times, a newspaper printed and having general circulation in Morrow County, Oregon, for a period of three weeks in the issues of October 19 and 26, and November 2, 1978.

Mr. William I. Porfily, Watermaster, has filed a statement to the effect that the proposed changes in place of use and point of diversion may be made without injury to existing rights.

No objections having been filed and it appearing that the proposed changes in place of use and point of diversion may be made without injury to existing rights, the application should be approved.

NOW, THEREFORE, it hereby is ORDERED that the requested changes in place of use and point of diversion of water from Butter Creek, as described herein, without loss of priority, are approved.

It is FURTHER ORDERED that the quantity of water diverted at the new points of diversion, together with that diverted at the old points of diversion, shall not exceed the quantity of water available at the old points of diversion under the subject right.

It is FURTHER ORDERED that the following provisions shall be effective when in the judgment of the watermaster it becomes necessary to install headgates and measuring devices:

That the diversion works shall include an in line flow meter, a weir, or other suitable device for measuring the water to which the applicant is entitled;

That the type and plans of the measuring device be approved by the watermaster before the beginning of construction work and that the weir or measuring device be installed under the general supervision of said watermaster.

It is FURTHER ORDERED that the construction work shall be completed and the change in point of diversion of water made and that said water so transferred shall be applied to beneficial use on or before October 1, 1980.

The said certificate heretofore issued to W. J. Wattenburger and recorded at page 2705, Volume 3, State Record of Water Right Certificates, was canceled by an order of the Water Resources Director dated September 17, 1979, approving transfer application No. 3333; therefore,

It is FURTHER ORDERED that upon proof satisfactory to the Water Resources

Director of completion of works and beneficial use of water to the extent intended under the provisions of this order, a confirming certificate of water right shall be issued to the applicant herein.

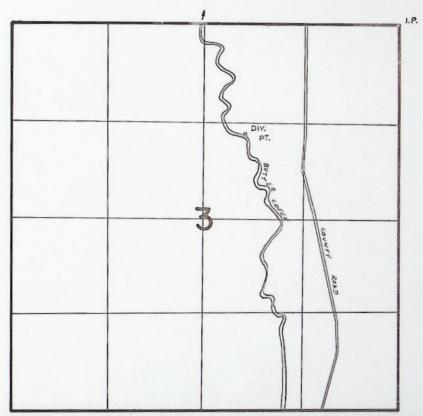
It is FURTHER ORDERED that the prior order of the Water Resources Director dated May 19, 1975, and recorded at pages 322 to 324, Volume 25, Special Order Record, approving transfer application No. 2944 for change in point of diversion only be, and the same hereby is, recinded.

Dated at Salem, Oregon this 17th day of September, 1979.

James E. Sexson

Director

T. IN. R. 27E. W.M.



DIV. PT. LOC. 1150'N & 570'E FROM CENTER OF SEC 3

FINAL PROOF SURVEY

TRANSFER 2944

BURL WATTENBURGER, JR.

Surveyed 2-8 1978, by R. BARWIN

BEFORE THE STATE ENGINEER OF OREGON
Morrow County

IN THE MATTER OF THE APPLICATION)
OF BURL WATTENBURGER, JR. FOR
THE APPROVAL OF AN ADDITIONAL)
POINT OF DIVERSION OF WATER
FROM BUTTER CREEK

ORDER APPROVING TRANSFER NO. 2344

On December 4, 1973, Burl Wattenburger, Jr. filed an application in the office of the State Engineer for the approval of an additional point of diversion of water from Butter Creek, pursuant to the provisions of ORS 540.510 to 540.530.

Certificate of water right issued to W. J. Wattenburger and recorded at page 2705, Volume 3, State Record of Water Right Certificates, confirms a right to the use of not to exceed 4.95 cubic feet per second of water from Butter Creek for the irrigation of, among other lands, 23.0 acres in NW NE and 23.0 acres in SW NE , Section 3, Township 1 North, Range 27 Bast, W. M., with a date of priority of 1896. These lands are irrigated from two points of diversion located 2500 feet South and 1400 feet West and 2500 feet South and 1750 feet West, both from the NE Corner, Section 10 within SW SE , Section 10, Township 1 North, Range 27 East, W. M.

The applicant herein, owner of the lands above described, proposes to maintain the present points of diversion and establish an additional point of diversion to be located 1500 feet South and 2180 feet West from the NE Corner of Section 3, being within the SW2 NE2, Section 3, Township 1 North, Range 27 East, W. M.

Notice of the filing of the application was given by publication setting forth a time and place certain for hearing objections to the proposed change in point of diversion of water, if any there were, namely; at the

county courthouse in Heppner, Oregon on May 13, 1975, at 9:30 a.m. The notice was published in the Heppner Gazette Times a newspaper printed and having general circulation in Morrow County, Oregon, for a period of three weeks in the issues of March 20, 27, and April 3, 1975. The date set for hearing in said notice was not less than thirty days after the last publication of the notice.

Mr. William I. Porfily, Watermaster of District No. 5, has filed a report to the effect that the proposed change in point of diversion of water may be made without injury to existing rights.

No objections having been filed and it appearing that the proposed change in point of diversion may be made without injury to existing rights, the application should be approved.

NOW, THEREFORE, it hereby is ORDERED that the applicant may maintain the following points of diversion of water from Butter Creek: located 2500 feet South and 1400 feet West and 2500 feet South and 1750 feet West, both from the NE Corner, Section 10, being within the SW SET of Section 10, Township 1 North, Range 27 East, W. M. and may establish and maintain an additional point of diversion to be located 1500 feet South and 2180 feet West from the NE Corner of Section 3, being within the SW NET of Section 3, Township 1 North, Range 27 East, W. M. for the irrigation of 23.0 acres in NW NET and 23.0 acres in SW NET, Section 3, Township 1 North, Range 27 East, W. M., with a date of priority of 1896.

It is FURTHER ORDERED that the construction work shall be completed and the change in point of diversion of water made on or before October 1, 1976.

It is FURTHER ORDERED that the quantity of water diverted at the new point of diversion shall not exceed the quantity of water available at

the old point of diversion, and shall not exceed 0.91 cubic feet per second.

It is FURTHER ORDERED that the following provisions shall be effective when in the judgement of the watermaster it becomes necessary to install headgates and measuring devices.

That the diversion works shall include an in line flow meter, a weir, or other suitable device for measuring the water to which the applicant is entitled.

That the type and plans of the measuring device be approved by the watermaster before the beginning of construction work and that the weir or pasuring device be installed under the general supervision of said watermaster.

It is FURTHER ORDERED that certificate of water right heretofore issued to W. J. Wattenburger and recorded at page 2705, Volume 3, State Records of Water Right Certificates, is canceled, and in lieu thereof a new certificate be issued covering the balance of the lands not involved in this proceeding and upon receipt of proof satisfactory to the State Engineer of completion of the additional point of diversion, a certificate of water right shall be issued to Burl Wattenburger, Jr. confirming the additional point of diversion.

Dated at Salem, Oregon, this 19th day of May, 1975.

CHRIS L. WHEELER State Engineer

Supersecord by

STATE OF OREGON

WATER DIVISION NO. 2 COUNTY OF UNATIMA AND MORROW

CERTIFICATE OF WATER RIGHT

(For Rights which have been confirmed by the Courts)

This is to Certify, That W. J. WATTENBURGER,

of Galloway State of Oregon, has a right to the use of the waters of Butter Creek, a tributary of the Umatilla River,

for the purpose of the irrigation of 249.5 acres of land, domestic and stock use,

and that said right has been confirmed by decree of the Circuit Court of the State of Oregon for Umatilla County, and the said decree entered of record at Salem, in the Order Record of the Empediation of the State of Oregon, in Volume 3, at page 250; that the priority of the right hereby confirmed dates from 1872 for 0.20 cubic feet per second, 1890 for 1.45 cubic feet per second, and 1896 for 3.29 cubic feet per second,

that the amount of water to which such right is entitled and hereby confirmed for the purpose's aforesaid, is limited to an amount actually beneficially used for said purpose's, and shall not exceed 4.95 cubic feet per second and shall be subject to all other conditions and limitations contained in said decree.

A description of the lands irrigated under such right, and to which the water hereby confirmed is appurtenant, or, if for other purposes, the place where such water is put to beneficial use, is as follows: 26.5 acres in the Southwest quarter of Southeast quarter and 2 acres in the Southeast quarter of Southeast quarter of Section hirty-four, Township Two North, Range Twenty-seven East of Willamette "cridian, in Umatilla County, Oregon. I acre in the Lorthwast quarter of Northwast quarter of Northwast quarter of Northwast quarter; 3 acres in the Southeast quarter of Northwast quarter; 3 acres in the Southeast quarter of Northwast quarter; 39 acres in the Northwast quarter of Southeast quarter; 39 acres in the Northwast quarter of Southeast quarter of South

The right to the use of the water aforesaid hereby confirmed is restricted to the lands or place of use herein described.

WITNESS the seal and signature of the Water Board and J, affixed this 29th day

of December , 1919...
STATE WATER BOARD

Company of the Compan

(SEAL OF STATE WATER BOARD)

By Percy A. Cupper,
State Engineer, President

Attest:

R. W. Potter, Secretary

Recorded in State Record of Water Right Certificates, Volume 15 page 2705

RECEIVED

APR 9 1975 STATE ENGINEER SALEM, OREGON

AFFIDAVIT OF PUBLICATION

NOTICE OF FILING APPLICATION FOR ADDITIONAL POINT OF DIVERSION

Notice is given hereby that Burl Wattenburger. Jr., has filed an application for the approval of an additional point of diversion of water from Butter Creek.

Certificate of water right issued to W. J. Wattenburger and recorded at page 2705. Volume 3. State Record of Water Right Certificates, confirms a right to the use of 4.95 cubic feet per second of water from Butter Creek for the irrigation of, among other lands, 23.0 acres in NW1, NE1, and 23.0 acres in SW1, NE1, Sec. 3. Tp. 1 N., R. 27 E., W. M., with a date of priority of 1896.

The points of diversion are located 2500 ft. S. and 1400 ft. W. and 2500 Ft. S. and 1750 ft. W., both from the NE corner, Sec. 10, and within SW¹ 1 SE¹ 1, Sec. 10, Tp. 1 N., R. 27 E., W.M.

The applicant herein, owner of the lands above described, proposes to maintain the present points of diversion and establish an additional point of diversion to be located 1500 ft. S. and 2180 ft. W. from the NE corner of Sec. 3, being within the SW¹₁ NE¹₁, Sec. 3, Tp. 1 N., R. 27 E., W.M.

All persons interested are notified hereby that a hearing will be held at the county courthouse at Heppner, Oregon. on May 13, 1975, at 9:30 a.m. All objections to the proposed change, if any there are, will be heard at said time and place. Any and all objections should be prepared in writing, one copy to be served on Burl Wattenburger, Jr., Star Route, Echo, Oregon 97826, and one copy filed with the State Engineer, Salem, Oregon, together with a \$5 filing fee at least 10 days prior to the date set for hearing. If no objections are filed the application may be approved by the State Engineer without a hearing.

Dated at Salem, Oregon, this 13th day of March, 1975.

> CHRIS L. WHEELER, State Engineer.

Published March 20, 27; April 3, 1975.

| STATE OF OREGON County of Morrow ss: |
|--|
| I, Neil Parks |
| being first duly sworn, depose and say that I am the editor of the HEPP- |
| NER GAZETTE-TIMES, a newspaper of gen- |
| eral circulation, as defined by O.R.S. 193.010 |
| and 193.020; printed and published at Heppner, |
| Oregon: that theNotice of filing |
| application for additional point of. |
| diversion |
| |
| a printed copy of which is hereto annexed, was |
| published in the entire issue of said newspaper |
| forthree successive and consecutive |
| weeks in the following issues: March 20, 27, |
| April 3, 1975. |
| |
| |
| Mer Von Ha |
| purcula |
| Subscribed and sworn before me this |
| 8 day of April , 1975. |
| Notary Public for Oregon |
| My Commission Expires: 3-22-19 |
| (SEAL) |

AFFIDAVIT OF PUBLICATION



with a priority date of 1896, from the points of diversion (a) and (b), described above, and two additional points of diversion: (e) 1450 ft S & 720 ft W from the NE Corner of Sec 10, being within the SE¼ NE¼ of Sec 10, T 1N, R 27E, WM; and (f) 375 ft N & 1420 ft W from the NE Corner of said Sec 10, being within the SW¼ SE¼ of Sec 3, T 1N, R 27E, WM.

All persons interested are notified hereby that a hearing will be held at the county courthouse at Heppner, Oregon, on February 14, 1979, at 9:30 a.m. All objections to the proposed changes, if any there are, will be heard at said time and place. Any and all objections against either or both said applications shall be in writing: one copy to be served on the applicant and one copy filed with the Water Resources Department, Sal-

em, OR 97310, together with a \$10 filing fee, at least 10 days prior to the date set for hearing.

The address for Edward
Burl Wattenburger, Jr., is
Rural Route, Echo, OR 97826.
The address for Earl W. and Irma Dorene Wattenburger is
c-o Eldon Witherrite, Echo,
OR 97826

The address for Edward

d say that I
apper of gen-

OR 97826

IF NO OBJECTIONS ARE
FILED, THE APPLICATIONS MAY BE APPROVED
BY THE WATER RESOURCES DIRECTOR WITHOUT A CATIONS Have
HEARING. Administrative
rules pertaining to the filing of a protest will be furnished by the Water Resources Director without a hearing.

aper of genR.S. 193.010

at Heppner,

Cations Have

Water Resources

Unger Jr. &

Dated at Salem, Oregon this 9th day of October, 1978.

James E. Sexson nnexed, was

Director nnexed, was

Published December 21, 28, d newspaper
1978 and January 4, 1979.

weeks in the following issues: Dec. 21 & 28.

1978 & Jan. 4, 1979

Subscribed and sworn before me this

3/st day of January, 19.79

Notary Public for Oregon

My Commission Expires: May 25,1982 (SEAL)

RECEIVED

FEB 7 1979
WATER RESOURCES DEPT.
SALEM, OREGON

That portion of the said right appurtenant to the Edward Burl Wattenburger, Jr., lands is for use of not to exeed 0.10 c.f.s. with a priority date of 1872 for irrigation of a certain 5.0 ac; 1.12 c.f.s. with a priority date of 1890 for irrigation of a certain 56.6 ac; and 1.31 c.f.s. with a priority date of 1896 for irrigation of a certain 65.9, ac all within the S½ SE¼ of said Sec 34, the NE¼ and the N½ SE¼ of said Sec. 3.

By application No. 2944, Edward Burl Wattenburger, Jr., proposes changes in place of use and point of diversion, without loss of priority, to thereafter irrigate a certain 4.0 ac in SW1/4 SE1/4 of said Sec 34 and 1.0 ac in NW1/4 NE1/4 of said Sec 3 with a priority date of 1872; a certain 0.4 ac in SE 1/4 SE 1/4 of said Sec 34, 1.0 ac in NE¼ NE¼, 9.3 ac in NW¼ NE14, 16.9 ac in SW14 NE14, 3.3 ac in SE¼ NE¼, 10.5 ac in NE1/4 SE1/4 and 15.2 ac in NW1/4 SE1/4 of said Sec 3 with a priority date of 1890; and 29.4 ac in SW1/4 SE1/4 of said Sec 34, 10.1 ac in NW4 NE4, 6.9 ac in SW1/4 NE1/4 and 19.5 ac in NW 1/4 SE 1/4 of said Sec 3 with a priority date of 1896, from the points of diversion (a) and (b), described above, and two additional points of diversion: (c) 320 ft S and 2400 ft W from the NE Corner of Sec 3, being within the NW1/4 NE 1/4 of Sec 3, T 1N, R 27E, WM; and (d) 1500 ft S and 2180 ft W from the NE Corner of Sec 3, being within the SW1/4 NE¼ of said Sec 3.

That portion of the said right appurtenant to the Earl W. and Irma Dorene Wattenburger lands is for use of not to exeed 0.10 c.f.s. with a priority date of 1872 for irrigation of a certain 5.0 ac; 0.34 c.f.s. with a priority date of 1890 for irrigation of a certain 17.0 ac; and 1.98 c.f.s. with a priority date of 1896 for irrigation of a certain 100.0 ac, all within the S½ SE¼ of said Sec3 and the NE¼ of said Sec 10.

By application No. 3333, Earl W. & Irma Dorene propose Wattenburger changes in place of use & point of diversion, without loss of priority, to thereafter irrigate a certain 5.0 ac in NE1/4 NE1/4 of said Sec 10 with a priority date of 1872; a certain 1.4 ac in SW14 SE14 & 13.2 ac in SE14 SE1/4 of said Sec 3 and 2.4 ac in NE1/4 NE1/4 of said Sec 10 with a priority date of 1890; and a certain 33.9 ac in SW1/4 SE1/4 of said Sec 3, 3.0 ac in NE1/4 NE14, 32.0 ac in NW1/4 NE1/4, 20.0 ac in SW1/4 NE1/4 &11.1 ac in SE1/4 NE1/4 of said Sec 10 Notary Public for Oregon

My Commission Expires: 12, 25, 1982

(SEAL)

RECEIVED
FEB 7 1979
WATER RESOURCES DEPT.
SALEM, OREGON

171 cinc (+ 3 lines for hd = 174)

International Table Tennis League, "And since Olson is not the kind of man of holding his championes." publicity value of holding his championships publicity value of models with an amplionship in the sticks, press releases were immediately and a sticle concludes with. We do so

The article concludes with, "We do some by the multiplicity to get the multiplicity the multiplicity to get the multiplicity t The article concludes with, we go somethings with our publicity to get the public's there's no more shows. said later. "But there's no more show business or super bowl" say, the world series or super bowl."

"The publicity worked. A big crowd with the champion of the ch Haiti edge Thailand for the championship h Haiti edge Industry wire services and sprey Carried by the major wire services and sprey and Bochenski a national sprey and sprey and sprey are the services are the services and sprey are the services are the servic the Northwest. Judy Bochenski, a native on made it to the cover of Time as the youngest U.S. 'ping pong diplomacy' in 1972—was part side (none of the Haitians were from Haiti-o

"Back in Heppner, the memories in occasional bumper sticker, construction cap or about town you see the legend writ large, 'Hepp Pong Capital of the World."

Old-fashioned discipline required that all a appreciation for Christmas gifts needed to be written before the old year ended. Also into families have long been encouraged to take to living patterns and to resolve to achieve improve new year.

While we were living in the parsonage al clipped a most admirable set of resolutions in



AFFIDAVIT OF PUBLICATION

| STATE OF OREGON county of Morrow ss: |
|--|
| I, Terry M. Hager |
| being first duly sworn, depose and say that I am the Managing Editor of the HEPP- |
| NER GAZETTE-TIMES, a newspaper of gen- |
| eral circulation, as defined by O.R.S. 193.010 |
| and 193.020; printed and published at Heppner, Oregon: that the Notice Of Applications Have |
| Been Filed In The Office Of The Water Resourses |
| Director By Edward Burl Wattenburger Jr. & |
| .Earl. W. and Dorene Wattenburger |
| a printed copy of which is hereto annexed, was |
| published in the entire issue of said newspaper forthree successive and consecutive |
| weeks in the following issues: Dec. 21 & 28, |
| 1978 & Jan. 4, 1979 |
| |
| |
| kory In Joge |
| Subscribed and sworn before me this |
| 3/st day of January, 19.79 |
| Notary Public for Oregon |

RECEIVED FEB 7 1979

(SEAL)

WATER RESOURCES DEPT. SALEM, OREGON

My Commission Expires: May 25,1982