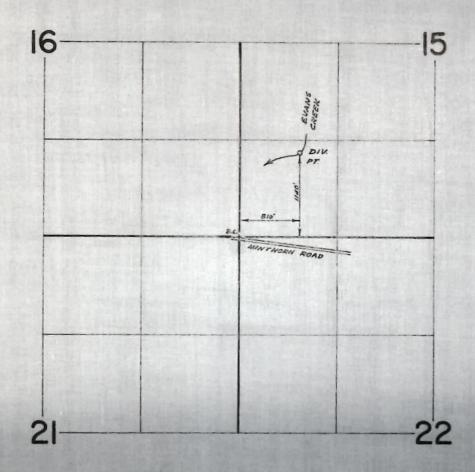


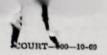
STATUS OF APPLICATION	DESCRIPTION OF WATER RIGHT	FEES PAID		
Change in Pt of Diversion	Name of stream Ednas Creek	3 - 22 - 73	Amount 25.00	Receipt No. 32989
Date filed MAR 22, 1973 Date of hearing May 30, 1973	Use Jeigatides	3-22-73 5-9-73 TOTAL	40.00 PON 0.334 PON	33999
Place of hearing Medfold Jackson Co. Courthouse Date of order 12-19-73 Vol. 23, page 461	Name of ditch Vroman dilch	5-9-73	3.00 Cert. Fee	33720
Date for application of water 10-1-74 Proof mailed	In name of Paul S. Seeley Supplemental Process	Date	FEES REFUNDED	Check No.
Certificate issued A1 7 4 197 5 34 42160 NOV 23 1976 36 43976	App. No Per. No Cert. No. 36817 Certificate cancelled Notation made on record by			
REMARKS		Name Stream Pt. of Calen	Div. dar KED TO RECORDS:	Checked
		Decre Decre Cert.	e-vault WAC e-sufe WAC of W/R WAC folder dex Ref.	

T.35S., R.4W., W.M.



FINAL PROOF SURVEY

Transfer Applicati		0		ern	nit No
OBERT	S.	AND	DIAN	A	M. CRONHARDT
Surveyed	May	6	1975	by	D. Norby



STATE OF OREGON

COUNTY OF **JACKSON**

CERTIFICATE OF WATER RIGHT

Robert S. & Diana M. Cron hardt

This Is to Certify, That

PAUL S. SPELEY

3004 Constellation Dr.

colorado Springs, State of

Colo 80906

Oregon , has a right

of 1834 G. W. Vista Avenue to the use of the waters of Evans Creek

a tributary of Rogue River 24.8
domestic, stock and irrigation of 74.5 acres

for the purpose of

and that said right has been confirmed by decree of the Circuit Court of the State of Oregon for Jackson County, and the said decree entered of record at Salem, in the Order Record of the STATE ENGINEER, in Volume 16, at page 523; that the priority of the right thereby 1902 confirmed dates from

that the amount of water to which such right is entitled, for the purposes aforesaid, is limited to an amount actually beneficially used for said purposes, and shall not exceed 1.24 cubic feet per second

SW45W4 Sec 15

The point of diversion is located in the SEA NEX, Section 11, T. 35 S., R. 4 W., W. M. 1140' N : 810' E from the SW cor Sec 15

A description of the place of use under the right, and to which such right is appurtenant, is as

21.6 acres in swtswt 3. Z

Sec 15

T355 RAW WM

acres in Lot (SEM. NEM, Section 21, SWM. NWM, Section 22)

acres in Lot 10

(SW/ SW/ and SE/ SW/ Section 15)

+.3 acres in Lot 11

(NA/ SW/, Section 15) acres in Lot 13

(SEM SWM, Section 15) acres in Lot 14

ANEX NWY and NWW NWW

Section 22) 9 acres in Lot 19

(NW/4, Section 22) O acres in Lot 16

(5½ NW/, Section 22) O acres in that part of

Lot 19 (SW/4 SW/4, Section 22)

South of a line 440 feet South of and parallel to the North line of said Lot 19.

All above Lot designations are in Pleasant Valley Farm Tracts, as designated, numbered and described on the official plat thereof now on record in the office of the County Clerk of Jackson County.

Cert. No 1 Sp. Or. V. 24p. 196 Section 15
T. 35 S. R. 4 W., W. M.

being within the following described

Beginning at a point on the North line of Section 15, T. 35 S., R. 4 W., W. M. which is 708 feet west of the NE Corner thereof; thence South 419.5 feet; thence North 83° 15' West to the center of Evans Creek; thence in a Northeasterly direction along said Creek to the North line of Section 15; thence East to the point of beginning.

This certificate is issued to confirm a change in	7
approved by an order of the Water Resources Director entered Dec 19, 1973, together with cert 40379 and supersedes certificate of water right issued to above	
and supersedes certificate of water right issued to	
and recorded at Page 36817 , Volume 28 , State Record of Water Right Cert	ficates.

And said right shall be subject to all other conditions and limitations contained in said decree. The right to the use of the water for the purposes aforesaid is restricted to the lands or place of use herein described.

The right to the use of the water for the purposes aforesaid is restricted to the lands or place of use herein described.

WITNESS the signature of the State Engineer, affired

this date

CHRIS I. WHEELER

State Engineer

Recorded in State Record of Water Right Certificates, Volume

28, page 36817

BEFORE THE STATE ENGINEER OF OREGON

Jackson County

IN THE MATTER OF THE APPLICATION OF ROBERT S. AND DIANA M. CRONHARDT FOR THE APPROVAL OF A CHANGE IN POINT OF DIVERSION OF WATER FROM EVANS CREEK

ORDER APPROVING TRANSFER NO. 2778

On March 22, 1973, Robert S. and Diana M. Cronhardt filed an application in the office of the State Engineer for the approval of a change in point of diversion of water from Evans Creek, pursuant to the provisions of ORS 540.510 to 540.530.

By Decree of the Circuit Court for Jackson County, Oregon, entered May 19, 1964, In the Matter of the Determination of the Relative Rights to the Use of the Waters of Rogue River and its Tributaries, a water right was established in the name of Paul S. Seeley for the use of the waters of Evans Creek for domestic, stock, and the irrigation of, among other lands, 21.6 acres in SW2 SW2 and 3.2 acres in SW2 SW2, further described as being located within Lots 10 and 11, Pleasant Valley Farm Tracts, Section 15, Township 35 South, Range 4 West, W.M., with a date of priority of 1902, as evidenced by certificate of water right recorded at page 36817, Volume 28, State Record of Water Right Certificates. These lands are irrigated by means of the Vroman ditch from a point of diversion located 1200 feet North and 100 feet West from the East 2 corner of Section 11, being within the SE2 NE2, Section 11, Township 35 South, Range 4 West, W.M.

The applicants herein, owners of the lands above described, propose to irrigate these lands from a point of diversion to be located 1260 feet North and 1800 feet West from the South & corner of Section 15, being within the SWA SWA, Section 15, Township 35 South, Range 4 West, W.M.

Notice of the filing of the application was given by publication setting forth a time and place certain for hearing objections to the proposed change in point of diversion of water, if any there were, namely: at the county courthouse in Medford, Oregon on May 30, 1973, at 9:30 a.m. The notice was published in the Medford Mail Tribune, a newspaper printed and having general circulation in Jackson County, Oregon, for a period of three weeks in the issues of April 6, 13 and 20, 1973. The date set for hearing in said notice was not less than thirty days after the last publication of the notice.

Mr. David C. Hendrix, Watermaster of District No. 13, has filed a report to the effect that the proposed change in point of diversion of water may be made without injury to existing rights.

No objections having been filed and it appearing that the proposed change in point of diversion may be made without injury to existing rights, the application should be approved.

NOW, THEREFORE, it hereby is ORDERED that the change in point of diversion of water from Evans Creek, to-wit:

From a point located 1200 feet North and 100 feet West from the E 2 corner of Section 11, being within the SE2 NE2 of Section 11, Township 35 South, Range 4 West, W.M.

To a point to be located 1260 feet North and 1800 feet West from the South 1 corner of Section 15, being within the SW1 SW1 of Section 15, Township 35 South, Range 4 West, W.M.

for the irrigation of 21.6 acres in SW1 SW2, and 3.2 acres in SE1 SW1, further described as being within Lots 10 and 11, Pleasant Valley Tracts, Section 15, Township 35 South, Range 4 West, W.M., with a date of priority of 1902, is approved.

It is FURTHER ORDERED that the construction work shall be completed and the change in point of diversion of water made on or before October 1, 1974.

It is FURTHER ORDERED that the quantity of water diverted at the new point of diversion shall not exceed the quantity of water available at the old point of diversion.

Gibraltar Omion Skin

It is FURTHER ORDERED that the following provisions shall be effective when in the judgement of the watermaster it becomes necessary to install headgates and measuring devices.

That the diversion works shall include an in line flow meter, a weir, or other suitable device for measuring the water to which the applicant is entitled.

That the type and plans of the measuring device be approved by the watermaster before the beginning of construction work and that the weir or measuring device be installed under the general supervision of said watermaster.

It is FURTHER ORDERED that certificate of water right heretofore issued to Paul S. Seeley and recorded at page 36817, Volume 28, State Record of Water Right Certificates, is canceled, and in lieu thereof a new certificate be issued covering the balance of the lands not involved in this proceeding and upon receipt of proof satisfactory to the State Engineer of completion of the authorized change in point of diversion, a certificate of water right shall be issued to Robert S. and Diana M. Cronhardt confirming the change in point of diversion.

Dated at Salem, Oregon, this 19th day of December, 1973.

Gibraltan Onion Skin

MILLERS FALLS

/s/ CHRIS L. WHEELER State Engineer

NOTICE OF FILING APPLICATION FOR A CHANGE IN POINT OF DIVERSION OF WATER

Notice is given hereby that Robert and Diana M. Cronhardt have filed an application for the approval of a change to point of diversion of water from Evans Creek.

In the Rogue River Adjudication proceedings a water right was established in the name of Paul S. Seeley for the use of the waters of Evans Creek for domestic and of Evans Creek for domestic and stock use, and irrigation of, among other lands, 21.6 acres in SW14 SW14, and 3.2 acres in SE14 SW14, further described as being located within Lots 10 and 11, Pleasant Valley Farm Tracts, Section 15. Township 35 South, Range 4 West, W.M., with a date of priority of 1902.

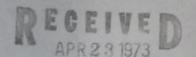
The water is conveyed to these lands by means of the Vroman Ditch from a point of diversion located from a point of diversion located.

from a point of diversion located from a point of diversion jocated 1200 feet North and 100 feet West from the East ½ corner of Section 11. being within the SE½ NE½ of Section 11, Township 25 South, Range 4 West, W.M.

The applicant herein, owner of the lands above described, proposes to irrigate these lands from a point of diversion to be located 1260 feet North and 1800 feet West from the South 1 corner of Section 15, being within the SW1 SW1 of Section 15. Township 35 South, Range 4

West, W.M.
All persons interested are notified hereby that a hearing will be held at the county courthouse at Medford.
Oregon, on May 30, 1973, at 9:30
a.m. All objections to the proposed
change, if any there are, will be
heard at said time and place. Any
and all objections shall be prepared and all objections shall be prepared in writing, one copy to be served on Robert S. and Diana M. Cronhardt, 13840 Sycamore Avenue, Morgan Hill, California, 95037, and one copy filed with the State Engineer, Salem, Oregon, together with a \$5 filing fee, at least 10 days prior to the date set for hearing. It no objections are filed. hearing. It no objections are filed, the application may be approved by the State Engineer without a hearing. Administrative rules per-taining to the filing of a protest will be furnished by the State Engineer upon request. Dated at Salem, Oregon, this 30th day of March, 1973. CHRIS L. WHEELER

State Engineer



Affidavit of Jublication oregon

State of Oregon,
County of Jackson ss.
1. Evalynne D. Smith , being first duly
sworn, depose and say that I am the
Principal Clerk
ADVERTISING MANAGER, PRINCIPAL CLERK, PRINTER OR PRINTER'S FOREMAN)
of Medford Mail Tribune, a newspaper of general circulation, as defined by ORS 193,010 and 193,020; printed and published at Medford in the aforesaid county and state;
that the Notice of Filling Application for A
Change in Pt, Div, of Water - Crohhardt, a printed copy of which is hereto annexed, was published in the entire issue of said newspaper for successive and consecutive Weeks in the
following issues April 6, 13, 20, 1973 (HERE SET FORTH DATES OF ISSUES IN WHICH THE SAME WAS PUBLISHED)
Subscribed and sworn to before me this 20th day of April 1973
Alta Milinday
MOTARY PUBLIC FOR OREGON
My Commission expires 16th day of October / 19 73