2794

Change in 2 Addo. Pts. of Diversion
Date filed April 23, 1973
Date of hearing October 16, 1973
Place of hearing <u>lendleton</u>
Date of order /- 2-74 Vol. 24, page 27
Date for application of water $10 - 1 - 74$
Proof mailed
Proof received MAY 24 1974 40307
Certificate issued
JUN 17 1977 44542

RRC

1 100 A

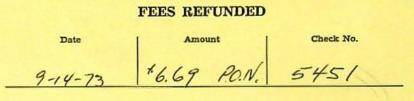
DESCRIPTION OF WATER RIGHT
Name of stream Butter Creek
Trib. of
Use Irrigation
Quantity of water
Name of ditch East Side and West Side Ditches
Date of priority <u>1873</u>
In name of A.H. Sunderman
Butter Creek Adjudication, Vol. 1, page 272
App. No Per. No Cert. No. 2695
Certificate cancelled

Notation made on record by

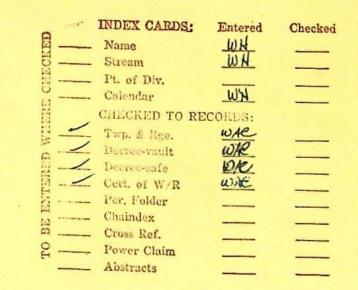
	FEES PAID	
Date	Amount	Receipt No.
4-23-73	33.75	33417
8-13-73	40.00 PON	36084 From Keening Fe
8-13-73 TOTAL	+ 8.75 transfer	red from tecording "
9-14-73	3° Cert. Fee	From P.ON.

794 Susan E. Doherig

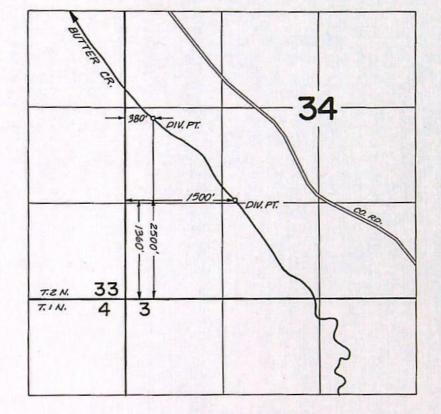
end clim one



REMARKS



T.2N. R.27E. W.M.



FINAL PROOF SURVEY

SUSAN E. DOHERTY

Surveyed April 2 1975, by R.G.Mucken

P. O. D. : NE * SW * NW * SW * SE * SW * Sec 34, T 2N, R 27E. WM 1360 N \$ 1500 E, 2500 N \$ 380 E, N 87 10 E 2700 All From the SW Cor Sec 3 A description of the lands irrigated under such right, and to which the water hereby confirmed is appurtenant, or, if for other purposes, the place where such water is put to beneficial use, is as follows: 14.3 acres in the Northwest quarter of Southwest puarter of Soction Twenty-seven, 6 acres in the Northwest quarter of Nonthwest quarter: 35 acres in the Southwest quarter of Northwest quarter; 3.4 acres in theast quarter of Northwest quarter; 32.1 acres in the Northeast charter est quarter; 39.2 acres in the Northwest quarter of Southwest entheast ind Township Two North, Range Twenty-seven East of Willamette Meridian, in Morrow County 11.4 acres NEASE4 Oregon Sec 33 39.Z 37 Sec 34 TZN RZTE WM The right to the use of the water aforesaid hereby confirmed is restricted to the lands or place of use herein described. Staty This certificate is issued to confirm a change in place of use and points of diversion approved by an order of the Water Resources Director entered January together with cert 40397 1974, and supersedes certificate of to 2695 icouod-(SEAL OF STATE WATER BOARD) By. Percy A. Cupper, State Engineer, President Attest: R. W. Potter, Secretary Recorded. in State Record of Water Right Certificates, Volume Vi page .2696. 7.

Oregon for . Umatilla County, and the said decree entered of record at Salem, in the Order Record of the PATER BOARD of the State of Oregon, in Volume X4 at page 250 ; that the priority of the right hereby confirmed dates from 1873.

and that said right has been confirmed by decree of the Circuit Court of the State of

for the purpose of the irrigation of 164.1 acres of land,

(For Rights which have been confirmed by the Courts) Susan E. Doheri

Oregon

A.H. GUNDENMAN

OF

STATE OF OREGON

WATER

97801

WATER DIVISION NO. 2 COUNTY OF MORROW

Superseded b Cert. No. Spec Or.

RIGHT

has a right to the use of

the waters of Butter Creek, a tributary of the Umatilla River, that the amount of water to which such right is entitled and hereby confirmed for the purposes aforesaid, is limited to an amount actually beneficially used for said pur-poses, and shall not exceed 2000 cubic feet per second, and shall be subject to all other conditions and limitations contained in said decree.

Ohis

of

2700' All from the SW cor Sec 34

CERTIFICATE

Certity, That

State of

is to

Pendleton

STATE OF OREGON

WATER DIVISION NO. 2 COUNTY OF MORROW

CERTIFICATE OF WATER RIGHT

(For Rights which have been confirmed by the Courts)

Chis is to Certify, That A.H. SUNDERMAN

of Echo State of Oregon has a right to the use of the waters of Butter Creek, a tributary of the Umatilla River,

14.3

for the purpose of the irrigation of 178.7 acres of land, domestic and stock use;

and that said right has been confirmed by decree of the Circuit Court of the State of Oregon for Umatilla County, and the said decree entered of record at Salem, in the Order Record of the State VATER BOARD of the State of Oregon, in Volume X at page 250 ; that the priority of the right hereby confirmed dates from 1873.

that the amount of water to which such right is entitled and hereby confirmed for the purposes aforesaid, is limited to an amount actually beneficially used for said purposes, and shall not exceed 2.98 oubic feet per second, and shall be subject to sor all other conditions and limitations contained in said decree.

DIV. PT. SEX SWX See 34 T2N R27E W.M.

A description of the lands irrigated under such right, and to which the water hereby confirmed is appurtenant, or, if for other purposes, the place where such water

is put to beneficial use, is as follows: 14.3 acres in the Northwest quarter of Southwest quarter of Section Twenty-seven, -6 acres in the Northwest quarter of Northwest quarter; 35 acres in the Southwest quarter of Northwest quarter; 3.4 acres in the Southeast quarter of Northwest quarter; 32.1 acres in the Northeast quarter Southwest quarter; 59.2 acres in the Northwest quarter of Southwest quarter and of acres in the Southeast quarter of Southwest quarter of Section Thirty-four, and 11.4 acres in the Northeast quarter of Southeast quarter of Section Thirty-three, Township Two North, Range Twenty-seven East of Willamette Meridian, in Morrow County, Oregon.

14,3 acres NW/4 SW/4 Section # 27 T. 2 N. R.ZTE. W.M.

An order of the State Engineer entered $3an \cdot 2$ 1974, approves a change in <u>Pt of Div</u>. for the irrigation of <u>164.1</u> acres. This certificate is issued to confirm the remaining right and supersedes the certificate heretofore issued to <u>A.H. Sunclerman</u> and recorded at page <u>2695</u>, State Record of Water Right Certificates.

(SEAL OF STATE WATER BOARD)

50

By Percy A. Cupper, State Engineer, President

Attest:

R. W. Potter, Secretary

Recorded in State Record of Water Right Certificates, Volume 7, page .2695. ...

BEFORE THE STATE ENGINEER OF OREGON Umatilla County

IN THE MATTER OF THE APPLICATION OF SUSAN E. DOHERTY FOR THE APPROVAL OF ESTABLISHING ADDITIONAL POINTS OF DIVERSION OF WATER FROM BUTTER CREEK

ORDER APPROVING TRANSFER NO. 2794

On April 23, 1973, Susan E. Doherty filed an application in the office of the State Engineer for the approval of establishing additional points of diversion of water from Butter Creek, pursuant to the provisions of ORS 540.510 to 540.530.

By Decree of the Circuit Court for Umatilla County, Oregon, entered September 9, 1916, In the Matter of the Determination of the Relative Rights to the Use of the Waters of Butter Creek and its Tributaries, a water right was established in the name of A. H. Sunderman for the use of the waters of Butter Creek for the irrigation of, among other lands, 11.4 acres in NE¹/₂ SE¹/₂, Section 33, 6.0 acres in NW¹/₂ NW¹/₂, 35.0 acres in SW¹/₂ NW¹/₂, 3.4 acres in SE¹/₂ NW¹/₃, 32.1 acres in NE¹/₄ SW¹/₄, 39.2 acres in NW¹/₄ SW¹/₂, and 37.0 acres in SE¹/₂ SW¹/₄, Section 34, Township 2 North, Range 27 East, W.M., with a date of priority of 1873, as evidenced by certificate of water right recorded at page 2695, Volume 3, State Record of Water Right Certificates. These lands are irrigated by means of the East Side ditch and West Side ditch from a point of diversion located North 87⁰ 10' East 2700 feet from the Southwest corner of Section 34, being within the SE¹/₄ SW¹/₄, Section 34, Township 2 North, Range 27 East, W.M.

The applicant herein, owner of the lands above described, proposes to maintain the present point of diversion and establish additional points of diversion to be located North 44° 40' East, 2075 feet from the Southwest corner of Section 34, being within the NE¹/₄ SW¹/₄, Section 34, Township 2 North, Range 27 East, W.M., and North 10° 00' East 2550 feet from the Southwest corner of Section 34, being within the NW¹/₄ SW¹/₄, Section 34, Township 2 North, Range 27 East, W.M. Notice of the filing of the application was given by publication setting forth a time and place certain for hearing objections to the proposed additional points of diversion of water, if any there were, namely: at the county courthouse in Pendleton, Oregon on October 16, 1973, at 9:30 a.m. The notice was published in the East Oregonian, a newspaper printed and having general circulation in Umatilla County, Oregon, for a period of three weeks in the issues of August 22, 29 and September 5, 1973. The date set for hearing in said notice was not less than thirty days after the last publication of the notice.

Mr. William A. Holcomb, Watermaster of District No. 5, has filed a report to the effect that the proposed additional points of diversion of water may be established without injury to existing rights.

No objections having been filed and it appearing that the proposed additional points of diversion may be established without injury to existing rights, the application should be approved.

NOW, THEREFORE, it hereby is ORDERED that the applicant may maintain the present point of diversion of water from Butter Creek, to wit:

From a point located North 87° 10' East 2700 feet from the Southwest corner of Section 34, being within the SE_4^1 SW₄, Section 34, Township 2 North, Range 27 East, W.M.

and may establish and maintain the additional points of diversion to be located as follows:

North 44° 40' East 2075 feet from the Southwest corner of Section 34, being within the NE¹/₄ SW¹/₄, Section 34, Township 2 North, Range 27 East, W.M.

North 10° 00' East 2550 feet from the Southwest corner of Section 34, being within the NW_{4}^{1} SW¹₄, Section 34, Township 2 North, Range 27 East., W.M.

for the irrigation of 11.4 acres in NE₄ SE₄, Section 33, 6.0 acres in NW₄ NW₄, 35.0 acres in SW₄ NW₄, 3.4 acres in SE₄ NW₄, 32.1 acres in NE₄ SW₄, 39.2 acres in NW₄ SW₄, and 37.0 acres in SE₄ SW₄, Section 34, Township 2 North, Range 27 East, W.M., with a date of priority of 1873, is approved.

It is FURTHER ORDERED that the construction work shall be completed and the establishment of additional points of diversion of water made on or before October 1, 1974.

It is FURTHER ORDERED that the quantity of water diverted at the new points of diversion shall not exceed the quantity of water available at the old point of diversion.

It is FURTHER ORDERED that the following provisions shall be effective when in the judgement of the watermaster it becomes necessary to install headgates and measuring devices.

> That the diversion works shall include an in line flow meter, a weir, or other suitable device for measuring the water to which the applicant is entitled.

That the type and plans of the measuring device be approved by the watermaster before the beginning of construction work and that the weir or measuring device be installed under the general supervision of said watermaster.

It is FURTHER ORDERED that certificate of water right heretofore issued to A. H. Sunderman and recorded at page 2695, Volume 3, State Record of Water Right Certificates, is canceled, and in lieu thereof a new certificate be issued covering the balance of the lands not involved in this proceeding and upon receipt of proof satisfactory to the State Engineer of completion of the authorized points of diversion, a certificate of water right shall be issued to Susan E. Doherty confirming the additional points of diversion.

Dated at Salem, Oregon, this 2nd day of January, 1974.

/s/ CHRIS L. WHEELER State Engineer

IN THE	COURT OF THE	RECEIVED
STATE OF OREGON FOR UMATILLA COUNTY		SEP 1 4 1973
	AFFIDAVIT OF PUBLICATION OF	STATE ENGINEER SALEM, OREGON
	Equity No	EO-1 NOTICE OF FILING AN APPLICATION FOR ADDITIONAL POINTS OF DIVERSION Notice is given hereby that Susan E. Doherty has filed an application for the approval of additional points of
STATE OF OREGON, County of Umatilla Ina Maestre	etti being first duly	diversion of water from Butter Creek. Certificate of water right issued to A. H. Sunderman and recorded at page 2495, Volume J. State Record of Water Right Certificates, confirms a right to the use of not to exceed 2.98 cubic feet per second of water from Butter Creek for irrigation of, among other lands, 11.4 acres in NE ¹ / ₄ SW ¹ / ₄ , Section 33, and 6.0 acres in NW ¹ / ₄ NW ¹ / ₄ , 35.0 acres in SW ¹ / ₄ NW ¹ / ₄ , 3.4 acres in SE ¹ / ₄ SW ¹ / ₄ , 32.1 acres in NE ¹ / ₄ SW ¹ / ₄ , 32.2 acres in NW ¹ / ₄ SW ¹ / ₄ , 37.0 acres in SE ¹ / ₄ SW ¹ / ₄ ,
Dregonian, a newspaper of genera nd 193.020; printed and published	the principal clerk of the publisher of the East al circulation, as defined by ORS 193.010 If at Pendleton in the aforesaid county and Filing of Application	Section 34, Township 2 North, Range 27 East, W.M., with a date of priority of 1873. The point of diversion is located North 870 10' East, 2700 feet from the SW corner of Section 34, being within the SE's SW's of Section 34, Township 2 North, Range 27 East, W.M. The applicant herein, owner of the lands above described, proposes to maintain the present point of diversion for irrigation and establish additional points of division to be located (1) North 44 0 40' East, 2075 feet from the
		SW corner of Section 34, being within the NE14 SW14 of Section 34, Town- ship 2 North, Range 27 East, W.M., (2) to be located North 10 º 00' East, 2550
printed copy of which is hereto a	nnexed, was published in the entire issue	teet from the SW corner of Section 34, being within the NW ⁴ / ₄ SW ¹ / ₄ of Section 34, Township 2 North, Range 27 East, W.M.
f said newspaper for <u>3 H H</u> ne following issues: 0 F C August 22, 22, 20, 0	September 5, 1973	All persons interested are notified hereby that a hearing will be held at the county courthouse at Pendleton, Oregon, on October 16, 1973, at 9:30 a.m. All objections to the proposed change, if any there are, will be heard at said time and place. Any and all objections shall be prepared in writing, one copy to be served on Susan E. Doherty, 415 NW Furnish,
Subscribed and sworn to before		Pendieton, Oregon, 97801, and one copy filed with the State Engineer. Salem. Oregon, together with a SS filling fee at least 10 days prior to the are filed, the application may be approved by the State, Engineer without a hearing. If no objections are filed, the application may be approved by the State, Engineer rules pertaining to the filling of a protest will be turnished by the State
0	73 mile L Makriston	Dated at Salem, Oregon, this 15th day of August, 1973. CHRIS L. WHEELER

My Commission Expires March 1, 1974

pt

RECEIVED SEP1 41973 STATE ENGINEER SALEM, OREGON

IN THE COURT OF THE STATE OF OREGON FOR UMATILLA COUNTY

AFFIDAVIT OF PUBLICATION OF

Equity No. Law

STATE OF OREGON. County of Umatilla

Ina Maestretti _ being first duly I. _ sworn, depose and say that I am the principal clerk of the publisher of the East Oregonian, a newspaper of general circulation, as defined by ORS 193.010 and 193.020; printed and published at Pendleton in the aforesaid county and state; that the _____ Notice of Filing of Application

SS

for Seg in the	
the following issues:	onsn
	1 1 1 1 1 1 1 1 1 1 1 1 1 1 1 1 1 1 1
	Contraction of
	73
Subscribed and sworn to before me this 12th d	lay of
September 1973	

Notary Public of Oregon

My Commission Expires March 1, 1974

E0-1 NOTICE OF FILING AN APPLICATION FOR ADDITIONAL POINTS OF DIVERSION Notice is given hereby that Susan E. Ocherty has filed an application for the approval of additional points of diversion of water from Butter Creek. C. H. Sunderman and recorded at page 2695, Volume 3, State Record of Water Right Certificates, confirms a right to he use of not to exceed 2.98 cubic feet per second of water from Butter Creek for irrigation of, among other lands, 1.4 acres in NE¹-4 SW¹-4, 39:0 acres in SWI-4, Township 2 North, Range 27 Saction 3.1, Township 2 North, Range 27 East, W.M., with a date of priority of 1873. The point of diversion is located

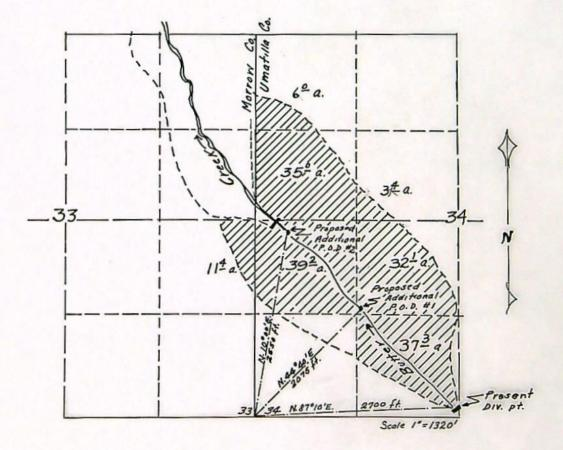
Section 34, Township 2 North, Range 27 East, W.M., with a date of priority of 1873. The point of diversion is located North 870-10 East, 2700 feet from the SW corner of Section 34, being within the SE'4 SW'a of Section 34, being within points, ef division to be located (1) North 44 0'40 East, 2703 feet from the SW corner of Section 34, being within the NE'4 SW'a of Section 34, being within the NE'4 SW'a of Section 34, Town-ship 2 North, Range 27 East, W.M., (2) to be located North 10 0 00 East, 250 feet from the SW corner of Section 34, being within the NW'a SW'a of Section 34, Township 2 North, Range 27 East, W.M. All persons Interested are notified hereby that a hearing will be held at the county courthouse at Pendieton, Oregon, on October 16, 1973, at 9:30 a.m. All objections to the proposed change, if any there are, will be heard at said time and place. Any and all objections shall be prepared in wriling, one copy to be served on Susan E. Doherty, 415 NW Furnish, Pendieton, Oregon, 97801, and one copy (fied with the State Engineer, Salem, Oregon, together with a 35 filling fee at least 10 days prior to the date set for hearing. If no objections are filed. the served on State Engineer upon request. Dated at Salem, Oregori, this 15th day of August, 1973. CHRIS L. WHEFELE ED

Dated at Salem, Oregori, this 15th day of August, 1973. CHRIS L. WHEELER State Engineer August 22, 29, Sept. 5, 1973

ONE

APR 2 8 1973 D STATE ENGINEER BALEM OREGON

T. 2 N., R. 27 E. W.M.



Map to accompany application in the name of Suson E. Doherty for 2 additional points of diversion.