Robert Couch Bend, Ore 97701

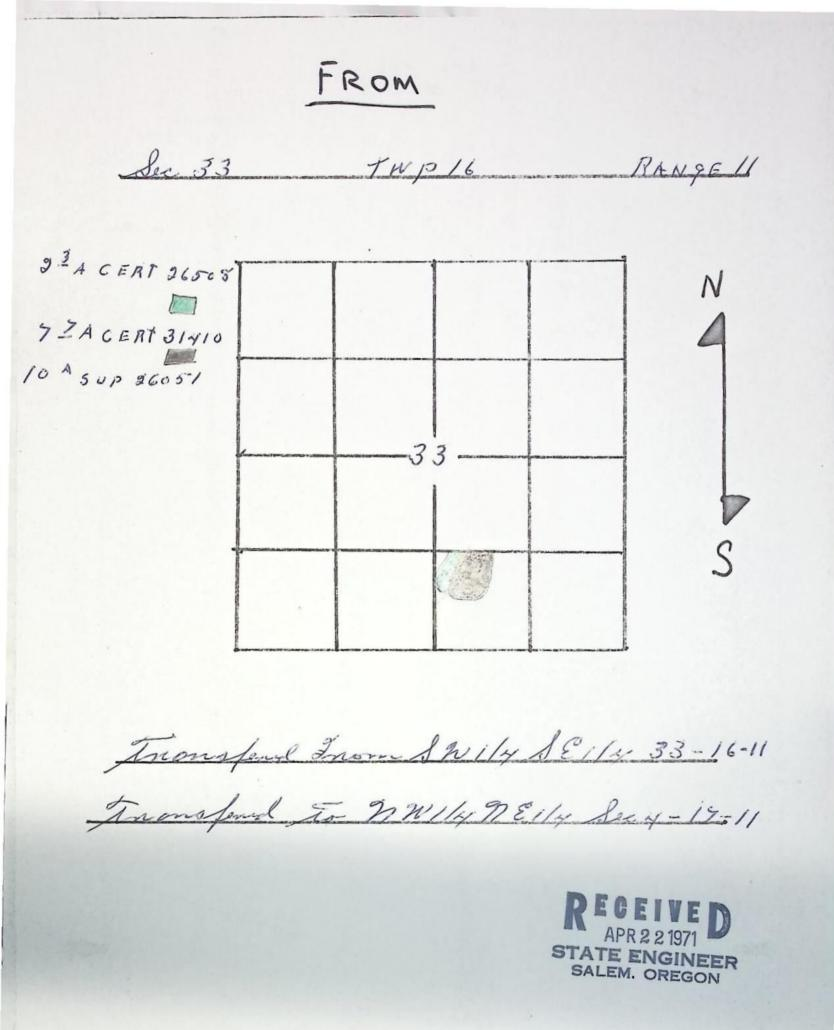
# STATUS OF APPLICATION Change in <u>Place of Use</u> Date filed <u>March 11,1971</u> Date of hearing Place of hearing Date of order <u>5-6-71</u> Vol. <u>21</u>, page <u>70</u> Date for application of water <u>10-1-72</u> Proof mailed Proof received <u>Vol.</u>, page

Surveyed Multh (Colb)

### 2500

DESCRIPTION OF WATER RIGHT		FEES PAID	
Name of stream Turnalo Creek etc.	Date	Amount	Receipt No.
Trib. of County of Deschutes	3-11-71	20.00	22915
Use Orrigation	TOTAL		
Quantity of water No. of acres 10 -		\$1 Cert. Fee	
Date of priority 10-29-13 4-7-11 4 9413 Sept, 1900	)	FEES REFUNDE	0
In name of Turnalo Orr. Dist.	Date	Amount	Check No.
lumalo Creek Adjudication, Vol., page			
Certificate cancelled	mary pplemental		
EMARKS	Name Stream HO Calend	Div	Checked
	Decree Decree	e-safe	
	e Cross I e Power Abstra	Ref Claim	

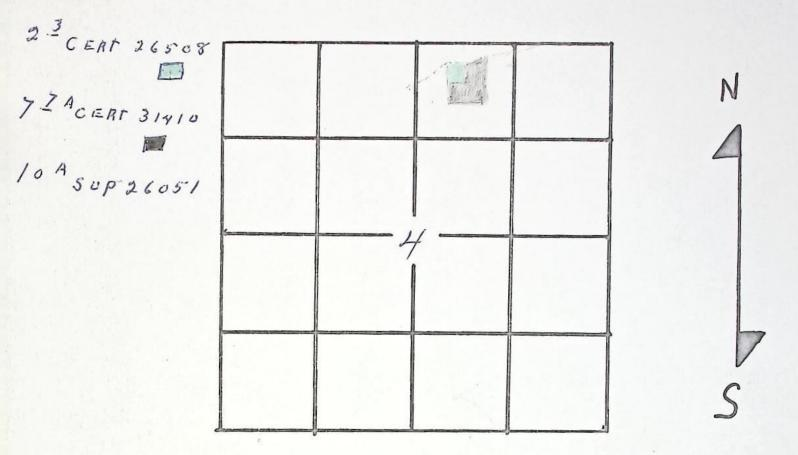
SP\*44048-119



-----


Sec 4 TWP 17 RANGE 11

10



Transferred To Sec 4 TITS RUE NWANES

Transferred From Sec33 TIGS RILE SWE SEE



#### BEFORE THE STATE ENGINEER OF OREGON

Deschutes County

)

)

)

)

)

)

IN THE MATTER OF THE APPLICATION OF ROBERT COUCH (TUMALO IRRIGATION DISTRICT) FOR THE APPROVAL OF A CHANGE IN PLACE OF USE OF WATER FROM TUMALO CREEK, DESCHUTES RIVER, CRATER CREEK, LITTLE CRATER CREEK AND THREE SPRINGS AND CRESCENT LAKE RESERVOIR

ORDER APPROVING TRANSFER NO. 2500

On March 11, 1971, Robert Couch filed an application in the office of the State Engineer for the approval of a change in place of use of water from Tumalo Creek, Deschutes River, Crater Creek, Little Crater Creek and Three Springs and Crescent Lake Reservoir, pursuant to the provisions of ORS 540.510 to 540.530.

By Decree of the Circuit Court for Crook County, Oregon, entered May 1, 1911, In the Matter of the Determination of the Relative Rights to the Use of the Waters of Tumalo Creek, a tributary of the Deschutes River, a water right was established in the name of Tumalo Irrigation District for the irrigation of, among other lands, 7.7 acres in SW% SE%, Section 33, Township 16 South, Range 11 East, W.M., with a date of priority of September, 1900, as evidenced by certificate recorded at page 31410, Volume 23, State Record of Water Right Certificates.

By Decree of the Circuit Court for Deschutes County, Oregon, entered August 27, 1958, In the Matter of the Determination of the Relative Rights to the Use of the Waters of Tumalo Creek, a tributary of Deschutes River, a water right was established in the name of Tumalo Irrigation District, tabulated in the name of M. A. Couch, for the irrigation of, among other lands, 2.3 acres in SW% SE%, Section 33, Township 16 South, Range 11 East, W.M., with a date of priority of September, 1900, as evidenced by certificate recorded at page 26508, Volume 18, State Record of Water Right Certificates.

These lands also have supplemental rights evidenced by certificate recorded at page 31412, State Record of Water Right Certificates, to the use of water from Deschutes River, with a date of priority of 1905; certificate recorded at page 26050, Volume 18, State Record of Water Right Certificates, to the use of water from Tumalo Creek, Crater Creek, Little Crater Creek and Three Springs, with a date of priority of October 29, 1913; certificate recorded at page 26051, Volume 18, State Record of Water Right Certificates, to the use of the waters of Crescent Lake Reservoir, with a date of priority of April 7, 1911; and permit No. 27841 for the use of waters of Crescent Lake Reservoir, with a date of priority of December 8, 1961.

The applicant herein, owner of the lands above described, proposes to transfer the water rights therefrom, without loss of priority, to 10.0 acres in NW% NE%, Section 4, Township 17 South, Range 11 East, W.M.

Notice by publication as provided by ORS 540.520 was not given in connection with this application for the reason that said section provides notice is not required on an application for a change in place of use of water.

The lands involved herein are within the boundaries of the Tumalo Irrigation District and the Board of Directors of said District approved the proposed change in place of use of water.

No objections having been filed and it appearing that the proposed change in place of use of water may be made without injury to existing rights, the application should be approved.

NOW, THEREFORE, it hereby is ORDERED that the proposed change in place of use of water is approved and the water right hereinbefore described as appurtenant to 2.3 acres in SW% SE%, Section 33, Township 16 South, Range 11 East, W.M., as evidenced by certificate recorded at page 26508, with a date of priority of September, 1900, together with the supplemental rights evidenced by certificates recorded at pages 26050, 26051, and 31412, be severed therefrom and simultaneously and without loss of priority transferred to 2.3 acres in NWM NEM, Section 4, Township 17 South, Range 11 East, W.M. and the water right appurtenant to 7.7 acres in SWM SEM, Section 33, Township 16 South, Range 11 East, W.M. as evidenced by certificate recorded at page 31410, with a date of priority of September, 1900, together with the supplemental rights evidenced by certificates recorded at pages 26050, 26051, and 31412, be severed therefrom and simultaneously and without loss of priority, transferred to 7.7 acres in NWM NEM, Section 4, Township 17 South, Range 11 East, W.M.

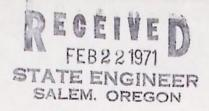
T.A. .

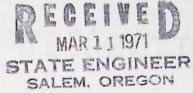
It is FURTHER ORDERED that said water so transferred shall be applied to beneficial use on or before October 1, 1972.

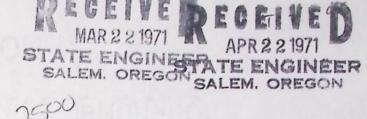
It is FURTHER ORDERED that upon receipt of proof satisfactory to the State Engineer of complete application of water to beneficial use on the lands to which the water is transferred hereby, certificate of water right shall be issued to Tumalo Irrigation District at the time certificate is issued to the District confirming other transfers within the District.

Dated at Salem, Dregon, this 6th day of May, 1971.

/s/ CHRIS L. WHEELER State Engineer







## Application for Transfer of Water Right

To the STATE ENGINEER OF OREGON:

I,	Robert Couch (Name of applicant)
Rt	
ate of	<b>Oregon</b> , do hereby make application for change <u>in</u>
	place of use (In point of diversion; place of use; use heretofore made of the water)
1.	The source of present water right is Tumalo Creek and/or Deschutes River and/or the the storage
	The use to which the water is applied is
3.	The name of the ditch, canal or pipe line is Bend Canal and/or Columbia-Southern Canal
4.	The point of diversion is located ft
	(same as present diversion)
rner of	(Section or subdivision)
Section	Tp
5	List the number of acres irrigated in each smallest legal subdivision (40-acre tract) involved in this

transfer. If for any other use, indicate place of use.

Thurn	Range	Sec.		NE	1-4			NW	1-4			SW	1-4			SE	1-4	
Twp.	Range	Sec.	NE14	NW14	SW14	SE14	NE14	NW14	SW14	SE14	NE14	NW14	SW14	SE14	NE14	NW14	SW14	SE14
16	11	33												-		10.0	71	cert 31410
16	11	33															23	Cert. 265
16	11	33															100	Supplement Cert 2605
																		Cert 260= (- 3/412
NO	TE: If you	ı own le	ss than	40-acre t	racts, at	tach a d	escriptio	on of you	ar land	as it app	pears in	your de	ed.			<u> </u>	P	6 278

(Attach separate sheet if necessary)

7. Has water been used beneficially for the purposes indicated herein during the past 5 years? ... Yes

8. What is the date of priority of y Sep 1900, Apr 7, 1911, Oct 29	our water right?	oct. 29, 1913 Apr. 7, 1911 Sept. 1900	(Cert. 26050) (Cert. 26051) (Cert. 31418)
9. Was your water right acquired			
of permit 19628, 624	708		3010° Secar*

societ se

Form 113-2M-8-63

### 26050, 26508

10. Do you hold a water right certificate? yes If so, give number of certificate 31410, 26051, 11. Was your water right determined by State Engineer's order of Determination or Decree of Court?

(Yey Sto) If so, give title of proceedings Tumalo Creek Decree MAY 1, 1911

	_	-		NE	1-4			NW	1-4			SW	1-4			SE	1-4	
Cert Twp.	Range	Sec.	NE!4	NW14	SW14	SE!4	NE!4	NW%	SW14	SE!4	NE!4	NW14	SW14	SE14	NE!4	NW!4	SW14	SE14
2650817	11	4		23	0								3.05	1				(
31410 17	41	4		72													-	
Sup 2605117	11	4		10														
																	-	

(Attach separate sheet if necessary)

NOTE: Answer questions 14, 15, 16 and 17, if the application is for change in point of diversion.

14. The proposed point of diversion is located ...... ft. and ft. ft. from the ............ from the ...... 

15. Are you the owner of the land on which the proposed point of diversion is to be located? .....

16. If not the owner of the land on which the proposed point of diversion is to be located, give the name and address of owner and submit evidence of your right-of-way for your proposed ditch, canal, or pipe line. 38 present diversion)

17. Are there any diversions between your present point of diversion and the proposed point of diver-THEFE

sion? .....

50

NOTE: Answer questions 18 and 19 if application is for change in use or place of use.

18. Are the lands from which you propose to transfer your water right free of all encumbrances, includ-

ing taxes, mortgages, liens, etc.? Yes (Answer Yes or No)

19. If not, give below a description of existing encumbrances:

NATURE OF ENCUMBRANCE	HELD BY	AMOUNT
uct c - your ( 1000'te)	neacustaa	
Bobert Couch		

20. Reasons for the proposed changes are <u>5ALEOF</u> WATER & LAND

#### AFFIDAVIT OF APPLICANT

STATE OF OREGON,	
	SS.
County ofDeschutes	

of appli

[Notarial Seal]

OR OREGON

19/

My commission expires . 19 cach 28 1973

Remarks ..... .

THIS APPLICATION MUST BE ACCOMPANIED BY A MAP SHOWING THE LOCATION OF THE POINT OF DIVERSION, PLACE OF USE AND WORKS UTILIZED UNDER THE PRESENT WATER RIGHT. THE MAP SHOULD ALSO SHOW THE NEW POINT OF DIVERSION OR PLACE OF USE, AS THE CASE MAY BE.