3501

DESCRIPTION OF WATER RIGHT

STATUS OF APPLICATION

The start with the same

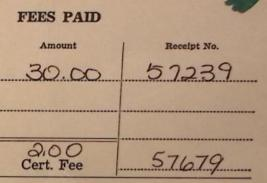
	Change in Use	Name of
	Date filed	Trib. of .
	Date of hearing	Use,
	Place of hearing	Quantity
~	Date of order _2-15-77 Vol. 28 , page 321	Name of
	Date for application of water $10 - 1 - 78$	Date of 1
	Proof mailed	In name
	Proof received DEC 40 1077	Dugge
	Proof mailed Proof received DEC 19 1977 vol. 37 45094 Certificate issued vol. 37 45094 SEP 4 1980 43 49475	App. No.
	SEP 4 1980 43 49475	Certificat

	Name of stream	Date
	Name of stream	12-15-76
	Use irrigation	
	Quantity of water	TOTAL
	Name of ditch	
	Date of priority	
/	In name of	Date
/	Alugger Creek Adjudication, Vol, page 123	
	App. No	
	Certificate cancelled	
	Notation made on record by	

REMARKS


Route 2, Box 66 nulton- December 02, 97862

		INDEX CARD
R	WK	37
	MI	Neme
2	WH	Stream
		Pt. of Div.
8	What	Galendar
2		
10		CHECKED TO
		Twp. & Ege.
-	~	
a		Decree-vault
2		Decree-safe
		Cart of W/R
		Per. Folder
P.		Chainder
3		and the second
-		Cross Ref.
2		Power Claim
•	V	Abstracts



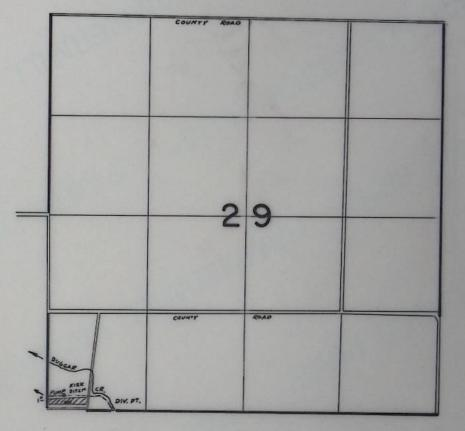
FEES REFUNDED

Amount Check No.



SP*70822-119

T. 6N. R. 35E. W.M.



FINAL PROOF SURVEY

TRANSFER 3501

Application No. Permit No. IN NAME OF

W. I. HARRIS

Surveyed 9-20 1978, by R. BARWIN

NZ-5MM-71

V.L. C.

STATE OF OREGON

WATER DIVISION NO. 2 COUNTY OF UMATILLA

CERTIFICATE OF WATER RIGHT

(For Rights which have been confirmed by the Courts)

Uping is to Certify, ThatDANIEL J. KIRKofFreewaterState ofOregonhas a right to the use ofthe waters ofDugger Creek and Spring Branch or Swamp, tributary of Pine Creek,

for the purpose of the irrigation of 151.5 acres of land and stock and domestic use,

and that said right has been confirmed by decree of the Circuit Court of the State of Oregon for Umatilla County, and the said decree entered of record at Salem, in the Order Record of the State UNITER BOARD of the State of Oregon, in Volume 3, at page 321 ; that the priority of the right hereby confirmed dates from the year 1871 for the irrigation of 22 acres, from 1909 for 3.4 acres, from 1900 for 60.5 acres, from 1906 for 36.8 acres, from 1870 for 23.4 acres and from 1903 for 5.4 acres;

that the amount of water to which such right is entitled and hereby confirmed for the purposes aforesaid, is limited to an amount actually beneficially used for said purpose s and shall not exceed a rate of flow of 1.89 scc. ft. from May 1st to September 1st of each year or its equivalent in case of rotation; the total quantity diverted during each irrigation season not to exceed 454.5 acre feet.

A description of the lands irrigated under such right, and to which the water hereby confirmed is appurtenant, or, if for other purposes, the place where such water is put to beneficial use, is as follows:

23.2 acres in Southwest quarter of Southwest quarter; 34.8 acres in Southeast quarter of Southwest quarter; Section Twenty-nine (29), 25.6 acres in Southeast quarter of Southeast quarter; 38.4 acres in Northeast quarter of Southeast quarter; 29.5 acres in Southwest quarter of Southeast quarter; Section Thirty (30), Township Six (6) North Range Thirty-five (35) East of Willamette Meridian, in Umatilla County, Oregon.

21.8 acres of the above irrigated from Spring Branch or Swamp, under date of 1906, balance of appropriation from Dugger Creek.

The right to the use of the water aforesaid hereby confirmed is restricted to the lands or place of use herein described.

State WITNESS the seal and signature of the Water Board I, affixed this 16th day , 19 17 . July of STATE WATER BOARD

M. F. MERS

(SEAL OF STATE WATER BOARD)

B.r. JOHN H. LEWIS State Engineer, President

Attest:

Secretury

Recorded in State Record of Water Right Certificates, Volume 2, page 1693 .

BEFORE THE WATER RESOURCES DIRECTOR OF OREGON

Umatilla County

IN THE MATTER OF THE APPLICATION) OF GERALD N. HENDRICKSON FOR THE) APPROVAL OF A CHANGE IN PLACE OF) USE OF WATER FROM DUGGAR CREEK)

ORDER APPROVING TRANSFER NO. 3501

On December 15, 1976, Gerald N. Hendrickson filed an application in the office of the Water Resources Director for the approval of a change in place of use of water from Duggar Creek pursuant to the provisions of ORS 540.510 to 540.530.

Certificate of water right recorded at Page 1698, Volume 2, State Record of Water Right Certificates, in the name of Daniel J. Kirk, describes an existing right of record which includes the use of not to exceed 0.01 cubic foot per second from Duggar Creek for irrigation of a certain 1.0 acre in the SW1 SW1 of Section 29, Township 6 North, Range 35 East, W.M., with a date of priority of 1871.

Water for the said right is diverted through the Kirk #4 ditch from a point located 260 feet North and 740 feet East from the Southwest corner, being within the SW1 SW1 of Section 29, Township 6 North, Range 35 East, W.M.

The applicant herein, owner of the lands above described, proposes to change, without loss of priority, the place of use and to irrigate a certain 1.0 acre in the SW2 SW2, Section 29, Township 6 North, Range 35 East, W.M.

Mr. William Porfily, Watermaster of District No. 5, has filed a statement to the effect that the proposed change in place of use may be made without injury to existing rights.

No objection having been filed and it appearing that the proposed change in place of use may be made without injury to existing rights, the application should be approved. NOW, THEREFORE, it hereby is ORDERED that the requested change in place of use from Duggar Creek described herein, without loss of priority, is approved.

It is FURTHER ORDERED that said water so transferred shall be applied to beneficial use on or before October 1, 1978.

It is FURTHER ORDERED that the certificate of water right heretofore issued to Daniel J. Kirk and recorded at Page 1698, Volume 2, State Record of Water Right Certificates, is canceled, and in lieu thereof a new certificate be issued covering the balance of the right not involved in this proceeding, and upon proof satisfactory to the Water Resources Director of completion of works and beneficial use of water to the extent intended under the provisions of this order, a confirming certificate of water right shall be issued to Gerald N. Hendrickson.

Dated at Salem, Oregon, this 15th day of February, 1977.

/s/ JAMES E. SEXSON Director