Boute *2, Box 102 Pendleton 97801

3495

STATUS OF APPLICATION

Change in addl point of duession
Date filed 11-26-76
Date of hearing 2-8-77
Place of hearing Rendleton
Date of order 2-18-77 Vol. 28 , page 325
Date for application of water
Proof mailed
Proof received
Certificate issued May 1980 Vol. 43, page 49213
Certificate issued May 2, 1980 Vol. 43, page 49213 Survey 3/77

DESCRIPTION OF WATER RIGHT

Name of stream Birch Crub
Trib. of County of Umatela
Use irrigation
Quantity of water
Name of ditch Tiebert and Kemphill
Date of priority
In name of
Adjudication, Vol. 3, page 203
App. No. Per. No. Cert. No. 2530
Certificate cancelled
Notation made on record by

FEES PAID

Date	Amount	Receipt No.
11-26-76	35.00	56984
12-2-76	50.00 PON	5-7053
TOTAL		
	Cert. Fee	

FEES REFUNDED

Date	Amount	Check No.
1-6-77	B12 00	1057

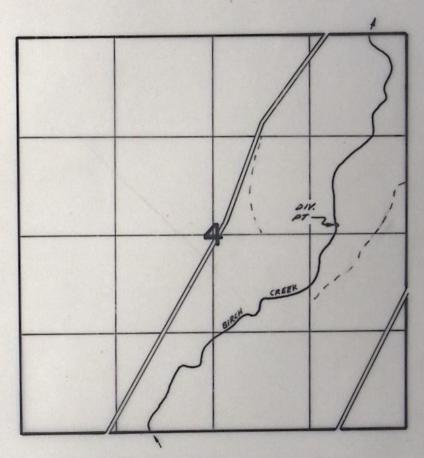
Paid Newspaper (East Oregonian) ch. # 1056 \$ 38,00

REMARKS

Partial Cancelation	2.1		
Part of right exidenced	by Certificate 2530 canceles	d-5p. Or. Yol. 29, P. 232	

DIDEK CARDS:	Entered	Chisinka
WH Name	7	
Pt. of Div.	7	_
GHECKED TO IN	MOORDS:	
Twp. & Rge.	GLS Lg	
Debree-shie	eg	
Per, Polder Chaindex	_	parents.
in Cross Bull.	-	-
Abdants	V	- amount

T. IS. R. 32E. W.M.



DIV. PT. LOCATED 100'N. 1 940'W. FROM E V. COR. SEC. 4

FINAL PROOF SURVEY

TRANSFER 3495
Application No
C.F. & LYDIA H. CONDRA
Surveyed 10-5 1977 by K. BARWIN

STATE OF OREGON

WATER DIVISION NO. 2 COUNTY OF UMATILIA

CERTIFICATE WATER RIGHT

(For Rights which have been confirmed by the Courts):

C.F. AND LYDIA H. CONDRA This is to Certify, That H. H. GILBERT (Transferred to G.W. Rush) Pilot Rock Penoleton State of Oregon 97801 has a right to the use of the waters of Birch Creek, a tributary of the Umatilla River,

for the purpose of the irrigation of sacres of-land, domestic and stock use,

and that said right has been confirmed by decree of the Circuit Court of the State of Oregon for Umatilla County, and the said decree entered of record at Salem, in the Order Record of the Record of the Record of the State of Oregon, in Volume 17 at ; that the priority of the right hereby confirmed dates from 1870 for page 127 12 acres and 1905 for 56 acres

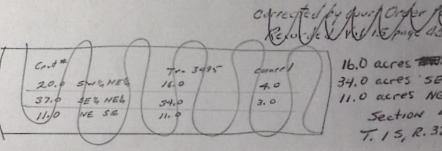
that the amount of water to which such right is entitled and hereby confirmed for the purpose 8 aforesaid, is limited to an amount actually beneficially used for said purpose 8, and shall not exceed to the provisions with the provision win the provision with the provision with the provision with the pr of paragraph 33 of said decree and all other conditions and limitations contained in said decree. If available at the original points of diversion, set such, now the section 4, T. 15, R. 32E, WM. 650 feet North and 450 feet West, 1400 feet north and 420 feet EAST, both from the SX Gener Section 4

A description of the lands irrigated under such right, and to which the water

hereby confirmed is appurtenant; or, if for other purposes, the place where such water is put to beneficial use, is as follows: 20 acres in the Southwest quarter of Northeast quarter; 37 acres in the Southeast quarter of Northeast quarter and 11 acres in the Northeast quarter of Section Four, Yownship One North, Tange Thirty-two East of Willamette Meridian, in Umatilla County, Oregon.

WATER RESOURCES DEPT

4



16.0 acres TOSWINEY 34.0 acres 'SE'/4 NE'/ 11.0 acres NE' SE'H Section 4 T. 15, R. 32E, W.M.

This certificate is issued to confirm an elarge in point of diversion approved by an order of the WRD entered Feb 18,1977 and supersedes certificate of water right recorded on Page 2530, Volume 3, SRWRC. corded on Page 2530, Volume 3, SRWRC. (together with an order of the wro entered August 16, 1977;)

The issuance of this superseding certificate does not confirm the status of the water right in reference to ORS 540.610.

Water Board , affixed this 29th

day

of December

STATE WATER BOARD

(SEAL OF STATE WATER BOARD)

Percy A. Cupper State Engineer, Presiden B_{ν}

, 19 19

Attest:

R.W. Potter,

Secretary

Recorded in State Record of Water Right Certificates, Volume T, page 2530

BEFORE THE WATER RESOURCES DIRECTOR OF OREGON Unatilla County

IN THE MATTER OF THE APPLICATION)
OF C. F. AND LYDIA H. CONDRA FOR)
THE APPROVAL OF A CHANGE IN POINT)
OF DIVERSION OF WATER FROM BIRCH)
CREEK

ORDER APPROVING TRANSFER NO. 3495

On November 26, 1976, C. F. and Lydia H. Condra filed an application in the office of the Water Resources Director for the approval of an additional point of diversion of water from Birch Creek pursuant to the provisions of ORS 540.510 to 540.530.

Certificate of water right recorded at Page 2530, Volume 3, State

Record of Water Right Certificates, in the name of H. H. Gilbert, describes
an existing right of record which includes the use of not to exceed 0.76
cubic foot per second from Birch Creek for irrigation of 16.0 acres in SW1 NE2,
34.0 acres in SE1 NE1 and 11.0 acres in NE2 SE2 of Section 4, Township 1 South,
Range 32 East, W.M., with dates of priority of 1870 for 12.0 acres and 1905
for 49.0 acres.

Water for the said right is diverted through the Gilbert and Hemphill ditches from points located (1) 1400 feet North and 420 feet East, (2) 650 feet North and 450 feet West from the South quarter-corner of Section 4, being within the (1) NW4 SE4, (2) SE4 SW4 of Section 4, Township 1 South, Range 32 East, W.M.

The applicants herein, owners of the lands above described, propose to change, without loss of priority, the point of diversion and to establish a new, additional point of diversion located 50 feet South and 1350 feet East from the center corner of Section 4, being within the NE¹/₄ SE¹/₄ of Section 4, Township 1 South, Range 32 East, W.M.

Notice of the application, pursuant to ORS 540.510 was published in the East Oregonian, a newspaper printed and having general circulation in Umatilla County, Oregon, for a period of three weeks in the issues of December 16, 23 and 30, 1976.

Mr. William I. Porfily, Watermaster of District No. 5, has filed a statement to the effect that the proposed change in point of diversion may be made without injury to existing rights.

No objection having been filed and it appearing that the proposed change in point of diversion may be made without injury to existing rights, the application should be approved.

NOW, THEREFORE, it hereby is ORDERED that the requested additional point of diversion from Birch Creek described herein, without loss of priority, is approved.

It is FURTHER ORDERED that the quantity of water diverted at the new point of diversion shall not exceed the quantity of water available at the old point of diversion, and shall not exceed 0.76 cubic foot per second.

It is FURTHER ORDERED that the following provisions shall be effective when in the judgement of the watermaster it becomes necessary to install head-gates and measuring devices:

That the diversion works shall include an in line flow meter, a weir, or other suitable device for measuring the water to which the applicant is entitled;

That the type and plans of the measuring device be approved by the watermaster before the beginning of construction work and that the weir or measuring device be installed under the general supervision of said watermaster.

It is FURTHER ORDERED that the construction work shall be completed and the change in point of diversion of water made on or before October 1, 1978.

It is FURTHER ORDERED that upon proof satisfactory to the Water Resources Director of completion of works and beneficial use of water to the extent intended under the provisions of this order, the certificate of water right heretofore issued to H. H. Gilbert and recorded at Page 2530, Volume 3, State Record of Water Right Certificates, be canceled, and in lieu thereof a new confirming certificate of water right shall be issued to C. F. and Lydia H. Condra.

Dated at Salem, Oregon, this 18th day of February, 1977.

/m/ JAMES E. SEXSON Director BEFORE THE WATER RESOURCES DIRECTOR OF OREGON
Umatilla County

IN THE MATTER OF THE PARTIAL) CANCELATION OF A WATER RIGHT) IN THE NAME OF H.H. GILBERT)

ORDER

On March 16, 1977, Gordon Chapman, Mayor of the City of Pilot Rock submitted an affidavit that the City of Pilot Rock is the owner of a water right and the lands to which the right is appurtenant; that the City of Pilot Rock has abandoned any and all interest in and to said water right and request the same be canceled.

The water right in question is a portion of the right evidenced by certificate issued to H.H. Gilbert and recorded at Page 2530, Volume 3, State Record of Water Right Certificates, and is for the appropriation of not to exceed 0.09 cubic foot per second of water from Birch Creek, with a date of priority of 1905, for the irrigation of 4.0 acres in SW½ NE½ and 3.0 acres in SE½ NE½ of Section 4, Township 1 South, Range 32 East W.M.

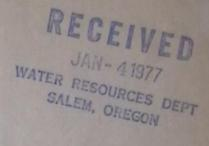
ORS 540,621 provides that: "Whenever the owner of a perfected and developed water right certifies under oath to the Water Resources Director that the water right has been abandoned by him and that
he desires cancelation thereof, the Water Resources Director shall enter
an order canceling the water right."

NOW, THEREFORE, it hereby is ORDERED that the said water right, being a portion of the right evidenced by certificate recorded at Page 2530, Volume 3, State Record of Water Right Certificates, is canceled.

Dated at Salem, Oregon, this 16th day of August, 1977.

Jame & Sexum JAMES E. SEXSON

Director



IN THE _____COURT OF THE STATE OF OREGON FOR UMATILLA COUNTY

AFFIDAVIT OF PUBLICATION OF STATE OF OREGON. ss. County of Umatilla PATRICIA S. DALY being first duly sworn, depose and say that I am the principal clerk of the publisher of the East Oregonian, a newspaper of general circulation, as defined by ORS 193.010 and 193.020; printed and published at Pendleton in the aforesaid county and state; that the E.O. 310 Notice of Water Transfer a printed copy of which is hereto annexed, was published in the entire issue _ successive and consecutive nsertions in of said newspaper for _ the following issues: December 16,23,30 30th day of Subscribed and sworn to before me this .

December 19.76

Notary Public of Oregon

MY COMMISSION EXPINES

~