3220

STATUS OF APPLICATION

Change in foint of diversion
Date filed 5-5-75
Date of hearing
Place of hearing
Date of order 2-4-76 Vol. 26, page 355
Date for application of water 10-1-76
Proof mailed
Proof received
Certificate issued AN 18 1977vol. 36 , page 44110
Certificate issued JAN 18 1977vol. 36 , page 44110 MAR 30 1979 4/ Survey 763

DESCRIPTION OF WATER RIGHT

me of stream Mill Creek
ib. of County of Polls
e irrigation
antity of water No. of acres 16
me of ditch
te of priority March 18, 1953
name of William P. Harris
, page,
pp. No. 282/5 Per. No. 2220/ Cert. No. 24750
ertificate cancelled
otation made on record by

FEES PAID

Date	Amount	Receipt No.
5-5-75	30.00	46636
TOTAL		
5-5-75	3.00 Cert. Fee	46637

FEES REFUNDED

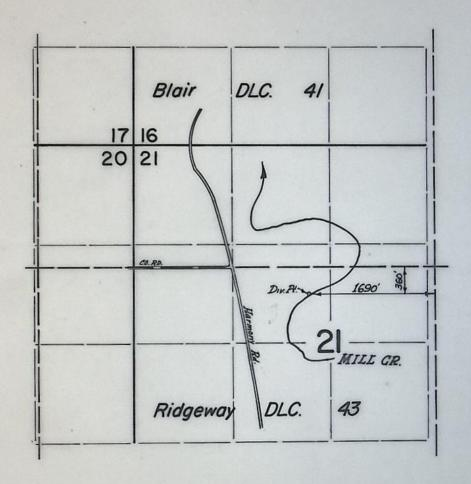
Date	Amount	Check No.

5 1111	INDEX CARDS:	Entered	Checked
TO THE	Name Stream	7	
OHBC THE	PL of Div.		
WH	Calendar	~	
WHERE	Twp. & Rge.	ORDS:	
The sales of	Decree-vault	-	
ENTERED	Decree-safe Cert. of W/R	M	-
FINA	Per, Folder		
BE	Chaindex Cross Ref.	-	-
70	Power Claim		

REMARKS

Lee 20959, 28215, 19959, R-31884,31885
Lee T-3217, 3218,3219

T.6S.,R.6W.,W.M.



FINAL PROOF SURVEY

Transfer Nos. 3217, 3218, 3219, & 3220 Application No. Permit No. IN NAME OF
GEORGE J. & HERTA L. RIGGS
Surveyed Aug 8 19 77 by L.M. Tous

REPORT ON INSPECTION UNDER TRANSFER OF WATER RIGHT FOR

Trai	nsfer No	3220			County	Polk
		/	Herta L. R	iggs Address Rt.	County Harmony Ro. 1. Box 180. Sheri	dan 97378
2.	Source of	Supply _	Mill Creek	, Trib.	of S. YAMANCI	Pw.
3.	Amount of L	dater	0.205 0.24 c	.f.s. (SEE Priori	ty DateMarch	18, 1953
4.	Use	irrige	ation of	165 ac.		
5.				310 ft. S. and 1530	ft. W. from the SE	corner of
	Blair DIC	#41, bein	ng within t	he SE_4^1 NW_4^1 , Sec. 21,		
					Is peg. wfin RiDGE	WAY DIC 43
6.	Place of Us	se 1	DATE FOR AP	PLICATION OF WATER:	10/1/76	
	Township	Range	Section	Forty Acre Tract	Use for Which Transfer Made	
	6S V	6W	21	NW NE NE COTH 35 P	RAIL WIN BLAVE DICH	0.7 acre
	-6S-	-6W	<i>≥</i> 21=	SW-NEE J	VIN RIDERUNY DIC 43	2.4 2.6 acres
	-68	-6₩	-21	NET NWT BOTH AS PA	801. W/N BLANE DLC 41	3.2 acres
	-68-	-6W	-2I	SET NWT		5.9 9.2 acres
	68	6W	-21	NET SWA SOM DS PR	j. Win RIDGEWAY DIC 13	0.8 acre
			P. F. B			

SAME REPORT AS TRAN # 3217 \$ #3218

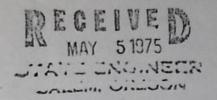
Larly Toll 8/8/17

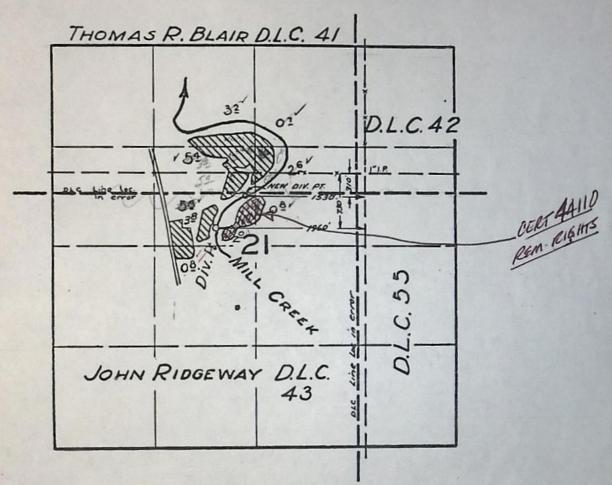
deptending the state of the state of the or state of the or state of the order of the state of the order of t

. T. O. I., B. D. P., Es . DE . H. D. WITTEN TO BE STORY OF THE OWN STORY

over me maintenance of them; notified

T.6 S. R.6 W.W.M.





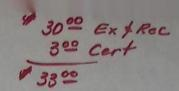
APPLICATION FOR CHANGE IN PT. OF DIV. FOR 16.5 ACRES

FINAL PROOF SURVEY

Application No. 28.2.15.... Permit No. 2.2.201... IN NAME OF

William P. Harris

Surveyed April 7 1958, by R.H.Whitby





Form 113-2M-8-63

RECEIVED MAY 5 1975 TATE ENGINEER SALEM, CRESCApplication for Transfer of Water Right

To the	STATI	EÈNC	INE	ER OI	ORE	GON											
1	Ι,	••••••	Ge	con	ge.	J.	- - - -	(Name o	lerto	, _		Pig	95				
of R	7/ 2	Box		80 (Postoffi		her	ida	n	, County	of	Ŧ	0/1	<u> </u>				·····,
State o	t Ore	gor	?	973	78	., do l	nereby	make	e applicatio	on for	chang	ge,	DOL	ist	07	_	
	liver	5/6	n		(In point	t of dive	ersion; pl	ace of us	se; use heretofo	re made	of the v	vater)					
	l. The	source	of p	resent	wate	r righ	nt is		Mill.	Cr	(Nam	e of stre	eam)				
	2. The	use to	whic	h the	water	is ap	plied i	s/	rriga	7 f	Minin	E; Powe	r; Manuf	16.	5 (etc.)	OCF	25
	3. The	name	of the	ditch	ı, cana	l or p	ipe lir	ne is		Par	np						
4	f. The	point (of div	ersion	is loc	ated	730	ft	S and	196	<i>O</i> ft.	(E. or V	from	n the	5	E.	
corner	of Z	1911	<u>.</u>	OL (Section	n or subd	4/			being v	within	the	54	14	Na	1/4		
of Sect	ion	21	Тр.	6 (No. N	5 I. or S.)	R	6 W	w.) W.	. M., in the	Coun	ty of		Po	1K	,		
transfe	i. List r. If fo	the nur	mber other	of ac	res irr indica	rigate te pla	d in eace of	ach sn use.	nallest lega	al sub	divisi	on (40)-acre	tract)	invo	lved i	
transfe	5. List r. If fo	the nur any	other	use,	indica	te pla	ce of	use.	1-4		sv	V 1-4			SE	1-4	n this
Twp.	r. If fo	sec.	other	nse,	indica	te pla	NEW NEW	use.	1-4 SW¼ SE¼	NE¼)-acre	tract)			
Twp.	r. If fo	sec.	other	nse,	indica	te pla	ce of	use.	1-4 SW¼ SE¼		sv	V 1-4			SE	1-4	n this
Twp.	r. If fo	sec.	other	nse,	indica	te pla	NEW NEW	use.	1-4 SW¼ SE¼	NE¼	sv	V 1-4			SE	1-4	n this
Twp.	r. If fo	sec.	other	nse,	indica	te pla	NEW NEW	use.	1-4 SW¼ SE¼	NE¼	sv	V 1-4			SE	1-4	n this
Twp.	r. If fo	sec.	other	nse,	indica	te pla	NEW NEW	use.	1-4 SW¼ SE¼	NE¼	sv	V 1-4			SE	1-4	n this
Twp.	r. If fo	sec.	other NEW	NE NW4	indica	SE14	NEW 32	NW NW4	1-4 SW¼ SE¼	NEW 08	SV NW¼	V 1-4 SW14			SE	1-4	n this
Twp.	r. If fo	sec.	other NEW	NE NW4	indica	SE14	NE¼ 32	NW%	1-4 SW14 SE14 9 ²	NE14	SW NW¼	V 1-4 SW14			SE	1-4	n this
transfe	Range	sec.	NE%	NE, NE, NW14	indica	SE14	NE¼ 32 description	NW%	SW14 SE14 92	NE14	SV NW1/4	V 1-4 SW14	SE14	NE¼	SE NW34	1-4 SW14	n this
transfe	Range	sec.	NE%	NE, NE, NW14	indica	SE14	NE¼ 32 description	NW%	SW14 SE14 92 ur land as it apsheet if nee	NE14	SV NW1/4	V 1-4 SW14	SE14	NE¼	SE NW34	1-4 SW14	n this
transference Twp.	Range 6W OTE: If yo	sec. 2/ 2/ wown le	ss than	vuse, NE NW14 7 40-acre	tracts, at benefit	sei4	NE¼ 32 description ch sep	nwii not you harate	swi4 SEi4 92 ar land as it ap sheet if need lands?	NE14	your de y)	swi4 swi4 sed.	se¼	NE¼	NW14	swi4	n this
transference Twp.	Range 6W OTE: If yo	sec. 2/ 2/ wown le	ss than	vuse, NE NW14 7 40-acre	tracts, at benefit	sei4	NE¼ 32 description ch sep	nwii not you harate	swi4 SEi4 92 ar land as it ap sheet if need lands?	NE14	your de y)	swi4 swi4 sed.	se¼	NE¼	NW14	swi4	n this
Twp. 65	Range 6W OTE: If you	sec. 2/ 2/ wown lee you th water t is the	ss than e lega been e date	wse, NE NW14 7 40-acre al own used	tracts, at beneficiority	tach a control (Attach a control of your contr	NEW 32 description ch seppove do y for to the seppove do y	nwii nof you arate escrib	swi4 SEi4 92 ar land as it ap sheet if need lands?	NE14 08 Opears in cessar; icated	your de y)	swi4 swi4 swi4	SE¼	NE¼	SE NW14	1-4 SW14	n this

1	10. Do :	you h	old a	wate	r righ	t cer	tificate	e?(xy	1es	. If so	o, give	num	ber of	certi	ficate	24	475	0
(Yes	No or No)	your . If so	water , give	r righ title	of pro	rmine	ed by Sings	State	Engin	eer's	order	of D	eterm	inatio	n or	Decre	e of C	Court?
1	12. Is th	e wat	er rig	ht red	cordec	l in yo	our na	me? .	16	-	N	11/	anot, gi) Ive name	2)			
cation	is for ch	ange	in poi	nt of	diver	sion o	nly.)				I	ocu ia	nus.	ווו סע)	ot ans	wer 11	your	appli-
Twp.	Range	Sec.	NE14	NW14	1-4 SW14	SE¼	NE¼	NW14	1-4 SW!4	SE14	NE!4	NW14	1-4 SW14	SE14	NE14	SI NW1/4	1-4 SW14	SE14
in the c	of <i>Blot</i> county of 5. Are 6. If no dress of	f	he own	ner of	f the l	and o	The n n which t	ame o	of the prop	ditch osed	to be point nt of o	used of div	is ersion	n is to	be lo	cated ed, gi	? 4	e s name
sion?	7. Are 10. 10. 11. 12. 13. 14. 15. 16. 16. 17. 18. 18. 18. 18. 18. 18.	question the la	ns 18 and	i 19 if as	pplication which	n is for	change ir	ı use or	place of	use.								
						U		_4:										
# 1	9. If no		ure of				or ext	sung	encur	ubran	HELD I	Y				AMOUN	T	
-																		
di di	20. Reas	sons f	or the	prop	osed o	hang	es are		parc	sal	lide	de	, _,	.10	n ha		ti	of
		RLA	STCS	1/2	a	/ (02	nn	2.0.20)	plea	ich	4	(1	

AFFIDAVIT OF APPLICANT

County of Marion	SS.
County of	
I, George J. and Her first duly sworn, depose and say that I have read the a right; that I know the contents thereof and that the st of my knowledge and belief.	bove and foregoing application for transfer of water atements therein made are true and correct to the best
	-th 11
In Witness Whereof, I have hereunto set my han	d this day of May 1975
-th	
Subscribed and sworn to before me this	day of <i>Nay</i> , 1975
[Notarial Seal]	Ustal R. Same NOTARY PUBLIC FOR OREGON
AUAIR).	My commission expires May 12, 1978
And the second s	My commission expires
Remarks The land East of	Mill Creek is not
owned by us and is	not involved in this
request for change	
	,
	*
THIS APPLICATION MUST BE ACCOMPA	NIED BY A MAP SHOWING THE LOCATION OF

THIS APPLICATION MUST BE ACCOMPANIED BY A MAP SHOWING THE LOCATION OF THE POINT OF DIVERSION, PLACE OF USE AND WORKS UTILIZED UNDER THE PRESENT WATER RIGHT. THE MAP SHOULD ALSO SHOW THE NEW POINT OF DIVERSION OR PLACE OF USE, AS THE CASE MAY BE.

BEFORE THE WATER RESOURCES DIRECTOR OF OREGON Polk County

IN THE MATTER OF THE APPLICATION OF GEORGE J. AND HERTA L. RIGGS FOR THE APPROVAL OF A CHANGE IN POINT OF DIVERSION OF WATER FROM MILL CREEK

ORDER APPROVING TRANSFER NO. 3220

On May 5, 1975, George J. and Herta L. Riggs filed an application in the office of the Water Resources Director for the approval of a change in point of diversion of water from Mill Creek, pursuant to the provision of ORS 540.510 to 540.530.

Certificate of water right issued to William P. Harris and recorded at Page 24750, Volume 17, State Record of Water right certificates, confirms a right to the use of not to exceed 0.24 cubic feet per second of water from Mill Creek for the irrigation of, among other lands, 0.7 acre in NW4 NE4, 2.6 acres in SW4 NE4, 3.2 acres in NE4 NW4, 9.2 acres in SE4 NW4, and 0.8 acre in NE4 SW4, Section 21, Township 6 South, Range 6 West, W. M., with a date of priority of March 18, 1953. These lands are irrigated from a point of diversion located 730 feet South and 1960 feet West from the Southeast Corner of Elair D.L.C. # hl, being within the SE4 NW4, Section 21, Township 6 South, Range 6 West, W. M.

The applicant herein, owner of the lands above described, proposes to irrigate these lands from a point of diversion to be located 310 feet South and 1530 feet West from the Southeast Corner of Blair D.L.C. # 11, being within the SE NW1, Section 21, Township 6 South, Range 6 West, W.M.

Notice by publication as provided by ORS 5h0.520 was not given in connection with this application for the reason said section

provides notice is not required on an application for a change in point of diversion of water of less than one-fourth mile where there is no intervening diversion.

Mr. Gene McGinnis, Watermaster of District No. 2, has filed a report to the effect that the proposed change in point of diversion of water may be made without injury to existing rights.

No objections having been filed and it appearing that the proposed change in point of diversion may be made without injury to existing rights, the application should be approved.

NOW, THEREFORE, it hereby is ORDERED that the change in point of diversion of water from Mill Creek, to wit:

From a point located 730 feet South and 1960 feet West from the Southeast corner of Blair D.L.C. # 41, being within the SE NW of Section 21, Township 6 South, Range 6 West, W. M.

To a point to be located 310 feet South and 1530 feet West from the Southeast corner of Blair D.L.C. # 11, being within the SE1 NW1 of Section 21, Township 6 South, Range 6 West, W. M.,

for the irrigation of 0.7 acre in NW4 NE4, 2.6 acres in SW4 NE4, 3.2 acres in NE4 NW4, 9.2 acres in SE4 NW4, and 0.8 acre in NE4 SW4, Section 21, Township 6 South, Range 6 West, W. M., with a date of priority of March 18, 1953, is approved.

It is FURTHER ORDERED that the construction work shall be completed and the change in point of diversion of water made on or before October 1, 1976.

It is FURTHER ORDERED that the quantity of water diverted at the new point of diversion shall not exceed the quantity of water available at the old point of diversion, and shall not exceed 0.205 cubic feet per second.

It is FURTHER ORDERED that the following provisions shall be effective when in the judgement of the watermaster it becomes necessary to install headgates and measuring devices.

That the diversion works shall include an in line flow meter, a weir, or other suitable device for measuring the water to which the applicant is entitled.

That the type and plans of the measuring device be approved by the watermaster before the beginning of construction work and that the weir or measuring device be installed under the general supervision of said watermaster.

It is FURTHER ORDERED that the certificate of water right heretofore issued to William P. Harris and recorded at Page 2h750, Volume 17, State Record of Water Right Certificates, is canceled, and in lieu thereof a new certificate be issued covering the balance of the lands not involved in this proceeding, and upon receipt of proof satisfactory to the Water Resources Director of completion of the authorized change in point of diversion, a certificate of water right shall be issued to George J. and Herta L. Riggs confirming the change in point of diversion.

Dated at Salem, Oregon, this 4th day of February, 1976.

JAMES E. SEXSON Director

RECEIVED

Transfer No. 3220

CEP3 1976

WATER RESOURCES DEPT.

NOTICE OF COMPLETION OF CONSTRUCTION

FM. OREGON

I, George J. & Herta L. Riggs	nereby certify
that the construction work has been completed and the change	in point
of diversion of water made as set forth in the order of the V	Water Resources
Director dated February 4, 1976, approving an a	application
for a change in point of diversion of water from M''/I	Creek
Sept-3-76 Les 9. R. Herta G. Ta	iggs
/ Date Name	1