

30  
14S16E

29  
14S16E

28  
14S16E

27  
14S16E

UNITED STATES  
1416280000700



Ironhorse Development  
T14S R16 E  
Sections: 28, 29, 32, 33  
Tax Lot 1600  
Total Acres 322.7  
Leased Instream

BROOKS RESOURCES CORPORATION  
1416000001600

1320'

31  
14S16E

32  
14S16E

33  
14S16E

34  
14S16E

6  
15S16E

5  
15S16E

4  
15S16E

3  
15S16E

2.12  
5.2 11.8

ERVIN, GARY &  
1415240000600

GROFF, BENJAMIN B III &  
1416190000301

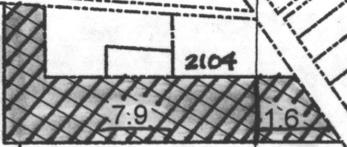


Michael Groves  
14S 15E 25  
Tax Lot:  
2104

1320'

B BARR B, AN OREGON PARTNERSHIP  
1415250000101

Lease   
Instream  
9.5 ac



SMITH, HELEN &  
141525B002100

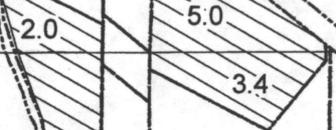
26  
14S15E

25  
14S15E

30  
14S16E

MCPHETRIDGE FAMILY TRUST  
141525C000200

GEORGE, JERRY &  
1415260000601



35  
14S15E

36  
14S15E

31  
14S16E



29.7

1.6 13.4

BROOKS RESOURCES CORPORATION  
1416000001600

5  
15S16E

OCHOCO LUMBER CO  
1516055837209

Ochoco Creek

2507  
1.2 1.2

Brian Barney

T15S R16E  
Section 4

Tax Lots: 2507  
2508

Acres Leased:  
19.4

Crooked R. Dist. Can

OCHOCO LUMBER CO  
151604C002900

15S16E

9.6

STEARNS LAND COMPANY  
1516040002590

2507  
5.2 11.8

2508

5.1

9.4

3 

15S16E



OCHOCO LUMBER CO  
1516040002700

19.9

1320'

GIBSON, L DAN &  
1516040002800

9  
15S16E

10  
15S16E

pg. 46

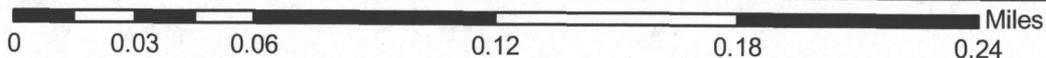
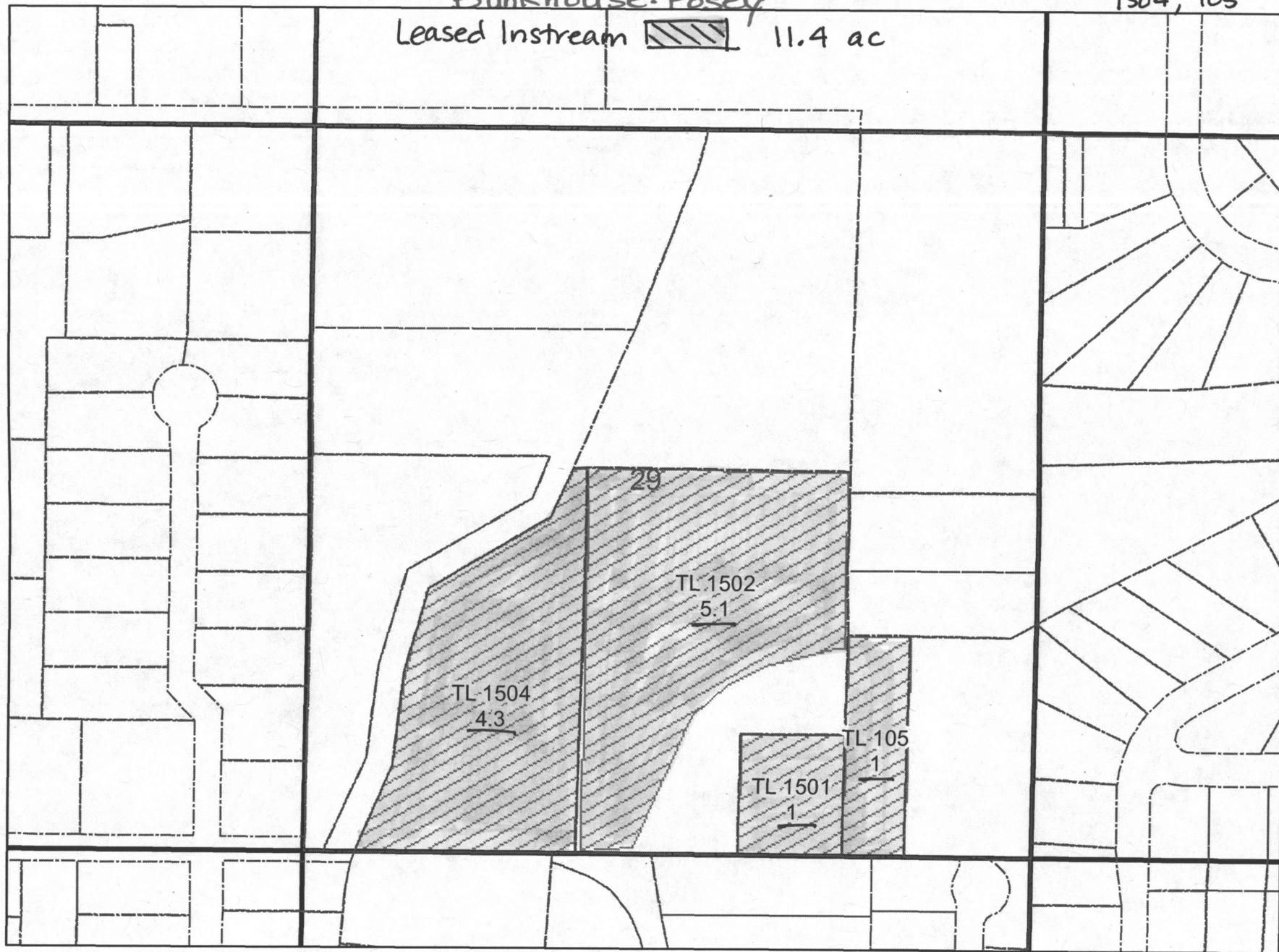
# BROCATO INSTREAM LEASE 2006

T 14 S, R 16 E, SEC. 29, SENW Tax Lots: 1502, 1501

*Bunkhouse-Posey*

1504, 105

Leased Instream  11.4 ac



29.7

1.6 13.4

BROOKS RESOURCES CORPORATION  
1416000001600

5  
15S16E

Crooked R. Dist. Can

OCHOCO LUMBER CO  
1516055837200

OCHOCO LUMBER CO  
151604C002900

Ochoco Creek

15S16E

STEARN'S LAND COMPANY  
1516040002500

OCHOCO LUMBER CO  
1516040002700

GIBSON, L DAN &  
1516040002800

1.2 1.2  
5.2 11.8

N  
Stearns Land Co.  
15S 16E 04  
Tax Lot 2500  
Leased   
Instream  
44.0 ac  
3  
15S16E

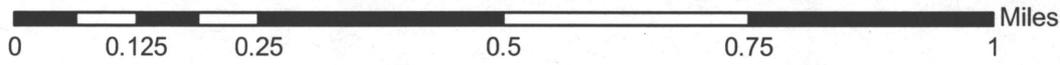
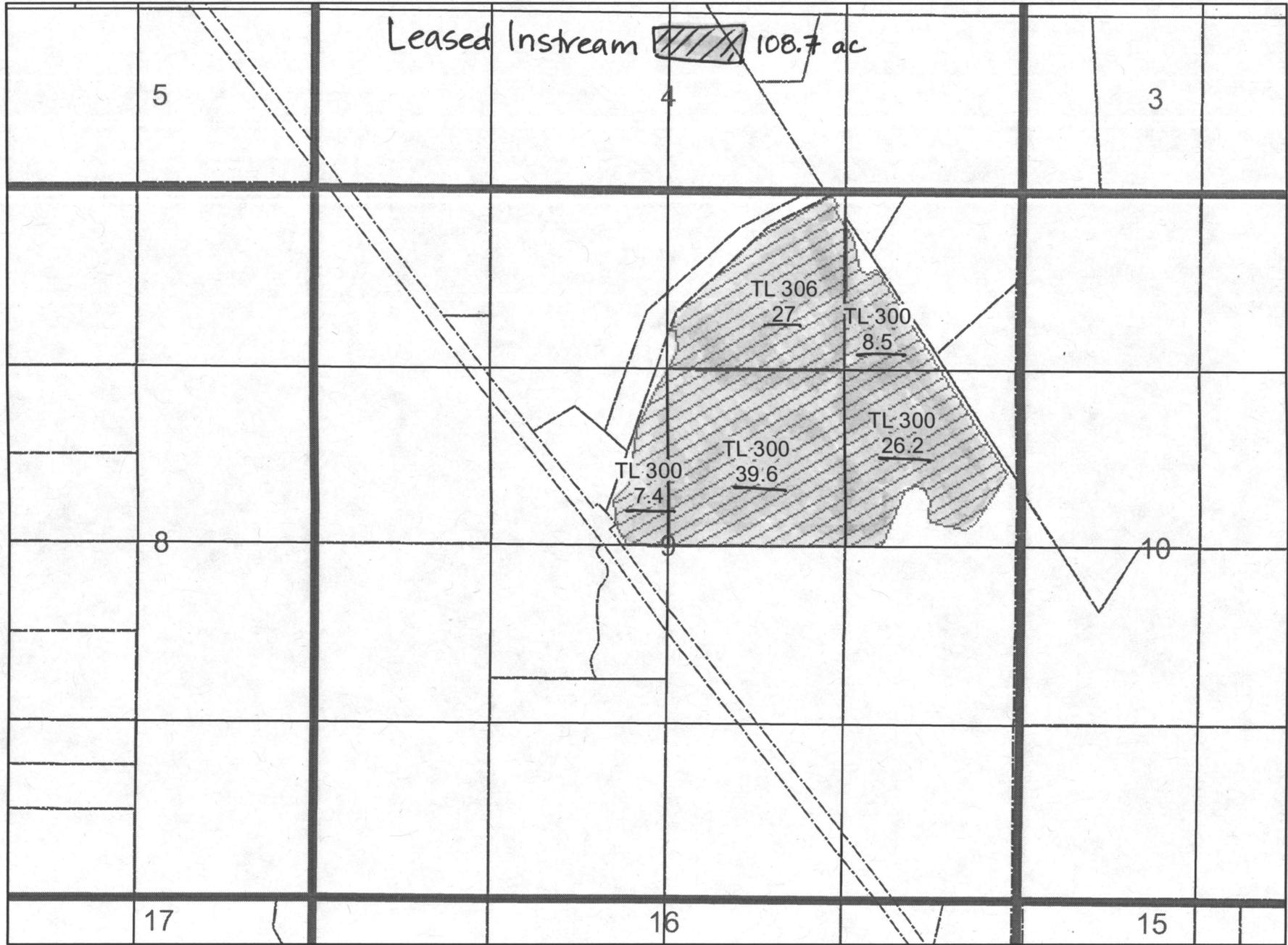


9  
15S16E

10  
15S16E

# WOODWARD INSTREAM LEASE 2006

T 14 S, R 15 E, SEC. 9 Tax Lots 306, 300



29.7

11.6 13.4

BROOKS RESOURCES CORPORATION  
1416000001600

5  
15S16E

OCHOCO LUMBER CO  
1516055837200

Ochoco Creek

1.2 1.2  
5.2 11.8

Ochoco Lumber  
T15 S R16 E  
Sect. 4, Tax lot 7200  
Leased Instream

3  87.67 ac.  
15S16E equiv.

Crooked R Dist. Can

OCHOCO LUMBER CO  
151604C002900

15S16E

9.6  
5.1  
9.4  
19.9  
STEARNS LAND COMPANY  
1516040002500

OCHOCO LUMBER CO  
1516040002700

1320'

GIBSON, L DAN &  
1516040002800



9  
15S16E

10  
15S16E