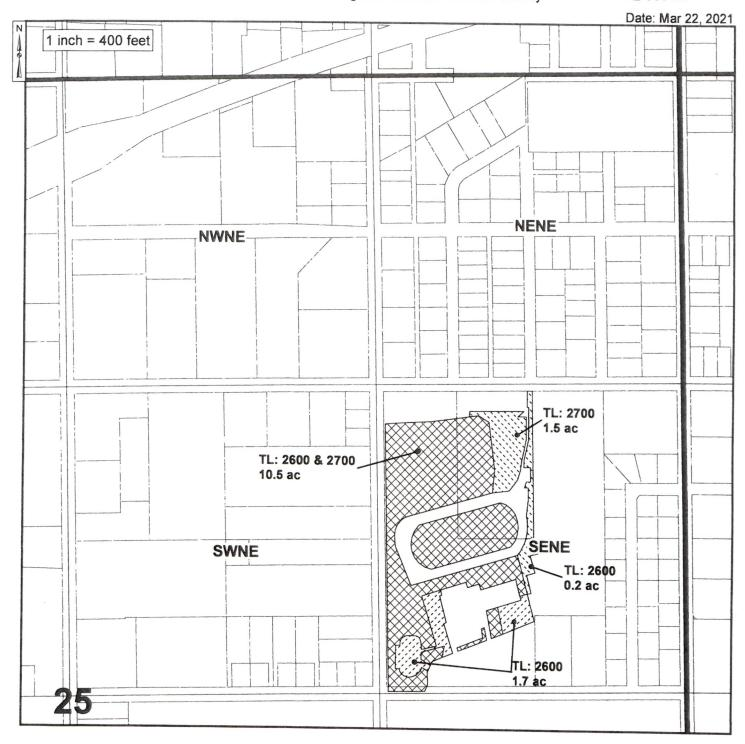
APR 0 8 2022

# 2021 NOTICE OF PERMANENT TRANSFER TOWNSHIP 5 NORTH, RANGE 26 EAST, WILLAMETTE MERIDIAN West Extension Irrigation District - Morrow County

### **OWRD**



Authorized Place of Use G-9504

1.7 acres in SE/NE Sec. 25, T5N R26E, W.M.

Proposed Place of Use G-9504

1.7 acres in SE/NE Sec. 25, T5N R26E, W.M.

Remaining Water Right G-9504

8.8 acres in SE/NE Sec. 25, T5N R26E, W.M.



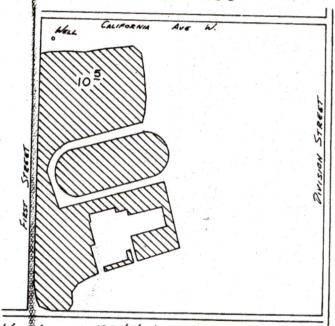


T. 5N., R. 26E., W.M.

RECEIVED
APR 0 8 2022

OWRD

SE 1/4 NE 1/4 SEC. 25 SCALE I"= 400'



West LOCATED 1220'N. 1 1240'W. FROM E'A COR Sec 25

### FINAL PROOF SURVEY

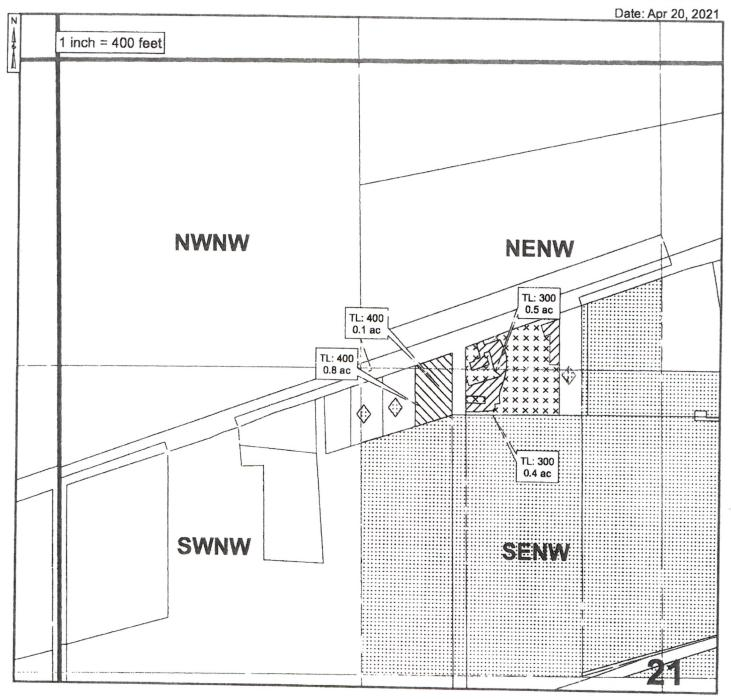
Application No.G:9847 Permit No. G:9504.
IN NAME OF

MORROW COUNTY SCHOOL DIST

Surveyed ...... 19.85., by 2. L. Church......

753983-PAQ 10/27/83

### **OWRD**





0.1 acres in NE/NW, Sec. 21 T5N, R27E, W.M.

0.8 acres in SE/NW, Sec. 21 T5N, R27E, W.M.

Remaining Place of Use C.79925/C.79929/C.87872

0.8 acres in SE/NW, Sec. 21 T5N, R27E, W.M.

1.5 acres in SE/NW, Sec. 21 T5N, R27E, W.M.

Authorized Place of Use C.79925/C.79929/C.87872

0.5 acres in NE/NW, Sec. 21 T5N, R27E, W.M.

0.4 acres in SE/NW, Sec. 21 T5N, R27E, W.M.

Remaining Water Right C.79924/C.79929/C.87872

2.8 acres in NE/NW, Sec. 21 T5N, R27E, W.M.

25.7 acres in SE/NW, Sec. 21 T5N, R27E, W.M.

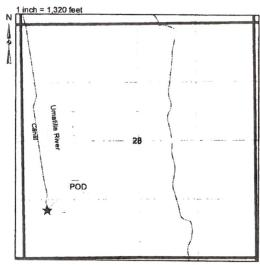




#### West Extension Irrigation District Point of Diversion

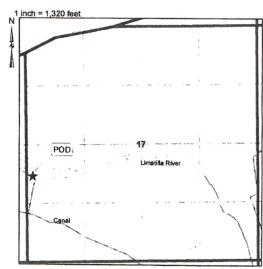
OWRD

#### **POD #1**



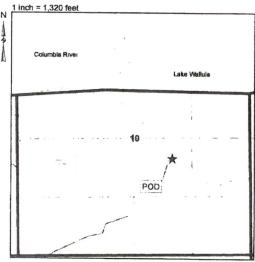
5N 28E W.M Sec. 28, SW/SW: 1100' N and 520' E from the SW Corner of Section 28.

#### **POD #3**



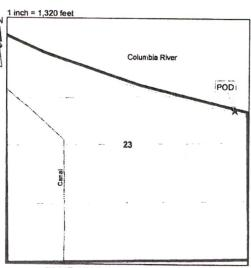
5N 28E W.M Sec. 17, NW/SW: 1900' N and 150' E from the SW Corner of Section 17.

#### **POD #2**



5N 28E W.M Sec. 10, NW/SE: 2150' N and 3500' E from the SW Corner of Section 10.

#### POD #4

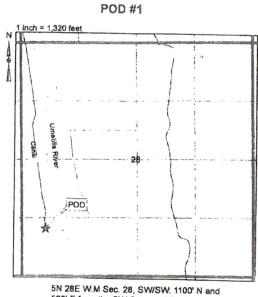


5N 26E W.M Sec. 23, SE/NE: 800' N and 200' W from the E Corner of Section 23.





#### West Extension Irrigation District Point of Diversion

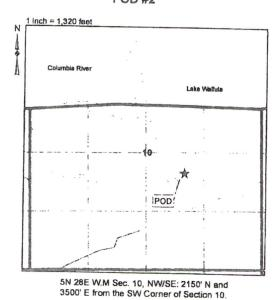


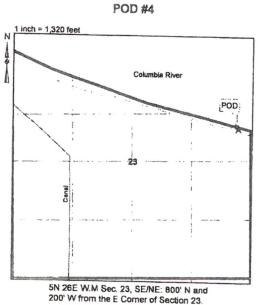
1 inch = 1,320 feet POD 5N 28E W.M Sec. 17, NW/SW: 1900' N and 150' E from the SW Corner of Section 17.

**POD #3** 

520' E from the SW Corner of Section 28.

**POD #2** 





**RECEIVED** 

APR 08 2022

**OWRD** OWRD

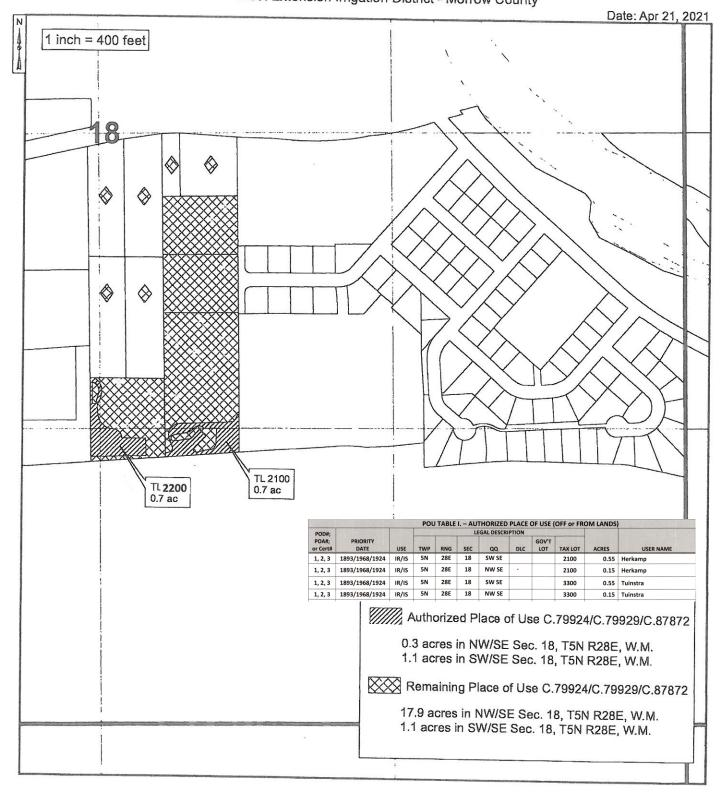
APR 0 8 2022

**BECEINED** 



WEID

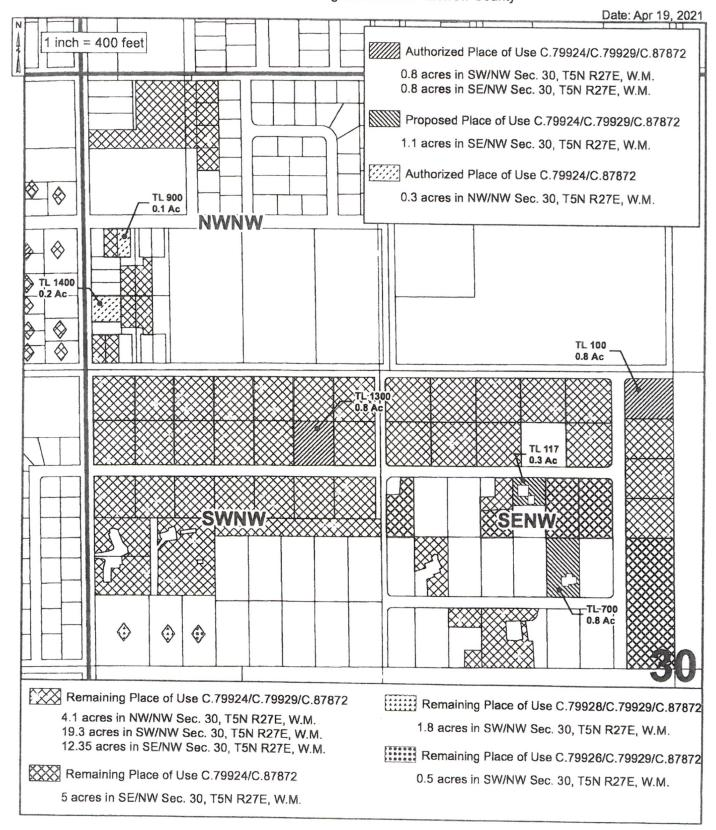
E-RECEIVED 2/14/2023 OWRD







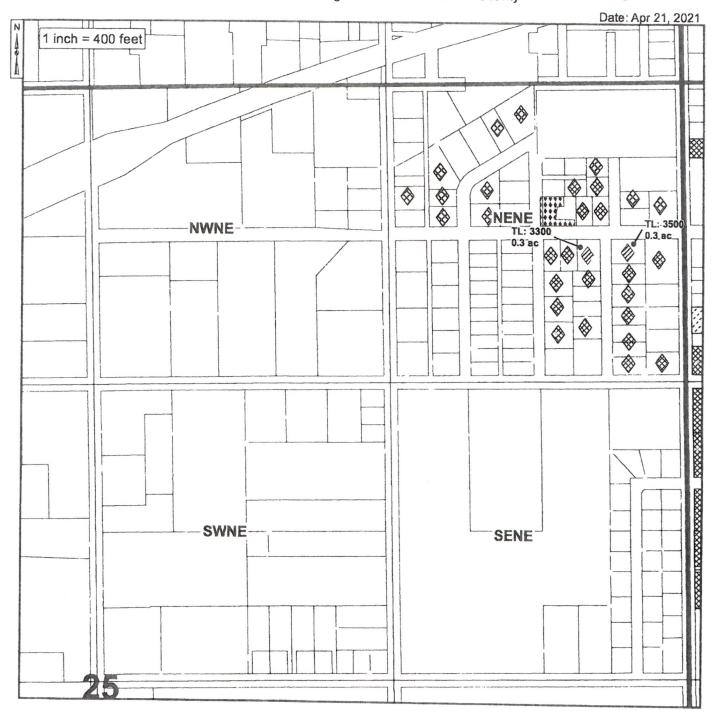
### **OWRD**

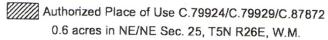






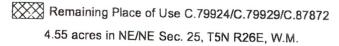
### **OWRD**





Remaining Place of Use C.79925//C.79929/C.87872

0.3 acres in NE/NE Sec. 25, T5N R26E, W.M.

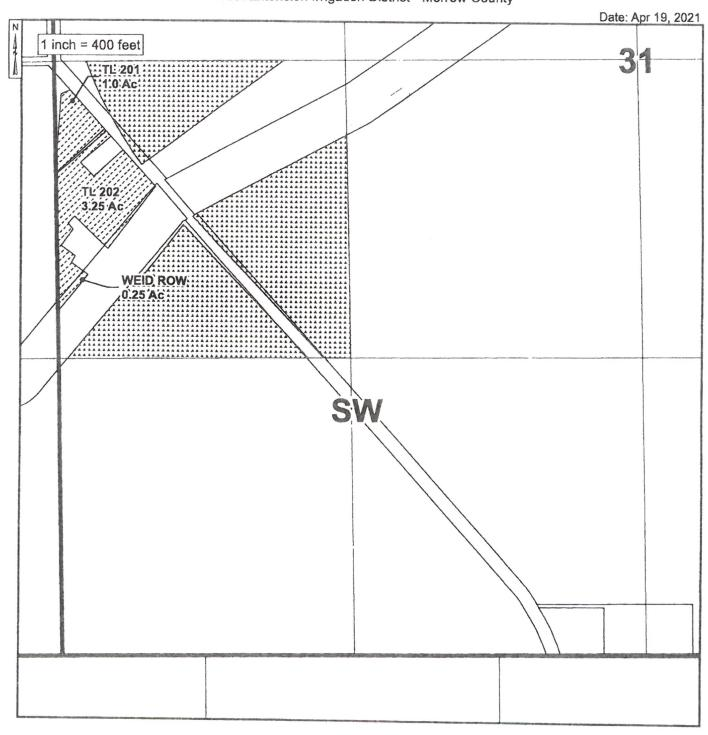


Remaining Place of Use C.79924/C.87872 2.9 acres in NE/NE Sec. 25, T5N R26E, W.M.





**OWRD** 



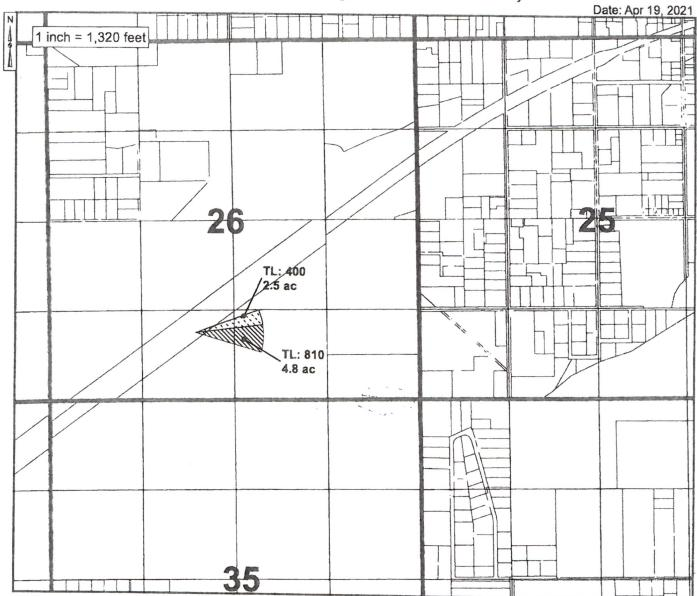
Authorized Place of Use C.79924/C.87872 4.5 acres in NW/SW Sec. 31, T5N R27E, W.M.

Remaining Place of Use C.79928/C.79929/C.87872 18.7 acres in SW/NW Sec. 30, T5N R27E, W.M.





### **OWRD**



Proposed Place of Use C.79924/C.79929/C.87872

- 1.0 acres in SE/SW Sec. 26, T5N R26E, W.M.
- 1.5 acres in SW/SE Sec. 26, T5N R26E, W.M.



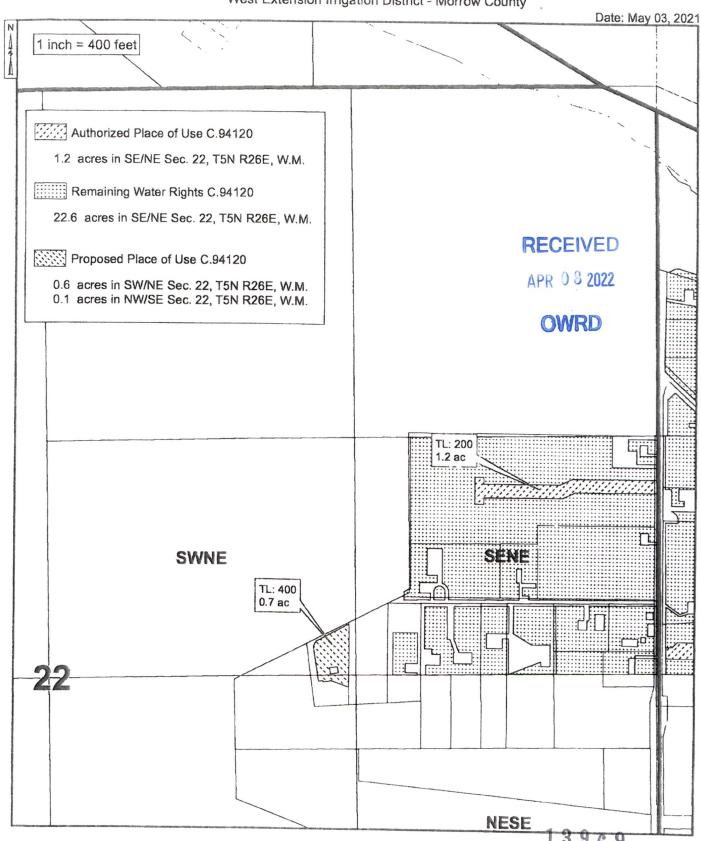
Proposed Place of Use C.79924/C.87872

- 1.5 acres in SE/SW Sec. 26, T5N R26E, W.M.
- 3.3 acres in SW/SE Sec. 26, T5N R26E, W.M.





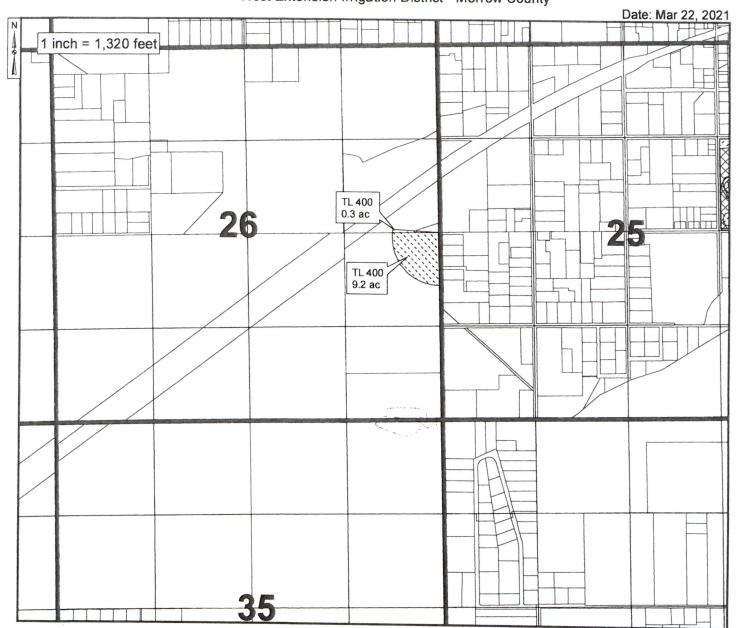
13969







**OWRD** 



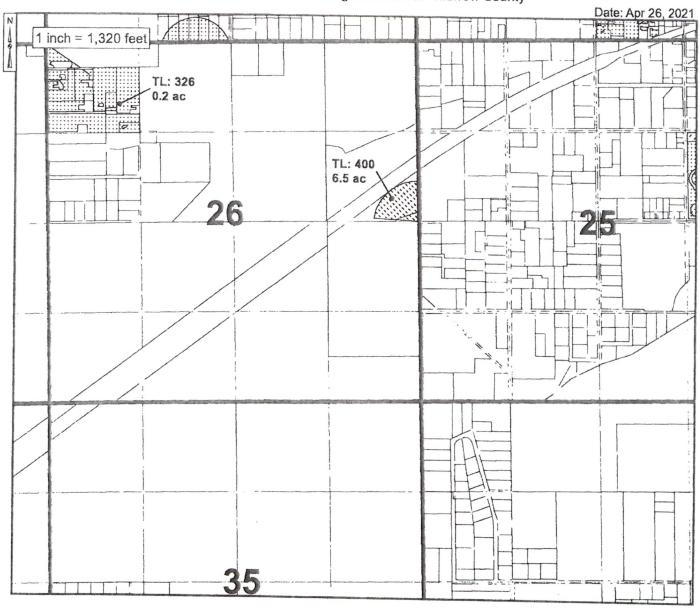
Proposed Place of Use C.94120

0.3 acres in SE/NE Sec. 26, T5N R26E, W.M. 9.2 acres in NE/SE Sec. 26, T5N R26E, W.M.





### **OWRD**



Authorized Place of Use C.94120

0.2 acres in NW/NW Sec. 26, T5N R26E, W.M.

Proposed Place of Use C.94120

6.5 acres in SE/NE Sec. 26, T5N R26E, W.M.

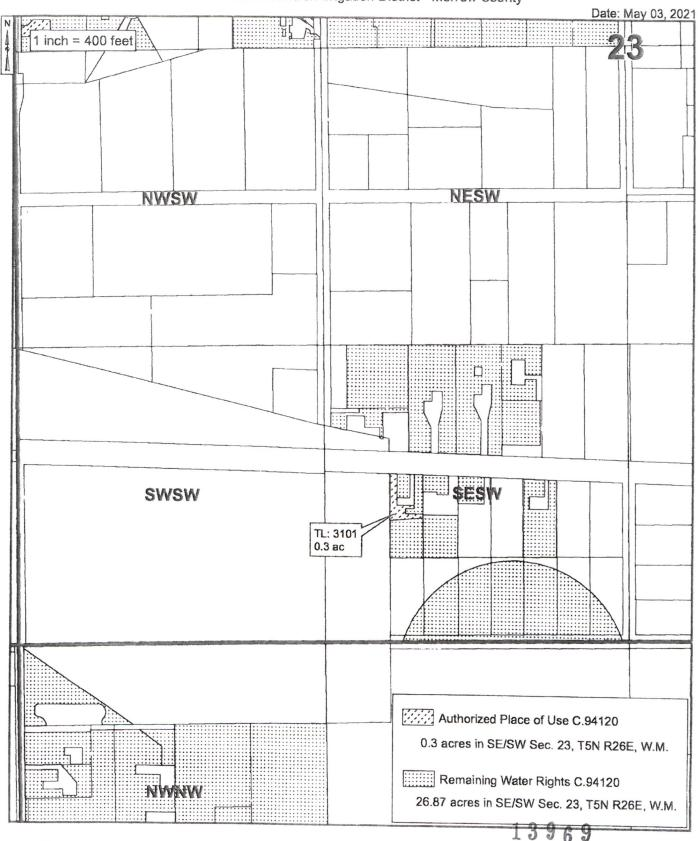
Remaining Place of Use C.94120

21.8 acres in NW/NW Sec. 26, T5N R26E, W.M.



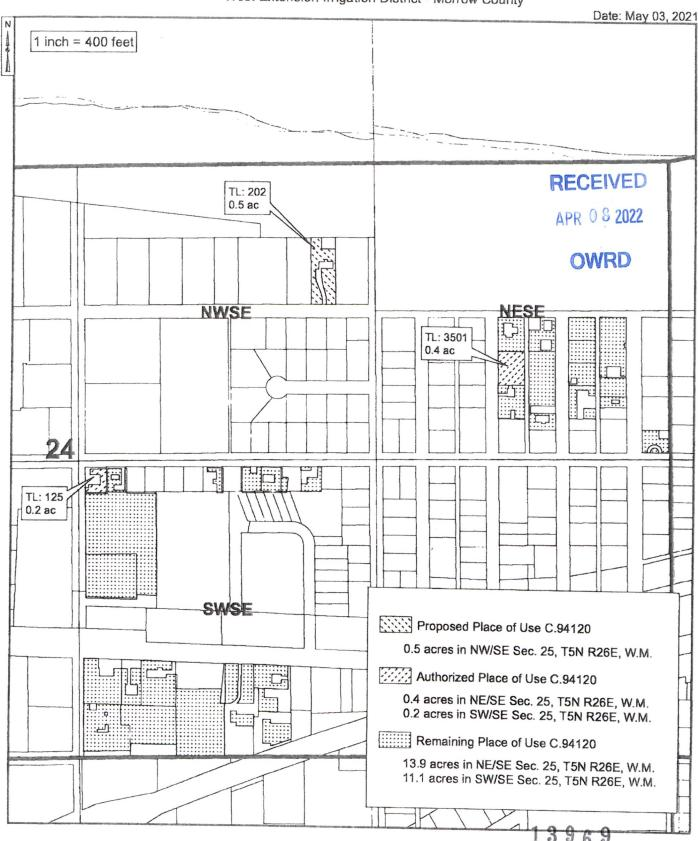


### OWRD



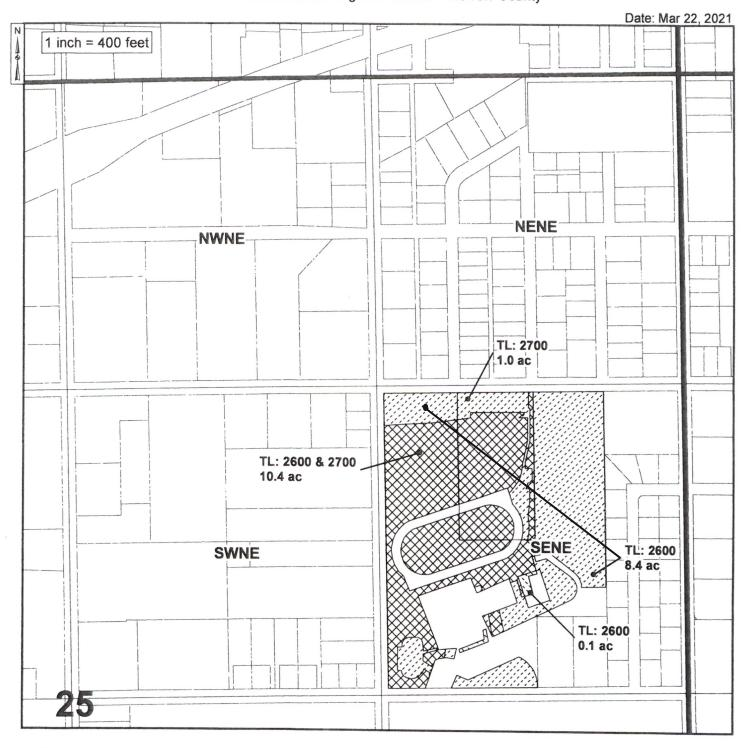












Authorized Place of Use C.94120

9.4 acres in SE/NE Sec. 25, T5N R26E, W.M.

Proposed Place of Use C.94120

0.1 acres in SE/NE Sec. 25, T5N R26E, W.M.

Remaining Water Right C.94120
10.4 acres in SE/NE Sec. 25, T5N R26E, W.M.

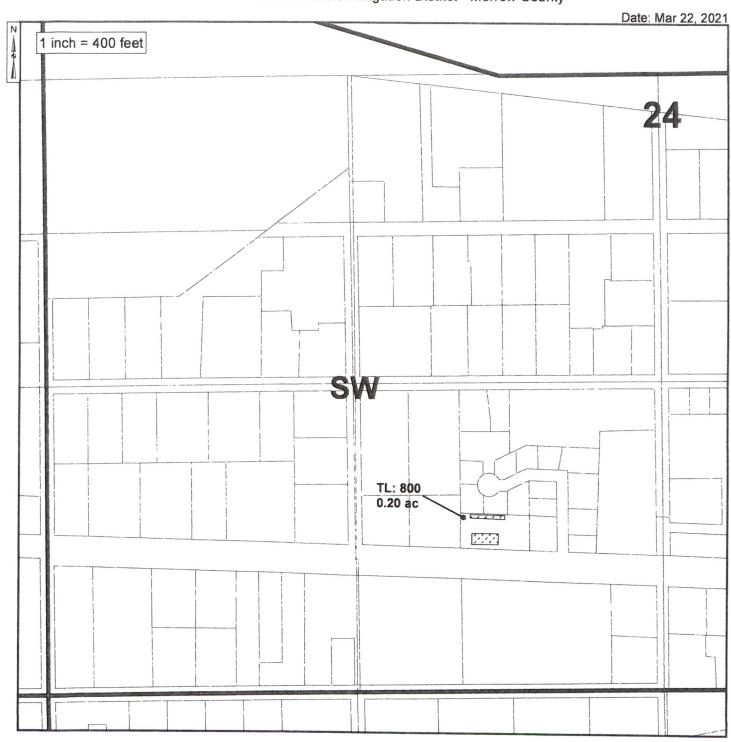
RECEIVED

13969

APR 0 8 2022







Authorized Place of Uset C.87799

0.20 acres in SE/SW, Sec. 24 T5N, R26E, W.M.

RECEIVED

APR 0 8 2022

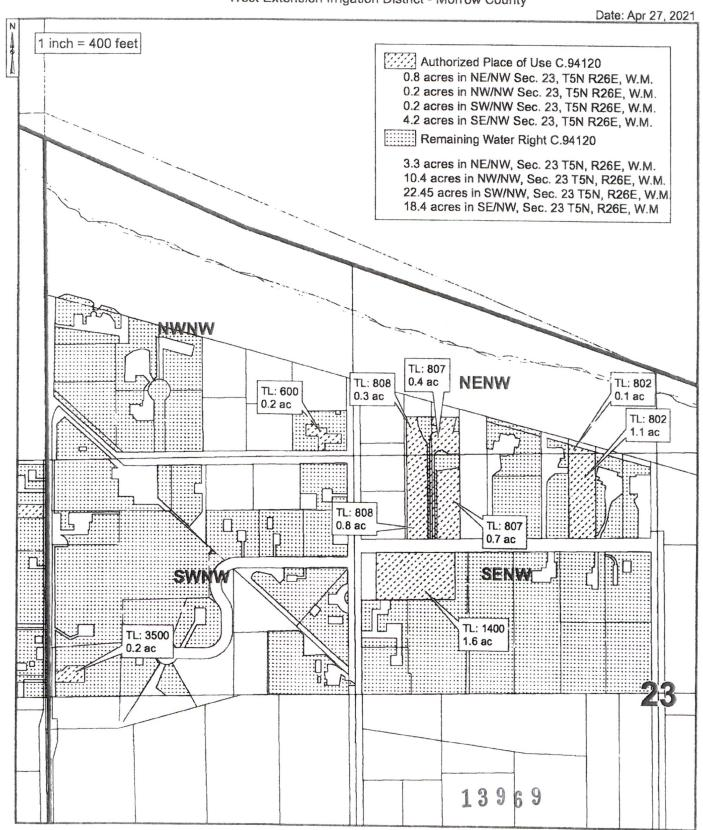
13969

**OWRD** 





**OWRD** 







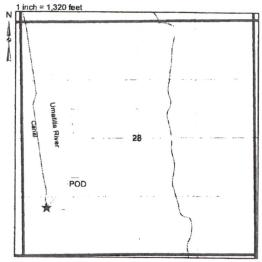
### RECEIVED

### APR 0 8 2022

### West Extension Irrigation District Point of Diversion

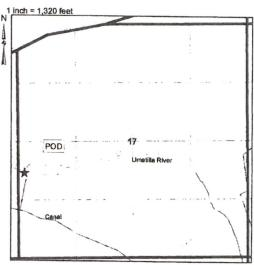
### OWRD





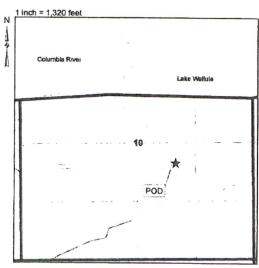
5N 28E W.M Sec. 28, SW/SW: 1100' N and 520' E from the SW Corner of Section 28.

#### **POD #3**



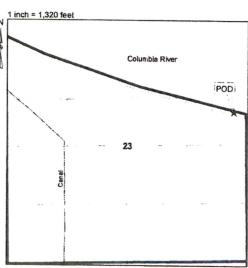
5N 28E W.M Sec. 17, NW/SW: 1900' N and 150' E from the SW Corner of Section 17.

#### **POD #2**



5N 28E W.M Sec. 10, NW/SE: 2150' N and 3500' E from the SW Corner of Section 10.

#### **POD #4**



5N 26E W.M Sec. 23, SE/NE: 800' N and 200' W from the E Corner of Section 23.





### **OWRD**

