	Applica	ition No. 6 20440			FEES PAID	
Name Jack E. Stalker	Per	rmit No. • 44082		3-23-79	Amount 30	Receipt No
Ву				***************************************	500	
Address 5591 Alder Lane	Certific	eate No. 54189 exship Update	********	5-1-79		10645
Florence, OR 97439	Owne	asnip whate	+	******************************		
	Strea	m Index, Page No. 18-67		,		****************
					Cert. Fee	,
Date filed March 23, 1979				Date	ES REFUNI Amount	DED   Check No.
Priority March 23,1979					4	
Action suspended until	Date	To Whom	ASSIGNMENTS	Address	Volum	
Return to applicant	***************************************					
Date of approval MAY 1 1 1979				***************************************		
CONSTRUCTION MAY 1 1 1980			REMARKS			
Date for completion OCT 1 1981	***************************************			0 0 0 0 0 0 0 0 0 0 0 0 0 0 0 0 0 0 0	*******************	
Extended to	***************************************	•••••••••••••••••••••••••••••••••••••••		0 0 0 0 0 0 0 0 0 0 0 0 0 0 0 0 0 0 0	***************************************	
	***************************************					
Date for application of water OCT 1 1982	***************************************					
Extended to	***************************************		***************************************			*********
	***************************************		***************************************	*****		-
PROSECUTION OF WORK	***************************************		***************************************	*************		***************************************
Form "A" filed		***************************************				*****
Form "B" filed	******************	***************************************				
Form "C" filed Completed	**********************		***********************************	************		
I VIII V III V III VIII VIII VIII VIII		***************************************	***************************************		*******	***
FINAL PROOF			***************************************		******************	
Blank mailed MAR 2 1 1986	***************************************	***************************************		*******************************	***************************************	*********
Proof received APR 9 1986	***************************************	***************************************		************	*****************	*********
Date certificate issued APR 9 1986			***************************************	***************************************		******************

EDAAD



Oregon Water Resources Department 725 Summer Street NE, Suite A Salem Oregon 97301-1266 (503) 986-0900 www.wrd.state.or.us

## Certificate of Water Right Ownership Update

SALEM, OREGON

#### NOTICE TO SELLERS & BUYERS:

By law, all water belongs to the public (ORS 537.110). In almost every instance, a permit **or** water right certificate from the Water Resources Department is needed before using, diverting or storing water (ORS 537.130). However, most domestic wells do not require water rights. A certificate of water right stays with the land. In order to keep track of water right ownership, the Department requests that this form be submitted to the Department. *If for multiple rights, a separate form for each right will be required.* 

Water that has been used for a long time in one place or that involves a water structure (like a dam) that already exists is no guarantee that there is a water right which would allow the water use to continue.

If you have any questions about this form or water right requirements, please contact your local watermaster or call the Water Resources Department at 503-986-0900.

Note: Please type or print legibly when filling in the following information. Use additional paper if necessary.

PROPERTY	SELLER INFORMATION	
Applicant(s): Jack	Stalker	
Mailing Address: 5591 Alder	W. (previously;	<u>turrent address</u> is unknown
-Florence City	State	97439
Phone:		
Home	Work	Other
PROPERTY	BUYER INFORMATION	_
Applicant(s): Jimmy & GloRDINE	Johnson Last	
Mailing Address: $\rho.o.$ $\betaox$ 19	0	
Willow City	Alaska	99688
	State	Zip
Phone: 907-495- 3802 Home	Work	Other
PROPERTY DESCRIPTION	ON (attach additional pages if necess	sary):
County:   9 Township:   7	2 Range: 14	Section: 4
Tax Lot Number(s): 1912	10	
Attach a copy of your property deed or legal desc	ription of the property.	
Street address of water right property: 550	71 Alder LN	
Water Right Information (attach copy of water right	permit or certificate & final proof map if	available):
Application #: Permit #:	44082 Certificate or F	age #: Volume 49 pg. 54189
Will all the lands associated with this water right	be owned by the buyer? X Yes	No
Name of individual completing this form:	2DINÉ Johnson Phone: 907	-495-3802
Signature: Glordine Johnson	Date:	5/08
Par home 2008 grains of alphons.	ership Update WTR	MAR 0 2 2009

#### STATE OF OREGON

COUNTY OF

LANE

#### CERTIFICATE OF WATER RIGHT

This is to certify, That

JACK L. STALKER

, State of OR 97439 of 5591 Alder Lane, Florence , has made proof to the satisfaction of the Water Resources Director, of a right to the use of the waters of an unnamed stream

Woahink Lake domestic use for one family including the irrigation of lawn and garden not to exceed one-half acre in area

under Permit No. 44082 and that said right to the use of said waters has been perfected in accordance with the laws of Oregon; that the priority of the right hereby confirmed dates from March 23, 1979

that the amount of water to which such right is entitled and hereby confirmed, for the purposes aforesaid, is limited to an amount actually beneficially used for said purposes, and shall not exceed 0.01 cubic foot per second

or its equivalent in case of rotation, measured at the point of diversion from the stream. The point of Lot 6 (NE 1/4 SE 1/4), Section 14, T19S, diversion is located in the R12W, WM; 100 feet South and 495 feet West from the E 1/4 Corner, Section 14.

The amount of water used for irrigation, together with the amount secured under any other right existing for the same lands, shall be limited to --- of one cubic foot per second per acre.

and shall

conform to such reasonable rotation system as may be ordered by the proper state officer.

A description of the place of use under the right hereby confirmed, and to which such right is appurtenant, is as follows:

> Lot 6 (NE 1/4 SE 1/4) Section 14 Township 19 South, Range 12 West, WM

The right to the use of the water for the purposes aforesaid is restricted to the lands or place of use herein described and is subject to minimum flows established by the Water Resources Commission with an effective date prior to this right.

WITNESS the signature of the Water Resources Director, affixed

49 , page 54189

this date. April 9, 1986

/s/ William H. Young

Water Resources Director

RECEIVED

MAR 0 2 2009

Recorded in State Record of Water Right Certificates, Volume

"(	CERTIFICATE	NO. 54189	11
	_	Permit No	44082
ATE OF OR	EGON W	ATER RESOURCES	S DEPARTMENT
lack fi 591 ald	Stalk er Sane	(Name of Applicant)	WATER RESOURCES DEPT.  SALEM; OREGON
on for a permit	to appropriat	te the following described to	waters of the State of Oregon:
		1 4 1/	//
E4 cornelle	ner of Sk. S.  7 // ek/le/ (If there is more than some state of the st	Public Land  (Public Land  (Pu	Now the Range 12.  Survey Corner)  After V H 4 of the SE 4 of aty of Late
Range	Section	y List 16 16 of Section	List use and/or number of acres to be irrigated
12 W	14	NYSE 4	Domestic use t Watering of Lown and garden thru the domestic system consisting of less than I save
	ATE OF OR Application  ack for a permit ource of the proportion of diversion in the smetter of the proportion of area to be the proportion of a pro	ATE OF OREGON W Application for Perm  ack L. Stall  59/Alder Land  (Mailing Address)  (Mailing Address)  (Zip Code)  on for a permit to appropriate ource of the proposed appropriate  (If there is more than the corner of Section of area to be irrigated, of the corner of area to be irrigated.	ATE OF OREGON WATER RESOURCES  Application for Permit to Appropriate S  Och Stalker  (Name of Applicant)  (Mailing Address)  (Mailing Address)  (Mailing Address)  (Mailing Address)  (Mailing Address)  (Tyl 3.9. Phone No. 9.9.7-6.26  (Zip Code)  On for a permit to appropriate the following described to ource of the proposed appropriation is Spring feed to ource of the proposed appropriation is Spring feed to ource of the proposed appropriation is Spring feed to ource of the proposed appropriation is Spring feed to our feed to be located 100 ft. South (N. or 8)  Et corner of Section 14 Journal (N. or 8)  Cli there is more than one point of diversion, each must be described to our feed to be irrigated, or place of use if other than one of area to be irrigated, or place of use if other than

Form 690-1-0-1-77

The state of the s

RECEIVED

MAR 0 2 2009

WATER RESOURCES DEPT SALEM, OREGON

eubic feet per second	(If water in to be used from	om more than one source, give qua	ntity from each)	**********
	G.	mestic use	and water	ing of
1	A series as to see application to take		and water	1.0
	den thru domes	uc system	and consul	ung g
less than '2	acrl.	V		
6.	DESCRIPTION			
	type of construction of diversion I type of pump and motor, type of			
We have a	shallow well	pressure s	ystem at	the .
edge of the	small fool	spring fed	) - from 7	there
the water	is fixed up to	le slope to	the how	e,
There is.	no stream fl.	. // ^	the fool,	only
spring flow	0 0 0	1 a small	flow gr	om
the Lower		uns on do	0 1 0 0	you
for approx	200 yds and	into Wou	hink take	
Lat # 1110	tire pool, sys	tem etc he	s within o	w <sub>7</sub>
				***************************************
,	***************************************	***************************************	,,,,,,,,,,,,,,,,,,,,,,,,,,,,,,,,,,,,,,,	*************
		***************************************		*************
,,,,,,,,,,,,,,,,,,,,,,,,,,,,,,,,,,,,,,,		*******************************		P
			•	
***************************************			***************************************	•••••
***************************************	***************************************	***************************************	***************************************	•••••
***************************************	***************************************		***************************************	*********
If for domestic use state n	umber of families to be supplied	One		
	ork will begin on or before. J.L.	7	has been	ess
	•	Alaco and	d oberation	olr
o. Construction we	ork will be completed on or before	- procession was seen	d operation	7
9. The water will b	e completely applied to the propo	osed use on or before ()	our sur ge	
5.0	2110		44082	
Application No	OF PC	Permit No		RECEIVED
•	of .		P	MAR 0 2 2009
				U & 2009

WATER RESOURCES DEPT SALEM, OREGON

Remarks: This should be	simple-since it is
strictly our syst	em our brokerty
and has been in oper	simple-since it is tion for over six
ylara.	
·	
	4
	Jack L. Stalker
	Jack Stalker
i.	
This is to certify that I have examined the foregoing	application, together with the accompanying maps
and data, and return the same for	<i>g</i> .
In order to retain its priority, this application must	be returned to the Water Resources Director with
corrections on or before	, 19
WITNESS my hand this day of	, 19
	s Director
	Ву
This instrument was first received in the office of the	Water Resources Director at Salem, Oregon, on the
33rd day of march	19 79 at 11' 80 a'clock
Ам.	Lough grown, at phone octor
	44082
Application No. 58448	Permit No. 44082 RECEIVED

MAR 0 2 2009

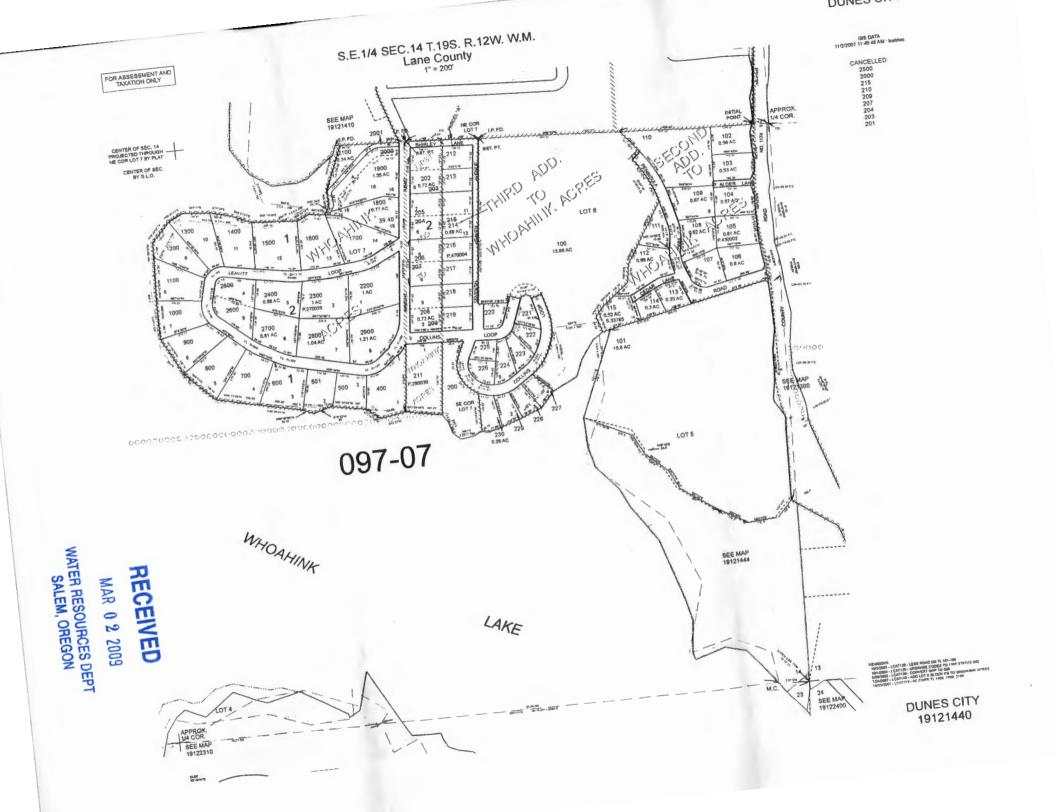
Permit No...

#### Permit to Appropriate the Public Waters of the State of Oregon

This is to certify that I have examined the foregoing application and do hereby grant the same SUBJECT TO EXISTING RIGHTS INCLUDING THE EXISTING FLOW POLICIES ESTABLISHED BY THE WATER POLICY REVIEW BOARD and the following limitations and conditions:

The right herein granted is limited to the amount of water which can be applied to beneficial use and
shall not exceed
stream, or its equivalent in case of rotation with other water users, fromanunnamed .stream
The use to which this water is to be applied isdomestic use for one familyincluding the
irrigation of lawn and garden not to exceed ½ acre in area.
If for irrigation, this appropriation shall be limited to
or its equivalent for each acre irrigated
•••••••••••••••••••••••••••••••••••••••
and shall be subject to such reasonable rotation system as may be ordered by the proper state officer.
The priority date of this permit is
Actual construction work shall begin on or before
thereafter be prosecuted with reasonable diligence and be completed on or before October 1, 1981
Complete application of the water to the proposed use shall be made on or before October 1, 1982
WITNESS my hand this 11th day of May 19 70

June Elemon
Water Resources Director



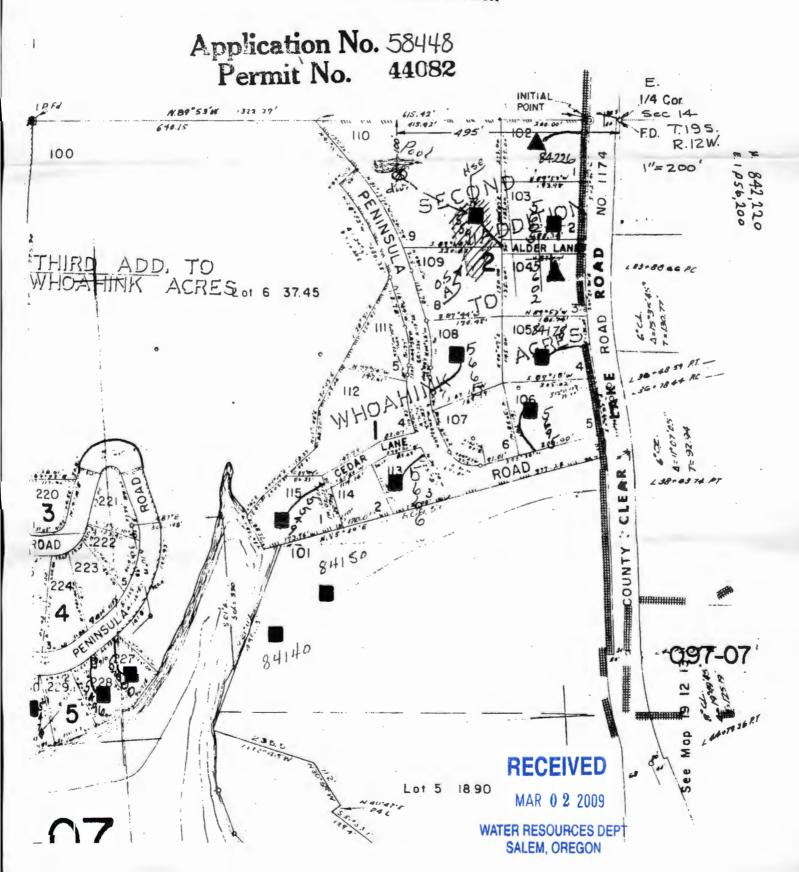
, R. 12 W.W.M.

## RECEIVED

19 12 14 4 8 INDEX

MAR 2 3 1979

WATER RESOURCES DEPT. SALEM, OREGON



EUGENE OR 974
27 FEB 2009 PM 1 T

Oregon Water Resources Department 725 Summer Street NE, Suite A Salem, OR 97301-1266

84485

11266

Haladadallallanın Halladallan Halladadı İndila

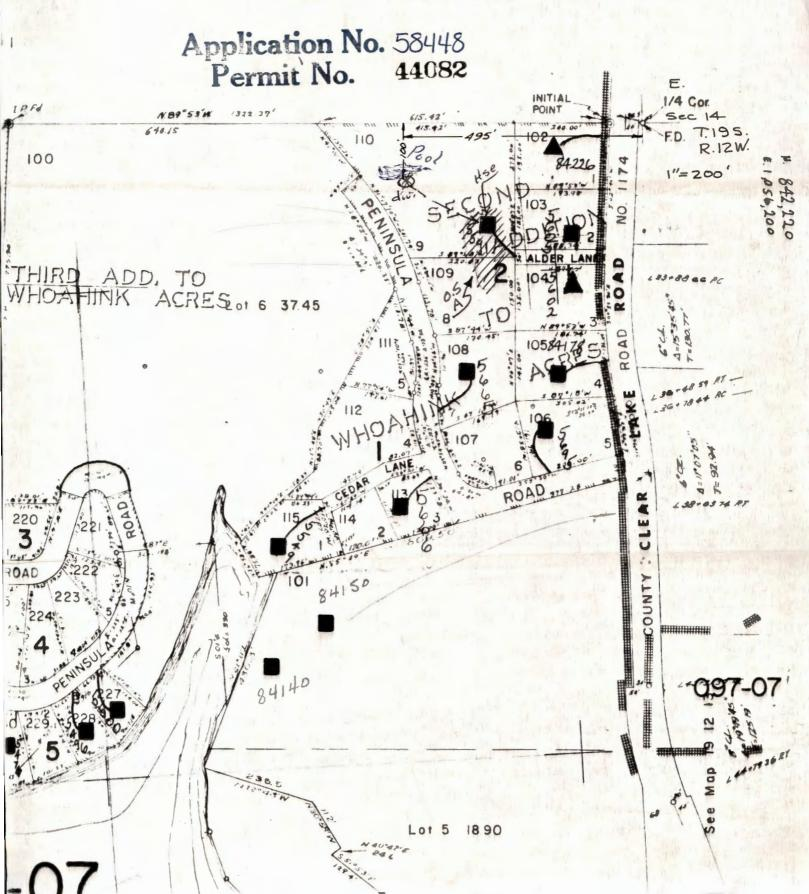
R. 12 W.W.M.

## RECEIVED

19 12 14 4 & INDEX

MAR 2 3 1979

WATER RESOURCES DEPT. SALEM, OREGON



## RECEIVED

#### STATE OF OREGON

MAR 2 8 1986 WATER RESOURCES DEPT SALEM. OREGON

COUNTY OF

LANE

#### PROOF OF APPROPRIATION OF WATER

JACK L. STALKER

of 5591 Alder Lane, Florence has applied beneficially the waters of an unnamed stream

OR 97439 . State of

Woahink Lake a tributary of for the purpose of domestic use for one family including the irrigation of lawn and garden not to exceed one—half acre in area

44082 and that the use of said waters has been completed under the terms of said under Permit No. permit; that the priority of the right dates from

March 23, 1979

that the amount of water for the purposes aforesaid, has been actually beneficially used in the amount of

0.01 cubic foot per second

or its equivalent in case of rotation, measured at the point of diversion from the stream. The point of diversion is located in the Lot 6 (NE 1/4 SE 1/4), Section 14, T19S, R12W, WM; 100 feet South and 495 feet West from the E 1/4 Corner, Section 14. diversion is located in the

The amount of water used for irrigation, together with the amount secured under any other right existing for the same lands, shall be limited to ----- of one cubic foot per second per acre.

and shall

conform to such reasonable rotation system as may be ordered by the proper state officer.

A description of the place of use under the right, and to which such right is appurtenant, is as follows:

Lot 6 (NE 1/4 SE 1/4) Section 14 Township 19 South, Range 12 West, WM

I have read the above and foregoing proof of appropriation of water; I know the contents thereof, and that the facts therein stated are true.

IN WITNESS WHEREOF, I have hereunto set my hand this 27 day of March 1986

Form 690-1-0-1-77

18/202001

### Permit to Appropriate the Public Waters of the State of Oregon

This is to certify that I have examined the foregoing application and do hereby grant the same SUBJECT TO EXISTING RIGHTS INCLUDING THE EXISTING FLOW POLICIES ESTABLISHED BY THE WATER POLICY REVIEW BOARD and the following limitations and conditions:

The right herein granted is lim	ited to the amount of wa	ter which can be applied to	beneficial use and
shall not exceed0.01	cubic feet per secon	nd measured at the point of	diversion from the
stream, or its equivalent in case of rota	tion with other water user	rs, fromanunnamed .str	eam
trib Woahink	Lake		
The use to which this water is to	be applied is domestic	use for one family.	includingthe
irrigation of lawn and garden		re in area.	
If for irrigation, this appropriat	tion shall be limited to	of one c	ubic foot per second
or its equivalent for each acre irrigated	· ·	•	
and shall be subject to such reasona	ble rotation system as n	nay be ordered by the prop	er state officer.
The priority date of this permit is	3	March 23, 1979	
Actual construction work shall b	egin on or before	May 11, 1980	and shall
thereafter be prosecuted with reasonal	ble diligence and be con	pleted on or before October	· 1, 1981
Complete application of the wate	er to the proposed use shall	l be made on or before Octob	er 1, 1982
WITNESS my hand this 11th	) day of	Mav	19 79

Marter Resources Director

INTO: MPS. STACKER, water is used in house & L&G
Socrece: A POND; Sping for
USE: Donnestie Incurring (66
Plemp: SEARS (UNKNOWA)
PIPE: Burier to House
lift: Suchon of discharge 20 Af
tie: Application MAR Appears to be
in spection.

Style Bu

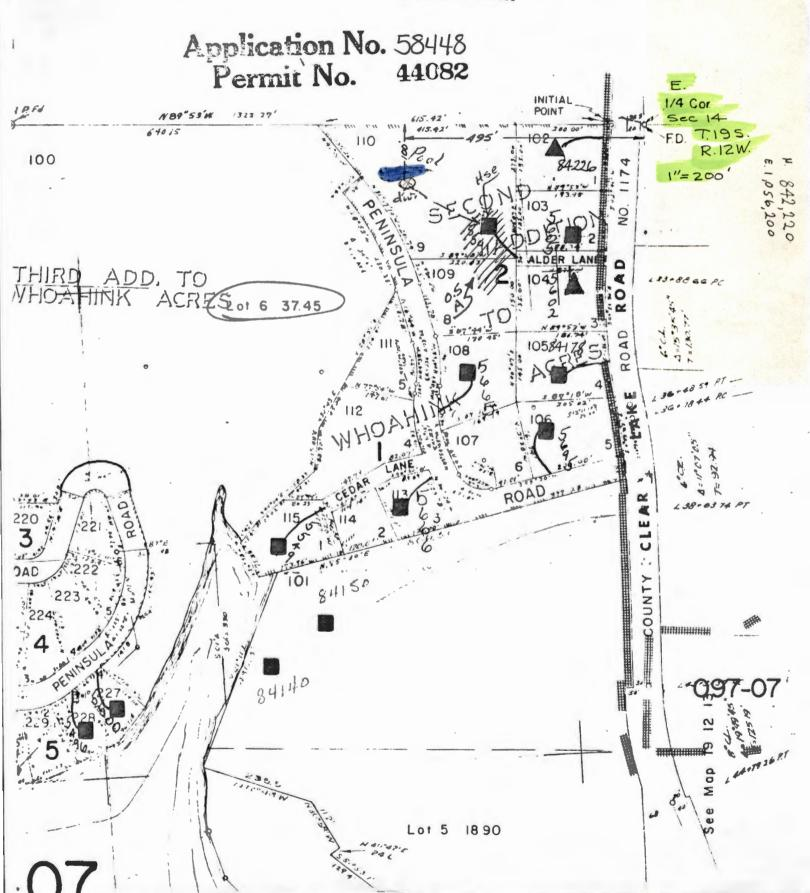
R,12W.W.M.

## RECEIVED

19 12 14 4 8 INDEX

MAR 2 3 1979

WATER RESOURCES DEPT. SALEM, OREGON



Water Resources Dept attn: Vestal Jarmes 1 Keed your letter of 4/26/9 and am enclosing the 500 as requested. Iguess the recording fee must have gone uf from that shown in the earlier material we reid from your deft. Thanks for the Cooperation Jack S. Stalker 5591 alder fane Florence, Or 97439

May 17, 1979

Jack L. Stalker 5591 Alder Lane Florence, OR 97439

58448



# Water Resources Department MILL CREEK OFFICE PARK

555 13th STREET N.E., SALEM, OREGON 97310

PHONE 378-3066 58448

May 4, 1979

Jack L. Stalker 5591 Alder Lane Florence, Oregon 97439

Dear Mr. Stalker:

Thank you for the additional permit recording fee in the amount of \$5.00. Our receipt No. 10645 is enclosed.

Your application numbered 58448 is now in satisfactory form and will be considered further for the issuance of a permit in thirty to sixty days.

Sincerely,

Vestal R. Garner Water Rights Engineer

VRG:slm Enclosure





## Water Resources Department MILL CREEK OFFICE PARK

555 13th STREET N.E., SALEM, OREGON 97310

PHONE 378-3066

58448

April 26, 1979

Jack E. Stalker 5591 Alder Lane Florence, OR 97439

Dear Mr. Stalker:

Your application for a permit to use 0.01 cubic foot of water per second from a spring pool (unnamed stream) for the domestic use for one family including the irrigation of a lawn and garden has been filed and numbered 58448. We have also received a map, legal description, and fee of \$30.00.

The required fees for your application include a \$20.00 examination fee and a \$15.00 permit recording fee. Therefore, an additional \$5.00 is required to complete the fees.

Upon receipt of the required fee, your application will be satisfactory and will be considered for approval by issuance of a permit.

Sincerely,

VESTAL GARNER Water Rights Engineer

VG: tld

enc: Receipt No. 9851