STATE OF OREGON

WATER RESOURCES DEPARTMENT

Kerenaen

NOV 1 5 1994

NOTICE OF EXEMPT RESERVOIR

WATER RESOURCES DEPT. SALEM, OREGON

This notice is submitted pursuant to ORS 537.141, which provides that a water right is not needed for certain ponds/reservoirs which are located off-channel, store less than 9.2 acre-feet of water with a dam less than 10 feet in height, and were in existence before January 1, 1993,

Lando	wner: <u>GARY + Audrey Sander</u> Gary & Audrey Sander Gary & Audrey Sander Corvallis, OR 97333
Autho	orized Agent: (if applicable)
Addre	ess: 24274 Neuman Rd
Co	rvallis OK. 97333 929-5838 zy State Zip Telephone No.
Cit	ty State Zip Telephone No.
I/WE	SUBMIT NOTICE OF THE FOLLOWING RESERVOIR(S):
reser same	Multiple reservoirs may be included in a single notification, provided the voirs are within the same ownership, on contiguous property and within the drainage basin. For items 1-6 below, attach extra sheets for additional voir descriptions.
1.	The reservoir is located in Section 2 , Township 135, Range $6W$, in $Ben TownCounty. (Enclose a US Geological Survey topographical map or$
	a tax lot map showing the location of the reservoir(s).
	Copies of portions of the maps are acceptable, provided information on the copy verifies the correct legal description.)
2.	source of water:
3.	Maximum height of the dam: 10'
4.	Maximum water depth in the reservoir: $8'$ (Some years $4'-6'$)
5.	Maximum storage capacity of reservoir: 1/5 Acre surface arew.
6.	Size, description and location of any outlet pipe:
	Several outlet pipes at 8'
	ENERGY 1211 Dents to been been
7.	Enclose evidence that the reservoir(s) existed before January 1, 1993, such as one or more of the following:
	7.1 A dated aerial photograph which shows the immediate area above, below and surrounding the reservoir(s);
	7.2 An affidavit signed by the landowner or other knowledgeable person;
	7.3 A dated map prepared by a local, state or federal agency showing the location of the reservoir; or

7.4 Construction receipts or other forms of documentation.

BELEVED

Declaration by Owner/Authorized Agent:

Each of the reservoirs described herein stores less than 9.2 acre feet of water with a dam less than 10 feet in height, is located off-channel, does not divert water directly from a natural stream, lake or channel and is outside the riparian area.

I/We believe the reservoir(s) qualifies under ORS 537.141 and OAR 690-11-041 for exemption from Oregon's water right filing requirements.

Notice to Owners/Authorized Agent:

Reservoirs that qualify for exemption under ORS 537.141 and OAR 690-11-041 shall be subject to the following conditions:

- 1. The right to store or use water in the reservoir shall not have priority over any water right; and
- 2. The right to store and use water in the reservoir(s) shall be subordinate to all future permitted or certificated water rights.

THE UNDERSIGNED VERIFIES THAT TO THE BEST OF HIS/HER KNOWLEDGE AND BELIEF THE INFORMATION CONTAINED IN THIS NOTICE IS TRUE, CORRECT AND COMPLETE.

ar

Landowner/agent signature:

(Print Name and Title)_

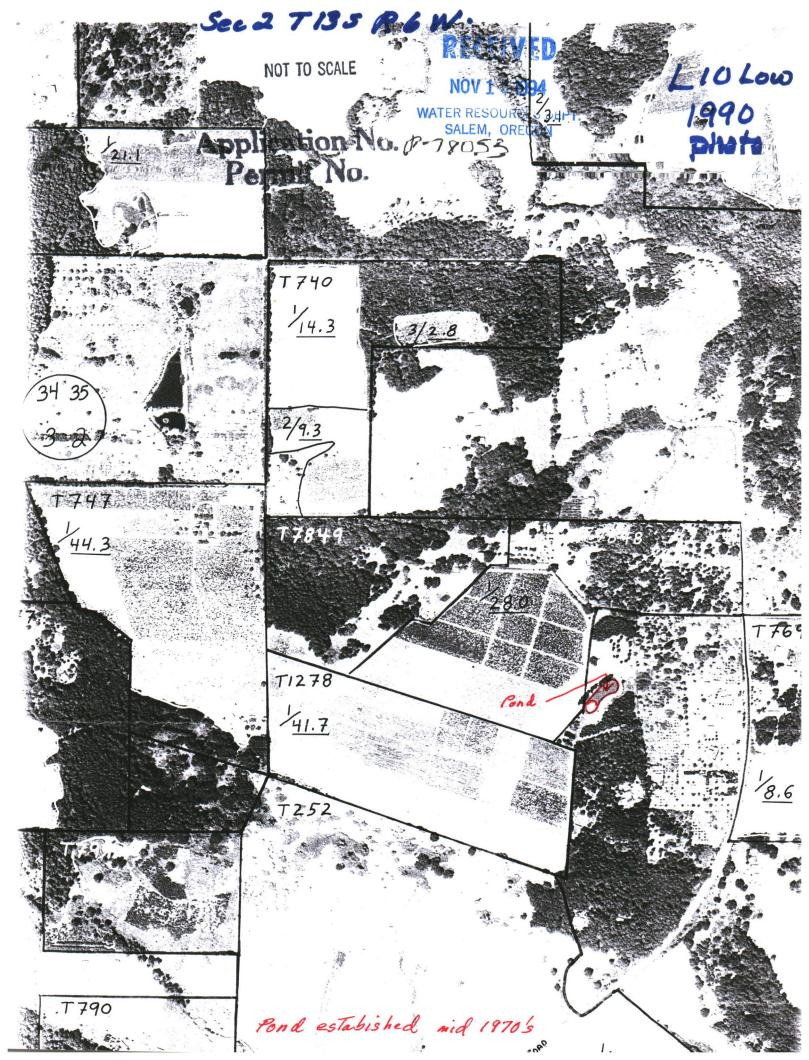
Date:

FOR WATER RESOURCES DEPARTMENT USE ONLY

The foregoing Notice and accompanying data have been examined by authorized staff of the Water Resources Department. Based on review of the information submitted, this Notice is accepted on

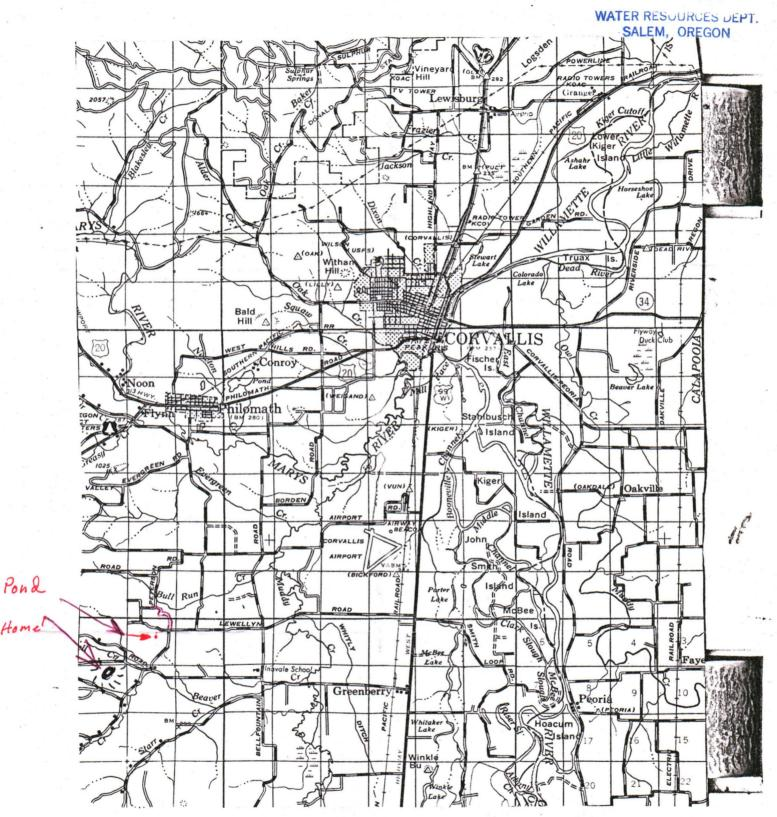
, 1994 and assigned FILE NUMBER_

cc: Watermaster District # _____ To Data Center (date) _____



RECEIVED

NOV 1 5 1994



Application No. 0-78053 Permit No.

WMI6

off channel

February 24, 1995

GARY SANDER SANDER, AUDREY 24274 NEWMAN RD CORVALLIS, OR 97333

REFERENCE: File(s) P-78053

 \checkmark Reservoir qualifies as exempt

Reservoir does not qualify as exempt

Reservoir is off channel Height of Dam Capacity of Reservoir Constructed before 1/1/1993

NO NO

Ι

examined the information included with the file P-78053. My determination is based on review of the information and field visit to the site and/or personal knowledge.

Signature

November 8, 1995



REFERENCE: Notice of Exempt Reservoir (Pond)

Dear. Pond Owner:

The department has now reviewed the exempt reservoir notice that you filed with us. We are pleased to tell you that from examining your notice and the accompanying data, we have determined that your pond(s) qualifies (qualify) as exempt under our administrative rules and you need not apply for a water right for your pond(s). We encourage you to keep this letter with other property records that you keep. The attached sheet includes a file number which corresponds to the file assigned to your notice and any questions about the file should reference that number.

If you have any questions, please contact Chad Brady at 378-8455 x291, or me at 378-8455 x220.

Sincerely,

Dave Jarrett Watermaster, District 16

Enclosure: Copy of accepted notice

cc: OWRD



Commerce Building 158 12th Street NE Salem, OR 97310-0210 (503) 378-3739 FAX (503) 378-8130 June 27, 1995

Oregon

GARY SANDER SANDER, AUDREY 24274 NEWMAN RD CORVALLIS, OR 97333 W A T E R R E S O U R C E S D E P A R T M E N T

REFERENCE: File # P-78053; Notice of Exempt Reservoir (Pond)

Your exempt reservoir notice has been received by the Department and has been assigned the above-referenced file number. We would like to ask you to refer to this number if you should need to contact us about the notice, your pond, or ponds if you have more than one.

To avoid any misunderstanding, we feel it is important to tell you that although we have received and filed your notice, we have not yet determined whether you are exempt from water right requirements. The watermaster responsible for the area in which the pond(s) is (are) located will help us apply the Water Resources Commission's administrative rules to your situation. These rules set the standards that determine which ponds require water rights and which are exempt. We will let you know the results as soon as we are able to complete our review of your pond(s)'s nature.

Since the department must rely initially on the information you submit to us, it is very important that the information be complete and accurate. If inspections show that your pond(s) does (do) not qualify as exempt, you could be asked to drain the pond(s) or submit a water right application or both. If you submit your application after January 1, 1995, it will be processed like any other application, since that is the deadline for filing water rights under the pond amnesty program.

The department will process your information as quickly as possible. However, because water right processing staff members are working hard to reduce a backlog of applications, it may be some weeks before you hear from us.

If you have questions, you may contact your watermaster. The enclosed brochure lists watermaster names, telephone numbers and addresses by county.

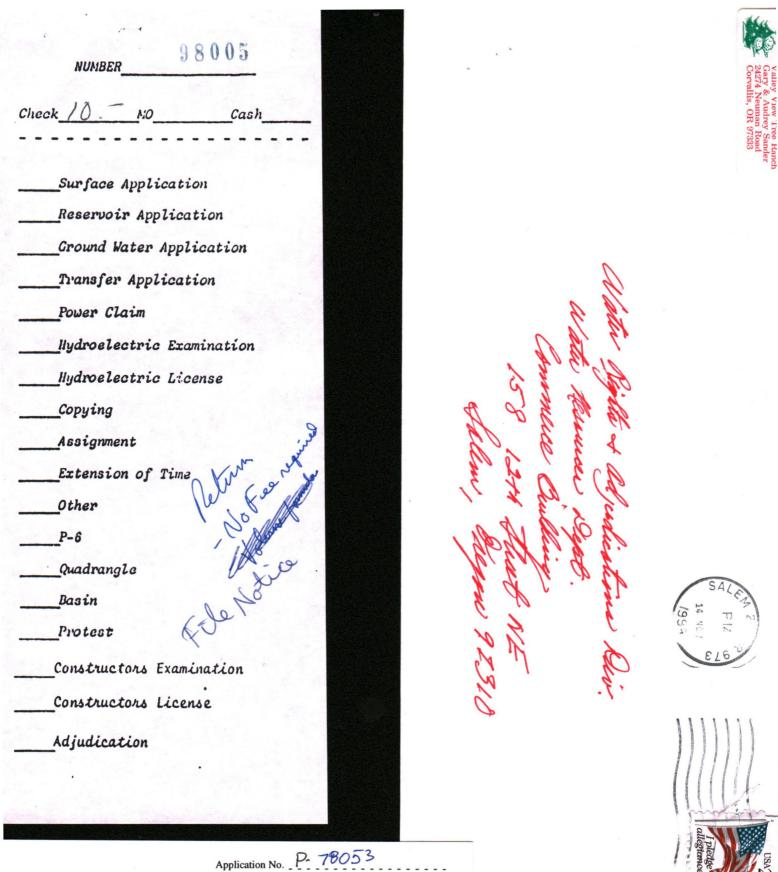
Sincerely,

Ms. Anita M. Mc Loud Water Rights Specialist Water Rights/Adjudication Division

Enclosure: New Water Right Law for Pond Owners Brochure




Commerce Building 158 12th Street NE Salem, OR 97310-0210 (503) 378-3739 FAX (503) 378-8130



ion	No.		P	2	-	7	B	0	5		3
1011	140.	-	•-	-	-	-	-	-	-	-	-

	Permit No.
GARY SANDER	
Name SANDER, AUDREY	
24274 NEWMAN RD	
Address . CORVALLIS, OR	97333
Assigned	
Address	
Completion of construction	
Complete application of water	



PRE-TR APPLICATION PROCESSING OUTLINE Application File # P-78053

•

-

	MINIMUM REQUIREMENTS TO FILE OAR 690-11-020 DATE STAMP
ATE	OAR 690-11-020 DATE STAMP
ALL	Name and mailing address of applicant
	Source of water
	Quantity of water
	Map showing location of POD & POU
	Use of water
	Names and addresses of legal owners
	Signature of applicant
	Oath Application date stamped per money receipt date
ter group of platform of	Land use approved pending
	If reservoir < 5 AF $\$$, if > 5 AF $\$$
	HB 2153/HB 2107 APPLICATION SEE REVERSE
	Route to Data Center (Unless 2153/2107)
	DATA CENTER
	Stream Code
	Entered into WRIS
	SUPPORT SERVICES
	SUPPORT SERVICES
3/22/95	
3/22/95	
alastas	
2/22/95	
2/22/95	PXStamp contents with application numberMail ack letter (provided by Data Center) with receipt to applicant, cc to CWRE and filePXPlace label on file and calender card
2/22/95	PXStamp contents with application numberMail ack letter (provided by Data Center) witreceipt to applicant, cc to CWRE and filePlace label on file and calender cardAPPLICATION SECTION
2/22/95	Image: Stamp contents with application number Mail ack letter (provided by Data Center) with receipt to applicant, cc to CWRE and file Image: Stream Indexed Basin #
2/22/95 2/22/95	Image: Stamp contents with application number Mail ack letter (provided by Data Center) with receipt to applicant, cc to CWRE and file Image: Stream Indexed Basin # Plat Carded and copy made
2/22/95	Image: Stamp contents with application number Mail ack letter (provided by Data Center) with receipt to applicant, cc to CWRE and file Image: Stream Indexed Plat Carded and copy made YES NO If dam is over 10 feet or storage exceeds 9.
2/22/95 2/22/95	Image: Stamp contents with application number Mail ack letter (provided by Data Center) with receipt to applicant, cc to CWRE and file Image: Stream Indexed Plat Carded and copy made YES NO If dam is over 10 feet or storage exceeds 9. AC-FT, route file to Dam Safety Section
2/22/95 2/22/95	Image: Stamp contents with application number Mail ack letter (provided by Data Center) with receipt to applicant, cc to CWRE and file Image: Stream Indexed Plat Carded and copy made YES NO If dam is over 10 feet or storage exceeds 9.
2/22/95	Image: Stamp contents with application number Mail ack letter (provided by Data Center) with receipt to applicant, cc to CWRE and file Image: Stream Indexed Basin # Stream Indexed Basin # Plat Carded and copy made YES NO If dam is over 10 feet or storage exceeds 9. AC-FT, route file to Dam Safety Section
2/22/95 2/22/95	Image: Stamp contents with application number Mail ack letter (provided by Data Center) with receipt to applicant, cc to CWRE and file Image: Stream Indexed Plat Carded and copy made YES NO If dam is over 10 feet or storage exceeds 9. AC-FT, route file to Dam Safety Section
2/22/95 2/21/95	Image: Stamp contents with application number Mail ack letter (provided by Data Center) with receipt to applicant, cc to CWRE and file Image: Stream Indexed Basin # Stream Indexed Basin # Plat Carded and copy made YES NO If dam is over 10 feet or storage exceeds 9. AC-FT, route file to Dam Safety Section TR Checklist complete YES NO
2/22/95 2/22/95	PX Stamp contents with application number Mail ack letter (provided by Data Center) with receipt to applicant, cc to CWRE and file Place label on file and calender card APPLICATION SECTION Stream Indexed Basin # Plat Carded and copy made YES NO If dam is over 10 feet or storage exceeds 9. AC-FT, route file to Dam Safety Section TR CASEWORKER
2/22/95 2/21/95	PX Stamp contents with application number Mail ack letter (provided by Data Center) with receipt to applicant, cc to CWRE and file Place label on file and calender card APPLICATION SECTION Stream Indexed Basin # Plat Carded and copy made YES NO If dam is over 10 feet or storage exceeds 9. AC-FT, route file to Dam Safety Section TR CASEWORKER Within Irrigation District District Notified
<u>2/22/95</u>	Image: Stamp contents with application number Mail ack letter (provided by Data Center) with receipt to applicant, cc to CWRE and file Place label on file and calender card APPLICATION SECTION Stream Indexed Basin # Plat Carded and copy made YES NO If dam is over 10 feet or storage exceeds 9. AC-FT, route file to Dam Safety Section TR CASEWORKER Within Irrigation District District Notified District excerpt received
<u>3/22/95</u> 2/22/95	Image: Stamp contents with application number Mail ack letter (provided by Data Center) with receipt to applicant, cc to CWRE and file Image: Stream Indexed Basin # Plat Carded and copy made YES NO If dam is over 10 feet or storage exceeds 9. AC-FT, route file to Dam Safety Section TR CASEWORKER Image: Strict Notified District Notified District excerpt received Image: TR Mailed DATE Public Interest Checklist complete
	Image: Stamp contents with application number Mail ack letter (provided by Data Center) with receipt to applicant, cc to CWRE and file Image: Place label on file and calender card APPLICATION SECTION Stream Indexed Basin # Plat Carded and copy made YES NO If dam is over 10 feet or storage exceeds 9. AC-FT, route file to Dam Safety Section TR CASEWORKER Within Irrigation District District Notified District excerpt received TR Mailed DATE Public Interest Checklist complete

MINIMUM APPLICATION REQUIREMENTS TO FILE:

ato

HB 2153 - existing, small, EXEMPT ponds

11-15-95

NOTICE OF EXEMPT RESERVOIR form (or letter 2-15-95 if prior to April 8, 1994).

(date & initials)

Appropriate map (see item 1 on form).

Evidence that reservoir existed before January 1, 1993 (one or more of the following: dated aerial photo, NOTARIZED affidavit, dated map from agency, construction receipts or other documentation).

Items 2, 3, 4, 5, and 6 are completed. Signature (and title, if applicable)

HB 2153 - non-exempt existing ponds (large, on-channel)

Complete Minimum Requirements to File on reverse, except before routing to Data Center, change priority date to 1/1/1993. Also, confirm the following:

Receipt of evidence that reservoir existed before January 1, 1993 (one or more of the following: dated aerial photo, NOTARIZED affidavit, dated map from agency, construction receipts or other documentation)

HB 2107 wetland, stream restoration and storm water management

Complete Minimum Requirements to File on reverse EXCEPT DO NOT ROUTE TO DATA CENTER, BUT DO ROUTE TO CAROL. Also confirm the following:

Name/address of adjacent property owner within 1/4 mile Map with scale not less than 2 in.=1 mi. CWRE map if > 10 feet dam or > 9.2 AF Description of proposed use Condition addressed Resulting benefits Public notices (circle) #1 #2

(21072153\cklist.519)