Application for a Permit to Use

Surface Water



Oregon Water Resources Department 725 Summer Street NE, Suite A Salem, Oregon 97301-1266 503-986-0900 www.oregon.gov/OWRD

NAME NICOLAAS HUTTEMA			PHONE (HM)	
PHONE (WK) CELL 541.760.9463		FAX		
ADDRESS 1429 UPPER RIVER RD				
CITY	STATE	ZIP	E-MAIL *	
GOLD HILL	OR	97525	NIC@LEWISPOWEREC	QUIP.COM
rganization				
NAME			PHONE	FAX
ADDRESS				CELL
СПУ	STATE	ZIP	E-MAIL *	
gent - The agent is authorized to re	epresent the an	plicant in all n	natters relating to this a	pplication.
AGENT / BUSINESS NAME			PHONE	FAX
RICK PARSONS / PARSONSWATER C	CONSULTING LL		541.499.0257	
ADDRESS				CELL
1619 MINEAR ROAD	-,			303.667.5067
MEDFORD	STATE	97501	E-MAIL * RICK.PARSONS@PARS	
electronically. (Paper copies of t	the proposed a	and final ord		
electronically. (Paper copies of to my signature below I confirm I am asking to use water spetial Evaluation of this application I cannot legally use water until The Department encourages proposed diversion. Accepta If I begin construction prior I is I receive a permit, I must receive a permit I must receive a permit I must receive a must be computed in the water use must be computed in the Department issued.	that I understand the proposed at that I understand the water Restance of this applicants the continuous and the waste water use is not accorpatible with locales a permit, I market that is a permit that	and final order and: ribed in this a on information esources Depa o wait for a per ication does n of a permit, I a . rding to the teal comprehens	pplication. In provided in the application approvided in the application approvided in the application in the application in the issued before the guarantee appropriate assume all risks associations of the permit, the sive land use plans.	ation. The beginning construction of any will be issued. The with my actions. The permit can be cancelled.
electronically. (Paper copies of to my signature below I confirm I am asking to use water spetaluation of this application I cannot legally use water until The Department encourages proposed diversion. Accepta If I begin construction prior I I for I receive a permit, I must receive I for I development of the water The water use must be comp	that I understand the proposed at that I understand the control of the based of the control of t	and final order and: ribed in this a on information esources Depa o wait for a per ication does n of a permit, I a . rding to the te al comprehens ay have to sto	pplication. In provided in the application artment issues a permit remit to be issued before to guarantee a permit reassume all risks associated assume the permit, the sive land use plans. In pusing water to allow services and services are the permit of	be mailed.) ation. be beginning construction of anywill be issued. and with my actions. permit can be cancelled. senior water right holders to
electronically. (Paper copies of to my signature below I confirm I am asking to use water speed Evaluation of this application I cannot legally use water under the Department encourages proposed diversion. Accepta If I begin construction prior If I receive a permit, I must receive a permit of the water The water use must be completed by the Department issued receive water to which they	that I understand the proposed at that I understand the water Restand to the issuance and the waste water use is not accordatible with local estand the water use is not accordatible with local estand the water use is not accordatible with local estand the water use is not accordatible with local estand the water use is not accordatible with local estand the water use is not accordatible with local estand the water use is not accordation.	and final order and: ribed in this a on information esources Depa o wait for a per ication does n of a permit, I a rding to the te al comprehens ay have to sto	pplication. In provided in the application artment issues a permit termit to be issued before to guarantee a permit to assume all risks associated arms of the permit, the sive land use plans. In pusing water to allow secation is true and according to the permit of the	be mailed.) ation. be beginning construction of anywill be issued. bed with my actions. permit can be cancelled. benior water right holders to
electronically. (Paper copies of to my signature below I confirm I am asking to use water speed Evaluation of this application I cannot legally use water under the Department encourages proposed diversion. Accepta If I begin construction prior If I receive a permit, I must receive a permit of the water The water use must be completed by the Department issued receive water to which they	that I understand the proposed at that I understand the water Research and applicants to the issuance not waste water use is not accordatible with local estand the water are entitled.	and final order and: ribed in this a on information asources Depa o wait for a per ication does n of a permit, I is rding to the te al comprehens ay have to sto In this appli	pplication. In provided in the application artment issues a permit termit to be issued before to guarantee a permit to assume all risks associated arms of the permit, the sive land use plans. In pusing water to allow secation is true and according to the permit of the	be mailed.) ation. be beginning construction of anywill be issued. bed with my actions. permit can be cancelled. benior water right holders to
Evaluation of this application I cannot legally use water up The Department encourages proposed diversion. Accepta If I begin construction prior of the legal permit, I must receive a permit, I must receive a must be completed in the legal permit is supported by the legal permit i	that I understand the proposed at that I understand the control of	and final order and: ribed in this a on information esources Depa o wait for a per ication does n of a permit, I a rding to the te al comprehens ay have to sto In this applie Harrich Ha	pplication. In provided in the application of the application of guarantee a permit to be issued before the guarantee a permit to assume all risks associated assume all risks associated assume to allow some of the permit, the point guarantee plans. It is pushed to allow some of the permit of the permit, the point guarantee and according to the permit of the permi	ation. The beginning construction of any will be issued. The with my actions. The permit can be cancelled. The senior water right holders to the curate 14-1-24

Salem. OR

MAY 0 9 2024

SECTION 2: PROPERTY OWNERSHIP

Please indicate if you own all the lands associated with the project from which the water is to be diverted, conveyed, and used.				
YES, there are no encumbrances. YES, the land is encumbered by easements, rights of v	way, roads or other encumbrances.			
 NO, I have a recorded easement or written authorization permitting access. NO, I do not currently have written authorization or easement permitting access. NO, written authorization or an easement is not necessary, because the only affected lands I do not own are state-owned submersible lands, and this application is for irrigation and/or domestic use only (ORS 274.040). NO, because water is to be diverted, conveyed, and/or used only on federal lands. 				
Affected Landowners: List the names and mailing addresses of all owners of any lands that are not owned by the applicant and that are crossed by the proposed ditch, canal or other work, even if the applicant has obtained written authorization or an easement from the owner. (<i>Attach additional sheets if necessary</i>).				
Legal Description: You must provide the legal description of: 1. The property from which the water is to be diverted, 2. Any property crossed by the proposed ditch, canal or other work, and 3. Any property on which the water is to be used as depicted on the map. SEE ATTACHED DEED				
SECTION 3: SOURCE OF WATER				
A. Proposed Source of Water				
Provide the commonly used name of the water body from stream or lake it flows into (if unnamed, say so), and the l				
Source 1: LOST CREEK LAKE	Tributary to: ROGUE RIVER			
TRSQQ of POD: SECTION 26 T33S R1E				

If any source listed above is stored water that is authorized under a water right permit, certificate, or decree, attach a copy of the document or list the document number (for decrees, list the volume, page and/or decree name).

R-8141

Source 2: ROGUE RIVER

TRSQQ of POD: NW SE SECTION 10 T36S R3W

Received by OWRD

MAY 0 9 2024

Salem, OR

Tributary to: PACIFIC OCEAN

Received by OWRD

	,
B. Applications to Use Stored Water	MAY 0 9 2024
Do you, or will you, own the reservoir(s) described in Section 3A above?	Salem, OR
Yes. No. (Enclose a copy of your written notification to the operator file this application, which should have been mailed or delivered to the should have	
If <i>all</i> sources listed in Section 3A are stored water, the Department will review y expedited process provided in ORS 537.147, unless you check the box below. Pl for more information.	
By checking this box, you are requesting that the Department process your process outlined in ORS 537.150 and 537.153, rather than the expedited process, you must enclose the following the standard process, you must enclose the following the standard process.	ocess provided by ORS 537.147.
 A copy of a signed non-expired contract or other agreement with the you) to impound the volume of water you propose to use in this ap 	
A copy of your written agreement with the party (if any) delivering you.	the water from the reservoir to
SECTION 4: SENSITIVE, THREATENED OR ENDANGERED FISH SPECIES PL	JBLIC INTEREST
INFORMATION	
IN CRIMINATION	
This information must be provided for your application to be accepted as comp Department will determine whether the proposed use will impair or be detrime regard to sensitive, threatened or endangered fish species.	
To answer the following questions, use the map provided in Attachment 3 or whether the proposed point of diversion (POD) is located in an area where th Columbia, and/or the Statewide public interest rules apply.	
For more detailed information, click on the following link and enter the T,R,S, click on "Submit" to retrieve a report that will show which section, if any, of t https://apps.wrd.state.or.us/apps/misc/lkp trsqq features/	_
If you need help to determine in which area the proposed POD is located, ple desk at (503) 986-0900.	ase call the customer service
Upper Columbia - OAR 690-033-0115 thru -0130	

Yes No If yes, you are notified that the Water Resources Department will consult with numerous federal, state, local and tribal governmental entities so it may determine whether the proposed use is consistent with the "Columbia"

River Basin Fish and Wildlife Program" adopted by the Northwest Power Planning Council in 1994 for the protection and recovery of listed fish species. The application may be denied, heavily conditioned, or if appropriate, mitigation for impacts may be needed to obtain approval for the proposed use.

Surface Water — Page 3

Is the POD located in an area where the Upper Columbia Rules apply?

If yes,

- I understand that the proposed use does <u>not</u> involve appropriation of direct streamflow during the time period April 15 to September 30, <u>except as provided in OAR 690-033-0140</u>.
- I understand that I will install, operate and maintain a fish screen and fish passage as listed in ORS
 498.301 through 498.346, and 509.580 through 509.910, to the specifications and extent required by
 Oregon Department of Fish and Wildlife, prior to diversion of water under any permit issued pursuant to
 this application.
- I understand that the Oregon Department of Environmental Quality will review my application to determine if the proposed use complies with existing state and federal water quality standards.
- I understand that I will install and maintain water use measurement and recording devices as required by the Water Resources Department, and comply with recording and reporting permit condition requirements.

Lower Columbia - OAR 690-033-0220 thru -0230 Is the POD located in an area where the Lower Columbia rules apply?		
☐ Yes XNo		
If yes, you are notified that that the Water Resources Department will determine the Columbia River Basin Fish and Wildlife Program, and regional restoration proposed use is detrimental to the protection or recovery of a threatened or end whether the use can be conditioned or mitigated to avoid the detriment.	ograms applicable to threatened ppropriate, whether the	
If a permit is issued, it will likely contain conditions to ensure the water use complies with existing state and federal water quality standards; and water use measurement, recording and reporting required by the Water Resources Department. The application may be denied, or if appropriate, mitigation for impacts may be needed to obtain approval of the proposed use.		
If yes, provide the following information (the information must be provided wit considered complete).	th the application to be	
Yes No The proposed use is for more than one cubic foot per second (40 the requirements of OAR 690, Division 86 (Water Management and Conservation)		
If yes , provide a description of the measures to be taken to assure reasouse:	onably efficient water	
Statewide - OAR 690-033-0330 thru -0340 Is the POD located in an area where the Statewide rules apply?	Received by OWRD MAY 0 9 2024	
X Yes □ No	Salem, OR	

If yes, the Water Resources Department will determine whether the proposed use will occur in an area where endangered, threatened or sensitive fish species are located. If so, the Water Resources Department, Department of Fish and Wildlife, Department of Environmental Quality, and the Department of Agriculture will recommend conditions required to achieve "no loss of essential habitat of threatened and endangered (T&E) fish species," or "no net loss of essential habitat of sensitive (S) fish species." If conditions cannot be identified that meet the standards of no loss of essential T & E fish habitat or no net loss of essential S fish habitat, the agencies will recommend denial of the application unless they conclude that the proposed use would not harm the species.

	Surface Water — Page 4
For Department Use: App. Number	Rev. 07/21

SECTION 5: WATER USE

Provide the amount of water you propose to use from each source, for each use, in cubic feet-per-second (cfs) or gallons-per-minute (gpm). If the proposed use is from storage, provide the amount in acre-feet (af):

(1 cfs equals 448.8 gpm. 1 acre-foot equals 325,851 gallons or 43,560 cubic feet)

SOURCE	USE	PERIOD OF USE	AMOUNT
ROGUE RIVER	IRRIGATION	APR 1 – OCT 31	20 cfs gpm af
			cfs gpm af
			cfs gpm af
			cfs gpm af

Please indicate the number of	primary, supple	emental and/or nu	rsery acres to be irrigated.
-------------------------------	-----------------	-------------------	------------------------------

Primary: 6.39 Acres

Supplemental: 0 Acres

Nursery Use: 0 Acres

If supplemental acres are listed, provide the Permit or Certificate number of the underlying primary water

right(s): N/A

Indicate the maximum total number of acre-feet you expect to use in an irrigation season: 16

- If the use is municipal or quasi-municipal, attach Form M
- If the use is domestic, indicate the number of households:
- If the use is mining, describe what is being mined and the method(s) of extraction:

SECTION 6: WATER MANAGEMENT

۸	Diversion and Conveyance	
A.	What equipment will you use to pump water from your source?	Received by OWRD
	what equipment will you use to pump water from your source:	MAY 0 9 2024
	Pump (give horsepower and type): 1 HP CENTRIFUGAL Other means (describe):	MINT OF EDET
	Other means (describe):	Salem, OR
	Provide a description of the proposed means of diversion, construction, and	operation of the diversion

works and conveyance of water.

SCREENED INTAKE TO 2" CONVEYANCE TO HIGH PRESSURE SPRINKLER SYSTEM

B. Application Method

For Department Use: App. Number:

What equipment and method of application will be used? (e.g., drip, wheel line, high-pressure sprinkler) HIGH PRESSURE SPRINKLER

C. Conservation

Please describe why the amount of water requested is needed and measures you propose to: prevent waste; measure the amount of water diverted; prevent damage to public uses of affected surface waters.

SPRINKLER SYSTEM WILL BE TIMED TO MAXIMIZE USE AND MINIMIZE WASTE

Surface water	— Page 5
	Rev 07/21

SECTION 7: RESOURCE PROTECTION

In granting permission to use water from a stream or lake, the state encourages, and in some instances requires
careful control of activities that may affect the waterway or streamside area. See instruction guide for a list of
possible permit requirements from other agencies. Please indicate any of the practices you plan to undertake to
protect water resources:

X	Diversion will be screened per ODFW specifications in ORS 498.301 through 498.346 to prevent uptake of
	fish and other aquatic life.
	Describe planned actions: SCREENED INTAKE WILL BE APPROVED BY ODFW

Excavation or clearing of banks will be kept to a minimum to protect riparian or streamside areas.

Note: If disturbed area is more than one acre, applicant should contact the Department of Environmental Quality to determine if a 1200C permit is required.

Describe planned actions and additional permits required for project implementation: SOIL DISTURBANCE WILL BE MINIMIZED DURING PUMP INTAKE PLACEMENT

- Operating equipment in a water body will be managed and timed to prevent damage to aquatic life.

 Describe planned actions and additional permits required for project implementation: PUMP INTAKE WILL BE PLACED SO AS TO MINIMIZE DISRUPTION OF RIVERINE HABITAT
- Water quality will be protected by preventing erosion and run-off of waste or chemical products.

 Describe planned actions: SOIL DISTURBANCE WILL BE MINIMIZED DURING PUMP INTAKE PLACEMENT; NO CHEMICALS OR WASTE WILL BE INVOLVED WITH CONSTRUCTION.
- List other federal and state permits or contracts to be obtained, if a water right permit is granted. LOST CREEK LAKE CONTRACT WITH USBR

SECTION 8: PROJECT SCHEDULE

Received by OWRD

- a) Date construction will begin: UPON RECEIPT OF PERMIT
- b) Date construction will be completed: WITHIN 5 YEARS OF PERMIT ISSUANCE
- c) Date beneficial water use will begin: UPON COMPLETION OF CONSTRUCTION

MAY 0 9 2024

Salem, OR

SECTION 9: WITHIN A DISTRICT

Check here if the point of diversion or place of use are located within or are served by an irrigation or other
water district.

Irrigation District Name City	Address		
City	State	Zip	

SECTION 10: REMARKS

Use this space to clarify any information you have provided in the application. (Attach additional sheets if necessary).

Surface	Water	_	Page	6
		D .	07/	24

For Department Use: App. Number:

Minimum Requirements Checklist

Minimum Requirements (OAR 690-310-0040, OAR 690-310-0050 & ORS 537.140)


Include this checklist with the application

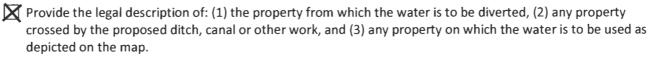
Check that each of the following items is included. The application will be returned if all required items are not included. If you have questions, please call the Water Rights Customer Service Group at (503) 986-0900.

Please submit the original application and signatures to the Water Resources Department. Applicants are encouraged to keep a copy of the completed application.

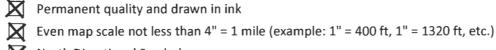
X	SECTION 1:	Applicant Information and Signature	
X	SECTION 2:	Property Ownership	
X	SECTION 3:	Source of Water	
X	SECTION 4:	Sensitive, Threatened or Endangered Fish Species Public Int	erest Information
X	SECTION 5:	Water Use	
\mathbf{X}	SECTION 6:	Water Management	Received by OWRD
\boxtimes	SECTION 7:	Resource Protection	•
X	SECTION 8:	Project Schedule	MAY 0 9 2024
\boxtimes	SECTION 9:	Within a District	
X	SECTION 1: SECTION 2: SECTION 3: SECTION 4: SECTION 5: SECTION 6: SECTION 7: SECTION 8: SECTION 9: SECTION 10:	Remarks	Salem, OR

Include the following additional items:





- Fees Amount enclosed: \$1143
 See the Department's Fee Schedule at www.oregon.gov/owrd or call (503) 986-0900.
- Map that includes the following items:



- North Directional Symbol

 Township, Range, Section, Quarter/Quarter, Tax Lots
- Reference corner on map

 Location of each diversion, by reference to a recognized public land survey corner (distances
- north/south and east/west)
- Indicate the area of use by Quarter/Quarter and tax lot identified clearly.

 Number of acres per Quarter/Quarter and hatching to indicate area of use if for primary irrigation, supplemental irrigation, or nursery
- Location of main canals, ditches, pipelines or flumes (if well is outside of the area of use)

For Department Use: App. Number: ______ Surface Water — Page 7

Received by OWRD

MAY 0 9 2024

Attachment 2: Land Use Information Form

Land Use Salem, OR **Information Form**



☐ Diverted

☐ Diverted

Diverted

Conveyed

Conveyed

Conveyed

Used

Oregon Water Resources Department 725 Summer Street NE, Suite A Salem, Oregon 97301-1266 503-986-0900

www.oregon.gov/OWRD

A	_	-	12	_	_	-	
A	p	p	П	C	a	п	τ

NAME							PHONE (HM)	
NICOLAAS	HUTTEMA	4						
PHONE (W	rk)			CE 54	ււ 1.760.9463		FAX	
ADDRESS								
1429 UPP	ER RIVER	RD						*
CITY				STATE	ZIP	E-MAIL*		
GOLD HILL				OR	97525	NIC@LEWISPOWEREQUIP.COM		
transporte	ude the fo	ollowing in	developed. A	Applicants	for municipal		(taken from its source) ses within irrigation dis requested below.	
Township	Range	Section	% %	Tax Lot#	Plan Designatio Rural Residentia		Water to be:	Proposed Land Use
325	3W	10	NW SE	3300	RT	Diverted	Conveyed	IRR

List all counties and cities where water is proposed to be diverted, conveyed, and/or used or developed:

3300

3300

RT

RT

SW SE

SE SE

JACKSON

R. Description of Proposed Use

3W

3W

10

10

Di Description di Froposea die				
Type of application to be filed with the	Water Resources Dep	artment:		
Permit to Use or Store Water W	ater Right Transfer		ndment or Groundwater Registr	ation Modification
Permit to Use or Store Water W W Limited Water Use License A	location of Conserved Wa	iter Exchange of	Water	
Source of water: Reservoir/Pond	Groundwater	Surface Water (na	ame)	
Estimated quantity of water needed: 1	6.0	cubic feet per sec	cond gallons per minute	X acre-feet
Intended use of water: Irrigation Municipal	☐ Commercial ☐ Quasi-Municipal	Industrial Instream	Domestic for house	sehold(s)
Briefly describe:				
IRRIGATION OF PROPERTY USING WAT	ER RELEASED FROM LO	OST CK LK AND RE-D	IVERTED FROM ROGUE RIVE	R
			47.00	W

Note to applicant: If the Land Use Information Form cannot be completed while you wait, please have a local government representative sign the receipt at the bottom of the next page and include it with the application filed with the Water Resources Department.

IRR

IRR

For Local Government Use Only

The following section must be completed by a planning official from each county and city listed unless the project will be located entirely within the city limits. In that case, only the city planning agency must complete this form. This deals only with the local land use plan. Do not include approval for activities such as building or grading permits.

Land uses to be served by the proposed wat approvals as listed in the table below. (Pleas already been obtained. Record of Action/land have been obtained but all appeal periods	se attach documentation of applicable land use decision and accompanying finding	and use appr ngs are suffic	ovals which have
Type of Land Use Approval Needed (e.g., plan amendments, rezones,	Cite Most Significant, Applicable Plan	Lan	d Use Approval:
conditional-use permits, etc.)	Policies & Ordinance Section References		
		Obtained Denled	☐ Being Pursued ☐ Not Being Pursued
		Obtained Denied	☐ Being Pursued ☐ Not Being Pursued
	Received by	Obtained Denied	☐ Being Pursued ☐ Not Being Pursued
	MAY 0 9 2024 Salem, OR	☐ Obtained ☐ Denied	☐ Being Pursued ☐ Not Being Pursued
	Salem Salem	Obtained Denied	☐ Being Pursued ☐ Not Being Pursued
NAME Francisco Hernar	ade2	TITLE:	anner III
SIGNATURE SIGNATURE SOVERNMENT ENTITY	PHONE: 541.774.690.	DATE:	1.08.2024
ote to local government representative: Ple you sign the receipt, you will have 30 days fr nd Use Information Form or WRD may presu cal comprehensive plans.	om the Water Resources Department's ime the land use associated with the pro	notice date to oposed use o	o return the comple
Receipt fo	r Request for Land Use Informat	ion	
-	Staff annhast.		
ty or County:	Starr contact:		

CPN-303 (02-2023) Bureau of Reclamation DRS 2.2.4.21

Received by OWRD MAY 0 9 2024



CONTRACT DATA SHEET

Salem, OR



1.	Ap	plica	nt Information:							
	A.	Lar	ndowners							
		1)	Name of landowr	ner(s): NICOLAA	S AND DEVON HU	TTEMA				
		2)	Address: 1429 L	JPPER RIVER RC	AD GOLD HILL,	OR 97525				
	4) Do you own all of the land where you propose to divert and make use of water? YES									
	B. Water User Organizations (Such as Irrigation Districts, Ditch/Canal Companies, Water Control Districts, Water User Associati & Cooperatives, Irrigation Improvement Districts, and similar entities organized according to State Law)									
		1)	Name of Organiz	ation:						
		2)								
		3)	Mailing Address	of Organization:						
		4)		ne following inform						
			(a) A description of the	ne area served by the	organization (location, te	otal acreage, # of w	vater users, prominent crops, etc.)			
					fincorporation (if applicated applicated the first find the United States)		ion authorizing the applicant to represent			
2.	So	urce	of Water (name o	f stream, river): L	OST CREEK LAK	E VIA ROGUE	RIVER			
3.	Pro Se	pos ction	ed point of diversion 10 Towns	on: <u>1450</u> feet <u>N</u> ship <u>36S</u>	ORTH and 1470 , Range 3W ,	Ofeet <u>WE</u> Willamette Me	EST of SE corner of ridian.			
4.				vert storage water vert storage water:		ation or file nun	nber with OWRD if you have			
5.					s. [Same as requir nd water permit].	ed by Oregon	Water Resources Department			
6.			currently hold a ri		s for irrigating the p	property describ	ped herein?			
7.	Tot	al qu	antity of water fro	m storage request	ted: 15.975	cre-feet.				
8.	Loc	catio	n of land to be irrig	gated in each 40-a	acre tract:					
To	wns	hip	Range	Section	40-Acre Tract (1/4) (1/4)	No. of Acres	Type of Irrigated Crop Please note that Cannabis is not an authorized crop Under Reclamation's Contracting Program. See PEC P16			
6S			3W	10	NW SE	0.25	PASTURE			
6S			3W	10	SW SE	2.69	PASTURE			
6S			3W	10	SE SE	3.45	PASTURE			
						6.39				
Tot	al nu	umb	er of Acres:							



		~
9.	What is the present use of the land identified above? [farming; idle to have been tilled, walked on, driven on); planted pasture or other	
	FALLOW CULTIVATED LAND	
		Received by OWRD
10.	Is the land identified above currently being irrigated? If yes, what is the source? (natural flows, wells, etc.)	MAY 0 9 2024
	NO	Salem, OR
44		
11.	Diversion must be screened to prevent uptake of fish and other aqu State/Federal fish standards:	latic life. Describe plan(s) to comply with
	ODFW-APPROVED FISH SCREEN WILL BE USED	
12.	Telephone number where you can be reached during the day: 541	.760.9463
Si	gn and Date:	
٥,	J	

E-mail completed form and associated information to: jkelley@usbr.gov Any questions, please contact Joy Kelley at (986) 999-8984

Please send contract administration fee directly to: CPN Regional Office, Attn: CPN-6323, 1150 N. Curtis Road, Boise, ID 83706

Before returning the completed Contract Data Sheet to the address provided above, please check that you have done the following:

- ANSWERED ALL QUESTIONS COMPLETELY
- ATTACHED AND IDENTIFIED ADDITIONAL SHEET(S) AS NECESSARY
- ATTACHED THE REQUIRED MAP
- SUBMIT PAYMENT FOR THE APPROPRIATE CONTRACT ADMINISTRATION FEE 1., MAKE CHECK PAYABLE TO THE U.S. BUREAU OF RECLAMATION

¹ The minimum contract administration fee for most applications is \$100. However, from time to time this fee may be revised to cover the costs of the United States. We recommend you contact this office to verify the current minimum contract administration fee. In the event that the costs to the United States of evaluating the application are in excess of the minimum contract administration fee, an estimate of the reimbursable costs for which advance payment is required will be provided to the applicant.

Jackson County Official Records 2022-021915

07/11/2022 10:21:43 AM

Stn=16 MORGANSS \$15.00 \$10.00 \$11.00 \$11.00 \$60.00

\$107.00

I, Christine Walker, County Clerk for Jackson County, Oregon, certify that the instrument identified herein was recorded in the Clerk

Christine Walker - County Clerk

AFTER RECORDING RETURN TO:

Gleaves Swearingen 975 Oak Street, Suite 800 Eugene, Oregon 97401 Attn: Michael T. Faulconer

Grantor:

Sean Gibney 61735 Cougar Trail Bend, OR 97701

Received by OWRD

MAY 0 9 2024

Grantee:

Nicolaas and Devon Huttema 1429 Upper River Rd. Gold Hill, OR 97525

Salem, OR

First American Title 3963426803

OREGON STATUTORY WARRANTY DEED

SEAN GIBNEY, Grantor, conveys and warrants to NICOLAAS HERMAN HUTTEMA AND DEVON LEIGH HUTTEMA, as tenants by the entirety. Countee, the real property more particularly described on Exhibit A attached hereto succept to and excepting: covenants, easements, reservations and restrictions of record.

The true consideration for this conveyance is \$1,100,000 00.

Until a change is requested, all tax statements are to be sent to the following address:

Nicolaa and Devon Huttema 1429 Coper River Rd. Gold Hill, OR 97525

Tax Account Number: 363W100003300

BEFORE SIGNING OR ACCEPTING THIS INSTRUMENT, THE PERSON TRANSFERRING FEE TITLE SHOULD INQUIRE ABOUT THE PERSON'S RIGHTS, IF ANY, UNDER ORS 195.300, 195.301 AND 195.305 TO 195.336 AND SECTIONS 5 TO 11, CHAPTER 424, OREGON LAWS 2007, SECTIONS 2 TO 9 AND 17, CHAPTER 855, OREGON LAWS 2009, AND SECTIONS 2 TO 7, CHAPTER 8, OREGON LAWS 2010. THIS INSTRUMENT DOES NOT ALLOW USE OF THE PROPERTY DESCRIBED IN THIS INSTRUMENT IN VIOLATION OF APPLICABLE LAND USE LAWS AND REGULATIONS. BEFORE SIGNING OR ACCEPTING THIS INSTRUMENT, THE PERSON ACQUIRING FEE TITLE TO THE PROPERTY SHOULD CHECK WITH THE APPROPRIATE CITY OR COUNTY PLANNING DEPARTMENT TO VERIFY THAT THE UNIT OF LAND BEING TRANSFERRED IS A LAWFULLY ESTABLISHED LOT OR PARCEL, AS DEFINED IN ORS 92.010 OR 215.010, TO VERIFY THE APPROVED USES OF THE LOT OR PARCEL, TO DETERMINE ANY LIMITS ON LAWSUITS AGAINST FARMING OR FOREST

PRACTICES, AS DEFINED IN ORS 30.930, AND TO INQUIRE ABOUT THE RIGHTS OF NEIGHBORING PROPERTY OWNERS, IF ANY, UNDER ORS 195.300, 195.301 AND 195.305 TO 195.336 AND SECTIONS 5 TO 11, CHAPTER 424, OREGON LAWS 2007, SECTIONS 2 TO 9 AND 17, CHAPTER 855, OREGON LAWS 2009, AND SECTIONS 2 TO 7, CHAPTER 8, **OREGON LAWS 2010.**

Dated: July 8, 2022

Received by OWRD

MAY 0 9 2024

Salem, OR

GRANTOR

Sean Gibney

STATE OF OREGON

County of lack

OFFICIAL STAMP

NOTARY PUBLIC-OREGON COMMISSION NO. 103427
NY COMMISSION EXPIRES RIGIS 9, 2024

The foregoing instrument was acknowledged before me this July 2, 2022 by Sean Gibney

Notary Public for Oregon

My Commission Expires

LEGAL DESCRIPTION: Real property in the County of Jackson, State of Oregon, described as follows:

BEGINNING AT A 3/4 INCH IRON PIPE MARKING THE NORTHWEST CORNER OF THE SOUTHEAST QUARTER OF THE SOUTHEAST QUARTER OF SECTION 10 IN TOWNSHIP 36 SOUTH, RANGE 3 WEST OF THE WILLAMETTE MERIDIAN IN JACKSON COUNTY, OREGON. SAID CORNER BEING THE NORTHEAST CORNER OF GOVERNMENT LOT 2 AND THE NORTHWEST CORNER OF INSTRUMENT NO. 97-00591 OF THE OFFICIAL RECORDS OF JACKSON COUNTY, OREGON; THENCE SOUTH 40° 07' 23" EAST, 560.00 FEET TO A 5/8 INCH DIAMETER IRON PIN; THENCE CONTINUE SOUTH 40° 07' 23" EAST, 94.11 FEET, THENCE SOUTH 45° 03' 31" WEST ALONG THE SOUTHERLY BOUNDARY OF INSTRUMENT NO. 97-00591 OF SAID RECORDS, 600.00 FEET TO A POINT ON THE EAST LINE OF GOVERNMENT LOT 2, SAID POINT BEING NORTH 0° 11' 45" EAST, A DISTANCE OF 394.94 FEET FROM A 3/4 INCH IRON PIPE MARKING THE SOUTHEAST CORNER OF SAID LOT; THENCE NORTH 0° 11' 45" EAST, ALONG THE EAST LINE OF SAID LOT, 313.86 FEET; THENCE ALONG THE NORTHEASTERLY LINE OF TRACT DESCRIBED IN INSTRUMENT NO. 96-23602 OF THE OFFICIAL RECORDS OF JACKSON COUNTY, OREGON, NORTH 49° 22' 15" WEST (NORTH 49° 34' WEST, RECORD), 670.00 FEET TO THE CENTER OF ROGUE RIVER; THENCE NORTHEASTERLY ALONG CHANNEL OF SAID RIVER, 502.68 FEET, MORE OR LESS; THENCE SOUTH 40° 07' 23" EAST, 181.03 FEET, MORE OR LESS, TO THE POINT OF BEGINNING. EXCEPTING THEREFROM THAT PORTION CONVEYED TO THE COUNTY OF JACKSON BY DEED RECORDED SEPTEMBER 8, 1964, IN VOLUME 573 PAGE 248 OF THE DEED RECORDS OF JACKSON COUNTY, OREGON. ALSO EXCEPTING THEREFROM ANY PORTION THEREOF LYING WITHIN THE CENTRAL OREGON AND PACIFIC RAILROAD RIGHT OF WAY, AS DISCLOSED BY SURVEY NO. 16354, FILED IN THE JACKSON COUNTY SURVEYOR'S OFFICE.

MAY 0 9 2024

Salem, OR

Re: E-2 application

ParsonsWater < rick.parsons@parsonswater.com >

Wed 4/24/2024 9:58 AM

To:Nic Huttema <Nic@lewispowerequip.com> Cc:Devon Huttema <devon@lewispowerequip.com>

It's up to you - pay the \$610 now or later, after approval.

It won't happen but, just so you know, if the application is denied then the \$610 portion is refundable.

Rick

ParsonsWater Consulting LLC parsonswater.com 541.499.0257 303.667.5067

On Apr 24, 2024, at 9:44 AM, Nic Huttema < Nic@lewispowerequip.com> wrote:

Hi Rick,

Do I send the full amount?

Nic Huttema Lewis Power Equipment P 541 471 7827 F 541 471 0959 Lewispowerequip.com

From: REECE Nick A * WRD

Sent: Wednesday, April 24, 2024 9:02 AM
To: Rick Parsons; WRD DL customerservice

Cc: Nic Huttema; Devon Huttema Subject: RE: E-2 application

Hello,

OWRD has received and accepted the Surface Water e-application for <u>Irrigation</u>. The temporary application number is: <u>NR-16</u>

Please print this email and include a copy of it when mailing in the payment. The fees due for this application are: \$1266.00 (If opting to include recording fee: \$1876)

A copy of the fee calculator is included for your reference:

Received MAY 0 9 2026

Received by OWRD

MAY 0 9 2024

Salem, OR

OWRD

Base Application Fee		\$610 00
the feet of Stored Water to be diverted		\$656 00
	Subtotal	\$1 266 00
Permit Recording Fee		\$610.00
the Permit Recording Fee is not required when the application is submitted but, must be paid tofore a permit will be issued, it is fully refundable if a permit is not issued. If the recording fee is not paid prior to issuance of the Final Order, permit issuance will be delayed.	Recalculate	
Estimated cost of Permit Application		\$1,876 00

Thank you,

Nick Reece

Public Service Representative 4

725 Summer Street NE. Suite A, Salem, OR 97301 | Phone: 503-986-0810



Integrity | Service | Technical Excellence | Teamwork | Forward-Looking

From: Rick Parsons < rick.parsons@parsonswater.com>

Sent: Tuesday, April 23, 2024 1:07 PM

To: WRD_DL_customerservice <WRD_DL_customerservice@water.oregon.gov>

Cc: Nic Huttema <Nic@lewispowerequip.com>; Devon Huttema <devon@lewispowerequip.com>

Subject: E-2 application

Please see attached secondary irrigation water right application using water from Lost Creek Lake.

Thank you, Rick Parsons

ParsonsWater Consulting LLC
http://parsonswater.com
rick.parsons@parsonswater.com
541.499.0257 303.667.5067 (mobile)

Base Application Fee		\$610 00
Acre feet of Stored Water to be diverted	16	\$656 00
	Subtotal	\$1 266 00
Permit Recording Fee		\$610 00
"I'me Permit Recording Fee is not required when the application is submitted but, must be paid before a permit. If be issued if its fully refundable if a permit is not issued. If the recording fee is not paid prior to issuance of the Final Order permit issuance in be detayed.	Recalculate	
Estimated cost of Permit Application		\$1 876 00



Received MAY 0 9 2024