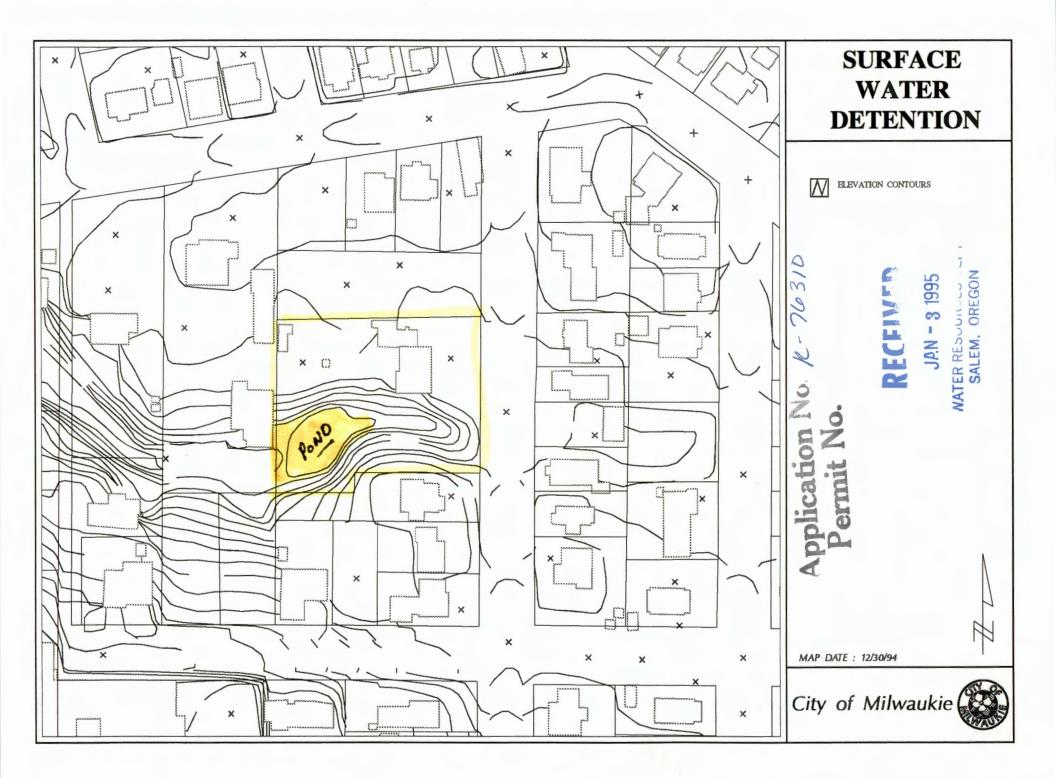
R-76310

FILE#: R 76310 JOSEPH D POLANSKY POLANSKY, MARY A 11123 SE 30TH AVE MILWAUKIE, OR 97222	Permit N	No. <u>R-763/0</u> No. <u>70265</u>] Date <u>]-3-9</u> ;		Receipt No. 34262
	Stream Inde	x, Page No				
	_				FEES REFUNDE	D
Date filed	-			Date	Amount	ClicckyNo.
PriorityAction suspended until		To Whom	ASSIGNMENTS	Address	Volum	e Page
Return to applicant						
Date of approval						
CONSTRUCTION			REMARKS			
Date for beginning			*			
Date for completion						
Extended to						
Date for application of water						
Extended to	_					
	-					
PROSECUTION OF WORK Form "A" filed						
Form "B" filed						
Form "C" filed						
FINAL PROOF						
Blank mailed						
Proof received						
Date Certificate issued						



.

HB-2153 Application No. RECE JAN - 3 1995 State of Oregon NATER RESOURCES SEPT. WATER RESOURCES DEPARTMENT Application for a Permit to Construct a Reservoir OREGON Polansk Applicant(s) Please print or type - 4 Mailing Address: _____2 Milwai Davtime Phon I (We) make application for a permit to construct _____ UnnAmeD. _____ reservoir and store the following described waters of the State of Oregon: 1. SOURCE OF WATER for the proposed use: Spring Creek a tributary of Willametes If not in channel of a stream, state how it is to be filled: 2. **THE DAM:** The maximum height of the structure will be _____ feet above stream bed or ground surface at the centerline. The dam will be (check one)_____earthfill, _____concrete, _____flashboard, _____other. If "other" give description: Give the location, description, and dimensions of the outlet conduit: ______ W DODA Amen SIM ena NOTE: All dams across natural stream channels must be provided with an outlet conduit, minimum diameter of 8", or be of such capacity and location as to pass the normal flow of the stream at any time. 3. THE USE(s) of the impounded water will be: Wildlife urtian rightion as described andera IA m attac Use Water

- 4. THE AMOUNT OF WATER to be stored is: ______acre-feet. The area submerged by the reservoir, when filled, will be ______acres, and the maximum depth of water will be ______feet.
- 5. SPILLWAY DESCRIPTION (location and dimensions). State whether over or around the

dam dam. wall Dart the on S the mension 0000 0 Δ portimor Ω mo board

6. **PROJECT SCHEDULE:** (List month and year) Proposed date construction work will begin Proposed date construction work will be completed Proposed date water use will be completed

NOTE: Prior to issuance of a permit, it will be necessary to submit a map prepared by a Certified Water Right Examiner (CWRE) and a complete legal description of the property on which the water is to be used. The legal description may be copied from your deed, title insurance policy, or land sales contract.

7. a) In the event any deficiencies are noted involving the <u>application map</u> enclosed herein, please return the <u>map</u> with instructions for correction to (check one):

Applicant ____ CWRE ____ Other (Identify in REMARKS section)

b) In the event any deficiencies are noted involving the <u>application</u>, please return the <u>application</u> with instructions for correction to (check one):

Applicant CWRE

_____Other (Identify in REMARKS section)

8. Are all lands involved (including the proposed diversion site, place of use, and access for conveying the water) under your ownership? ______. If not, list in the REMARKS section below, or on an attached sheet, the names and mailing addresses of the legal owners of all property involved in the proposed development.

JAN - 3 1995

NATER RESOURCES JEPT. SALEM, OREGON REMARKS:

I/We certify that the information I have provided in this application is an accurate representation of the proposed water use and is true and correct to the best of my knowledge:

Date Signatu 12-3 sol Date Sign

FOR WATER RESOURCES DEPARTMENT USE ONLY

Dear Applicant:

I certify that I have examined the foregoing application, together with the accompanying information, and am returning it to you for:

In order to retain its tentative priority, this application must be returned with the requested corrections or additions on or before:

WITNESS my hand this _____ day of _____, 19___.

Water Resources Director

______, 19____.

By:

This instrument was first received in the office of the Water Resources Director at <u>Salem</u>, Oregon, on the <u>3</u> day of <u>6000</u>, 19<u>25</u>, at <u>5</u> o'clock, <u>A</u> M.

1/1/93

APPLICATION NO: $\frac{R}{763/8}$

A: APPFORM 1/94

Oregon

January 26, 1995

WATER KESOUKCES DEPARTMENT

JOSEPH D POLANSKY POLANSKY, MARY A 11123 SE 30TH AVE MILWAUKIE, OR 97222

REFERENCE: File # R-76310;

We have received your application(s) for a water use permit along with your supporting data, documentation, and fees. A receipt is enclosed here unless you were previously issued one. Your application has been assigned the above referenced file number. Please refer to this number whenever you contact us about your application.

Your application will be considered under House Bill 2153 enacted by the 1993 Oregon Legislature. You may continue the storage of water while a decision is pending on your application.

After an application has been accepted for filing, public notification of the application is made, followed by a mandatory 30-day comment period. Thereafter, applications can be considered for processing as time allows.

At present the Water Resources Department has a backlog of several thousand applications for water use permits which has delayed our application processing time. In general, the Department works through Oregon's 18 river basins on a rotating schedule, processing applications in the order in which they have been received.

The processing of an application does not guarantee that a water right permit will be issued. Each application must undergo specialized analysis called a technical review and a public interest review. Until your application is reviewed, it is not possible to determine whether your particular proposed water use will be recommended for a permit.

Technical Reviews are processed in accordance with Oregon Administrative Rules. The Water Resources Commission is considering the adoption of rules to protect stream flows for fish species. This action is being contemplated in response to current and future Endangered Species Act fish listings, including many runs of salmon, steelhead and resident fish throughout the state.



Commerce Building 158 12th Street NE Salem, OR 97310-0210 (503) 378-3739 FAX (503) 378-8130 The proposed rules, if adopted, could limit the issuance of new water right permits in certain areas of the state. If and when the Commission adopts these rules, new criteria or restrictions may be imposed on water use applications received after:

July 17, 1992, for use of water in the Upper Columbia/Snake Basin (above Bonneville Dam), including the mainstem Columbia and Snake Rivers and the Hood, Deschutes, John Day, Umatilla, Grande Ronde, Powder, Malheur and Owyhee Basins;

April 8, 1994, for use of water in the North Coast, Mid Coast, South Coast, Rogue and Umpqua Basins and the Clackamas Subbasin of the Willamette Basin; and

June 3, 1994, for use of water in all Oregon basins.

When the report on the technical review is completed and sent to you, a 60-day objection period begins during which you, the applicant, or anyone who has expressed an interest in your proposed water use may communicate to us their disagreement with what we have said in our report on your application. After the 60-day objection period, the Department conducts the public interest review and considers any objections which have been made.

After any objections have been considered, there may follow time to allow parties to resolve conflicts over the proposed water use. In addition, a 30-day protest period may be required. Lastly, it may be necessary to schedule a hearing or send the application to the Water Resources Commission for their review.

If your application is recommended for approval and a permit is issued, the use allowed by the permit will be subject to the Basin Program Rules of the Water Resources Commission, instream flow requirements, the demands of prior right holders and other conditions to conform the water use to particular standards.

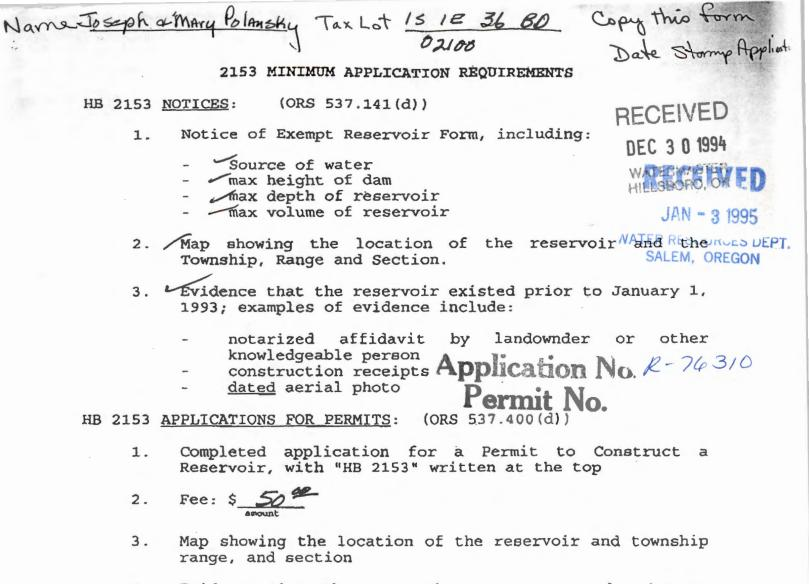
Please contact a Water Rights Research Assistant of the Water Resources Department if you have any questions. You may write to us at 158 12th ST NE, Salem, Oregon 97310 or you may call 378-3739 in Salem or toll free from within the state 1-800-624-3199.

Sincerely,

Congrand

Mr. Cory C. Engel Water Rights Research Assistant Water Rights/Adjudication Division

cc: CWRE



- 4. Evidence that the reservoir was constructed prior to 1993. (see above)
- 5. Land use information form completed by a county planning official (city official if inside city limits)

I <u>DARNELL</u> <u>HEAN</u> <u>Assist</u> <u>Whermal</u> certify that the above listed minimum (name) (title)

information was submitted to me at the District #/8 Watermaster office on 12-30-94.

(date) 12-30-94 signature

Note to applicant: Enclose this form in the mail with your materials. It must be postmarked on or before January 3, 1995. The Water Resources Department assumes no liability for the safe transfer of your materials to our Salem office via U.S. mail service.

Mail to: Applications, O.W.R.D, 158 12th Street NE, Salem OR 97310

I, Anne Marie Smith, state that the pond on tax lot 1S 1E 36 B D 02100 in Clackamas county was constructed prior to the date my parents purchased the property at 11123 SE 30th Avenue in Milwaukie, Oregon. The property was purchased in the early 1970s by Joseph D. and Mary A. Polansky.

Anne Marine Smith

Anne Marie Smith 11117 SE 30th Avenue Milwaukie, Oregon 97222 30 December 1994

RECEIVED

JAN - 3 1995 NATER RESOUNCES SEPT. SALEM, OREGON

Subscribed and sworn to before me this December 30th, 1994

elion R. Whitemb

Notary Public for Oregon

TOT	OFFICIAL SEAL
AMARA	MELISSA R. WHITCOMB
S E Permise a	NOTARY FUELIC - OREGON
	COMMISSION NO. 009551
1030	MY COEMISSION EXPIRES OCT. 5. 1995

Application No. *R*-76310 Permit No.

	2		Planning Official Initia	als:
		Description of Water U	se	
ase fill out this sheet befores complete your land u	the information	e initial this sheet. Do not separ	cal planning offico. It w	ill help local planning
ded, please make a sep			angless	
Applicant Name: Address:	123 SE Iwanke,	and Mary A. Pol 30th Ave.	anseg	RECEIVE
Phone:	03) 654-	-7265		JAN - 3 199
Plea		at you will use the water for. Cheche blanks with key characteristics		NATER RESOURCES
		slaughterhouse):		
		ant, gas station, hotel, service, et		
		arch and development, processing		
Institutional (i.e., schoo				
		acer, etc.):		
Recreation (park, camp				
Fish and Wildlife (pond	hatchery, etc) pond		
Hydropower (dam, rese	rvoir, power ge	enerating or transmitting facilities	:	
]
ndicate sources for the pr below	oposed water	use Indicate the estimated que the use will rec		
Surface Water		Cubic feet pe	second	

X Surta a Water Name sources Spring Creek	Cubic feet per second Gallons per minute.
Treservoir or pond	Application No R-70310
] Ground Water	Permit No.

Vater Resources Department, 3850 Portland Rd. NE, Salem, OR 97310 hone 378 3671

Version 10/8/91

.

-(For Local Use Continued) b) Please provide printed name and written signature. Date: 12/28/9 Phone: 786-70 Name: AMES CRUMIE Title: YANNE Signature: Local governments are invited to express special land use concerns or make recommendations to the Department regarding this proposed use of water below, or on a separate sheet. IVED Additional Comments: JAN - 3 1995 WATER RESOURCES ULPI. SALEM, OREGON : . Application No R - 76 310 Permit No.

PRE-TR APPLICATION PROCESSING OUTLINE

Application File # R-76310

	MINI	MUM REQUIREMENTS TO FILE OAR 690-11-020	DATTE	STAMP
DATE	INITIAL	OAK 090-11-020	DATE	STAMP
		Name and mailing address of applic Source of water Quantity of water Map showing location of POD & POU Use of water Names and addresses of legal owner Signature of applicant Oath Application date stamped per money Land use approved pending If reservoir < 5 AF \$, if > HB 2153/HB 2107 APPLICATION SE	rs receip 5 AF \$	a:
	÷	Route to Data Center (Unless 2153	/2107)	
	DATA	CENTER		
and the second	a same	Stream Code		_
	<u></u>	Entered into WRIS		
		PORT SERVICES		
3/10/95	AN AN	Stamp contents with application m Mail ack letter (provided by Data receipt to applicant, cc to CWRE Place label on file and calender	Center and fi	
	APPI	JICATION SECTION		
	2) * 20. 1 a	Stream Indexed Basin # Plat Carded and copy made If dam is over 10 feet or storage AC-FT, route file to Dam Safety S		
	TRO	CASEWORKER		
		TR Checklist complete Within Irrigation District District Notified District excerpt received	<u>YES</u>	<u>NO</u>
		TR Mailed DATE		
		Public Interest Checklist complet	te	
		Management Codes		

5/94

MINIMUM APPLICATION REQUIREMENTS TO FILE:

HB 2153 - existing, small, EXEMPT ponds

(date & initials) NOTICE OF EXEMPT RESERVOIR form (or letter

Appropriate map (see item 1 on form).

Evidence that reservoir existed before January 1, 1993 (one or more of the following: dated aerial photo, NOTARIZED affidavit, dated map from agency, construction receipts or other documentation).

Items 2, 3, 4, 5, and 6 are completed.

Signature (and title, if applicable)

HB 2153 - non-exempt existing ponds (large, on-channel)

Complete Minimum Requirements to File on reverse, except <u>before</u> <u>routing to Data Center, change priority date to 1/1/1993.</u> Also, confirm the following:

<u>/(D/95</u> <u>C</u> Receipt of evidence that reservoir existed before January 1, 1993 (one or more of the following: dated aerial photo, NOTARIZED affidavit, dated map from agency, construction receipts or other documentation)

HB 2107 - wetland, stream restoration and storm water management

Complete Minimum Requirements to File on reverse EXCEPT DO NOT ROUTE TO DATA CENTER, BUT DO ROUTE TO CAROL. Also confirm the following:

Name/address of adjacent property owner

wichin if i mile	Map with scale not less than 2 in.=1 mi.
	CWRE map if > 10 feet dam or > 9.2 AF
	Description of proposed use
	Condition addressed
	Resulting benefits
	Public notices (circle) #1 #2

(21072153\cklist.519)

within 1/4 mile

Land Use Information Form: Permits, Hydroelectric Licenses, Water Uses in Addition to Classified Uses

This information is needed to determine compatibility with local comprehensive plans as required by ORS 197.180. The Water Resources Department will use this and other information - 3 1995 to evaluate the water use application. DO NOT FILL OUT THIS FORM IF water is to be ER RESOURCES DEP diverted, conveyed, and/or used only on federal lands.

Applicant's Name: Joseph D and Mary A. Polansky Address: 11123 SF 30th Ave City: Milwaukie State: OF ZIP: 97222 Day Phone: 654-7265

Please provide information as requested below for <u>all tax lots</u> on or through which water will be diverted or used. (Attach extra sheets as necessary.) Applicants for municipal use, or irrigation uses within irrigation districts, may substitute existing and proposed service area boundaries for the tax lot information requested below.

		Check All That Apply		
Tax Lot or Local I.D.#	Plan Designation/Zoning (e.g. Rural Residential/RR-5)	Water Diverted	Water Conveyed	Water Use
BIE36BD	WED RES/R-S			X
2000,7100				

Please list all counties and cities within which water is proposed to be diverted, conveyed, and/or used. Clarkamas

The following section must be completed by a planning official from each county and city listed unless your project will be located entirely within city limits. In this case, only the city planning agency must complete this form. Please request extra forms as needed.

For Local Government Use Only

Application No. R-7630

Local planning officials are to complete the remainder of this torm. If it cannot be completed while the applicant waits, sign and detach the receipt as instructed below. You will receive notice when the applicant's water right request is filed with the Water Resources Department (WRD). You will have 30 days from the notice date to return this completed this land use form to WRD. If no land use information is received from you within that period, WRD may presume the land use associated with the proposed water right is compatible with your comprehensive plan.

a) Check the appropriate box below and provide requested information.

Land uses to be served by proposed water uses (including proposed construction) are allowed outright or are not regulated by your comprehensive plan. Cite applicable ordinance section(s):______. Go to section b) on reverse side.

Land uses to be served by proposed water uses (including proposed construction) involve discretionary land use approvals as listed in the table below. <u>Note</u>: Please attach documentation of applicable local land use approvals which have already been obtained. (Record of Action plus any accompanying findings is sufficient.)

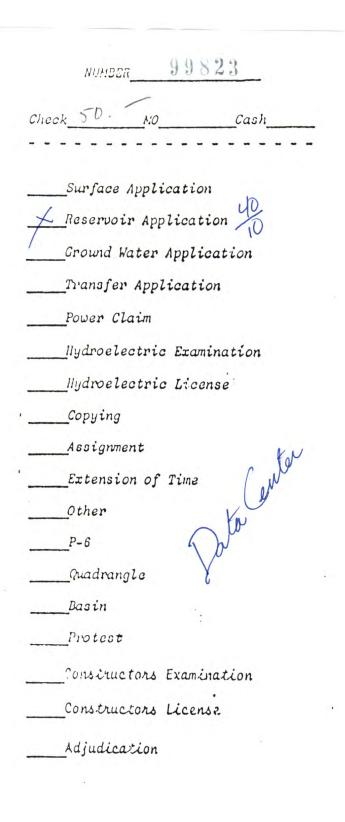
Type of Land Use Approvals Needed	Cite Most Significant,	Please check the box that applies:		
(e.g.: plan amendments, rezones, conditional use permits, etc.)	Applicable Plan Policies & Ordinance Section References	Already Obtained	Already Denled	Being Pursued Satisfactorily
			-	- 6 - 8 - 8 - 8

Receipt for Request for Land Use Information

WRD Applicant Name: dose

This receipt must be signed by a local government representative and returned to the applicant for inclusion in the WRD application IF the local government cannot provide the above requested land use information while the applicant walts.

City or-County: MiluAulerE	
Staff Contact: Jours Counter	Phone: 786-7654
Staff Contact: Junes Creum Key Signature: June	Date of Information Request: 12/28/94
	Version: 6/15/92



ADDRESS	esmith AD	P TO DRESS			
CITY, STATE, ZIP ORDER NUMBER WHEN SHIP R 76370	TERMS HOW SHIP	Y, STATE, ZIP	DATE	3- MAN	95
QUANTITY	DESCRIPTION			PRICE	AMOUN
	HB 21	53		Ø	50.
	D. Fue	hall	l		
BUYER:	The second second				

	Application No. R-76310
JOSEPH D POLANSKY	Permit No.
POLANSKY, MARY A	
11123 SE 30TH AVE	
MILWAUKIE, OR	97222
Assigned	
Beginning construction	
Extended to	

Form 111

FILE#: R	76310
----------	-------

JOSEPH	1 D	POLAN	ISKY	
POLANS	SKY,	MARY	(A	
11123	SE	30TH	AVE	
MILWAUKIE, OR				97222

FILE#: R 76310

JOSEPH D POLANSKY	
POLANSKY, MARY A	
11123 SE 30TH AVE	
MILWAUKIE, OR	97222

FILE#: R 76310

JOSEPH D POLANSKY POLANSKY, MARY A 11123 SE 30TH AVE MILWAUKIE, OR 97222

FILE#: R 76310

JOSEPH D POLANSKY POLANSKY, MARY A 11123 SE 30TH AVE MILWAUKIE, OR 97222

FILE#: R 76310

JOSEPH D POLANSKY POLANSKY, MARY A 11123 SE 30TH AVE MILWAUKIE, OR 97222

FILE#: R 76310

JOSEPH D POLANSKY POLANSKY, MARY A 11123 SE 30TH AVE MILWAUKIE, OR 97222