By Address P.O. Dex 109, Bermist On, OR 97838 Certificate No. 53731 Stream Index, Page No. 7-2D pate filed April 2, 1973 Action suspended until Date To Whom Address Volume Page Return to applicant Date of approval September 7, 1973 CONSTRUCTION Date from Columbia River diverted by means of two Ranney collectors for	send copies of all corresponde		tices to convecticut	General	Life Ins. s	To.		
Name C & B LIVESTOCK COMPANY By Address F.O. Dex 105, Rewriet on, OR 77238 Certificate No. 53731 Construction Date filed April 2, Priority April 2, 1375 Action suspended until Check No. Date for opplicant Date for completion October 1, 1375 Extended to 19-1-77 10-1-77 10-1-82 Date for opplication of water Satabar 7, 1976. Extended to 19-1-77 10-1-78 10-1-82 PROSECUTION OF WORK Form "A" filed Calcar, S. 1474 Form "B" filed Calcar, S. 1474 Form "C" filed Calcar, S	See leller on file re corregord	Applica	ation No. 50239			FEES	PAID	
Address P.0. Max 109. Bernist Dn. OR 77838 Stream Index, Page No. 722 Stream Index Page No. 722 Stream Index, Page No. 722 Stream Index Ind	Name C & B LIVESTOCK COMPANY							
Hermist on, OR 978.38 Stream Index, Page No. 7-20 \$1 Cert Fee FEES REPUNDED Date filed April 2, 1973. Action suspended until Activity Date of approval September 7, 1974. Date for beginning September 7, 1974. Extended to 2-1-77 12-7-19 1-12. Date for application of water Oataber 1, 1975. Extended to 12-1-77 12-7-19 1-12. PROSECUTION OF WORK Form "A" filed October 8, 1974 Form "B" filed October 8, 1974 Form "C" filed October 1, 1985 Blank mailed NOV 14 1985	Ву		53721			· f.d.da.	7.1	221.1.0
Stream Index, Page No. 7-2D Stream Index, Page Index I				Survey 7/85				
\$1 Cert Fee FEES REFUNDED Date filed April 2 1973 Action suspended until Date Amount Check No. Address Volume Page Return to applicant Date of approval September 7, 1973 Date for beginning September 7, 1974 108.0 of a from Columbia River diverted by means of two Ranney collectors for for irrigation of 5399.57 acres. Cert for application of water Pataber 1, 1975 Cert for Return and Lapsay 25. Cert for Return and Lapsa	Hermist on, OR 77838			1 ,	***************************************			
Date filed April 2, 1973 Action suspended until Date Date To Whom Assignments Date To Whom Assignments Date of approval September 7, 1973 CONSTRUCTION Date for beginning September 7, 1974 Date for completion October 1, 1975 Extended to 19-1-77 19-1-79 19-1-32 Date for application of water October 1, 1976 Extended to 19-1-77 19-1-78 19-1-32 PROSECUTION OF WORK Form "A" filed October 2, 14714 Form "B" filed College 2, 14714 Form "B" filed October 3, 14714 Form "B" filed		Stream	I Inuca, I age 110,		***************************************	\$1 Cer	t. Fee	
Action suspended until Action Suspended until Address Date To Whom Address Volume Page Return to applicant Date of approval September 7, 1973 CONSTRUCTION Date for beginning September 7, 1974 Date for completion October 1, 1975 Extended to 19-1-77 10-1-79 [0-1-52] Date for application of water October 1, 1976 Extended to 19-1-77 10-1-72 [0-1-52] PROSECUTION OF WORK Form "A" filed October 8, 1974 Form "B" filed October 8, 1974 Form "B" filed October 8, 1974 Form "C" filed October 8, 1974 FINAL PROOFUL 9 1985 Blank mailed NOV 14 1985	Date filed April 2,				Appelle Appelle			
Return to applicant Date of approval September 7, 1973 CONSTRUCTION Date for beginning September 7, 1974 Date for completion October 1, 1975 Extended to 19-1-77 10-1-79 10-1-2 Date for application of water October 1, 1976 Extended to 10-1-77 10-1-79 10-1-32 PROSECUTION OF WORK Form "A" filed October 8, 1474 Form "B" filed October 8, 1474 Form "B" filed October 8, 1474 Form "C" filed October 1, 1985 Blank mailed NOV 14 1985 Date To Whom Address Volume Page To Whom Address	Priority April 2, 1973				***************************************			***********
Date of approval September 7, 1975 CONSTRUCTION Date for beginning September 7, 1974 Date for completion October 1, 1975 Extended to 10-1-77 10-1-79 10-1-82 Date for application of water October 1, 1976 Extended to 10-1-77 10-1-78 10-1-82 Date for application of water October 1, 1976 Extended to 10-1-77 10-1-78 10-1-82 PROSECUTION OF WORK Form "A" filed October 3, 1474 Form "B" filed October 3, 1474 Form "C" filed October 3, 1474 Form "C" filed October 3, 1474 Final Proof 11 9 1985 Blank mailed NOV 14 1985	Action suspended until	Date		SIGNMENTS	Address		Volume	Page
CONSTRUCTION Date for beginning September 7, 1974 Date for completion October 1, 1975 Extended to 10-1-77 10-1-72 D-1-22 OCT 3 1974 CARD FOR B Date for application of water October 1, 1976 Extended to 10-1-77 10-1-72 D-1-32 Card for BC OCT 1 1 1977 PROSECUTION OF WORK Form "A" filed October 8, 1474 Form "B" filed October 8, 1474 Form "C" filed October 8, 1474 Form "C" filed October 8, 1474 FINAL PROOFUL 9 1985 Blank mailed NOV 14 1985	Return to applicant	*****************		***************************************			**********	
Date for beginning Saptember 7, 1974 Date for completion October 1, 1975 Extended to 10-1-77 10-1-79 [D-1-2] Date for application of water October 1, 1976 Extended to 10-1-77 10-1-79 [D-1-2] Date for application of water October 1, 1976 Extended to 10-1-77 10-1-79 [D-1-2] PROSECUTION OF WORK Form "A" filed October 8, 1974 Form "B" filed October 8, 1974 Form "C" filed October 1, 1985 FINAL PROOF 1 985 Blank mailed NOV 14 1985	Date of approval September 7, 1973	240444700000000000000000000000000000000		***************************************	••••••			***************************************
Date for completion October 1, 1975 Extended to 10-1-77 10-1-79 10-1-82 Date for application of water October 1, 1976 Extended to 10-1-77 10-1-79 10-1-82 PROSECUTION OF WORK Form "A" filled October 8, 1474 Form "B" filled October 8, 1474 Form "C" filled October 9, 1979 FINAL PROOF 11 985 Blank mailed NOV 14 1985	CONSTRUCTION	***************************************				**********		
Extended to 10-1-77 10-1-12 OCT 3 1974 CARD FOR A NOV 1 2 1975 CARD FOR B Extended to 10-1-77 10-7-28 10-1-12 Card for BC OCT 1 1 1977 PROSECUTION OF WORK Form "A" filed October 8, 1874 Form "B" filed October 8, 1874 Form "C" filed October 1, 1985 Blank mailed NOV 1 4 1985	Date for beginning September 7, 1974	108.0 cfs	s from Columbia River diverted	by means of	two Ranney coll	Lector	s for	
Date for application of water October 1, 1976. Extended to 10-1-77 10-1-28 10-1-82 PROSECUTION OF WORK Form "A" filed October 8, 1974 Form "B" filed October 8, 1974 Form "C" filed October 8, 1979 FINAL PROOFUL 9 1985 Blank mailed NOV 14 1985	Date for completion October 1, 1975	COT	074 000			African States	, }***********	******
Date for application of water October 1, 1976. Extended to 10-1-7.7 10-1-82 PROSECUTION OF WORK Form "A" filed October 8, 1974 Form "B" filed October 8, 1974 Form "C" filed October 8, 1974 FINAL PROOF JL 9 1985 Blank mailed NOV 14 1985	Extended to 10-1-1/1 10-1-12			*****************	- delta	······································	*************	*************
PROSECUTION OF WORK Form "A" filed October 8. /474/ Form "B" filed October 8. /474/ Form "C" filed October 8. /474/ Form "C" filed October 8. /474/ Form "C" filed NOV 14 1985		A	A	********************	*****************************	**********		*******************
PROSECUTION OF WORK Form "A" filed October 8, 1974 Form "B" filed October 8, 1979 Form "C" filed October 7, 1979 FINAL PROOF UL 9 1985 Blank mailed NOV 14 1985		Card for BC	OCT 1 1 1977	***********************		******	*************	****************
Form "A" filed October 8, 1974 Form "B" filed October 8, 1970 8-17-78 Form "C" filed October 9, 1970 8-17-79 FINAL PROOF 1 9 1985 Blank mailed NOV 14 1985						(新春·明·芬·敦二 A · · · · · · · · · · · · · · · · · ·	************	. 55 5 5 5 5 5 5 5 5 5 5 5 5 5 5 5 5 5
Form "A" filed October 8, 1974 Form "B" filed October 8, 1970 8-17-78 Form "C" filed October 9, 1970 8-17-79 FINAL PROOF 1 9 1985 Blank mailed NOV 14 1985	PROSECUTION OF WORK	*****************	413	***********		**********		
Form "B" filed		}		*******	***********************			
	Form "B" filed Oct 35 1977 8-17-78			000750200200000000000000000000000000000	******************	**********		
	Form "C" filed Oct 25 1900 8-17-78	***************************************	***************************************		04000000000000000000000000000000000000	***********		,,,,,,,,,,,,,,,,,,,,,,,,,,,,,,,,,,,,,,,
	ENVAL PROOF TO '78			************************		***********	***********	**************
	Plant mailed NOV 1 4 1985 9 1985	*******************	***************************************		***************************************		***********	***************************************
1 1001 1 COCIVER		*************		************		*********	***********	
Date certificate issue FB 1 4 1986	Date certificate issue EB 1 4 1986	**************************************			***************************************	TO 0 B 80 T T C 0 9 4 6 6	***********	55550000000000000000000000000000000000

NOTICE OF BEGINNING OF CONSTRUCTION I, Box of Line the holder of Permit No. 37.88. By the appropriate the public waters of the state of Oregon, began the actual construction of the works described therein on the day of August 19.73 Remarks: Press line Service Inc. Degan by ing 42" fension by the month of men employed, the amount of work completed up to the date of this statement, and any additional information which may tend to show the beginning of work in good faith. Excess of 400,000 to date. IN WITNESS WHEREOF, Phave hereunto set my hand this 2 day of Construction work in good faith. (Signature of Applicant) Fill out, detach and mail to the State Engineer, Salem, Oregon 97310, when construction work is begun.	ghi (e
Form C (690—9-77). IMPORTANT—This form is a notice to the Water Resources Director that permittee is ready to make final proof to the extent to which the water has actually been applied to the intended use under the terms of the permit. Permittee is cautioned had Certificate of Water Right will be issued based on the extent of the quantity and use as determined by the final proof inspection and survey which will be made in response to the filing of this Form C. NOTE. In the case of an irrigation permit, this Form C should not be mailed to the Water Resources Department until all of the land accounts as a constant of the permit at any time, has actually been the proof of the land accounts and mail to the Water Resources Department, Salem, OR 97310, when all of the water has been applied. Application No. NOTICE OF COMPLETE APPLICATION OF WATER TO A BENEFICIAL USE I, C and B Livestock, Inc. , the holder of Permit No. 37108 to appropriate the public waters of the state of Oregon, completely applied the waters to a beneficial use in accordance with the terms of said permit, on the 1st day of August Remarks:	OK
IN WITNESS WHEREOF, I have hereunto set my band this 16th day of August 1978 P.O. Box 109; Hermiston, Oregon 97838 (Signature of Applicant) Application No. NOTICE OF COMPLETION OF CONSTRUCTION I Cand B Livestock, Inc. , the holder of Permit No. 37108 to appropriate the public waters of the state of Oregon, completed the construction of the works described therein on the 1st day of August 1978. Femarks: If the works have less capacity than described in the permit, or you have definitely abandoned part of the proposed development, you should so state in order that our records may not be unnecessarily encumbered.	OK

Form A NOTICE OF BEGINNING OF CONSTRUCTION Application No. 3023.9	•
TES I. C&B Lives fock, Inc , the holder of Permit No. 37/08	4
I,	2
up to the date of this statement, and any additional information which may tend to show the beginning of work in good faith.	
excess of 1,400,000 to date.	
IN WITNESS WHEREOF, I have hereunto set my hand this day of October, 19.79. Sound Applicant TO Box 109, Hermiston, Oregon, (Address)	
Fill out, detach and mail to the State Engineer, Salem, Oregon 97310, when construction work is begun. SP*44006-119	
	Ī
IMPORTANT—This form is a notice to the State Engineer that permittee is ready to make final proof to the extent to che the water has actually been applied to the intended use under the terms of the permit. Permittee is cautioned that tificate of Water Right will be issued based on the extent of the quantity and use as determined by the final proof inspection survey which will be made in response to the filing of this Form C.	4
TE: In the case of an irrigation permit, this Form C should not be mailed to the State Engineer until all of the land described in the permit, which it is intended to irrigate under this permit at any time, has actually been irrigated. Fill out, detach and mail to the State Engineer, Salem, Oregon 97310, when all of the water has been applied. Application No. 50239	
NOTICE OF COMPLETE APPLICATION OF WATER TO A BENEFICIAL USE	
I, C and B Livestock, Inc. , the holder of Permit No. 37108	
appropriate the public waters of the state of Oregon, completely applied the waters to a beneficial use in	(
ordance with the terms of said permit, on the day of	,
Remarks:	
IN WITNESS WHEREOF, I have hereunto set my hand this 22 day of October , 19 77	
P.O. Box 109; Hermiston, Oregon 97838 (Signature of Applicant) (Address)	
Application No.	
NOTICE OF COMPLETION OF CONSTRUCTION	
G, C and B Livestock, Inc. , the holder of Permit No. 37108	
ppropriate the public waters of the state of Oregon, completed the construction of the works described ein on the	٨
Remarks: If the works have less capacity than described in the permit, or you have definitely abandoned part of the proposed development, you	U
so state in order that our records may not be unnecessarily encumbered.	
IN WITNESS WHEREOF, I have hereunto set my hand this 22 day of October , 19.77 P.O. Box 109; Hermiston, Oregon 97838	*
(Signature of Applicant) Fill out, detach and mail to the State Engineer, Salem, Oregon 97310, when construction work is completed.	i-o-

UNDER		12	4	.022	L3	1	1	coo' f	NE			
APPL. 50239 PER. 37108		2.	14			. 1		2/ El~ 50°	26.4			
IN NAME OF	*		1.4				C				1	in .
C & B LIVESTOCK, INC.								32 =	32=		*8	
SURVEYED 5-12 1978, by R. BARWIN 10-12 81 V. CHURCH			>			43817	REZZE W.M	192 1 192 1	12 24	3, 5		SOAD
	2	3 AS 384 WE			2	4	7. SN.	332	368	39-5	a 7 2	ni i
22 11.6 03 08 22					4		,	24-	35 =	32.	301.3	20
32 9			S1262		308	332	300-1	364	38	13/2	49-	312
292 332 372 398)ı ⁶	6		332	38 4	392	322	39.5-	392	6460		32 =
33 = 35 = 35 = 35 = 35 = 35 = 35 = 35 =				327	385	395	228	284		352	32 4	3221
30-11 34-8-1			-	32.5	30=	27.	E SO	372	348	37-	32.5	32 2
6-14-85- Myfor of F.F.'s back to VLC for drafting check - turney does not fit available photos.	32 - 32 - 1	32-	325	355	3.5	142	312	393	32.8	378.	455.7 26.8	32 254
does not fit wailable photos.	32,11	32711	325			372	284	402	348	384	312	3,6



DEPARTMENT OF THE ARMY WALLA WALLA DISTRICT, CORPS OF ENGINEERS

BLDG. 602, CITY-COUNTY AIRPORT WALLA WALLA, WASHINGTON 99362

NPWOP-NF

NPW NO: 071-0YC-1-000200

23 April 1973

PUBLIC NOTICE

PUMPING PLANT and SCREENING STRUCTURE COLUMBIA RIVER

Interested parties are hereby notified that application has been made for a Department of the Army permit under Section 10 of the River and Harbor Act of 1899 to construct a pumping plant, screening structure, and connecting intake pipes. The pumping plant will consist of eight 40-50 horsepower pumps which will lift the water to horizontal revolving weed seed removal screens and into a second reservoir where eight 800-1,000 horsepower highhead turbine pumps will charge a steel penstock leading to the farm land.

The screening structure will be placed approximately 900 feet from the south shoreline of Lake Umatilla (268 Pool) and will consist of an H-pile and precast concrete structure approximately 16 feet square and 30 feet high with a low profile hoist rail. The structure will be fitted with nine 4-feet by 13.5-feet screen panels and three 4-feet by 10.5-feet screen panels. The screening fabric will be 4-1/2 mesh of .080 wire with openings of .142 inches. The velocity one foot in front of the screen will be .176 feet per second and the velocity through the screen will be .43 feet per second.

The intake pipes from the screening structure to the pumping plant will consist of two 42-inch pipes with space provided for a third pipe. An electric cable to supply power to the screening structure will be placed in the intake pipe trench. Excavation of approximately 3,500 cubic yards of river bed material will be required for placement of the intake pipes.

Name of Applicant: C & B Livestock, Inc., P.O. Box 109, Hermiston, Oregon.

Waterway and Location: Lake Umatilla, Columbia River Mile 287.3, Sec. 13, T.5N., R27#., W.M.

Plans: Shown on attached sheets 1 and 2.

NPWOP-NF NPW NO: 071-0YC-1-000200

Additional Information: Additional information concerning the proposed work may be obtained from Mr. Raymond T. Michener, Michener Associates, Inc., P.O. Box 2176, Pasco, WA 99302, telephone 509-547-0631.

<u>Certification</u>: A permit will not be issued until certification as required under Section 401 of the Federal Water Pollution Control Act Amendments of 1972 (PL 92-500), has been received from the State of Oregon Department of Environmental Quality.

Conditions: The applicant proposes and agrees to the following conditions:

- a. All construction debris will be disposed of on land in such a manner that it cannot enter into the waterway.
- b. All piling and lumber treated with creosote or other protective material will be completely dry before use in or near the waterway.
- c. Care will be taken to prevent any petroleum products, chemicals, or other deleterious materials from entering the water.
- d. All areas along the bank disturbed or newly created by the construction activity will be seeded, riprapped or given some other equivalent type of protection against subsequent erosion.
- e. Work in the waterway will be done so as to minimize turbidity increases in the water which tend to degrade water quality and damage acquatic life.
- f. If a bucket dredge of any type, including but not limited to grab or clamshell, dipper, dragline or backhaul bucket is used, all digging passes of the bucket shall be completed without any material once in the bucket, being returned to the wetted area except as approved.
- g. All excavated material will be disposed of on land in such a manner that it cannot enter into the waterway.
- h. Navigation lights and markings as required by the U.S.Coast Guard will be provided and installed.

Protests:

a. Interested parties are requested to submit in writing any comments or objections that they may have to the proposed work.

NPWOP-NF

NPW NO: 071-0YC-1-000200

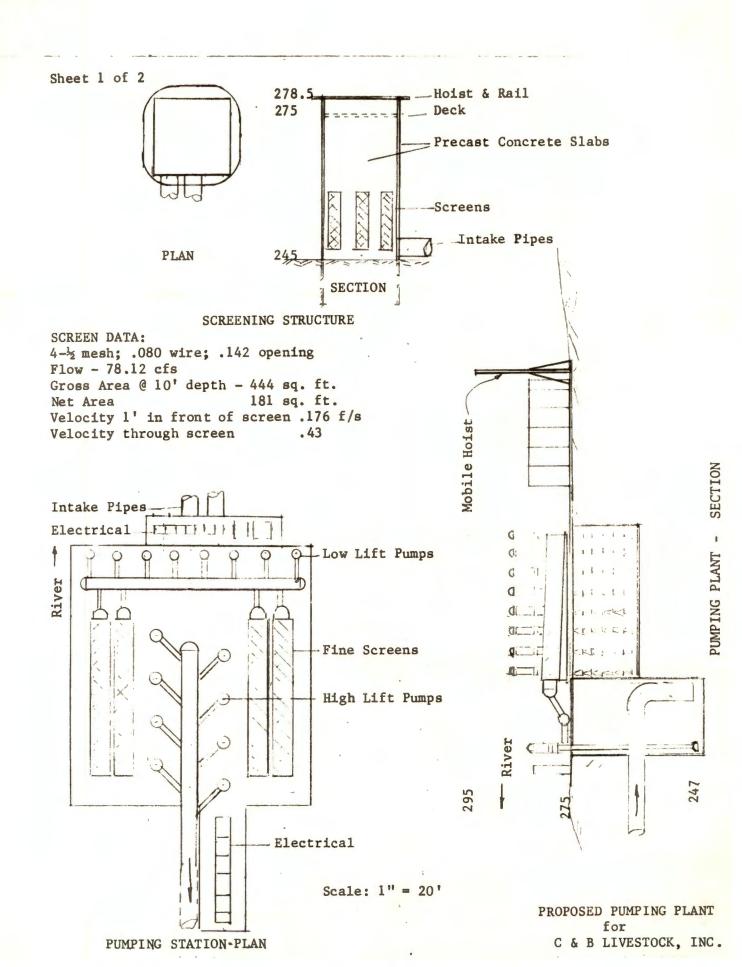
23 April 1973

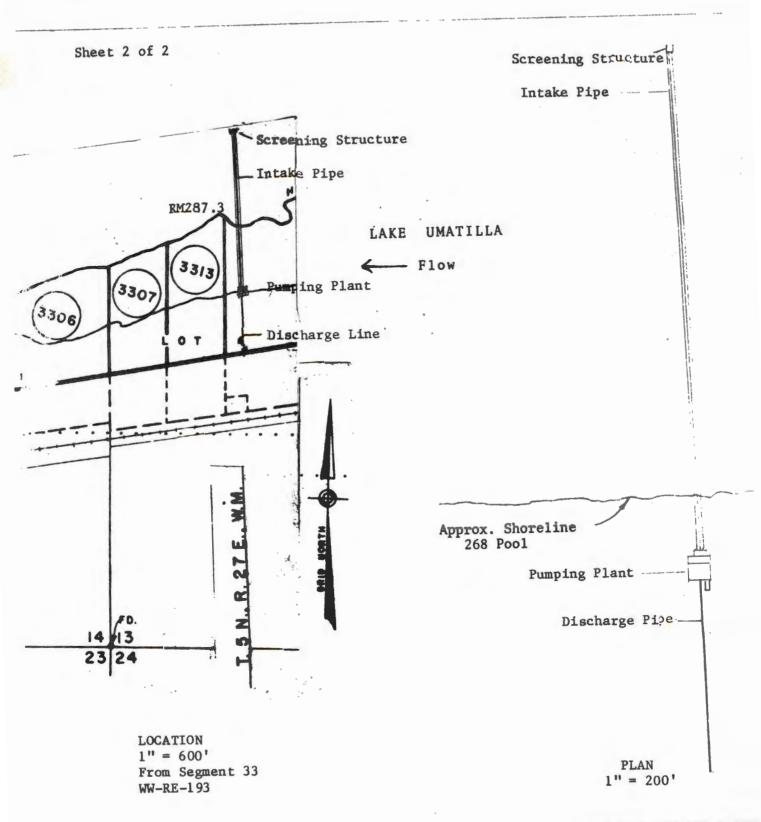
b. The decision as to whether a permit will be issued will be based on an evaluation of the impact of the proposed work on the public interest. Factors affecting the public interest include, but are not limited to, navigation, fish and wildlife, water quality, economics, conservation aesthetics, recreation, water supply, flood damage prevention, ecosystems, and, in general, the needs and welfare of the people.

c. Replies should be mailed to reach this office not later than 22 May 1973.

ROBERT G. KRESS

Acting Chief, Operations Division





PROPOSED PUMPING PLANT for C & B LIVES; TOCK, INC;



DEPARTMENT OF ENVIRONMENTAL QUALITY

TERMINAL SALES BLDG. • 1234 S.W. MORRISON ST. • PORTLAND, OREGON 9720.

Phone: (503) 229-5256

TOM McCALL

Diarmuid F. O'Scannlain

ENVIRONMENTAL QUALITY

B. A. McPHILLIPS Chairman, McMinnville

EDWARD C. HARMS, JR.

STORRS S. WATERMAN

GEORGE A. McMATH

ARNOLD M. COGAN

23 April 1973

PUBLIC NOTICE

The following shall constitute public notice by the State of Oregon that the Department of Environmental Quality, pursuant to the requirements of Section 401 of the Federal Water Pollution Control Act Amendments of 1972, has been requested to certify that there is reasonable assurance that the project described in Corps of Engineers Public Notice No. 071-0YC-1-000200 will not violate applicable water quality standards. Comments regarding possible water quality effects of the proposed project should be sent within 20 days to the Department of Environmental Quality, 1234 S.W. Morrison Street, Portland, Oregon 97205.

STATE OF OREGON

REGEIVED NOV 2 7 1985

PER LIC

COUNTY OF

UMATILLA

WATER RESOURCES DEF SALEM, OREGON

PROOF OF APPROPRIATION OF WATER

C & B LIVESTOCK, INC.

of PO Box 109, Hermiston has applied beneficially the waters of Columbia River

, State of

Oregon 97838.

Pacific Ocean a tributary of irrigation of 2971.3 acres

for the purpose of

37108 and that the use of said waters has been completed under the terms of said under Permit No. permit; that the priority of the right dates from April 2, 1973

that the amount of water for the purposes aforesaid, has been actually beneficially used in the amount of

62.8 cubic feet per second

or its equivalent in case of rotation, measured at the point of diversion from the stream. The point of diversion is located in the Lot 4 (NW 1/4 SW 1/4), Section 13, T5N, R27E, WM; 2270 feet North and 940 feet East from SW Corner, Section 13, T5N, R27E.

The amount of water used for irrigation, together with the amount secured under any other right existing for the same lands, shall be limited to one-fortieth of one cubic foot per second per wre, or its equivalent for each acre irrigated and shall be further limited to a diversion of not to exceed 4 1/2 acre-feet per acre for each acre. acre irrigated during the irrigation season of each year

and shall

conform to such reasonable rotation system as may be ordered by the proper state officer. A description of the place of use under the right, and to which such right is appurtenant, is as follows:

SEE NEXT PAGE

I have read the above and foregoing proof of appropriation of water; I know the contents thereof, and that the facts therein stated are true.

IN WITNESS WHEREOF, I have hereunto set my hand this day of

LITLE

NOV2 1 1985

WATER RESOURCES DEPT SALEM, OREGON

RECEIVE

30.0 acres NE 1/4 NE 1/4 38.7 acres NW 1/4 NE 1/4 39.2 acres SW 1/4 NE 1/4 32.4 acres SE 1/4 NE 1/4 37.0 acres NE 1/4 NW 1/4 32.4 acres NW 1/4 NW 1/4 33.6 acres SW 1/4 NW 1/4 38.4 acres SE 1/4 NW 1/4 38.2 acres NE 1/4 SW 1/4 32.8 acres NW 1/4 SW 1/4 32.4 acres SW 1/4 SW 1/4 30.8 acres SE 1/4 SW 1/4 22.8 acres NE 1/4 SE 1/4 39.5 acres NW 1/4 SE 1/4 27.2 acres SW 1/4 SE 1/4 17.6 acres SE 1/4 SE 1/4 Section 25 14.0 acres NE 1/4 NE 1/4 21.6 acres NW 1/4 NE 1/4 37.6 acres SW 1/4 NE 1/4 39.8 acres SE 1/4 NE 1/4 23.2 acres NE 1/4 NW 1/4 32.8 acres NW 1/4 NW 1/4 29.5 acres SW 1/4 NW 1/4 33.2 acres SE 1/4 NW 1/4 37.4 acres NE 1/4 SW 1/4 33.6 acres NW 1/4 SW 1/4 30.0 acres SW 1/4 SW 1/4 34.8 acres SE 1/4 SW 1/4 35.8 acres NE 1/4 SE 1/4 34.2 acres NW 1/4 SE 1/4 38.0 acres SW 1/4 SE 1/4 35.6 acres SE 1/4 SE 1/4 Section 27 32.8 acres NE 1/4 NE 1/4 38.3 acres NW 1/4 NE 1/4 32.0 acres SW 1/4 NE 1/4 32.8 acres SE 1/4 NE 1/4 37.9 acres NE 1/4 NW 1/4 32.0 acres NW 1/4 NW 1/4 32.0 acres SW 1/4 NW 1/4 32.0 acres SE 1/4 NW 1/4 Section 35 31.2 acres NE 1/4 NE 1/4 28.0 acres NW 1/4 NE 1/4 37.2 acres SW 1/4 NE 1/4 28.4 acres SE 1/4 NE 1/4 31.6 acres NE 1/4 NW 1/4 35.6 acres NW 1/4 NW 1/4 20.0 acres SW 1/4 NW 1/4 17.8 acres SE 1/4 NW 1/4 Section 36 Township 5 North, Range 27 East, WM 30.0 acres NW 1/4 NE 1/4 29.6 acres SW 1/4 NE 1/4 19.6 acres SE 1/4 NE 1/4 32.0 acres NE 1/4 NW 1/4 32.4 acres NW 1/4 NW 1/4 21.4 acres; SW 1/4 NW 1/4 30.7 acres SE 1/4 NW 1/4 39.8 acres WE 1/4 SW 1/4 33.2 acres NW 1/4 SW 1/4 24.8 acres SW 1/4 SW 1/4 35.2 acres SE 1/4 SW 1/4 37.3 acres NE 1/4 SE 1/4 39.5 acres NW 1/4 SE 1/4

36.0 acres SW 1/4 SE 1/4 9.4 acres SE 1/4 SE 1/4 Section 19

```
31.2 acres NW 1/4 NW 1/4
32.8 acres SW 1/4 NW 1/4
32.0 acres NW 1/4 SW 1/4
32.0 acres SW 1/4 SW 1/4
        Section 29
25.2 acres NE 1/4 NE 1/4
31.6 acres NW 1/4 NE 1/4
14.4 acres SW 1/4 NE 1/4
24.2 acres SE 1/4 NE 1/4
38.0 acres NE 1/4 NW 1/4
36.4 acres NW 1/4 NW 1/4
39.5 acres SW 1/4 NW 1/4
39.9 acres SE 1/4 NW 1/4
31.6 acres NE 1/4 SW 1/4
28.4 acres NW 1/4 SW 1/4
37.2 acres SW 1/4 SW 1/4
34.8 acres SE 1/4 SW 1/4
32.4 acres NE 1/4 SE 1/4
35.6 acres NW 1/4 SE 1/4
37.6 acres SW 1/4 SE 1/4
32.4 acres SE 1/4 SE 1/4
        Section 30
26.8 acres NE 1/4 NE 1/4
37.8 acres NW 1/4 NE 1/4
38.4 acres SW 1/4 NE 1/4
31.6 acres SE 1/4 NE 1/4
32.8 acres NE 1/4 NW 1/4
39.3 acres NW 1/4 NW 1/4
40.0 acres SW 1/4 NW 1/4
34.8 acres SE 1/4 NW 1/4
        Section 31
26.4 acres NW 1/4 NW 1/4
```

31.6 acres SW 1/4 NW 1/4
Section 32
Township 5 North, Range 28 East, WM

9. (a) Give			anal where materially changed	l in size, stating miles from
headgate. At head	lgate: width on	top (at water li	ne)	feet; width on bottom
	feet; depth of	water	feet; grade	feet fall per one
thousand feet.				
			gate: width on top (at water l	
			feet; depth of wat	er feet;
grade			na feet. size at intake42!! in.	in size at 840h
			use16in.; differ	
			s grade uniform?yes	
108	. sec. ft.			
10. If pump	s are to be used	, give size and t	ypeEach_well_will_be	fitted with 6-800 H.
1-600	H.P. and 1-2	0.0 H.P. pumps	3	
Give horsep	ower and type	of motor or eng	ine to be usedTheywill	be driven with
electric	motors			
a natural stream o	or stream chann	el, give the dist	her development work is less ance to the nearest point on ed and the ground surface at	each of such channels and
The wells	are to be wi	thin 260! of	the John Day Pool of th	e Columbia River.
The stream	bed is appr	oximately ele	evation 240. The wells a	re at elevation 275
12. Location	n of area to be i	rrigated, or plac	ce of useSee attached	sheets
Township N. or S.	E. or W. of Willamette Meridian	Section	Forty-acre Tract	Number Acres To Be Irrigated
		Y The second		
10 4005	198 B B	er greekering	The said field	
		(If more space reg	uired, attach separate sheet)	
Character o	f soil 10	amy sand		
		pasture	- potatoes - corn - sma	ll_grains



P	ermi	t.	No.	G

APPLICATION FOR A PERMIT

To Appropriate the Ground Waters of the State of Oregon

I,C. & B. Livestock, Inc
of P.O. Box 109 Hermiston , county of Umatilla ,
state ofOregon, do hereby make application for a permit to appropriate the following described ground waters of the state of Oregon, SUBJECT TO EXISTING RIGHTS:
If the applicant is a corporation, give date and place of incorporation
1. Give name of nearest stream to which the well, tunnel or other source of water development is
situated
tributary of
2. The amount of water which the applicant intends to apply to beneficial use is cubic feet per second or gallons per minute.
3. The use to which the water is to be applied isirrigation
4. The well or other source is located
corner of
#1 - N21 0 19 57 E 2469.54 from the S.W. corner Section 13, T5N, R27E, W.M. being within the NW1/4 SW1 4 of Sald Section 13 to section corner) #2 - N34 24 44 E 2977.89 from the S.W. corner Section 13, T5N, R27E, W.M. (If there is more than one well, each must be described. Use separate sheet if necessary)
being within the NEL/4SEL/4 of Sec. 13, Twp. 5N, R. 27E,
W. M., in the county ofUmatilla
5. The main pipeline to be 17,400 miles (Canal or pipe line)
in length, terminating in the SW1/4NW1/4 of Sec. 36 Twp. 5N (Smallest legal subdivision)
R27E, W. M., the proposed location being shown throughout on the accompanying map.
6. The name of the well or other works is Baker #1. Baker #2.
DESCRIPTION OF WORKS
7. If the flow to be utilized is artesian, the works to be used for the control and conservation of the supply when not in use must be described.
8. The development will consist of2 wells (Ranney Collectors) having a
diameter of20! I.D. inches and an estimated depth of32 feet. It is estimated that _32
Seet of the well will require concrete casing casing. Depth to water table is estimated

SP*F291

MUNICIPAL SUPPLY—
13. To supply the city of
in county, having a present population of
and an estimated population ofin 19
ANSWER QUESTIONS 14, 15, 16, 17 AND 18 IN ALL CASES
14. Estimated cost of proposed works, \$2,159,000
15. Construction work will begin on or beforeAugust 1, 1973.
16. Construction work will be completed on or before
17. The water will be completely applied to the proposed use on or beforeJune 1, 1979
18. If the ground water supply is supplemental to an existing water supply, identify any application for permit, permit, certificate or adjudicated right to appropriate water, made or held by the
applicant.
A STATE OF THE STA
(Signature of applicant)
Remarks: This application is to replace a ground water application
made approximately March 25, 1973. It was found impractical from economic
and ecological standpoints to develop with conventional river pumping stations.
Plans, now, are to develop with two "Ranney Collectors", one to be installed
this summer and one in 1974 or 1975.
Enclosed are sketches of the new locations, Please correct our present maps
or return them to us for correction.
or return them to us for correction.
or return them to us for correction.
or return them to us for correction.
or return them to us for correction.
or return them to us for correction.
STATE OF OREGON
STATE OF OREGON
or return them to us for correction.
STATE OF OREGON, County of Marion, ss.
STATE OF OREGON, County of Marion, Ss. This is to certify that I have examined the foregoing application, together with the accompanying
STATE OF OREGON, County of Marion, Ss. This is to certify that I have examined the foregoing application, together with the accompanying
STATE OF OREGON, County of Marion, This is to certify that I have examined the foregoing application, together with the accompanying maps and data, and return the same for
STATE OF OREGON, County of Marion, This is to certify that I have examined the foregoing application, together with the accompanying maps and data, and return the same for
STATE OF OREGON, County of Marion, This is to certify that I have examined the foregoing application, together with the accompanying maps and data, and return the same for
STATE OF OREGON, County of Marion, This is to certify that I have examined the foregoing application, together with the accompanying maps and data, and return the same for In order to retain its priority, this application must be returned to the State Engineer, with corrections on or before
STATE OF OREGON, County of Marion, This is to certify that I have examined the foregoing application, together with the accompanying maps and data, and return the same for In order to retain its priority, this application must be returned to the State Engineer, with corrections on or before

Ву ...

ASSISTANT

STATE OF OREGON,)
County of Marion,	88.

PERMIT

This is to certify that I have examined the foregoing application and do hereby grant the same, SUBJECT TO EXISTING RIGHTS and the following limitations and conditions:

The ri	ght herein granted	is limited to the amou	nt of water	which can be	applied to bene	ficial use	
and shall not exceed cubic feet per second measured at the point of diversion from the well							
or source of	or source of appropriation, or its equivalent in case of rotation with other water users, from						
******************************				*************************	************************		
The us	se to which this wat	er is to be applied is					
***************************************			***************************************		***************************************		
If for i	rrigation, this appro	opriation shall be limit	ed to	o	f one cubic foot p	er second	
or its equiva	lent for each acre ir	rigated and shall be fi	urther limite	ed to a diversi	on of not to exce	ed	
acre feet per	acre for each acre	irrigated during the in	rigation sea	son of each ye	ear;		
***************************************				••••••			
				***************************************		••••••	

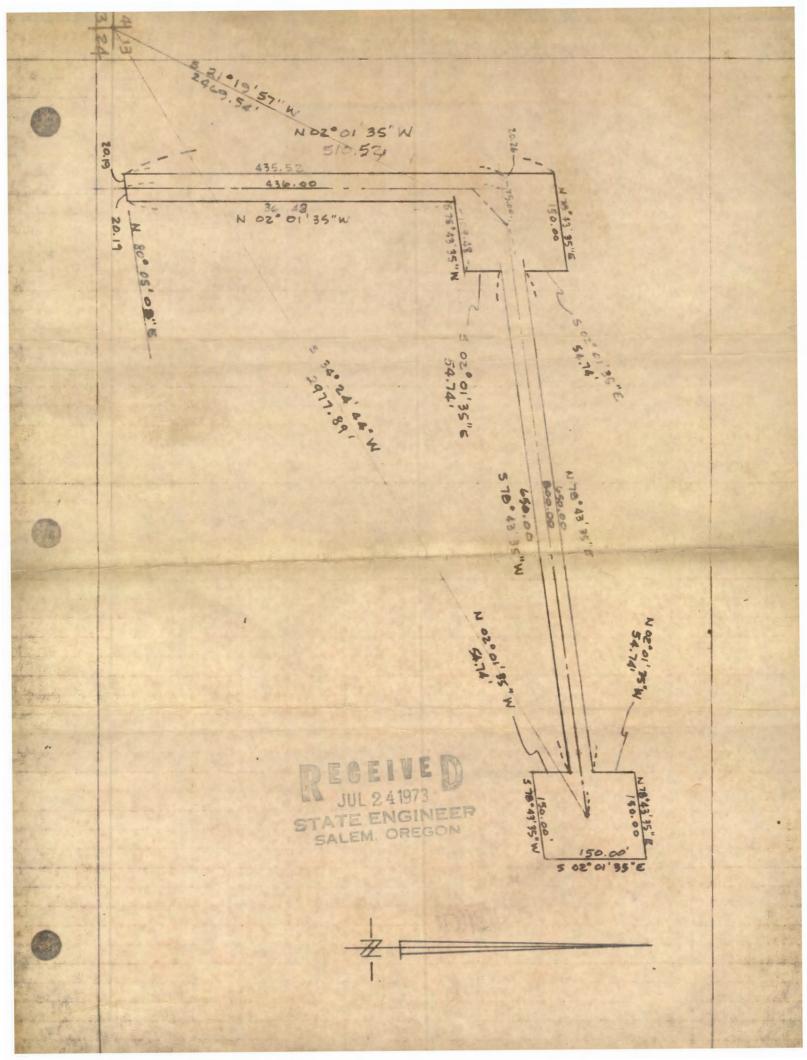
	•••••			*************************	***************************************	***************	
and shall be	subject to such reas	onable rotation system	as may be	ordered by th	e proper state of	ficer.	
The w	ell shall be cased as	s necessary in accorda apping and control va	nce with go	od practice a	nd if the flow is	s artesian	
The w	orks constructed sh	all include an air line er level elevation in t	and pressur	e gauge or an		neasuring	
The pe	ermittee shall instal	l and maintain a weir, the amount of groun	meter, or	other suitabl	e measuring de	vice, and	
shan keep a	complete record of	the amount of ground	a water wit	, vara a vi			
The pr	riority date of this p	permit is					
Actua	l construction work	shall begin on or befo	re			and shall	
thereafter be	e prosecuted with i	reasonable diligence a	nd be comp	leted on or b	efore October 1,	19	
Comp	lete application of th	ne water to the propos	ed use shall	be made on o	r before October	1, 19	
		day of					
					STATE	ENGINEER	
		on,			of	S	
	Q.	l in l	6 6 8 8			GINE	
	E GROU	lem, (Im, M.			6 8 8 8 8 8 8 8 8 8 8 8 8 8 8 8 8 8 8 8	state engine	
	APPROPRIATE THE GROUND WATERS OF THE STATE OF OREGON	at Sa	6 6 6		age	page	
5	PERMIT APPROPRIATE THE WATERS OF THE OF OREGON	was firsingineer	8 8 8 8		To		
Application No. G-Permit No. G-	PERM: PRIATE T RS OF TH OF OREG	ent was te Engin day of	cant:		ook N	Drainage Basin No.	
Application N Permit No. G-	PERS OF	umen itate da	appli		in bo ir Per	Basin	
pplic	APP! WA7	instri f the S	d to	d.	rded	nage	
H H	To	0 0	Returned to applicant:	Approved:	Recorded in book No.	Drain	
	S CHARLES	Thi office on on the	Ret	App	Gre		

RECEIVED JUL 2 31973 STATE ENGINEER SALEM OREGON

	Si	ALEM OREG		
Township	Range	Section	Forty-acre Tract	No. of acres
T5N	R27E	25	NE1/4NE1/4	40
2311	2007 20		NW1/4NE1/4	40
			SW1/4NE1/4	40
			SE1/4NE1/4	40
			NE1/4NW1/4	40
			NW1 /4 NW1 /4	40
			SW1/4NW1/4	40
			SE1/4NWI/4	40
			NE1/4SW1/4	40
			NW1/4SW1/4	40
			SW1/4SW1/4	40
			SE1/4SW1/4	40
			NE1/4SE1/4	40
			NW1/4SE1/4	40
			SW1/4SE1/4	40
			SE1/4SE1/4	40
		27	NE1/4NE1/4	40
			NW1/4NE1/4	40
			SW1/4NE1/4	40
			SE1/4NE1/4	40
			NE1/4NW1/4	40
			NW1/4NW1/4	40
			SW1/4NW1/4	40
			SE1/4NW1/4	40
			NE1/45W1/4	40
			NW1/4SW1/4	40
			SW1/4SW1/4	40
			SE1/4SW1/4	40
			NE1/4SE1/4	40
			NW1 /4SE1 /4	40
			SW1/4SE1/4	40
	1 -	22	SE1/4SE1/4 NE1/4NE1/4	40 40
		33	NW1/4NE1/4	40
			SW1/4NE1/4	40
			SE1/4NE1/4	40
			NE1/4NW1/4	40
			NW1/4NW1/4	40
			SW1/4NW1/4	40
			SE1/4NW1/4	40
			NE14/SW1/4	40
			NW1/4SW1/4	40
			SW1/4SW1/4	40
			SE1/4SW1/4	40
			NE1/4SE1/4	40
			NW1/4SE1/4	40
			SW1/4SE1/4	40
			SE1/4SE1/4	40
		34	NE1/4NE1/4	40
			NW1/4NE1/4	40
			SW1/4NE1/4	40
			SE1/4NE1/4	40
			NE1/4NW1/4	40
			NW1 /4 NW1 /4	40
			SW1 /4 NW1 /4	40
			SE1/4NW1/4	40

T5N	R27E	34	NE1/4SW1/4	40
			NW1/4SW1/4	40
			SW1/4SW1/4	40
			SE1/4SW1/4	40
		35	NE1/4NE1/4	40
			NW1/4NE1/4	40
			SW1/4NE1/4	40
			SE1/4NE1/4	40
			NE1/4NW1/4	40
			NW1/4NW1/4	40
			SW1/4NW1/4	40
			SE1/4NW1/4	40
		26		40
		36	NE1/4NE1/4	
			NW1 /4NE1 /4	40
			SW1/4NE1/4	40
			SE1/4NE1/4	40
			NE1/4NW1/4	40
			NW1 /4NW1 /4	40
			SW1/4NW1/4	40
			SE1/4NW1/4	40
			NE1/4SE1/4	40
			NW1/4SE1/4	40
			SW1/4SE1/4	40
			SE1/4SE1/4	40
T5N	R28E	19	NW1 /4 NE1 /4	40
			SW1/4NE1/4	40
			SE1/4NE1/4	40
			NE1/4NW1/4	40
			NE1/4NW1/4	40
			NW1/4NW1/4	39.87
			SW1/4NW1/4	39.87
			SE1/4NW1/4	40
			NE1/4SW1/4	40
			NW1 /4 SW1 /4	39.79
			SW1/4SW1/4	39.80
			SE1/4SW1/4	40
			NE1/4SE1/4	40
			NW1/4SE1/4	40
			SW1/4SE1/4	40
			SE1/4SE1/4	40
		29	NW1/4NW1/4	40
			SW1/4NW1/4	40
			NW1/4SW1/4	40
			SW1/4SW1/4	40
		30	NE1/4NE1/4	40
		30	NW1/4NE1/4	40
			SW1/4NE1/4	40
			SE1/4NE1/4	40
			NE1/4NW1/4	40
			NW1/4NW1/4	39.82
			SW1/4NW1/4	39.85
			SE1/4 NW1/4	40
			NE1/4SW1/4	40
			NW1 /4SW1 /4	39.80
			SW1 /4 S W1 /4	39.92
			SE1/4SW1/4	40

T5N	R28E	30	NE1/4SE1/4	40
			NW1/4SE1/4	40
			SW1/4SE1/4	40
			SE1/4SE1/4	40
		31	NE1/4NE1/4	40
			NW1 /4 NE1 /4	40
			SW1/4NE1/4	40
			SE1/4NE1/4	40
			NE1/4NW1/4	40
			NW1 /4 NW1 /4	39.94
			SW1/4NW1/4	39.95
			SE1/4NW1/4	40
			NE1/4SW1/4	40
			NW1/4SW1/4	39.97
			SW1/4SW1/4	39.99
			SE1/4SW1/4	40
			NE1/4SE1/4	40
			NW1/4SE1/4	40
			SW1/4SE1/4	40
			SE1/4SE1/4	40
		32	NW1 /4 NW1 /4	40
			SW1/4NW1/4	40
			NW1/4SW1/4	40
			SW1/4SW1/4	40
				5398.57

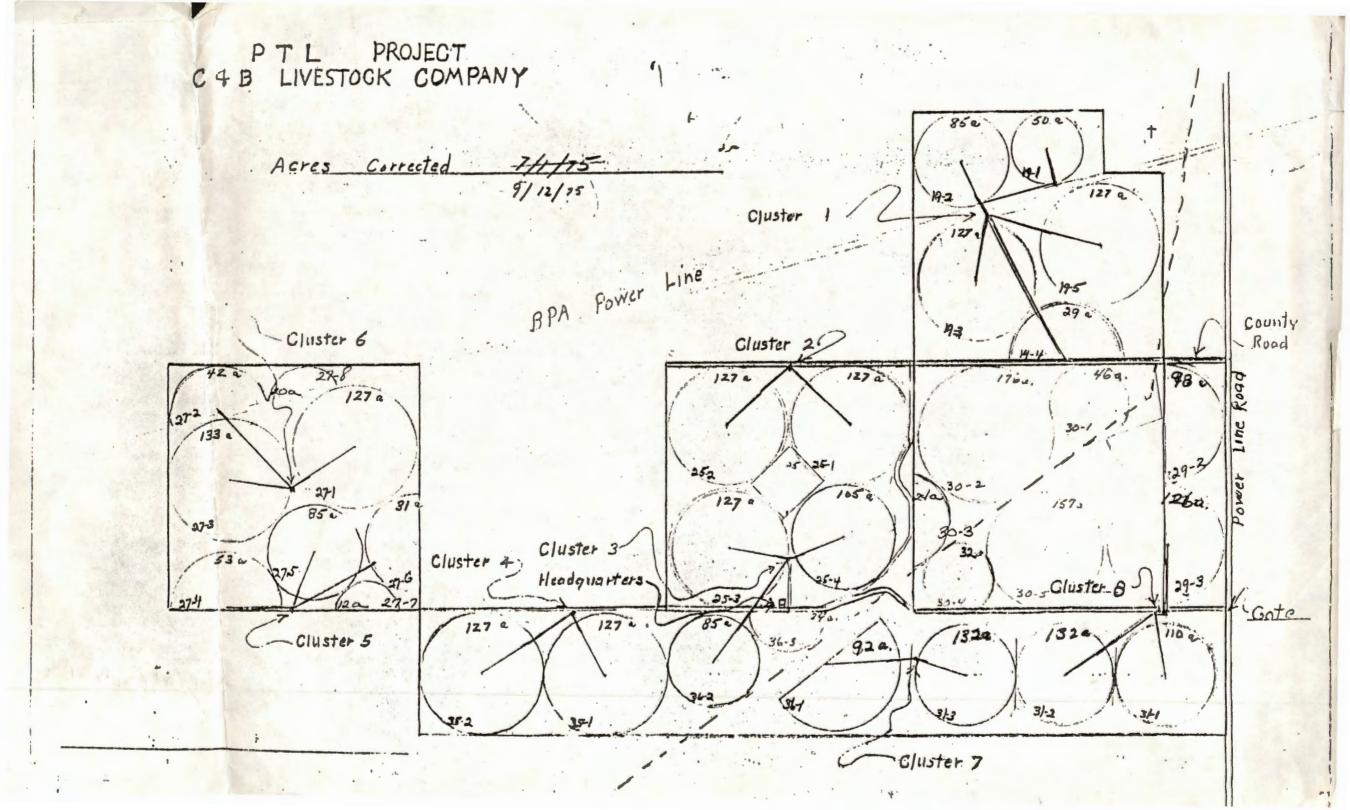






.. No





P. O. Box 109

HERMISTON, OREGON 97838

AREA CODE 503 567-5552

August 14, 1985

Water Resources Department 555 13th Street N.E. Salem, OR 97310 RECEIVED

AUG 1 6 1985

WATER RESOURCES DEPT
SALEM, OREGON

Gentlemen:

We mailed the original copies of the complete application of water forms under Permit No. 37108 to you yesterday. We had received the proof of appropriation of water which we didn't sign so that the additional pivots 19-6, 19-7, 35-3 & 25-6 could be added. This will complete the record for all of the lands irrigated to date.

It is our understanding that upon another inspection an updated proof can be prepared which then will allow the certificate of water right to be prepared. This will then include the total use of water to date.

Thank-You for your attention to this matter.

Yours Truly,

C&B Livestock, Inc.

RRB/mmv

cc: Connecticut General Life Insurance Company (Tippett Land & Mortgage)

	Form C (690—9-77)	
KECEIVED	to the extent to which the water has actually been ap cautioned that Certificate of Water Right will be issue final froof inspection and survey which will be made NOTES. In the case of an irrigation permit, this Form of the land described in the permit, which it origated. NOTICE OF COMPLETE APPLICATION OF CARPETE APPLI	C should not be mailed to the Water Resources Department until all is intended to irrigate under this permit at any time, has actually been repartment, Salem, OR 97310, when all of the water has been applied. Application No. 50239 ATION OF WATER TO A BENEFICIAL USE the holder of Permit No. 37,06 Oregon, completely applied the waters to a beneficial use in the 1st day of October 19.82 uplication of water to pivots No.19-6,19-7,35-3 & veyed on final proof on 05-12-78.
•	(Signature of Applicant)	(Addrose)
	Ferm B (690—9-77)	Application No. 50339
	NOTICE OF COM	PLETION OF CONSTRUCTION
5 1985	S SI, C&B Livestock, Inc.	, the holder of Permit No. 37/08
		Oregon, completed the construction of the works described
GI	therein on the 1st day of Oc	tober , 19 82
ALI	Remarks: Completed pivots and appl	ication of water to pivots No.19-6,19-7,35-3 &
		veyed on final proof on 05-12-78.
/	IN WITNESS WURDEOF I VALLE	e set my hand this 12th day of August , 1985
(South The State of	P.O. Box 109; Hermiston, OR 97838
	(Signature of Applicant)	(Address)

Fill out, detach and mail to the Water Resources Department, Salem, OR 97310, when construction work is completed.

P. O. Box 109

HERMISTON, DREGON 97838

AREA CODE 503 567-5552

DECEIVED
AUG 1 1900

July 29, 1985

SALEM, OL.

Water Resources Department Mill Creek Office Park 555 13th Street N.E. Salem, OR 97310

Gentlemen:

Please send me the forms to file when water is completely applied, Forms B & C under our Permit No. 37108.

Thank-You!!

Yours Truly

Ronald R. Baker C&B Livestock, Inc.

RRB/mmv

Bac James sent 8-1-85

COMPLETE CUSTOM FEEDING SERVICE



Water Resources Department MILL CREEK OFFICE PARK

555 13th STREET N.E., SALEM, OREGON 97310

PHONE 378-8508

July 25, 1985

C & B Livestock PO Box 109 Hermiston, OR 97838

REFERENCE: File Number 50239

Gentlemen:

Your application for an extension of the time limits in which to complete construction and make complete application of water under the terms of your Permit Number 37108 was received. We also have your check in the amount of \$100.

The application indicates reasonable diligence has been exercised toward completion of the proposed project; therefore, the time limits to complete construction and make complete application of water are being extended to October 1, 1982.

Sincerely,

Bruce A. Estes, Supervisor Survey/Certificate Section

Dune a. E. for

BAE/jw

Enclosure

Application for Extension of Time RECEIVED

TO THE WATER RESOURCES DIRECTOR OF OREGON

JUL1 7 1985

WATER	RESC	URCES	DEPT
		OREGO	

, C&B Li	ivestock, Inc.		SALEM, OREGON
1,		Name	
P.O. E	Box 109	***************************************	
		Mailing Address	
Hermis	ton	Oregon	97838
	City	State	Zip
record owner of water rigi	at permit No.	7 08 do hereby reques	that the time in which to:
complete the construction	on of works and/or	purchase and installation of the	ne equipment necessary to
the use of water, which	h time now expires	on October 1, 1978, be exten	nded to October 1, 1982
and/or the time in which	ch to		
accomplish beneficial u	use of water to the	full extent now intended under	the terms of said permit,
which time now expires	on October 1, 1978	be extended to October 1, 19	82.
I have accomplished	the following dogs	ribed works and/or purchase ar	nd installation of equipment
necessary to the use of wo			a instantation of equipment
within the past year	••••••		
***************************************	***************************************		
***************************************			÷
Co	mmleted nimets a		
-		nd application of water t	
35-3 & 25-6, In add	lition to those s	urveyed on final proof on	05-12-78.
			•
***************************************	,,,,,,,,,,,,,,,,,,,,,,,,,,,,,,,,,,,,,,,		\
-		to the extent of (IF FOR IRRIGA	
ACRES HAVE BEEN IRRIG	GATED) 48 Additi	onal irrigated acres adde	d. This completes all
the land irrigated	under this permi	t and would place all the	completed irrigated land
under one permit an			
		restock, Inc.	
		R. Baker, President	ulle A Se for
	***************************************	(If signing for a corporation please identify	your title)
20-	_ Tuly 15	1985	
A100 05	Dated July 15	,, 100	***************************************
1110	MAIL COMPLET	ED APPLICATION AND STATU	TORY FEE
2010 26	OF \$ FOR I	EACH PERMIT TO:	10-1-0
\$10000		Water Resources Department	TORY FEE 8-C82
		Mill Creek Office Park	// *

555 13th Street, N.E. Salem, Oregon 97310

July 11, 1985

C & B Livestock Company PO Box 109 Hermiston, OR 97838 File No. 50239

I am enclosing a form for use in making application for an extension of time limits under Permit Number 37108

The Water Resources Director is permitted by law to extend the time for completion of a project only upon a showing of reasonable diligence by the permittee. Therefore, you should fill out this application carefully and completely describing what has been accomplished.

The application must be submitted to this office with the statutory filing fee in the amount of \$100 for each permit.

Sincerely,

BRUCE A. ESTES, Supervisor Survey/Certificate Section

Dune O. Elas

BAE:wpc

690-10-115 6164A



Water Resources Department

MILL CREEK OFFICE PARK

555 13th STREET N.E., SALEM, OREGON 97310

July 9, 1985

PHONE 378-8508

C and B Livestock, Inc. PO Box 109 Hermiston, OR 97838

REFERENCE: File 50239

Enclosed is the Proof of Appropriation of Water under your Water Right Permit 37108.

The data contained in the proof is based on an inspection and survey of your project made by a representative of this office. It defines the extent to which use of water has been completed within the terms of your permit. The proof should be carefully examined, dated and signed, then returned to this office.

Upon receipt of the signed proof, a Certificate of Water Right will be issued confirming the right. This will be forwarded to you after our records are brought up to date.

You may keep the map print for your records.

Sincerely.

BRUCE A. ESTES, Supervisor Survey/Certificate Section

Dune O. Esta

Water Rights Division

BAE:wpc 690-10-132 4611A

The 1.1 acres found irrigated in Section 22, the 1.6 acres in Section 26, and the 1.9 acres in Section 28 cannot be included under this permit as they were not part of the request in the application and apparently are on lands not owned by C and B Livestock. If you have an agreement with the owners of these lands to supply irrigation water, please provide this office with a copy, and it is possible we could then include them under this permit.

INTEROFFICE MEMO

Steve A.

SUBJECT: C 5 6

Looke like we used the U-Z for the layout looks pretty good. would you like the U-Z A comple of the CP. we a little big.

used a

Pleas

no need to return penose.

Mylar & field forms enclosed

STATE OF OREGON

INTEROFFICE MEMO

DATE: 6-14-85

FROM:

SUBJECT: C5B Livespock - 37108

As we descussed - con't determine if photos used and out of scale or surrey is. -Herse check out.

If you can agree of layout & surrey no need to return schotos.

Mylar & field forms-enclosed



Water Resources Department

MILL CREEK OFFICE PARK

555 13th STREET N.E., SALEM, OREGON 97310

50239 56979 60027 61836

PHONE 378-8131

October 7, 1983

WDLF No. 1979 B-1

L3 Farms 525 Hemlock Hermiston, OR 97838

Dear Sirs:

Your Water Development Loan is delinquent in the amount of \$67,751.59 for the September 1, 1983 payment. This is the final notice you will receive.

Since you have not made specific arrangements to meet your payment obligation in response to our "Notice of Payment Due" mailed on August 1, 1983 and a second notice mailed on September 20, 1983, we consider you to be in default of the terms of your Promissory Note, Mortgage, and Loan Agreement. Unless payment of \$67,751.59 is received by October 21, 1983, appropriate collection procedures will be initiated pursuant to your Loan Agreement.

Any questions should be directed immediately to a representative of the Water Development Loan Program staff.

Sincerely,

CHRIS L. WHEELER Deputy Director

CLW:slv

Enclosure: Payment Notice No. 3

cc: Ragen, Roberts, O'Scannlain, Robertson & Neill

Attorneys at Law

State of Oregon, Attorney General

CERTIFIED - RETURN RECEIPT REQUESTED

0202B 8693B



Water Resources Department MILL CREEK OFFICE PARK

555 13th STREET N.E., SALEM, OREGON 97310

PHONE 378-8508

File 50239

May 30, 1978

C & B Livestock Company P. O. Box 109 Hermiston, OR 97838

Gentlemen,

Your application for an extension of the time limits in which to complete construction and make complete application of water under the terms of your permit number 37108 has been received. We also have your check in the amount of \$10.00.

The application indicates reasonable diligence has been exercised toward completion of the proposed project; therefore, the time limits to complete construction and make complete application of water are being extended to October 1, 1978.

Sincerely,

Bruce A. Estes, Supervisor Survey-Certificate Section

Bune a. Ester

BAE:jt Encl. Receipt 3154



NATER RESOURCES DEPT. SALEM, OREGON

Application for Extension of Time

To the State Engineer of Oregon:	
I, C&B LIVESTOCK, of	HERMISTON
state of OREGON , am the owner ar	nd holder of Permit No. 37/08, to
appropriate the public waters of the state of Oregon.	
Under the terms and conditions of said permit, construction	n work is required to be completed on or
before OCTOBER 1 , 19 75, and comple	ete application of water is required to be
made on or before OCTOBER 1 , 19.76	
I have heretofore done the following work described u	nder said permit during the past year
Completed construction and application of water	r on 2 center pivots and
started construction of 3 additional center pivots	
and did the following work prior to last year:	
Completed construction and application of water	r on 28 center pivots.

costing \$ 2,100,000.00 and I estimate the cost of completion	to be \$ 75,000.00
I have heretofore used water under said permit to the fe	ollowing extent:
Applied water on 2850 acres.	
I am unable to {complete construction work make complete application of water } with	thin the required time, for the following
reasons, to wit: Completion of financing for the last	3 pivots not approved until
March of 1978, so were delayed in completion of the	se circles. Financing is
now approved and completion of circles and applicat	ion of water contemplated
in next 60 days	
1110000	THE PARTY OF THE P
(A fee of \$5.00 for each permit involved must accon	
to the or many to their bermin mitoried mass account	The state of the s

Rec 3154 \$10.00 1000

(OVER)

B-C-18

RECEIVED

MATER RESOURCES DEPT.
SALEM, OREGON

Application for Extension of Time

WHEREFORE, I ask that the State Engineer extend the time for the

{ completion of construction work complete application of water (Strike out phrase not applicable)

AFFIDAVIT OF APPLICANT

STATE OF Okeyow ss.

County of Umatille ss.

I, Anald Baker being first duly sworn, depose and say that I have read the above and foregoing application for extension of time; that I know the contents thereof, and the facts stated therein are true.

IN WITNESS WHEREOF, I have hereunto set my hand this 32nd day of may 1978.

Subscribed and sworn to before me this 22nd day of may 1978.

[Notarial Seal]

My commission expires 7/22/78



WATER RESOURCES DEPARTMENT

RECEIVED

MAY 1 6 1978
WATER RESOURCES DEPT.
SALEM, OREGON

UMATILLA COUNTY COURTHOUSE
P.O. BOX 1427 PENDLETO

PENDLETON, OR

97801

May 15, 1978

Phone 276-7111

ROBERT W. STRAUB GOVERNOR

> JAMES E. SEXSON Director

WATER POLICY REVIEW BOARD

EMERY N. CASTLE Chairman Corvallis

CHAPIN D. CLARK Vice Cheirmen Eugene

GEORGE H. PROCTOR

ANN W. SQUIER

RICHARD ROY Portland

JAMES HILL Arch Cape

JEAN FROST

1.

Mr. Ron Baker C & B Livestock, Inc. P. O. Box 109 Hermiston, Oregon 97838

Dear Mr. Baker,

This letter concerns your Water Right Application No. 50239, Permit No. 37108 for the appropriation of 108.0 cfs for the irrigation of 5398.57 acres.

At the time of my inspection, you stated that three small circles are being placed and will be in operation this summer. I will wait until your irrigation system is complete and these three circles in use to complete the final proof survey.

I have enclosed an application for extension of time. Please complete the application, sign it In the presence of a Notary Public, and return the application along with a check for \$10.00 to the Water Resources Department.

To be granted the extension it is necessary to show reasonable diligence toward completion of the system. This will not be difficult as you are more than 90% completed.

I will complete the final proof survey in September or October when you will have applied water to beneficial use on all land intended.

If you have any further questions, please call.

Sincerely,

Robert Barwin Field Engineer

cc: Bruce Estes

Water Resources Department



Water Resources Department MILL CREEK OFFICE PARK

555 13th STREET N.E., SALEM, OREGON 97310

PHONE 378 3066

December 29, 1977

Ref.: G 3225 G 4278 G 4613 G 5599 50239 G 7602 G 5304 G 5879

Mr. Thomas A. Miller
Hawley, Troxell, Ennis & Hawley
P.O. Box 1617
Boise, Idaho 83701

Dear Mr. Miller:

The record of rights you requested took longer than I anticipated. I am not sure I made the proper notes during our conversation so I am enclosing a map with the property outlined according to my notes. Work on the Butter Creek critical ground water area involved the rights in question and locating the files I needed slowed my search somewhat.

Permit No. 37108 was issued to C & B Livestock Company for the appropriation of 108.0 c.f.s. of waters of Columbia River for irrigation of the land tabulated on the enclosed sheets. The notice of complete application of water was submitted on October 25, 1977, but the first proof survey has not been made.

Certificate 39547 describes the irrigation of 66.6 acres which is half of land covered by a circle. The irrigation of the other half of the circle was done under permit No. G 4337. Proof was made under this permit as set out in certificate 42860 and located by the enclosed final proof survey map.

The right appurtenant to 87.4 acres canceled as noted in certificate 35094 was irrigated from another well and in part is described in certificate 38288.

Ronald and Jane Baker are record holders of permit No. G 5044 and G 6727 but these cover lands in sections 28 and 29, north of the U.P.R.R. and west of Highway 207 and are outside of the L.D. you gave me.

C & B Livestock Company filed application No. G 7602 for a permit to appropriate water from a well for irrigation of 60.0 acres in the E $\frac{1}{2}$ NW $\frac{1}{4}$ Section 27, Township 4 N Range 28 E. The well is within the Butter Creek critical ground water area and I do not think a permit can be issued unless the well is sealed off to limit the appropriation to the depth of the alluvial gravels.



I am enclosing a copy of the map submitted with the application.

I do not understand this unless the location shown is a quarter mile too far east and this is intended for the lands in certificate 39547 to utilize water from another well.

I believe the enclosed copies are sufficiently cross indexed but I may raise as many questions as I have answered. The copying fee for this material is \$3.00.

Sincerely

Trevor Jones

TJ:vp

Encls.



50239

January 19, 1976

Mr. Ronald Baker, President C&B Livestock P. O. Box 109 Hermiston, Oregon 97838

Dear Mr. Baker:

This will acknowledge your application for an extension of the time limits in which to complete construction and make complete application of water under the terms of your permit No. 37108 and your check in the amount of \$10.00 for which our receipt No. 51008 is enclosed.

The application indicates reasonable diligence has been exercised toward completion of the proposed project; therefore, the time limits to complete construction and make complete application of water are being extended to October 1, 1977.

Sincerely,

Trevor Jones, Administrator Water Rights Division

TJ:whh Enclosure: Receipt No. 51008

Application No. 50239

Application for Extension of Time

Water Resources Director To the State Engineer of Oregon:
I, Ronald Baker, Pres. of C & B Lystk, Incof Hermiston, Creson
state of Oregon , am the owner and holder of Permit No. 37108 , to appropriate the public waters of the state of Oregon.
Under the terms and conditions of said permit, construction work is required to be completed on or
before 10/1/ , 19.75, and complete application of water is required to be
made on or before
I have heretofore done the following work described under said permit during the past year:
Completed construction and application of water on 2,300 acres.
and did the following work prior to last year: Installed pipelines and pivots and made
initial application on above 2,300 acres, but completion carried over into
this year.
costing \$1,500,000.00 and I estimate the cost of completion to be \$ 500,000.00 on an additional 1,000 acres covered under the permit. I have heretofore used water under said permit to the following extent:
Applied on 2,300 acres.
I am unable to (both apply) (complete construction work make complete application of water (both apply) (Strike out phrase not applicable) within the required time, for the following
reasons, to wit: Negotiations with parties involved on balance of 1,000 acres are still
in process, but tentative agreement has been reached with one party. Also some
solid set and a small pivot are still planned for installation on initial acreage.

(If additional space is required, attach separate sheet)

(A fee of 15.00 for each permit involved must accompany this application.)

*/// (OVER)

4679 8 1

WHEREFORE, I ask that the State Engineer extend the time for the

completion of construction work complete application of water (Strike out phrase not applicable)	under said permit to December 30 , 1977
Bothoppy	AFFIDAVIT OF APPLICANT
STATE OF OregON	Minimal Annie Marian Carlos Calles Ca
County of Umatilla	SS.
read the above and foregoing applied facts stated therein are true.	being first duly sworn, depose and say that I have cation for extension of time; that I know the contents thereof, and the
A Car hi safe to sand turneyar	have hereunto set my hand this 6th. day of Armary
, 192	
Subscribed and sworn to befo	ore me this 6th day of TANUARY, 19.76
[Notarial Seal]	Notary Public for Oregon
	My commission expires = July 22, 1978

Application for Extension of Turo

STATE ENGINEER

WATER RESOURCES DEPARTMENT

1178 CHEMEKETA STREET N.E. • SALEM, OREGON • 97310 • Phone 378-3739

October 15, 1974

C. and B. Idvestock, Inc. P.O. Box 109 Hermiston, OR 97383 File No. 50239

Gentlemen:

This will acknowledge the notice of beginning of construction under the terms of permit No. 37108.

Our records show the time limit for completion of construction of the works and/or the purchase and installation of all the facilities required for the authorized beneficial use of water will expire on October 1, 1975.

Very truly yours,

CHRIS L. WHEELER State Engineer

Form 118

P. O. Box 109

HERMISTON, OREGON 97838

AREA CODE 503 567-5552

RECEIVED
September 7, 1974

OCT 8 1974 STATE ENGINEER SALEM, OREGON

State Engineer Salem, Oregon 97310

Gentlemen:

Please find enclosed the notice of beginning construction which was not sent earlier because of an over-sight. You will notice that construction began August 15, 1972 under the construction permit number 37108.

Please acknowledge receipt of the enclosed form. Thank you.

Yours truly,

C and B Livestock, Inc.

Ronald R. Baker

President

RB/gka

Enc.: 1

July 8, 1974

Mr. Thomas A. Miller Hawley, Troxell, Ennis & Hawley P. O. Box 1617 Boise, Idaho 83701

Dear Mr. Miller:

We are today marking our records to indicate that any action or correspondence having to do with C & B Livestock, Inc., permit No. 37108, is to be conveyed to Connecticut General Life Insurance Company or the alternates designated in your letter of July 1, 1974.

Very truly yours,

Trevor Jones Assistant

TJ:whh

HAWLEY TROXELL ENNIS & HAWLEY

ATTORNEYS AND COUNSELORS
BANK OF IDAHO BUILDING
POST OFFICE BOX 1617
BOISE, IDAHO 83701

AREA CODE 208 TELEPHONE: 344-7683

ROBERT I. TROXELL
JESS B. HAWLEY, JR.
PAUL B. ENNIS
JOHN T. HAWLEY
THOMAS A. MILLER
MARSHALL NEAL NEWHOUSE
ROBERT J. ENNIS
CRAIG L. MEADOWS
ROBERT L. BILOW
JOSEPH D. McCOLLUM, JR.
WAYNE B. SLAUGHTER, JR.
JESS B. HAWLEY III

July 1, 1974

RECEIVED

JUL3 1974 STATE ENGINEER SALEM. OREGON

Water Resources Department 1178 Chemeketa Street N. E. Salem, Oregon 97310

Re: Water Permit No. 37108, Applic. No. 50239 - C & B LIVESTOCK, INC. (Connecticut General Life Insurance Company proposed loan)

Gentlemen:

Our client, Connecticut General Life Insurance Company has given to C & B Livestock, Inc. a conditional commitment for a large mortgage loan to be secured by a first lien mortgage on lands described in Water Permit No. 37108. The mortgage also covers that permit. That loan is expected to be closed this week.

Please mark your file in regard to Permit No. 37108 and send copies of any important notices or correspondence to C & B Livestock, Inc., and also to:

Connecticut General Life Insurance Company 910 Stemmons Tower North Dallas, Texas 75207 (Ph. AC 214 - 638-1330)

or, in the event of an emergency and you cannot reach Connecticut General, please contact its Northwest loan correspondents, Robert A. Tippett or Robert M. Tippett, of:

Tippett Land & Mortgage Co. Clearwater Centre - Suite 4 3400 West Clearwater Avenue Kennewick, Washington 99336 (Ph. AC 509 - 783-4126)

or the undersigned.

Water Resources Department Page 2

This will enable Connecticut General to take appropriate action to protect its security interest and to ensure that the borrower is complying with your requirements.

Please confirm this by letter to complete our file.

Thank you for your usual consideration.

Yours truly,

100kg

TAM/mt

cc: Connecticut General Life Insurance Company
Tippett Land & Mortgage Company

C & B Livestock, Inc. P.O. Box 109 Hermiston, Oregon 97838

Harold Fabre, Esq.
Fabre & Ehlers
P.O. Box 519
Pendleton, Oregon 97801

P. O. Box 109

HERMISTON, OREGON 97838

AREA CODE 503 567-5552

August 9, 1973

Trevor Jones Oregon State Engineer Water Resources Department 1178 Chemeketa Street, N. E. Salem, Oregon 97310



Dear Mr. Jones:

We would like to amend our surface water application made approximately March 25, 1973 to change the point of diversion.

We found it impractical from economic, ecological, and navigational standpoints to develop with a conventional river station.

For that reason we would like to pump our water from Ranney Collectors located on the shore. These collectors would allow us to draw water through river gravels. Our tests have shown the water table here to be directly connected with the river. We will be pumping river water not ground water.

We want to install two (2) Ranney Collectors as follows:

Item #4 amended

- $\#1-N21^{\circ}19^{\circ}57''E$ 2469.54' from the S.W. corner Section 13, T5N, R27E, W.M. being within the NW1/4SW1/4 of said Section 13.
- #2 N34°24'44"E 2977.89' from the S.W. corner Section 13, T5N, R27E, W.M. being within the NEI/4 SEI/4 of said Section 13.

All other provisions of the application will remain the same. Please make the appropriate changes or return the form to us for revision.

Very truly yours,

C & B LIVESTOCK, INC.

Ronald R. Baker

Enclosures RRB/cm



October 2, 1973

C. and B. Livestock Company P.O. Box 109 Hermiston, OR 97838

50239

50239, permit No. 37108 with a map print.

P. O. Box 109

HERMISTON, OREGON 97838

AREA CODE 503 567-5552

July 23, 1973



Trevor Jones, Assistant State Engineer Water Resources Department 1178 Chemeketa Street, N. E. Salem, Oregon 97310

Dear Mr. Jones:

Please find enclosed a map showing the location of the diversion of the pumping plants for the C & B Livestock, Inc. application which was sent to you on July 20, 1973.

Very truly yours,

C & B LIVESTOCK, INC.

Ronald R. Baker

RRB/cm Enclosure P. O. Box 109

HERMISTON, OREGON 97838

AREA CODE 503 567-5552

RECEIVED

JUL 2 31973

STATE ENGINEER

EALEM GREEON

July 20, 1973

State Engineer 1178 Chemekette N. E. Salem, Oregon 97310

Gentlemen:

Enclosed is Application for A Permit for the wells named Baker #1 and Baker #2. We have signed this application and are returning it for processing.

Very truly yours,

C & B LIVESTOCK, INC.

Ronald R. Baker

Enclosure RRBcm May 17, 1973

C. & B Livestock Company P.O. Box 109 Hermiston, OR

ATTENTION: RONALD BAKER

Gentlemen:

This will acknowledge your letter of May 16, 1973 authorizing me to delete one of the 40 acre tracts that is duplicated in your application No. 50239.

I have deleted one of the 40 acre tracts and your application is now in satisfactory form for approval by theirsuance of a permit.

Very truly yours,

WAYNE J. OVERCASH Assistant

WJO:mjf

P. O. Box 109

HERMISTON, DREGON 97838

MAY 17 1973
STATE ENGINEER
SALEM OREGON

May 16, 1973

Wayne J. Overcash, Assistant State Engineer Water Resources Department 1178 Chemeketa Street N. E. Salem, Oregon 97310

Dear Mr. Overcash:

This will acknowledge receipt of your letter of April 23 and advise you that it is satisfactory with us for you to delete one of the 40 acre tracts which is duplicated in our application No. 50239. It is my understanding that this will put the application in proper form.

Very truly yours,

C & B LIVESTOCK, INC.

Ronald R. Baker Cin

RRB/cm

April 23, 1973

C & B Livestock Company P.O. Box 109, Hermiston, OR

Gentlemen:

This will acknowledge your application for a permit to appropriate 108 cubic foot of water per second from the Columbia River for the irrigation of 5398.57 acres. The reproducible map, three separate sheets listing the lands to be irrigated and fees of \$104.49 were also received. Our receipt No. 33118 is enclosed. Your application has been filed and numbered 50239.

You have listed 40 acres in the NEX Nov. of Section 19, Township 5 North, Range 28 East, twice on the separate sheets; otherwise, your application appears to be in satisfactory form.

Rather than return your application, I can delete one of the 40 acre tracts upon receipt of your written authorization. By deleting one of the 40 acre tracts, your total acreage will remain the same and your listing of acreage will agree with the acreage shown on your supporting map.

We can hold action on your application for a reasonable length of time pending your reply.

Very truly yours,

WAYNE J. OVERCASH Assistant

WJO:mjf Enclosure United States Department of Interior Bonneville Power Administration Walla Walla Area Office P.O. Box 1518 Walla Walla, WA 99362



STATE OF OREGON

REFER TO 50239 FILE NO.

STATE ENGINEER WATER RESOURCES DEPARTMENT 516 PUBLIC SERVICE BUILDING **SALEM 97310**

NOTICE OF FILING APPLICATION FOR A PERMIT TO APPROPRIATE WATER

Name

6 & B Livestock Company

P.O. Box 109

Address

Hermiston, OR

Source of water supply Columbia River

Use

for the irrigation of 5398.57 acres

Point of diversion

SW/4 NW/4, Section 13, Township 5 North, Range 27 East

Amount of water

108 cubic foot of water per second

DESCRIPTION OF LAND TO BE IRRIGATED OR PLACE OF USE

Twp.	Range	Sec.	NE¼				NV				SW	714			81	14		
			NE%	MAR	SW14	SE%	NE%	MM34	SW14	82%	NE%	MMR	SWH	OB)	NES	MAR	awi?	SEN
				SEE	ATT	ACHEI	SHE	ets										

Any person desiring to protest the approval of this application shall file a written protest in the office of the State Engineer at Salem, Oregon, within thirty days from the date of this notice.

A copy of the Rules for Administrative Procedures in Contested Cases Before the State Engineer of Oregon will be supplied free upon request.

Dated at Salem, Oregon, this 23rd day of April , 1973.

Mr. Chris L. Wheeler State Engineer 1178 Chemeketa Street NE Salem, OR 97310

Dear Mr. Wheeler:

We, Howard S. and Verna G. Stone, subject to the approval of our application No. 52764 by the issuance of a permit for the use of water from the Columbia River, do not intend to make proof on the use of water allowed under the Permit No. 7400 issued to the United States of America Bureau of Reclamation providing for the use of water from McKay Reservoir, the use of water allowed under the Permit No. 33883 issued to West Extension Irrigation District providing for the use of water from the Umatilla River and the Columbia River, and Permit No. 37108 issued to C & B Livestock providing for the use of water from the Columbia River for the irrigation of acreage listed in our application No. 52764.

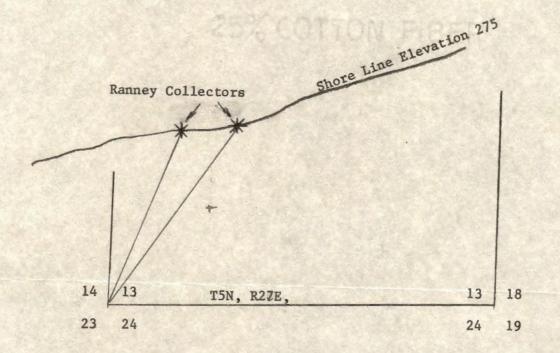
Signature

Signature

april 2-1975

Date

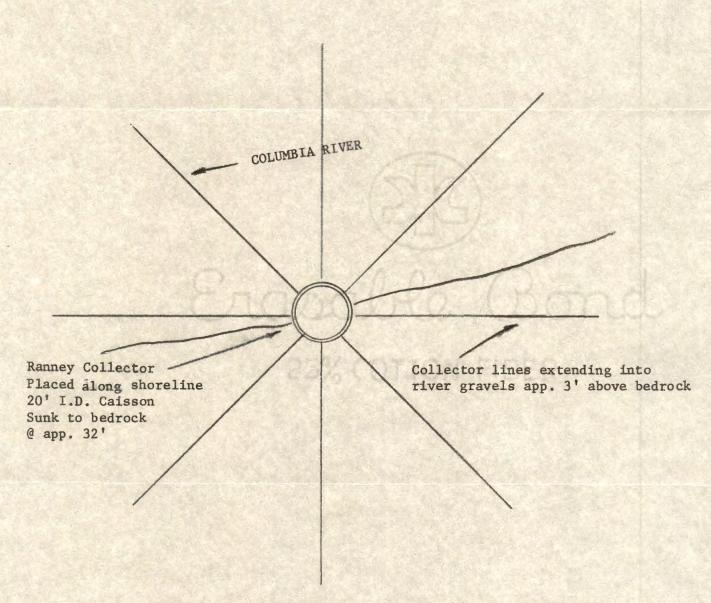
ongina 10 52764



LOCATION MAP TO ACCOMPANY
CHANGE OF POINT OF DIVERSION
for
C & B LIVESTOCK, INC.

AND STORE WAR





RANNEY COLLECTOR DETAILS

C & B LIVESTOCK, INC.

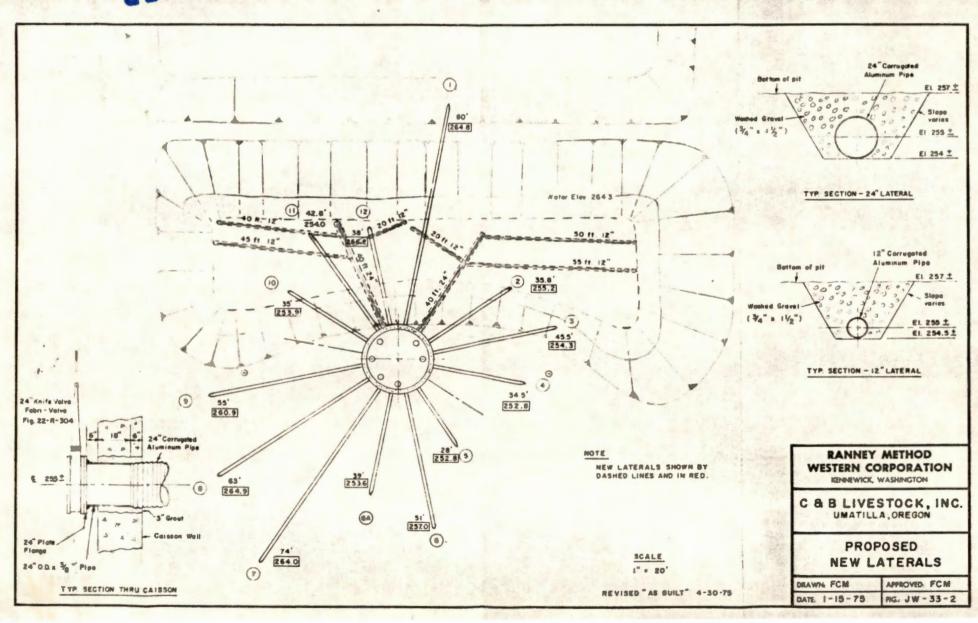
RIVER PUMPING STATION

2) FAR 9107

在是文化,在第一个

3 24 3 31019'57"W 器品 Time! STATE S ENGINEER MOREGON NO2º01'35"W 20.19 N. 56.58.92 N 02° 01' 35" W 20.17 5 02001'35"6 34. 14. 84. W M.56.54.92. N. 76. 43 35"E 800.00 0 N 02.00. 85. W N. St. 74. 35 W File Copy DIV lacotions 150.00° W 150.00' 02° 01' 35" E

RECEIVED WATER RESOURCES DEPT. SALEM, OREGON



Vie Dreen 3/3/75 USCE Sarp C&B worts to . put two 42" wells away from heave Ranney calletor not sveresful in Q's desired. Some silling from Umatella seals groups over brigated

STATE ENGINEER Salem, Oregon

9.0
22 0
Owner:
Driller:
CHARACTER OF MATERIAL
- said will a
4 - A M THE WAY
you voluded person
a Dai Jaja
- TUE - 2 1
who with the
the year langued.

Bruce: no proof to be made on kande as follows Junde permit 37108 5½ See 31 5N 28E w/2 sw/4 See 32 5N 28E 5E/4 Sec 36 TSNR 27E third lands will be inigated under a permit issued in approval of App

-	Certificate Recording fee
	No Money
	Other
	Quadrangle
	Protest
	Spring Description
	Contractors Exam
	Contractors License
	Operators Exam
	Operators License



Water Resources Department MILL CREEK OFFICE PARK

555 13th STREET N.E., SALEM, OREGON 97310

PHONE 378-3066

October 13, 1978

File No. 50239

Thomas A. Miller Box 1617 Bosie, ID 83701

Dear Mr. Miller:

This letter is to confirm our telephone conversation of October 11, 1978, concerning notice of complete application of water under Application numbered 50293, permit numbered 37108, in the name of C & B Livestock Company.

Notice of completion of construction and complete application of water under the terms of the permit was received in this office on August 17, 1978. This is a valid permit and is presently awaiting final proof inspection by this office. Said inspection has not been made as of October 6, 1978.

The letter in file number 50239, which you referred to for notification of Connenticut General Life Insurance Company of any importand notices or correspondence to C & B Livestock Company, was in the file. I have moved it to the front of the file where it can be more easily found.

As we also discussed, there was a note in the file stating that they would not make proof on lands in the $S\frac{1}{2}$ of Section 31, the $W\frac{1}{2}$ of the $SW\frac{1}{4}$, Section 32; both in Township 5 North, Range 28 East, W.M. Also, that the lands would be irrigated under the permit issued under Application numbered 56979. That application is in the name of L & L Company.

If you have any further questions, please feel free to contact this office.

Sincerely,

Donald R. Buell, Water Rights Engineer.

DB:cm

HAWLEY TROXELL ENNIS & HAWLEY

ATTORNEYS AND COUNSELORS
BANK OF IDAHO BUILDING
POST OFFICE BOX 1617

BOISE, IDAHO 83701

AREA CODE 208 TELEPHONE: 344-7683

ROBERT I. TROXELL
JESS B. HAWLEY, JR.
PAUL B. ENNIS
JOHN T. HAWLEY
THOMAS A. MILLER
MARSHALL NEAL NEWHOUSE
ROBERT J. ENNIS
CRAIG L. MEADOWS
ROBERT L. BILOW
JOSEPH D. McCOLLUM, JR.
WAYNE B. SLAUGHTER, JR.
JESS B. HAWLEY I

July 1, 1974

RECEIVED
JUL3 1974

STATE ENGINEER
SALEM, OREGON

Water Resources Department 1178 Chemeketa Street N.E. Salem, Oregon 97310

Re: Water Permit No. 37108, Applic. No. 50239 - C & B LIVESTOCK, INC. (Connecticut General Life Insurance Company proposed loan)

Gentlemen:

Our client, Connecticut General Life Insurance Company has given to C & B Livestock, Inc. a conditional commitment for a large mortgage loan to be secured by a first lien mortgage on lands described in Water Permit No. 37108. The mortgage also covers that permit. That loan is expected to be closed this week.

Please mark your file in regard to Permit No. 37108 and send copies of any important notices or correspondence to C & B Livestock, Inc., and also to:

Connecticut General Life Insurance Company 910 Stemmons Tower North Dallas, Texas 75207 (Ph. AC 214 - 638-1330)

or, in the event of an emergency and you cannot reach Connecticut General, please contact its Northwest loan correspondents, Robert A. Tippett or Robert M. Tippett, of:

Tippett Land & Mortgage Co. Clearwater Centre - Suite 4 3400 West Clearwater Avenue Kennewick, Washington 99336 (Ph. AC 509 - 783-4126)

or the undersigned.

Water Resources Department Page 2

This will enable Connecticut General to take appropriate action to protect its security interest and to ensure that the borrower is complying with your requirements.

Please confirm this by letter to complete our file.

Thank you for your usual consideration.

Yours truly,

THOMAS A. MILLER

TAM/mt

cc: Connecticut General Life Insurance Company
Tippett Land & Mortgage Company

C & B Livestock, Inc. P.O. Box 109 Hermiston, Oregon 97838

Harold Fabre, Esq.
Fabre & Ehlers
P.O. Box 519
Pendleton, Oregon 97801

Name

Address

Source of water supply

Point of diversion

Number of acres 5398,57 Abstract of Permit No.

Application No.

C & B Livestock, Inc.

50239

Certificate No.

Q limited by

SALEM, OREGON

Columbia River diverted by means of two Ranney collectors

Irrigation

P. O. Box 109

Hermiston, Oregon

Ranney collectors- N. 21°19'57" W. 2469.54 ft.; N. 34°24'44" W. 2977.89 ft., both from the SW corner of Sec. 13, being Lot 4 within the NWE SWE A MEE SWE of Sec. 13, T.S M., R. 27 E., W.M., in the county of Umatilla

DESCRIPTION OF LAND TO BE IRRIGATED OR PLACE OF USE

Twp.	Range	Sec.	Sec	Sec	181	NE¼			NW¼				- slive	SW1/4				SE¼			
. wp.	Marige	Dec.	NE%	NW14	SW14	SE14	NE4	NW14	sw¼	SE¼	NE1/4	NW1/4	SW14	SE¼	NE%	NW1/4	SW14	SE!			
5N	27E	25	40	40	40	40	40	40	40	40	40	40	40	40	40	40	40	40			
		27	40	40	40	40	40	40	40	40	40	40	40	40	40	40	40	40			
		33	40	40	40	40	60	40	60	346	40	40	40	40	40	40	40	40			
		34	40	40	40	40	40	49	40	40	401	140	40	40							
		35	40	40	40	40	40	40	40	40	/			- No.							
		36	40	40	40	40	40	40	40	40	7				40	40	40	40			
5N	28E	19		40	40	40	40	39.8	9.87	40	40	39.7	9.80	40	40	40	40	40			
		29						40	40		40	40	40	49							
								onti	nued			4.3									

Priority date

Amount of water

Time limit to begin construction

Time limit to complete construction

April 2, 1973

62.8 cfs

108.0 erf.s.

10-1-75 extended to 10-1-78 extended to 10-1-82

Time limit to completely apply water 10-1-76 extended to 10-1-82

This appropriation shall be limited to 1/40 of one cubic foot per second or its equivalent for each acre irrigated and shall be further limited to a diversion of not to exceed 42 acre feet per acre for each acre irrigated during the irrigation season of each year, and shall be subject to such reasonable rotation system as may be ordered by the proper state officer.

September 7, 1974

44378 43817 51262

9298C

Abstract of Permit No. 37108 RECEIVED

JUN 9 1978

Application No. 50239 Certificate Mark Resources DEPT. SALEM, OREGON

DESCRIPTION OF LAND TO BE IRRIGATED OR PLACE OF USE

T all	Salte			NI	E1/4	Jan 1	NW¼				SW¼				SE¼			
Twp.	Range	Sec.	NE%			SE14	NE%	1		SE%	NE%	NW14	SW14	SE14	NE%	NW%	SW34	SE
SM	28E	30	40	40	40	40	40	39.8	sw4 39.85	40	40	39.8	39.9	240	40	40	40	40
		31	40	40	40	40	40	39.9	39.95	40	40	39.9	39.9		40	40	40	40
		32	7/					40	40			40	40		- Language			
						71.4												
					0.000			September 1										
				100	30.00		V. 4						201					
	6 1						149				- 1							
	+																	- 33
					25													
				100.00														
				V.							1130							
								0-1										
				- 61		100 3	40,0	13/	7,43/1	70					V Char			
						A/176		, which	7.7.1		3.15	-					- V .	
	Meth V		(24)	Trip.	Fint of				100	24.5		16		-				
			3-1		A.		7			3.0	11.	Titol		19 2				
					74				714	Fi								
	7																	
					12.0				7									300
											-							
10													1					
	0.45										1					7+5-21		
		-47		4 //								hi Eil		19 14				
	W - 2		1		72.7	7 1 1 5					nate nate							
1 1					(-1)	7.50	-	(-1)	1 3 3 6	15					- M			
					7/5	7 64					Era i	1999						
/ 3.3			= 1		-	Figure	5 S		F									
	2 34	714			1	118			001	= -1,-	1	1			1	- 1		25

RECEIVED

JUN 9 1978
WATER RESOURCES DEPT.
SALEM, OREGON

50239

INFO & RON BAKER

DIVERSION

POINT: RANNEY COLLECTOR, DRAWS FROM

COLUMBIA RIVER GRAVELS

INSIDE DIAMETER = 20' DEPTH = 25

5.W.L. = 10' DRAWDOWN = 0'

PUMP

MOTOR: \$ US MOTORS GOO HP @ 1775 RPM

5 AURORA VERTILINE TURBINES, 16 DISCHARGE

2000

2 US MOTORS LOOD HP @ 1770 RPM

2 AURORA VERTILINE TURBINES, 24 DISCHARGE

1 US MOTORS 200 HP@ 1775 RPM

I AURORA VERTILINE TURBINE, 8" DISCHARGE

OPERATING PRESSURE AT DISCHARGE

SIDE OF PUMPS WAS 285 psig AT TIME

OF INSPECTION.

QMAX = 28,200 GPM

PIPE: 31 VALLEY & LOCKWOOD CENTER PIVOTS

10,400, 42" STEEL

4100' 36" STEEL

7000 30" STEEL

6700 26" STEEL

7200 18" STEEL

4500' 16" STEEL

5827 900 182 NORTH.

6.6 (6000) 70 post 118/ 10

G55.62

6.6 (6000) = 81.64 335+ (50) (AM)

Qpone 285+11(2 31(85) = 79.04

annow 62.8

HEADS: 31 VALLEY & LOCKWOOD CENTER PIVOTS 9MAX = 28,200 GPM LIFT: SEE QUAD +260' to 410' per guad CROP: PASTURE, ALFALFA, WHEAT, CORN POTATOES TIE: FL 1-17 FL 1-18 Quees 40 = 74.28 cfs FL 2-17 28,200 62.8 Qmax 20213 9pm = 66.23263

MAY 12, 1978 Robert & Barurn FIELD ENLINEER

FL 2-18

33 VALLEY & LOCKWOOD C. P. MR BAKER CLAIMS 6000 HP. @ THE RIVER

QMAX 28, 200 gpm

TIE FL 1-17, 1-18, 2-17, 2-18, PTS-1981-10-13

OCT 12, 1981


Then he think Note: Used U. 2 for the layout.

FIELD ENGINEER

NOTE & ALL LANDS THAT LEE NOT ON PROJECT SURE

NOT BE INCLUDED. They have added four new little CP. 363, 490' 520, Mr Baker says everything is nocaled for 10 gpm pares They can ran everything. 9-23-85 VL.C.

NE NE 30.0	NE NW 37.9	NE NE 25.2
NW NE 38.7	NE NW 32.0	NW4NE4 31.6
SWANE 39.2	SW4NW4 32.0	SW\ne\ 14.4
SEANE 32.4		
SEANEA 32.4	SE\nw\ 32.0	SENEN 24.2
NE NW 37.0	Sec. 35	NE NW 38.0
NW\1NW\1 32.4		NW4NW4 36.4
SW\u00e4NW\u00e4 33.6	NE%NE% 31.2	SW4NW4 39.5
SENW4 38.4	NW4NE4 28.0	SE%NW% 39.9
	SWANE 37.2	5241114 5515
NE4SW4 38.2	SE'ANE' 28.4	NE4SW4 31.6
NW4SW4 32.8	DE-4NE-4 20.4	
	amland, 21 6	NW4SW4 28.4
SW4SW4 32.4	NE¼NW¼ 31.6	SW\sw\ 37.2
SE4SW4 30.8	NW4NW4 35.6	SE4SW4 34.8
	SW4NW4 20.0	
NE4SE4 22.8	SE4NW4 17.8	NEWSEW 32.4
NW4SE4 39.5		NW\se\ 35.6
SW\sE\ 27.2	Sec. 36	SW4SE4 37.6
SE'4SE'4 17.6	T.5N.,R.27E	SEASEA 32.4
514514 17.0	1. JN., R. 2/E	SE4SE4 32.4
Sec. 25	NW4NE4 30.0	C 20
Sec. 25		Sec. 30
ATT 14 0	SW\(\frac{1}{2}\) 29.6	
NEWNEW 14.0	SE4NE4 19.6	NE NE 26.8
NW\ne\ 21.6		NW\nE\ 37.8
SW\ne\ 37.6	NE4NW4 32.0	SW4NE4 38.4
SE%NE% 39.8	NW4NW4 32.4	SENEN 31.6
	SW4NW4 21.4	
NENW 23.2	SE'ANW' 30.7	NEWNW 32.8
NW4NW4 32.8	5241114 3011	NW\1004 39.3
SW4NW4 29.5	NE4SW4 39.8	
SEANWA 33.2		
SE4NW4 33.2	NW4SW4 33.2	SE¼NW¼ 34.8
	SW4SW4 24.8	
NE\SW\ 37.4	SEASWA 35.2	Sec. 31
NW4SW4 33.6		
SW4SW4 30.0	NE4SE4 37.3	NW1NW1 26.4
SE4SW4 34.8	NW\se\ 39.5	SW4NW4 31.6
	SW4SE4 36.0	
NEWSEW 35.8	SEASEA 9.4	Sec. 32
NW4SE4 34.2	DL-40L-4 9.4	DEC. 32
SW4SE4 38.0	Co. 10	E 51 D 20E
	Sec. 19	T.5N.,R.28E
SE4SE4 35.6		
	NW4NW4 31.2	
Sec. 27	SW\1NW\1 32.8	
	NW\sw\square 32.0	
NE NE 32.8	SW4SW4 32.0	
NW NE 38.3		
SW4NE4 32.0	Sec. 29	
SEANE 32.8	500. 25	
DEANEY 32 10		



MAP TO ACCOMPANY THE C&B LIVESTOCK, INC. FILING

Permit No. 31108