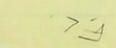
Name Lawrence Iverson By Silver Lake Address Oregon 97638	Downie	No. G. G. 6586 t No. G. G. 6174 e No. 46576 50	387 176422	Date 7-2-74 9-25-7-1	Amount 19.50 15.00	Receipt No. 41769
Date filed July 2, 1974 Priority July 2,1974 Action suspended until	Stream In	ASS	GIGNMENTS	9-35-18 FEI Date	\$1 Cert. Fee S REFUND Amount	ED 6340 Check No.
Return to applicant Date of approval CONSTRUCTION	Date		Addi		Volum	e Page
Date for beginning JAN 12 1977 Date for completion OCT 1 1978 Extended to	T- 4869	A POU 29 3 8c	EMARAS			
Date for application of water QCI 1 1979 Extended to PROSECUTION OF WORK						
Form "A" filed Star ted Form "B" filed Star ted Form "C" filed Star ted FINAL PROOF						
Blank mailed SEP 1 9 1978 Proof received SEP 2 9 1978 Date certificate issued						,



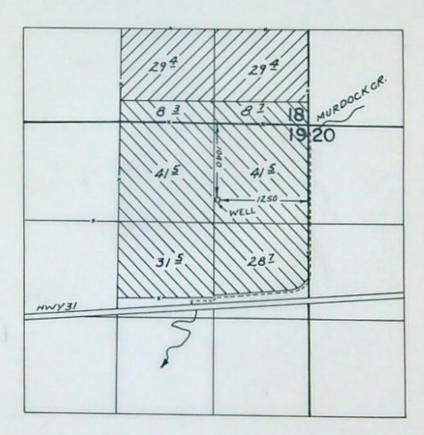
Form	

IMPORTANT—This form is a notice to the State Engineer that permittee is ready to make final proof to the extent to which the water has actually been applied to the intended use under the terms of the permit. Permittee is cautioned that Certificate of Water Right will be issued based on the extent of the quantity and use as determined by the final proof inspection and survey which will be made in response to the filing of this Form C.

NOTE: In the case of an irrigation permit, this Form C should not be mailed to the State Engineer until all of the land described in the permit, which it is intended to irrigate under this permit at any time, has actually been irrigated.

Fill out, detach and mail to the State Engineer, Salem, Oregon 97310, when all of the water has been applied. Application No. NOTICE OF COMPLETE APPLICATION OF WATER TO A BENEFICIAL USE the holder of Permit No. awrence Freezon, the holder of Permit No. to appropriate the public waters of the state of Oregon, completely applied the waters to a beneficial use in accordance with the terms of said permit, on the 23 day of Remarks: IN WITNESS WHEREOF, I have hereunto set my hand this day of ... amonce fuerson (Signature of Applicant)

T.28S.R.I5E.W.M.



FINAL PROOF SURVEY

Application No. G-6047 G-5739 Application No. G-6586. Permit No. G-6174.

LAWRENCE & MARJORIE IVERSON

Surveyed O.C.T. 27, 1976., by R. MUCKEN

STATE OF OREGON

COUNTY OF

LAKE

RECEIVED WATER RESOURCES DEPT. SALEM, OREGON

Proof of Appropriation of Water

LAWRENCE IVERSON

of Silver Lake

has applied beneficially the waters of Marjories Well

, State of Oregon, 97638

a tributary of Silver Creek irrigation of 58.8 acres

for the purpose of

under Permit No. G-6174 and that the use of said waters has been completed under the terms of said permit; that the priority of the right dates from July 2, 1974

that the amount of water for the purposes aforesaid, has been actually beneficially used in the amount of 0.74 cubic foot per second

or its equivalent in case of rotation, measured at the point of diversion from the well. The well is located in the NE% NE%, Section 19, T. 28 S., R. 15 E., W. M.; 1040 feet South and 1250 feet West from NE Corner, Section 19.

The amount of water used for irrigation, together with the amount secured under any other right existing for the same lands, shall be limited to one-eightieth of one cubic foot per second per acre. Or its equivalent for each acre irrigated and shall be further limited to a diversion of not to exceed 3 acre feet per acre for each acre irrigated during the irrigation season of each year,

conform to such reasonable rotation system as may be ordered by the proper state officer. A description of the place of use under the right, and to which such right is appurtenant, is as follows:

> 29.4 acres SW4 SE4 29.4 acres SE4 SE4 Section 18 T. 28 S., R. 15 E., W. M.

I have read the above and foregoing proof of appropriation of water; I know the contents thereof, and that the facts therein stated are true.

IN WITNESS WHEREOF, I have hereunto set my hand this 22 day of Sept.,

Laurence Incom

Maynie Tuerson.

19.78

Abstract of Permit No. 6-6174

Application No. G-6586

Certificate No.

Name

Lawrence Iverson

Address

Silver Lake, Oregon

Source of water supply Marjories Well TRIB

SILVER CREEK

Use

Irrigation of 588 Ac

Point of diversion 1120'S & 1360'W from NE c., s.19, being within NWINE s.19, T.28S., R.15E., W.M.; Lake County

Number of acres 67.8

1040'S & 1250' W. FROM NE. COR. SEC. 19

DESCRIPTION OF LAND TO BE IRRIGATED OR PLACE OF USE

Twp.	Range	Sec.		NE	14			NV	V34			SV	734			SE	34	
	1000	Lice.	NEE,	NW14	SW14	SEI	NE%	NW%	SW!	SE!	NE%	NW14	SW14	SE14	NE14	NW14	SW4	SE14
28 s	15 E	18		51	VS	E						-		294		-	33.9	33.9
				SE	S	Ε								294				
														58 ⁸				
													3					

Priority date

July 2, 1974

Amount of water 0.85 c.f.s.

Time limit to begin construction

Time limit to complete construction 10-1-77 extended to

extended to

Time limit to completely apply water 10-1-78 extended to

extended to

Remarks: Limitations: 1/80 c.f.s., 3 a.f.

Abstract of Permit No. G-6/74

Application No. G-6586 Certificate No.

Application No Name LAWRENCE IVERSON

Name LAWRENCE IVERSON

Address SILVER LAKE, OREGON

Source of water supply SILVER CREEK

Use IRR

Address SILVER LAKE, OREGON 97638

Point of diversion LAKE 1120'S 1360'W FR. NE COR. Sec 19

Number of acres 628

DESCRIPTION OF LAND TO BE IRRIGATED OR PLACE OF USE

Twp.	Range	Sec.		NI	E14			N	V1/4			SV	V1/4			SI	214	
	- Tuning C		NE14	NW14	SW14	SE%	NE%	NW%	SW14	SE14	NE%	NW%	SWI	SE%	NE%	NWI		SE14
28s	15E	18															33 ²	33
																NE O		
				2000	۵۶۸۵	' > .	20	7.11	2 43	2'06	. 22	200 85	14"C	-	13)	13		
			-	SCH	0,6	b 3	311	700	.0	0	122	1702	1241					
					. 1	1.9.9	7	221	9 -	4.4	75	. 3	5	20	1000			
w)	5,2 ,	70 6	3612	TARE	8,	.579		180	300		00			- 5	212			
									~									
				L.	c 34	411	43	SHE	" "		sei)	1						

A Priority date 7-2-74 0xxx -+0	P.B. 30's	HEADS - GX 32
Amount of water ·85 Oxal -851 Time limit to begin construction 1-12-77		creas- Actacta
Time limit to complete construction 10-1-78	extended to	extended to
Time limit to completely apply water 10-1-79	extended to	extended to
Remarks: \$013 ST-15-01	1.153 - C.P.X	134 DEC.

Abstract of Permit No. 6-6174

Application No. G-6586

Name LAWRENCE IVERSON

Address SILVER LAKE, OREGON 97638

Source of water supply SILVER CREEK

Ver Use 1RR

1120'S 1360'W FR. NE COR. Sec 19

Number of acres 678

Point of diversion LAKE

DESCRIPTION OF LAND TO BE IRRIGATED OR PLACE

	34	SE			247	SII			341	NN			71	NE		202	Hange	Thurs
Mass	N.M.S	HWW	10004	NES	Stats	States.	NESS	SEL	HWE	NAM	HEN	2500.00	HWB.	NWN	*CENT	-540	- aguines	411.4
333	332															18	15E	288
	7	NEG).*															
		h	IELL	-	14 °C	nsini	5, 22	7 '00	er, s	w.L	20	.6'	DRAG	0000	7			
	-	-	UMA	-	m	E 3.7.	ERN	0	.0.	TUE	BIN	e 0	9"0	SCH				
			MOT	or.	- 6	E.	75	4.0	. 0	177	5	R.P.1	4.					
			PIP	عے	-	3.0	00	-	80.	rieo	,	erc.	8",	TAPE	RING	70 6	" 4" 5	
							cono to		*			211	,					

HEADS - 6x 32 R.B. 30'S 64 - 5/2×0 \$ 64 AMAX STONELA Amount of water .85 0x4 1/61 -851

Time limit to begin construction 1-12-77 3920 78 ALANTA - 4092

Time limit to complete construction |0-1-78 extended to Gended to Time

Time limit to completely apply water 10-1-79 extended to 317

Remarks 80) 3 - 67c, fx R. G. Muchen

T.285 R.15E SW. SE 33,9a

RECEIVED

SEP2 5 1974 STATE ENGINEER SALEM. OREGON

--- Mainline
o Well

111 Irrigated Area

Scale linch = 660 Feet

LAWRENCE IVERSON SILVERLAKE, OREGON WATER RIGHT APPLICATION 6/25/74

Application No. G-6586 Permit No. G 6174

Field Copy

T.285 R.15E RECEIVED SEP 2 5 1974 STATE ENGINEER SALEM, OREGON Mainline STATE ENGINEER o Well 111 Irrigated Area Scale linch = 660 Feet 19 20 STATE ENGINEER SALEM, OREGON LAWRENCE IVERSON SILVERLAKE, OREGON WATER RIGHT APPLICATION 6/25/74 Application No. G-6586 Permit No. G 6174

Lawrence Iverson Silver Lake, OR 97638

Dear Mr. Iverson:

January 29, 1976

G-6586

C-6174 and map.

Lawrence Iverson Silver Lake, OR 97638

Dear Mr. Iverson:

Your application numbered G-6586 and superseding application have been received along with your reproducible map.

Your application is now in satisfactory form for approval by the issuance of a permit.

Very truly yours,

THOMAS E. SHOOK Assistant

TES: cdp

6-6586

Silver Lake-Ore. Nov 16-1974

Dear Sir Inclose find the Corrected application for pumping water from marjonies well -We hope you understand application no 6586 is in addition to acres asked for in application no 6 6407 from. same well, we are extending RECEIVED our main line -

Sincerely STATE ENGINEER SALEM. OREGON

NOV 1, 9 1974

Lawnence Duerson Silaur Lake-Onegm. 97638.



STATE ENGINEER

WATER RESOURCES DEPARTMENT

1178 CHEMEKETA STREET N.E. • SALEM, OREGON • 97310 • Phone 378-3739

TOM McCALL

CHRIS L. WHEELER State Engineer November 14, 1974

File No. G-6586

Lawrence Iverson Silver Lake, OR 97638

Dear Mr. Iverson:

We have recently received your application numbered G-6586 and your reproducible map. Thank you for your check in the amount of \$15.00 for the additional irrigation recording fees.

It will be necessary for you to specify a specific amount of water to be appropriated from Majorie's Well for irrigation purposes. If you intend to irrigate 67.8 acres, a quantity of 0.85 cubic foot of water per second would be adequate and you may use this figure in item 2 of the application.

I have used information from your previous application numbered G-6407 along with the information given on your most recent filing and have partially completed a new form for your inspection. If you agree that this superseding application correctly describes the project that you wish to carry out, please sign it in the space provided under item 18 and return it along with your original application numbered G-6586.

I am returning your application for correction and completion. The application is endorsed so that in order to retain its priority date, it must be received in this office on or before January 14, 1975.

Sterna

Very truly yours,

THOMAS E. SHOOK Assistant

TES:cdp Encl. Receipt No. 43093 RECEIVED

NOV 1 9 1974 STATE ENGINEER SALEM, OREGON November 14, 1974

Lawrence Iverson Silver Lake, OR 97638

Dear Mr. Iverson:

We have recently received your application numbered G-6586 and your reproducible map. Thank you for your check in the amount of \$15.00 for the additional irrigation recording fees.

It will be necessary for you to specify a specific amount of water to be appropriated from Majorie's Well for irrigation purposes. If you intend to irrigate 67.8 acres, a quantity of 0.85 cubic foot of water per second would be adequate and you may use this figure in item 2 of the application.

I have used information from your previous application numbered G-6407 along with the information given on your most recent filing and have partially completed a new form for your inspection. If you agree that this superseding application correctly describes the project that you wish to carry out, please sign it in the space provided under item 18 and return it along with your original application numbered G-6586.

I am returning your application for correction and completion. The application is endorsed so that in order to retain its priority date, it must be received in this office on or before January 14, 1975.

Very truly yours,

THOMAS E. SHOOK Assistant

TES:cdp Encl. Receipt No. 43093 Lawrence Iverson Silver Lake, OR 97638

Dear Mr. Iverson:

Your application for a permit to appropriate 400 to 450 gallons of water per minute from Marjories Well for the irrigation of 67.8 acres has been received along with a reproducible map, and the fees of \$19.50. The application has been filed as number G-6586.

A specific amount of water to be appropriated from Marjories Well for irrigation purposes must be given in item 2 of the application.

Your map shows your well as being 1,120 feet south and 1,360 feet west from the northeast corner of Section 19, Township 28 South, Range 15 East, W.M. If you agree, the information given on lines 1, 2, and 3 of item 4 of your application will have to be deleted and replaced with the description as shown on your map.

It is also necessary to complete item 12 by listing the section number within which your project is located.

Please sign the application in the space provided under item 18 of the application.


Your application requires an examination fee of \$15.00 in addition to an irrigation recording fee for 67.8 acres of \$19.50. We have applied \$19.50 to your application; however an additional \$15.00 is required to complete the fees.

I am returning your application and reproducible map for correction and completion. The application is endorsed so that in order to retain its priority date, it must be received in this office on or before November 18, 1974.

Very truly yours,

THOMAS E. SHOOK Assistant

TES:cdp Enc. Receipt No. 41769



JUL2 1974 STATE ENGINEER SALEM, OREGON

Permit No. G. Superseded

APPLICATION FOR A PERMIT

To Appropriate the Ground Waters of the State of Oregon

I, LAWRENCE IVERSON (Name of applicant)
of DILYER LAKE county of LAKE
state of O R = (-0 N), do hereby make application for a permit to appropriate the following described ground waters of the state of Oregon, SUBJECT TO EXISTING RIGHTS:
If the applicant is a corporation, give date and place of incorporation
1. Give name of nearest stream to which the well, tunnel or other source of water development is
situated NO LIVE STREAM. (Name of stream)
tributary of
2. The amount of water which the applicant intends to apply to beneficial use is the cubic feet per second or 100.08.45.0 gallons per minute.
3. The use to which the water is to be applied is RAISE ALFALFA HAY
AND PASTURE 1/20 A South 4. The well or other source is located 200 ft. West from the Sec 19.
4. The well or other source is located RED. ft and 1360 ft. West from the Sec 19.
corner of Section 13 hel 17 - NV/4-18 - Dec 17- 80-1815
200ft N Mulation (Expreserable, give distance and bearing to section corner)
1/20 ft South + 1360 ft west & Saction 19-T28-Runge 15-FA
being within the NW/4-NE/4 of Sec. 19, Twp. 28, R. 15,
W. M., in the county of LAKE
5. The MAIN LINE to be 1155 ft. miles
in length, terminating in the SW14-SE14 of Sec. 18, Twp. 28,
R
6. The name of the well or other works is manjonies Well
DESCRIPTION OF WORKS
7. If the flow to be utilized is artesian, the works to be used for the control and conservation of the supply when not in use must be described.
8. The development will consist of the well having a diameter of 12 inches and an estimated depth of 257 feet. It is estimated that 120 ft
feet of the well will require casing. Depth to water table is estimated

idgate. At hea	dgate: width on	top (at water line	2)	Jeet; wiath on bottom
	feet; depth of	water	feet; grade	feet fall per one
ousand feet.				
(b) At	n	niles from headga	te: width on top (at water lin	ne)
	feet; width on	bottom	feet; depth of wate	er feet,
ade	feet fall	per one thousand	l feet.	
(c) Length	of pipe,	ft.; size	at intake in.; in	size at ft.
om intake	in.; s	ize at place of us	e in.; differe	nce in elevation between
take and place	of use,	ft. Is !	grade uniform?	Estimated capacity,
			e 75 H.P. Pum 40 ft setting ine to be used 75 H.1	-
difference in	or stream chann elevation betwee	et, give the distar	and the ground surface at th	he source of development
e difference in	elevation betwee	n the stream bed	and the ground surface at the	he source of development
e difference in	elevation betwee	n the stream bed	and the ground surface at the	he source of development
12. Locatio	on of area to be i	rrigated, or place	and the ground surface at the section 19 of use Missiland f	T 28-Range
12. Location Township N. or S.	on of area to be i	rrigated, or place	section 19 of use Musiclack f	T 28-Range
12. Location Township N. or S.	on of area to be i	rrigated, or place	of use Misseleck forty-sere Tract 33.9. 400cres.	T 28-Range
12. Location Township N. or S.	on of area to be i	rrigated, or place	of use Misseleck forty-sere Tract 33.9. 400cres.	T 28-Range
12. Location Township N. or S.	on of area to be i	rrigated, or place	of use Misseleck forty-sere Tract 33.9. 400cres.	T 28-Range
12. Location Township N. or S.	on of area to be i	rrigated, or place	of use Misseleck forty-sere Tract 33.9. 400cres.	T 28-Range
12. Location Township N. or S.	on of area to be i	rrigated, or place	of use Misseleck forty-sere Tract 33.9. 400cres.	T 28-Range
12. Location Township N. or S.	on of area to be i	rrigated, or place	of use Misseleck forty-sere Tract 33.9. 400cres.	T 28-Range
12. Location Township N. or S.	on of area to be i	rrigated, or place	of use Misseleck forty-sere Tract 33.9. 400cres.	T 28-Range
12. Location Township N. or S.	on of area to be i	rrigated, or place	of use Misseleck forty-sere Tract 33.9. 400cres.	T 28-Range
12. Location Township N. or S.	on of area to be i	rrigated, or place	of use Misseleck forty-sere Tract 33.9. 400cres.	T 28-Range
12. Location Township N. or S.	on of area to be i	rrigated, or place Section SW 4 SE4 SE4-SE4	of use Misseleck forty-sere Tract 33.9. 400cres.	T 28-Range

	MUNICIPAL SUPPLY—		
	13. To supply the city of		
	in county, having a presen	t population of	
	and an estimated population of in 1	9	
	ANSWER QUESTIONS 14, 15, 16, 17	AND 18 IN ALL CASES	
	14. Estimated cost of proposed works, \$ 14.0		to plan
	15. Construction work will begin on or before	as been formed and will take sever	
	16. Construction work will be completed on or be	efore July 8-1974.	
	17. The water will be completely applied to the p	roposed use on or before July 15-197	7.4.
	18. If the ground water supply is supplemental cation for permit, permit, certificate or adjudicated r	to an existing water supply, identify any ap	pli-
	applicant. This is an extender an explicant	get already filed	2
	The state of the s	ausoul Such to	
	Remarks: In Frue office	from 1973 -	
	to inigoted acres in	Section 19- 7285-1	Parge.

~	STATE OF OREGON, ss.		
74 NEEF	County of Marion, This is to certify that I have examined the forego		
5 19	This is to certify that I have examined the forego	oing application, together with the accompany	ing
SEP 2 5 1974	This is to certify that I have examined the foregon the same for correction of the same for correction of the same for correction of the same for s	and completion	
,	In order to retain its priority, this application mus	st be returned to the State Engineer, with corr	ec-
174	January 14 75 WITNESS my hand this 174 day of Ser		
9 18	January 14 75		
NOV 1 9 1974		rember ,1974 ,74	
0)			
	CHI	RIST. WHEEDER	
		STATE ENGINE	ER

ASSISTANT

PERMIT

This is to certify that I have examined the foregoing application and do hereby grant the same, $SUBJECT\ TO\ EXISTING\ RIGHTS$ and the following limitations and conditions:

							eater which co			
or source	e of app	ropriation, or	r its equ	ivalent i	n case	of rotatio	n with other	water users,	from	
Ti	re use to	which this t	water is-	to be ap	plied is					
If	for irrig	gation, this a	ppropria	tion shal	ll be lin					
or its eq	uivalent	for each acr	e irrigat	ted and	shall be	further	limited to a di	iversion of n	ot to exce	ed
acre feet	рет аст	e for each ac	re irriga	ited duri	ng the	irrigation	season of eac	h year;		
						•••••••				

							y be ordered b			
the work Th line, ade Th	s shall i e works quate to e permi	nclude prope constructed determine	er cappin shall in water le stall and	ig and co clude an evel eler l maintai	ontrol i air lir vation i in a we	valve to pose and presin the we serve to the western t	h good praction of the water of the water of the second of	ste of groun r an access p	d water. ort for mo	easuring
Th	e priori	tu date of thi	e narmit	ie						
		A. Processor and the second								
							ompleted on o			
Con	mplete (application of	f the wa	ter to the	e propo	sed use sl	nall be made o	n or before	October 1,	19
WI	TNESS	my hand thi	s	day	of		•••••••••••••••••		19	
									STATE E	NGINEER
			he	, mc		1		of	· ·	
Application No. G- 6586 Permit No. G-Supersedad	PERMIT	WATERS OF THE STATE OF OREGON	is instrument was first received in the	of the State Engineer at Salem, Oregon. 2nd day of July	, at 11:45 o'clock A. M.	ned to applicant:	ved:	orded in book No	STATE ENGINEER	inage Basin No(.3. page

Dr

Application 10. 4-6041

Application No. 6-6047 Permit No. Silver Like - One. may 5/1973 EGET State Engineer OfficeTATE EN Thomas E. Shork. Salem - Oregon -Dear Mr. Shook. The land I am asking for a permit to irrigate from this well isn't in the Silver Like. Irrigation Ilist. I have now before me a map where the West boundaries were. Changel in 1964. This map shows the Corrected boundances and I am sure if you look you will find one in your. Voffice. This map was received & stamp by The State Engineer Sept 25-1964 under application No R 39517, 40206 & Permit no R-4461,

So it isn't supplemental irrigation
Gam also inclosing a map.

drawn to an even foot scale.

as your request.

Lawrence Tueron.

Silver Lahe - Oregon.