11/4/84000						
	Applicati	ion No. G G 4410			FEES PAID	
Name DON S. ORLANDO				Date	Amount	Receipt No.
By ORLANDO TROUT CREEK RANCH	Peri	nit No. G. G. 4156				9206
Address Andrews Fields	Certifica	ate No. 51251		6 19-68		2647 # G 4409
Oregon 97710				8-22-48	T:T./	11123
010801 //120	Strea	am Index, Page No. 11-30	•			
		39/35-25 K			Manual Company of the	NED.
Date filed May 27, 1968		Tracing in file no. G-	4409	Date	Amount	Check No.
Priority August 22, 1968						
Action suspended until	Date	To Whom	SIGNMENTS	Address	Volum	ne Page
Returned to applicant	,,,,,,,,,,,,,,,,,,,,,,,,,,,,,,,,,,,,,,,					
Date of approval February 14, 1969				***************************************		
CONSTRUCTION			REMARKS			
Date for beginning February 14, 1970	4.97 cfs fr	rom a well (Trout Creek) for t	the supplemen	tal irrigation	of 397.2 ac	cres
Date for completion October 1, 1970			***************************************			
Extended to	NOV 4 19	70 CARD FOR B				
		971 CARD FOR C				
Date for application of waterOctober 1, 1971	***********************	JUL 1 2 1982		•••••		
Extended to	T-13784	A POA, POU V.131, P. 786				
PROSECUTION OF WORK	••••••					
Form "A" filedStarted						
Form "B" filed Nov 3 1971	***************************************		***************************************	***************************************		
Form "C" filed 1764 3 1971	***************************************			•••••••••••••••••••••••••••••••••••••••		
FINAL PROOF	***************************************		***************************************			
Blank mailed JUN 1 1 1982						
Proof received						
Date certificate issued NOV 2 2 1982						

SP\*44008-119

e -		Application No. G 4416
For	NOTICE OF COMPLETION OF CONSTRI	ICTION
WZ.	I, DON S. ORLANDO OF CONSTRU	TEANCH
1 - 7 O	I, DON J. CIGHANDO OF CICHANDO TROOT GLEECH	ie holder of Permit No. 6 4/56
5 Oth a	appropriate the public waters of the state of Oregon, completed the content on the 30 day of 000 me, 1968	onstruction of the works described
N	Remarks:	
ATE	Remarks:  If the works have less capacity than described in the permit, or you have definitely	abandoned part of the proposed development, you
stoule	ould so state in order that our records may not be unnecessarily encumbered.	
(0)		
	IN WITNESS WHEREOF, I have hereunto set my hand this 31	day of OCT , 1971  (Address) 97710
	Fill out, detach and mail to the State Engineer, Salem, Oregon 97310, when constr	ruction work is completed.
whice Cert	IMPORTANT—This form is a notice to the State Engineer that permittee is relich the water has actually been applied to the intended use under the terms of certificate of Water Right will be issued based on the extent of the quantity and use and survey which will be made in response to the filing of this Form C.	the permit. Permittee is cautioned that
ron T	OTE: In the case of an irrigation permit, this Form C should not be mailed to the scribed in the permit, which it is intended to irrigate under this permit at an Fill out, detach and mail to the State Engineer, Salem, Oregon 97310, when all of	y time, has actually been irrigated.
1112	2	Application No. 6 4410
WKZO	NOTICE OF COMPLETE APPLICATION OF WATER TO	
IGIN VGIN		reanch - ne holder of Permit No. G 4156
H S Lito. a	appropriate the public waters of the state of Oregon, completely appli	ed the waters to a beneficial use in
P S Make	cordance with the terms of said permit, on the 30 day of	JUNE 1969
1		
Fo	Remarks:	
0		
(		6
	IN WITNESS WHEREOF, I have hereunto set my hand this	day of OCT , 19.7/
>	Son Mando Juldo	Cregon 97710
	(Signature of Applicant)	(Addross)
STATE OF THE PARTY OF	the second of the contract of	AAAAAAAAAAAAAAA



Water Resources Department

North Mall Office Building 725 Summer St NE, Suite A Salem, OR 97301 Phone 503 986-0900 Fax 503 986-0904

August 2, 2024

Oregon Desert Land Trust C/O Brent Fenty 2843 NW Lolo Dr. Bend, OR 97703

Green Fields III, LLC 1 Embarcadero Center, Suite 3860 San Francisco, CA 94111

REFERENCE: Transfer Application T-13784

Enclosed is a copy of the final order approving your water right transfer application.

The time allowed to complete the transfer is specified in the final order. YOU SHOULD GIVE PARTICULAR ATTENTION TO THE TIME LIMIT. The water right for any portion of the authorized change in character of use or change in place of use NOT carried out within the time allowed will be lost.

An extension of the time limit can be allowed <u>only</u> upon a showing that diligent effort has been made to complete the actual change(s) within the time allowed.

You are required to hire a Certified Water Rights Examiner (CWRE) to complete a Claim of Beneficial Use report and map which must be submitted to this Department within one year of the date you complete the change(s) or within one year of the completion date authorized in the transfer final order, whichever occurs first.

If you have any questions related to the approval of this transfer, you may contact your caseworker, Arla Davis, by telephone at (503) 979-3129 or by e-mail at Arla.l.davis@water.oregon.gov.

Sincerely,

Elyse D. Richman

Water Rights Services Support

Elype Richman

Transfers and Conservation Section

CC:

Donald (dally) S. Swindlehurst, Watermaster Dist. # 10 (via email)

Nancy Rorick, Agent

Harney County Planning Department, Local Government

Enclosure

# OF THE STATE OF OREGON

In the Matter of Transfer Application	)	FINAL ORDER
T-13784, Harney County	)	APPROVING A CHANGE IN POINTS OF
	)	APPROPRIATION AND A CHANGE IN
	)	PLACES OF USE

#### Authority

Oregon Revised Statutes (ORS) 537.705 and 540.505 to 540.580 establish the process in which a water right holder may submit a request to transfer the point of appropriation, place of use, or character of use authorized under an existing water right. Oregon Administrative Rules (OAR) Chapter 690, Division 380 implement the statutes and provides the Department's procedures and criteria for evaluating transfer applications.

#### Applicants

OREGON DESERT LAND TRUST C/O BRENT FENTY 2843 NW LOLO DRIVE BEND, OR 97703

GREEN FIELDS III, LLC 1 EMBARCADERO CENTER SUITE 3860 SAN FRANCISCO, CA 94111

#### **Findings of Fact**

- On July 29, 2021, PUEBLO MOUNTAIN LAND COMPANY, LLC, ATTN: DUANE GRANT and OREGON DESERT LAND TRUST, C/O BRENT FENTY filed an application to change the points of appropriation and to change the places of use under Certificates 46665, 51251, 81390, and 92999. The Department assigned the application number T-13784.
- Notice of the application for transfer was published on August 31, 2021, pursuant to OAR 690-380-4000. No comments were filed in response to the notice.
- On September 8, 2023, the Department approved an assignment of Transfer Application T-13784 from Pueblo Mountain Land Company, LLC, Duane Grant, to Green Fields III, LLC.

This final order is subject to judicial review by the Court of Appeals under ORS 183.482. Any petition for judicial review must be filed within the 60-day time period specified by ORS 183.482(1). Pursuant to ORS 536.075 and OAR 137-003-0675, you may petition for judicial review or petition the Director for reconsideration of this order. A petition for reconsideration may be granted or denied by the Director, and if no action is taken within 60 days following the date the petition was filed, the petition shall be deemed denied.

- 4. On February 26, 2024, the Department mailed a copy of the draft Preliminary Determination proposing to approve Transfer Application T-13784 to the applicants. The draft Preliminary Determination cover letter set forth a deadline of March 27, 2024, for the applicants to respond. The applicants requested that the Department proceed with issuance of a Preliminary Determination and provided the necessary information to demonstrate that the applicants are authorized to pursue the transfer.
- On April 16, 2024, the agent for the applicant requested the completion date of Transfer Application T-13784 be extended due the complexity of the project pursuant to OAR 690-380-5140 (3). The Department has extended the completion date of the transfer to October 1, 2029.
- 6. On June 7, 2024, the Department issued a Preliminary Determination proposing to approve Transfer Application T-13784 and sent a copy to the applicants. Additionally, notice of the Preliminary Determination for the transfer application was published in the Department's weekly notice on June 11, 2024, and in the Burns Times Herald newspaper on June 12 and 19, 2024, pursuant to ORS 540.520 and OAR 690-380-4020. No protests were filed in response to the notice.
- 7. The first right to be transferred is as follows:

Certificate: 46665 in the name of MRS. J. E. CALDERWOOD (perfected under Permit

G-3487)

Use: SUPPLEMENTAL IRRIGATION OF 44.8 ACRES

Priority Date: SEPTEMBER 23, 1966

monty buter ber rember 25, 1500

Rate: 0.56 CUBIC FOOT PER SECOND

Limit/Duty: The amount of water used for irrigation, together with the amount secured

under any other right existing for the same lands, shall be limited to ONE-EIGHTIETH of one cubic foot per second per acre, or its equivalent for each acre irrigated, and shall be further limited to a diversion of not to exceed 3.0

acre-feet per acre for each acre irrigated during the irrigation season of each

year.

Source: A WELL, a tributary of TROUT CREEK

#### Authorized Point of Appropriation:

Twp	Rng	Mer	Sec	Q-Q	Measured Distances
39 S	36 E	WM	31	NE SW	350 FEET SOUTH AND 50 FEET EAST FROM THE NW CORNER OF THE NE'S SW'A OF SECTION 31

#### Authorized Place of Use:

Twp	Rng	Mer	Sec	Q-Q	Acres
39 S	35 E	WM	36	SE NE	17.4
39 S	35 E	WM	36	NESE	27.4

8. Transfer Application T-13784 proposes to move the authorized point of appropriation approximately 2.31 miles northwest from the existing point of appropriation to:

Twp	Rng	Mer	Sec	Q-Q	Measured Distances
39 S	35 E	WM	23	SW SE	SW6 - 5 FEET NORTH AND 2250 FEET WEST FROM THE SE CORNER OF SECTION 23

9. Transfer Application T-13784 also proposes to change the place of use of the right to:

Twp	Rng	Mer	Sec	Q-Q	Acres
39 S	35 E	WM	23	NE SE	25.9
39 5	35 E	WM	23	SE SE	2.7
39 S	35 E	WM	26	NE NE	9.1
39 S	35 E	WM	26	NENE	7.1
				Total	44.8

10. The portion of the second right to be transferred is as follows:

Certificate:

51251 in the name of ORLANDO TROUT CREEK RANCH (perfected under

Permit G-4156)

Use:

SUPPLEMENTAL IRRIGATION OF 16.1 ACRES

Priority Date: AUGUST 22, 1968

Rate:

0.2 CUBIC FOOT PER SECOND

Limit/Duty:

The amount of water used for irrigation, together with the amount secured under any other right existing for the same lands, shall be limited to ONE-EIGHTIETH of one cubic foot per second per acre, or its equivalent for each acre irrigated, and shall be further limited to a diversion of not to exceed 3.0 acre-feet per acre for each acre irrigated during the irrigation season of each

Source:

A WELL, a tributary of TROUT CREEK

#### Authorized Point of Appropriation:

Twp	Rng	Mer	Sec	Q-Q	Measured Distances
39 S	35 E	wM	25	NW SE	2500 FEET NORTH AND 1830 FEET WEST FROM THE SE CORNER OF SECTION 25

#### Authorized Place of Use:

	SUPP	LEMENT	AL IRRI	GATION	
Twp	Rng	Mer	Sec	Q-Q	Acres
39 S	35 E	WM	24	SW NE	. 2.1
39 S	35 E	WM	24	NENW	4.0
39 S	35 E	WM	24	SE NW	10.0
				Total	16.1

11. Transfer Application T-13784 proposes to move the authorized point of appropriation approximately 1.21 miles northwest from the existing point of appropriation to:

Twp	Rng	Mer	Sec	Q-Q	Measured Distances
39 Ś	35 E	WM	23	SW SE	SW6 - 5 FEET NORTH AND 2250 FEET WEST FROM THE SE CORNER OF SECTION 23

12. Transfer Application T-13784 also proposes to change the place of use of the right to:

	SUPP	LEMENT	AL IRRIC	GATION	
Twp	Rng	Mer	Sec	Q-Q	Acres
395	35 E	WM	23	SESE	16.1

13. The portion of the third right to be transferred is as follows:

Certificate:

81390 in the name of LORIN SHERBURN AND WILLIS E. STAFFORD

(perfected under Permit G-8135)

Use:

**IRRIGATION OF 104.1 ACRES** 

Priority Date: DECEMBER 19, 1977

Rate:

1.3 CUBIC FEET PER SECOND FROM WELL 1

Limit/Duty:

The amount of water used for irrigation, together with the amount secured

under any other right existing for the same lands, is limited to ONE-

EIGHTIETH of one cubic foot per second per acre, or its equivalent for each acre irrigated, and shall be further limited to a diversion of not to exceed 3.0 acre-feet per acre for each acre irrigated during the irrigation season of each year. This right is limited to any deficiency in the available supply of

any prior right existing for the same land.

Source:

WELL 1, in the TROUT CREEK BASIN

#### Authorized Point of Appropriation:

Twp	Rng	Mer	Sec	Q-Q	Measured Distances
39 S	35 E	WM	23	SE SW	WELL 1 - 280 FEET NORTH AND 1620 FEET EAST FROM THE SW CORNER OF SECTION 23

#### Authorized Place of Use:

		IRRIG	ATION		
Twp	Rng	Mer	Sec	Q-Q	Acres
39 S	35 E	WM	23	SW NE	1.1
39 S	35 E	WM	23	SE NW	15.0
39 S	35 E	WM	23	NW SE	16.7
39 S	35 E	WM	23	NE SW	1.3
39 S	35 E	WM	26	NW NE	11.5
39 S	35 E	WM	26	SW NE	11.0
39 S	35 E	WM	26	NE NW	26.0
39 S	35 E	WM	26	SE NW	21.5
				Total	104.1

14. Transfer Application T-13784 proposes to move the authorized point of appropriation approximately 0.26 mile east from the existing point of appropriation to:

Twp	Rng	Mer	Sec	Q-Q	Measured Distances
39 S	35 E	WM	23	SW SE	SW6 - 5 FEET NORTH AND 2250 FEET WEST FROM THE SE CORNER OF SECTION 23

15. Transfer Application T-13784 also proposes to change the place of use of the right to:

	IRRIGATION									
Twp	Rng	Mer	Sec	Q-Q	Acres	Proposed Change	POA resulting from T-13784			
39 S	35 E	WM	23	SW NE	0.5	POU	SW5 (WELL 1)			
39 S	35 E	WM	26	SE NE	7.1	POU/POA	SW6			
39 S	35 E	WM	26	SW NE	26.5	POU/POA	SW6			
39 5	35 E	WM	26	NW NE	11.5	POA	SW6			
39 5	35 E	WM	26	SW NE	11.0	POA	SW6			
395	35 E	WM	26	NENW	26.0	POA	SW6			
395	35 E	WM	26	SE NW	21.5	POA	SW6			
				Total	104.1					

16. The fourth right to be transferred is as follows:

Certificate: 92999 in the name of PUEBLO MOUNTAIN LAND CO. LLC (perfected under

Permit G-23)

Use: IRRIGATION OF 79.4 ACRES AND SUPPLEMENTAL IRRIGATION OF 20.0

**ACRES** 

Priority Date: AUGUST 25, 1955

Rate: 1.24 CUBIC FEET PER SECOND

Limit/Duty: The amount of water used for irrigation, together with the amount secured

under any other right existing for the same lands, is limited to ONE-EIGHTIETH of one cubic foot per second, or its equivalent for each acre irrigated, and shall be further limited to a diversion of not to exceed 3.0 acre-feet per acre for each acre irrigated during the irrigation season of

each year.

Source: TWO WELLS in TROUT CREEK BASIN

### Authorized Points of Appropriation:

Twp	Rng	Mer	Sec	Q-Q	Measured Distances
39 S	35 E	WM	23	SE SW	WELL SW5 - 280 FEET NORTH AND 1620 FEET EAST FROM THE SW CORNER OF SECTION 23
39 S	35 E	WM	26	NW NE	WELL SW6 - 100 FEET SOUTH AND 3530 FEET EAST FROM THE NW CORNER OF SECTION 26

#### Authorized Place of Use:

		INNIG	ATION		
Twp	Rng	Mer	Sec	Q-Q	Acres
39 S	35 E	WM	23	NE SW	3.8
39 S	35 E	WM	23	SE SW	24.7
39 S	35 E	WM	23	NW SE	26.0
39 S	35 E	WM	23	SW SE	20.0
39 S	35 E	WM	26	NE NW	4.9
				Total	79.4

	SUPP	LEMENT	AL IRRI	GATION	
Twp	Rng	Mer	Sec	Q-Q	Acres
39 S	35 E	WM	23	SW SE	20.0

 Transfer Application T-13784 proposes to move one of the authorized points of appropriation of (WELL SW6), with approximate distances from the existing points of appropriation, to:

Twp	Rng	Mer	Sec	Q-Q	Measured Distances	Distance from Authorized Wells in miles
39 S	35 E	WM	23	SW SE	SW6 - 5 FEET NORTH AND 2250 FEET WEST FROM THE SE CORNER OF SECTION 23	WELL SW5 - 0.26 mi WELL SW6 - 0.11 mi

18. Transfer Application T-13784 also proposes to change the place of use of the right to:

	IRRIGATION									
Twp.	Rng	Mer	Sec	Q-Q	Acres	Proposed Change	POA resulting from T-13784			
39 S	35 E	WM	23	SE SW	3.7	POU	SW6			
395	35 E	WM	23	SE SW	6.8	POU	SW5			
39 S	35 E	WM	23	NW SE	22.4	POU	SW6			
39 S	35 E	WM	23	SW SE	7.0	POU	SW6			
39 S	35 E	WM	26	SW SE	3.3	POU	SW6			
39 5	35 E	WM	26	NW NE	28.5	POU	SW6			
39 S	35 E	WM	26	SE NE	3.3	POU	SW6			
39 S	35 E	WM	26	NE NW	4.4	POU	SW6			
	1			Total	79.4					

SUPPLEMENTAL IRRIGATION									
Twp	Rng	Mer	Sec	Q-Q	Acres	Proposed Change	POA resulting from T-13784		
39 S	35 E	WM	23	SW SE	5.5	POU	SW6		
39 S	35 E	WM	24	SW SE	12.8	POU	SW6		
39 S	35 E	WM	23	SE SE	0.6	POU	SW6		
39 5	35 E	WM	26	NE NE	1.1	POU	SW6		
				Total	20.0				

# Transfer Review Criteria [OAR 690-380-0100(14), 690-380-4010(2) and OAR 690-380-2110(2)]

- 19. Water has been used within the last five years according to the terms and conditions of the rights. There is no information in the record that would demonstrate that the rights are subject to forfeiture under ORS 540.610.
- A water delivery system sufficient to use the full amount of water allowed under the
  existing rights were present within the five-year period prior to submittal of Transfer
  Application T-13784.
- 21. The water rights are subject to transfer as defined in ORS 540.505(4) and OAR 690-380-0100(14).
- 22. The proposed points of appropriation develop groundwater from the same aquifer as the authorized points of appropriation, as required by OAR 690-380-2110(2).

- 23. The proposed changes, as conditioned, would not result in enlargement of the rights.
- The proposed change, as conditioned, would not result in injury to other existing water rights.
- 25. All other application requirements are met.

#### Conclusions of Law

The change in points of appropriation and change in places of use proposed in Transfer Application T-13784 are consistent with the requirements of ORS 537.705 and 540.505 to 540.580 and OAR 690-380-5000.

#### Now, therefore, it is ORDERED:

- The change in points of appropriation and change in places of use proposed in Transfer Application T-13784 are approved.
- The right to the use of the water is restricted to beneficial use at the place of use described and is subject to all other conditions and limitations contained in Certificates 46665, 51251, 81390, and 92999 and any related decree.
- 3. Water right Certificates 46665 and 92999 are cancelled.
- Approval of this transfer application does not constitute nor grant legal access onto or through another person's property for purposes of accessing the new point of appropriation or the new place of use.
- Water right Certificates 51251 and 81390 are cancelled. New certificates will be issued describing those portions of the rights not affected by this transfer.
- Under Certificate 46665, the quantity of water diverted at the new point of appropriation (SW6) shall not exceed the quantity of water lawfully available at the original point of appropriation.
- Under Certificate 51251, the quantity of water diverted at the new point of appropriation (SW6) shall not exceed the quantity of water lawfully available at the original point of appropriation.
- Under Certificate 81390, the quantity of water diverted at the new point of appropriation (SW6) shall not exceed the quantity of water lawfully available at the original point of appropriation (WELL 1).
- Under Certificate 92999, the quantity of water diverted at the new point of appropriation (SW6) shall not exceed the quantity of water lawfully available at the original points of appropriation (WELL SW6).

- Water shall be acquired from the same aquifer (water source) as the original points of appropriation.
- The former places of use of the transferred rights shall no longer receive water under the rights.
- 12. Water use measurement conditions:
  - a. Before water use may begin under this order, the water user shall install a totalizing flow meter, or, with prior approval of the Director, another suitable measuring device, at each point of appropriation (new and existing).
  - b. The water user shall maintain the meters or measuring devices in good working order.
  - c. The water user shall allow the Watermaster access to the meters or measuring devices; provided however, where the meters or measuring devices are located within a private structure, the Watermaster shall request access upon reasonable notice.
- 13. Full beneficial use of the water shall be made, consistent with the terms of this order, on or before October 1, 2029. A Claim of Beneficial Use prepared by a Certified Water Right Examiner shall be submitted by the applicant to the Department within one year after the deadline for completion of the changes and full beneficial use of the water.
- After satisfactory proof of beneficial use is received, new certificates confirming the rights transferred will be issued.

Dated in Salem, Oregon on

AUG 0 2 2024

Lisa J. Jaramillo, Transfer and Conservation Section Manager, for

IVAN GALL, DIRECTOR

Oregon Water Resources Department

Mailing date: AUG 0 5 2024



Water Resources Department

North Mall Office Building 725 Summer St NE, Suite A Salem, OR 97301 Phone 503 986-0900 Fax 503 986-0904 www.oregon.gov/owrd

August 2, 2024

Lorin Sherburn 19497 Fields Denio Rd. Fields, OR 97710

Willis E. Stafford 1110 Laughlin Rd. Prineville, OR 97754

RE: Water Right Certificate 97614 - Remaining Right

The enclosed water right may be appurtenant to land you own. This water right certificate describes the water right that remains UNCHANGED as a result of Transfer Application T-13784.

The enclosed document (Certificate 97614) does NOT confirm the validity or status of the water right regarding the provisions of Oregon Revised Statute 540.610 pertaining to forfeiture or abandonment.

Please feel free to call the Department's Customer Service Group at (503) 986-0801, if you have any questions.

Sincerely,

Elyse Richman

Water Right Services Support

Elipe Riohman

Transfers and Conservation Section



Water Resources Department

North Mall Office Building 725 Summer St NE, Suite A Salem, OR 97301 Phone 503 986-0900 Fax 503 986-0904 www.oregon.gov/owrd

August 2, 2024

Orlando Trout Creek Ranch 20780 Boyce Lane Saratoga, CA 95070

RE: Water Right Certificate 97613 - Remaining Right

The enclosed water right may be appurtenant to land you own. This water right certificate describes the water right that remains UNCHANGED as a result of Transfer Application T-13784.

The enclosed document (Certificate 97613) does NOT confirm the validity or status of the water right regarding the provisions of Oregon Revised Statute 540.610 pertaining to forfeiture or abandonment.

Please feel free to call the Department's Customer Service Group at (503) 986-0801, if you have any questions.

Sincerely,

Elyse Richman

Water Right Services Support

Elype Richman

Transfers and Conservation Section

#### STATE OF OREGON

#### **COUNTY OF HARNEY**

#### CERTIFICATE OF WATER RIGHT

THIS CERTIFICATE ISSUED TO

LORIN SHERBURN 19497 FIELDS DENIO RD FIELDS, OR 97710

WILLIS E. STAFFORD 1110 LAUGHLIN RD PRINEVILLE, OR 97754

confirms the right to use the waters of 6 WELLS in the TROUT CREEK BASIN for IRRIGATION OF 775.8 ACRES AND SUPPLEMENTAL IRRIGATION of 31.0 ACRES.

This right was perfected under Permit G-9287. The date of priority is DECEMBER 19, 1977. The amount of water to which this right is entitled is limited to an amount actually used beneficially, and shall not exceed 10.09 CUBIC FEET PER SECOND; BEING 0.42 FROM WELL 1, 2.39 CFS FROM WELL 2, 2.37 CFS FROM WELL 3, 2.0 CFS FROM WELL 4, 0.39 CFS FROM WELL 5, AND 2.52 CFS FROM WELL 6, or its equivalent in case of rotation, measured at the well. This right is limited to any deficiency in the available supply of any prior right existing for the same land.

#### The wells are located as follows:

Twp	Rng	Mer	Sec	Q-Q	Measured Distances
39 S	35 E	WM	23	SE SW	WELL 1 - 280 FEET NORTH AND 1620 FEET EAST FROM THE SW CORNER OF SECTION 23
39 S	35 E	WM	27	NE NE	WELL 2 - 960 FEET SOUTH AND 110 FEET WEST FROM THE SW CORNER OF SECTION 23
39 5	35 E	WM	23	NW SW	WELL 3 - 2300 FEET NORTH AND 250 FEET EAST FROM THE SW CORNER OF SECTION 23
39 S	35 E	WM	22	NE SW	WELL 4 - 2280 FEET NORTH AND 320 FEET WEST FROM THE S1/4 CORNER OF SECTION 22
39 S	35 E	WM	23	NW NE	WELL 5 - 1310 FEET SOUTH AND 50 FEET EAST FROM THE N1/4 CORNER OF SECTION 23
39 S	35 E	WM	22	SE SW	WELL 6 - 690 FEET NORTH AND 30 FEET WEST FROM THE S1/4 CORNER OF SECTION 22

The amount of water used for irrigation, together with the amount secured under any other right existing for the same lands, is limited to ONE-EIGHTIETH of one cubic foot per second per acre, or its equivalent for each acre irrigated, and shall be further limited to a diversion of not to exceed 3.0 FOR IRRIGATION for each acre per acre for each acre irrigated during the irrigation season of each year. This right is limited to any deficiency in the available supply of any prior right existing for the same land. The use shall conform to such reasonable rotation system as may be ordered by the proper state officer.

T-13784.11.81390.alu Page 1 of 3 Certificate 97614

A description of the place of use to which this right is appurtenant is as follows:

		SHERB	ORN		
	PRIMARY	IRRIGA	TION -	WELL 1	
Twp	Rng	Mer	Sec	Q-Q	Acres
39 S	35 E	WM	23	SE NW	1.8
39 S	35 E	WM	23	NE SW	5.0
39 S	35 E	WM	23	SW SW	5.6
39 S	35 E	WM	23	SE SW	6.4
39 S	35 E	WM	23	NW SE	0.5
39 S	35 E	WM	26	NE NW	4.1
39 S	35 E	WM	26	NW NW	0.3
39 S	35 E	WM	26	SE NW	10.1
				Total	33.8

		SHERBO	ORN		
	PRIMARY	IRRIGA"	TION -	WELL 2	
Twp	Rng	Mer	Sec	Q-Q	Acres
39 5	35 E	WM	21	SE SE	0.3
39 S	35 E	WM	22	SE SE	16.4
39 S	35 E	WM	23	SW SW	11.6
39 S	35 E	WM	26	NE NW	4.3
39 S	35 E	WM	26	NW NW	39.7
39 S	35 E	WM	26	SW NW	29.6
39 S	35 E	WM	26	SE NW	0.6
39 S	35 E	WM	27	NE NE	40.0
39 S	35 E	WM	27	NW NE	10.8
39 S	35 E	WM	27	SW NE	4.0
39 S	35 E	WM	27	SE NE	33.6
				Total	190.9

		SHERE	BORN		
	PRIMAR	RY IRRIGA	ATION -	- WELL 3	
Twp	Rng	Mer	Sec	Q-Q	Acres
39 S	35 E	WM	22	SE NE	26.8
39 S	35 E	WM	22	NE SE	38.4
39 S	35 E	WM	22	NW SE	0.5
39 S	35 E	WM	22	SE SE	10.0
39 S	35 E	WM	23	SW NW	35.6
39 S	35 E	WM	23	SE NW	6.4
39 S	35 E	WM	23	NE SW	14.3
39 S	35 E	WM	23	NW SW	40.0
39 S	35 E	WM	23	SW SW	16.8
39 S	35 E	WM	23	SE SW	0.7
				Total	189.5

		SHERB	ORN		
	PRIMAR	Y IRRIGA	TION -	WELL 4	
Twp	Rng	Mer	Sec	Q-Q	Acres
39 S	35 E	WM	22	SW NE	19.0
39 5	35 E	WM	22	SW NW	5.2
395	35 E	WM	22	SE NW	30.9
39 S	35 E	WM	22	NE SW	38.1
39 S	35 E	WM	22	NW SW	12.4

395	35 E	WM	22	SW SW	0.1
39 5	35 E	WM	22	SE SW	14.0
39 5	35 E	WM	22	NW SE	33.6
39 S	35 E	WM	22	SW SE	6.4
				Total	159.7

		SHERB	ORN		
	PRIMAR	Y IRRIGA	TION -	WELL 6	
Twp	Rng	Mer	Sec	Q-Q	Acres
39 S	35 E	WM	21	SE NE	7.6
39 S	35 E	WM	21	NE SE	12.4
39 S	35 E	WM	21	SE SE	0.3
39 S	35 E	WM	22	SW NW	8.8
39 \$	35 E	WM	22	NW SW	22.0
39 S	35 E	WM	22	SW SW	0.1
39 S	35 E	WM	22	SE SW	16.0
39 S	35 E	WM	22	SW SE	13.6
39 S	35 E	WM	27	NW NE	25.2
39 S	35 E	WM	27	SW NE	13.2
39 S	35 E	WM	27	NE NW	35.2
39 S	35 E	WM	27	NW NW	3.1
39 S	35 E	WM	27	SW NW	16.0
39 S	35 E	WM	27	SE NW	28.4
				Total	201.9

	LIDDLESAES	STAFF		N – WELL 5	
2	UPPLEIVIE	VIALIKK	IGATIO	N - WELL 3	
Twp	Rng	Mer	Sec	Q-Q	Acres
39 S	35 E	WM	14	NW SE	9.6
39 5	35 E	WM	14	SW SE	9.6
39 S	35 E	WM	23	NW NE	11.8
				Total	31.0

This certificate describes that portion of water right Certificate 81390, State Record of Water Right Certificates, NOT modified by the provisions of an order of the Water Resources Director entered AUG 0 2 2024 , approving Transfer Application T-13784.

The issuance of this superseding certificate does not confirm the status of the water right in regard to the provisions of ORS 540.610 pertaining to forfeiture or abandonment.

The right to the use of the water for the above purpose is restricted to beneficial use on the lands or place of use described.

WITNESS the signature of the Water Resources Director, affixed

AUG 0 2 2024

Lisa J. Jaramillo Transfer and Conservation Section Manager, for

IVAN GALL, DIRECTOR

Oregon Water Resources Department

T-13784 rr 81390 ald

Page 3 of 3 Recorded in State Record of Water Right Certificate 97614

#### STATE OF OREGON

#### COUNTY OF HARNEY

#### CERTIFICATE OF WATER RIGHT

THIS CERTIFICATE ISSUED TO

ORLANDO TROUT CREEK RANCH 20780 BOYCE LANE SARATOGA, CA 95070

confirms the right to use the waters of A WELL, a tributary of TROUT CREEK, for PRIMARY IRRIGATION of 4.8 acres and SUPPLEMENTAL IRRIGATION of 181.2 ACRES.

This right was perfected under Permit G-4156. The date of priority is AUGUST 22, 1968. The amount of water to which such right is entitled and hereby confirmed, for the purposes aforesaid, is limited to an amount actually beneficially used for said purposes, and shall not exceed 2.33 cubic feet per second.

#### The well is located as follows:

Twp	Rng	Mer	Sec	Q-Q	Measured Distances
39 S	35 E	WM	25	NW SE	2500 FEET NORTH AND 1830 FEET WEST FROM THE SE CORNER OF SECTION 25

The amount of water used for irrigation, together with the amount secured under any other right existing for the same lands, shall be limited to ONE-EIGHTIETH of one cubic foot per second, per acre, or its equivalent for each acre irrigated, and shall be further limited to a diversion of not to exceed 3.0 acre-feet per acre for each acre irrigated during the irrigation season of each year; and shall conform to such reasonable rotation system as may be ordered by the proper state officer.

A description of the place of use to which this right is appurtenant is as follows:

Twp	Rng	Mer	Sec	Q-Q	Acres
39 S	35 E	WM	24	NE SW	1.2
39 S	35 E	WM	24	SE SW	1.2
39 S	35 E	WM	24	NW SE	1.2
39 S	35 E	WM	24	SW SE	1.2
				Total	4.8

	SUPP	LEMENTA	L IRRIGA	ATION	
Twp	Rng	Mer	Sec	Q-Q	Acres
39 S	35 E	WM	24	SW NE	3.5
39 \$	35 E	WM	24	SE NW	9.5
39 S	35 E	WM	24	NE SW	40.0
39 S	35 E	WM	24	SE SW	40.0
39 5	35 E	WM	24	NE SE	4.6
39 S	35 E	WM	24	NW SE	40.0

T-13784.rr.51251.ald

Page 1 of 2

Certificate 97613

Twp	Rng	Mer	Sec	Q-Q	Acres
39 S	35 E	WM	24	SW SE	40.0
39 5	35 E	WM	24	SE SE	3.6

This certificate describes that portion of water right Certificate 51251, State Record of Water Right Certificates, NOT modified by the provisions of an order of the Water Resources Director entered AUG 0 2 2024 \_\_\_, approving Transfer Application T-13784.

The issuance of this superseding certificate does not confirm the status of the water right in regard to the provisions of ORS 540.610 pertaining to forfeiture or abandonment.

The right to the use of the water for the above purpose is restricted to beneficial use on the lands or place of use described.

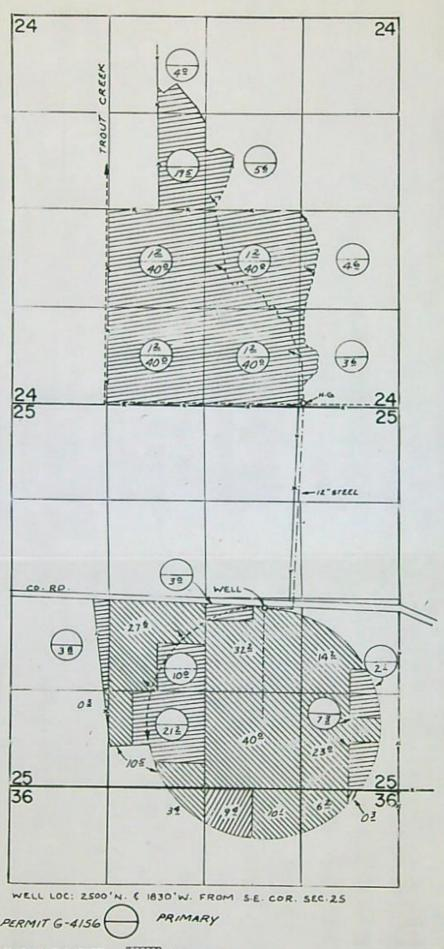
WITNESS the signature of the Water Resources Director, affixed AUG 0 2 2024

Lisa J. Jaramillo, Transfer and Conservation Section Manager, for

IVAN GALL, DIRECTOR

Oregon Water Resources Department

# T.39S.R.35E.W.M.



PERMIT G-4156

PERMIT G-4155 PRIMARY SUPPLEMENTAL

FINAL PRODURVEY

UNDER Apple 6-4409 G-4155 G-4410 G-4156

DON S. ORLANDO - TROUT CR. RANCH JUNER 76 R. MUCKEN

600-10-GP 7

RECEIVED SP'35674-60

SEP 29 1982 STATE OF OREGON WATER RESOURCES DEPT.

COUNTY OF

HARNEY

SALEM, OREGON

# Proof of Appropriation of Water

ORLANDO TROUT CREEK RANCH

of 20780 Boyce Lane, Saratoga has applied beneficially the waters of a well

, State of California 95070 ,

for the purpose of a tributary of Trout Creek primary irrigation of 4.8 acres and supplemental irrigation of 197.3 acres

under Permit No. G-4156 and that the use of said waters has been completed under the terms of said permit; that the priority of the right dates from

that the amount of water for the purposes aforesaid, has been actually beneficially used in the amount of

2.53 cubic feet per second

or its equivalent in case of rotation, measured at the point of diversion from the well. The well is located in the NW 1/4 SE 1/4, Section 25, T39S, R35E, WM; 2,500 feet North and 1,830 feet West from SE Corner, Section 25

The amount of water used for irrigation, together with the amount secured under any other right existing for the same lands, shall be limited to one-eightiethof one cubic foot per second per acre, or its equivalent for each acre irrigated and shall be further limited to a diversion of not to exceed 3 acre-feet per acre for each acre irrigated during the irrigation season of each year;

conform to such reasonable rotation system as may be ordered by the proper state officer. A description of the place of use under the right, and to which such right is appurtenant, is as follows:

SEE NEXT PAGE

I have read the above and foregoing proof of appropriation of water; I know the contents thereof, and that the facts therein stated are true.

IN WITNESS WHEREOF, I have hereunto set my hand this 27th day of Vestember

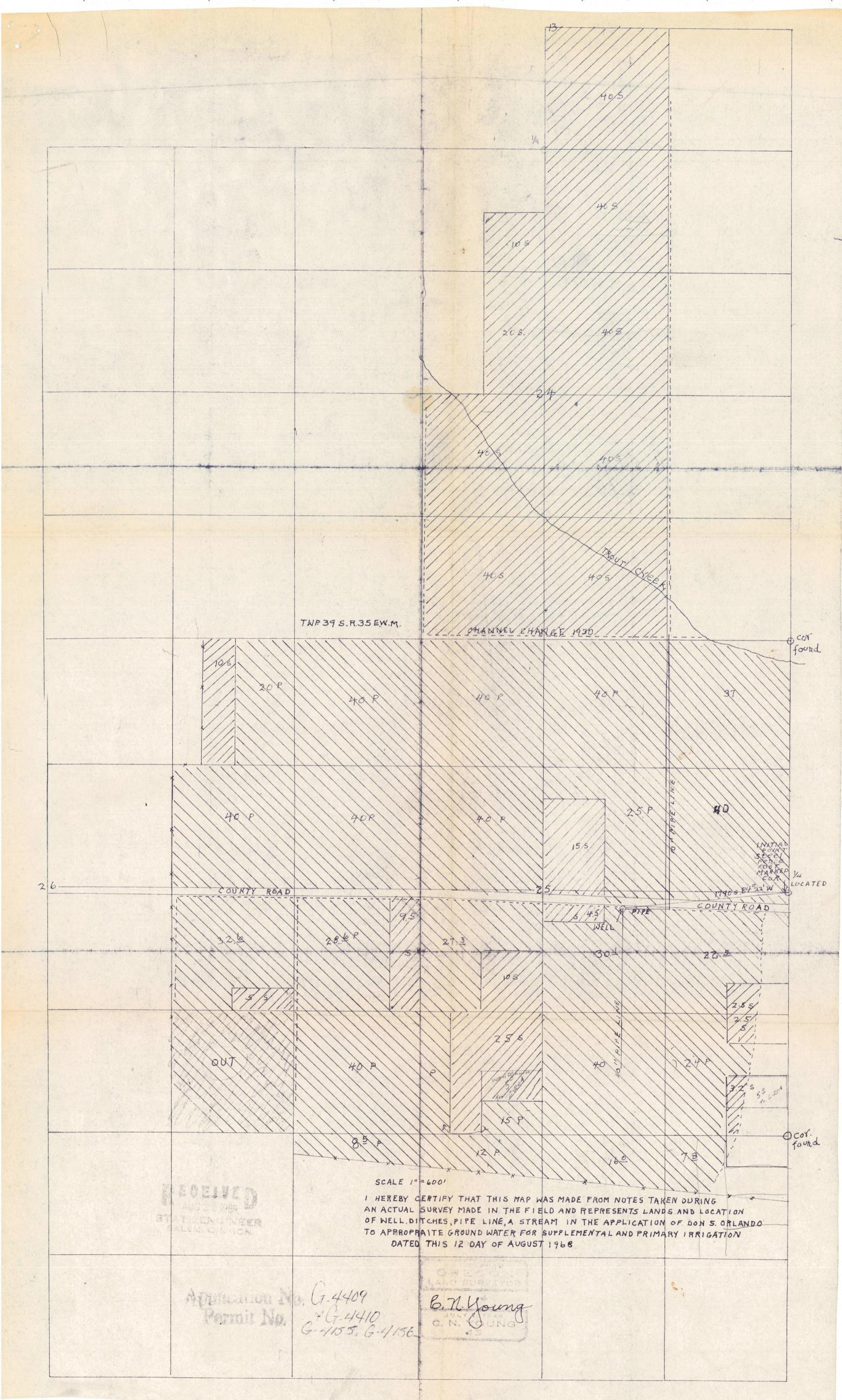
## PRIMARY IRRIGATION

1.2 acres NE 1/4 SW 1/4 1.2 acres SE 1/4 SW 1/4 1.2 acres NW 1/4 SE 1/4 1.2 acres SW 1/4 SE 1/4 Section 24

## SUPPLEMENTAL IRRIGATION

5.6 acres SW 1/4 NE 1/4
4.0 acres NE 1/4 NW 1/4
19.5 acres SE 1/4 NW 1/4
40.0 acres NE 1/4 SW 1/4
40.0 acres SE 1/4 SW 1/4
4.6 acres NE 1/4 SE 1/4
40.0 acres SW 1/4 SE 1/4
40.0 acres SW 1/4 SE 1/4
3.6 acres SE 1/4 SE 1/4
Section 24

Township 39 South, Range 35 East, WM



### AFFIDAVIT

I, Don S. Orlando, being first duly sworn, depose and say that I have had occasion to be upon and observe the following described real property several times during the irrigation season of each year since the summer of 1965:

E½ W½ SE¼ SW¼,

NE¼ SE¼ SW¼,

N½ NW¼ NW¼ SE¾

of Section 25;

NW¼ NW¼ NE¾

of Section 36,

Township 39 South, Range 35 East, WM;

that since the summer of 1975 no water has been used from Trout Creek for irrigation of the aforesaid lands; and that in the event a hearing becomes necessary in a proceeding for cancellation of the water rights from Trout Creek for irrigation of said lands I will testify to my knowledge of nonuse of water from Trout Creek on said lands.

Dated at Salem, Oregon this 8th day of January, 1982.

on Orlando

Subscribed and sworn to before me this 8th day of January, 1982.

Samuel R Allina Notary public for Oregon

My commission expires Oct 13 1984



### AFFIDAVIT

I, Don S. Orlando of Orlando Trout Creek Ranch, being first duly sworn, depose and say that Orlando Trout Creek Ranch is the owner of record of certain real property in Harney County, Oregon, described as:

E¼ NW¼ SW¼,

Most S'ly 1 acre of
 NE¼ NE¼ SW¼,

SE¼ NE¼ SW¼

S½ SE¼ NE½ SE¼,

N½ NE¾ SE¼ SE¼,

S½ SE¼ SE¼ SE¼

of Section 25;

N½ NE¼ NE¼ NE¼ of Section 36,

Township 39 South, Range 35 East, WM.

and the water rights appurtenant thereto for appropriation of water from Trout Creek; that Orlando Trout Creek Ranch has abandoned any and all interest in and to said water rights and requests the same be canceled from the records.

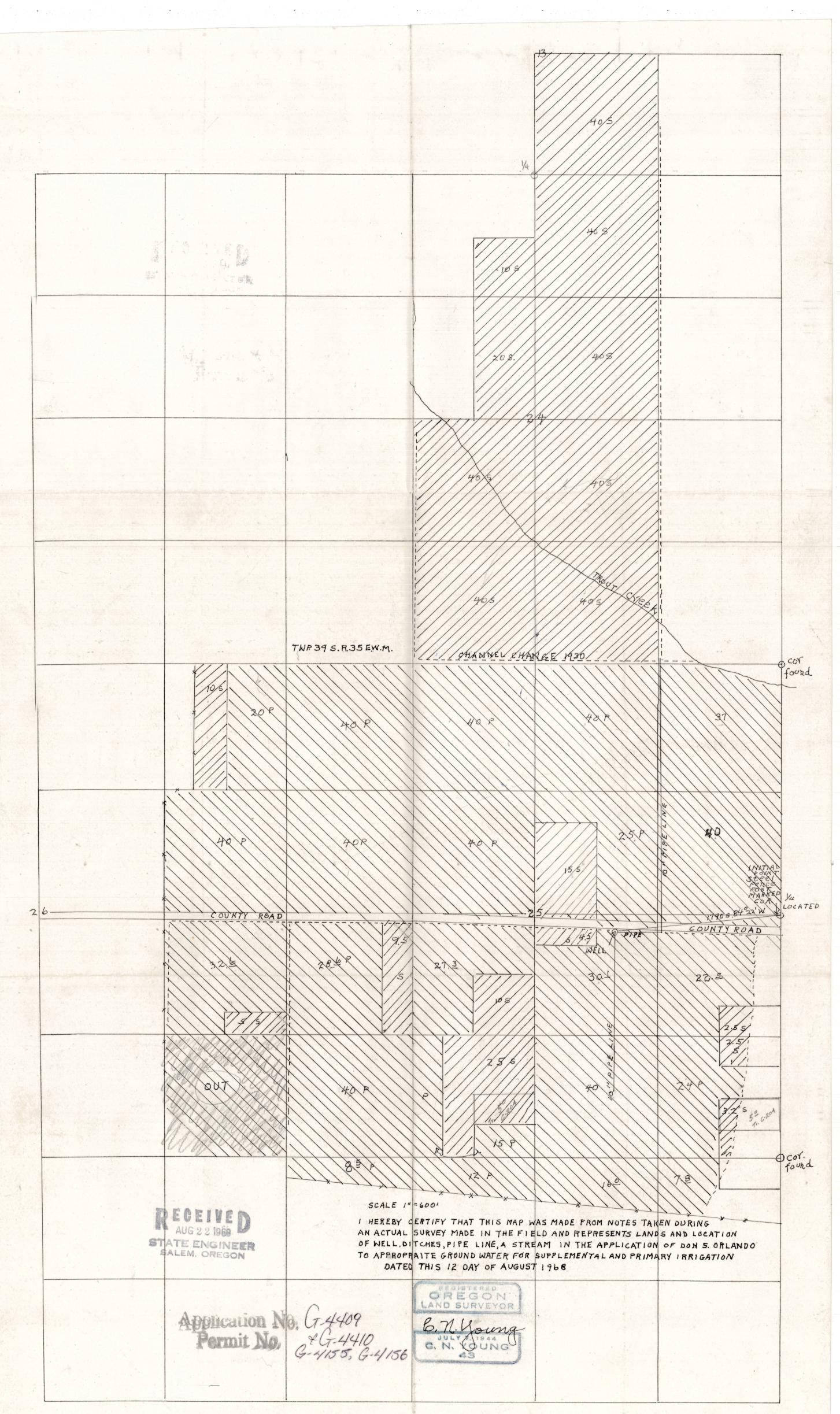
Dated and signed at Salem, Oregon this 8th day of January, 1982.

for Orlando Trout Creek Ranch

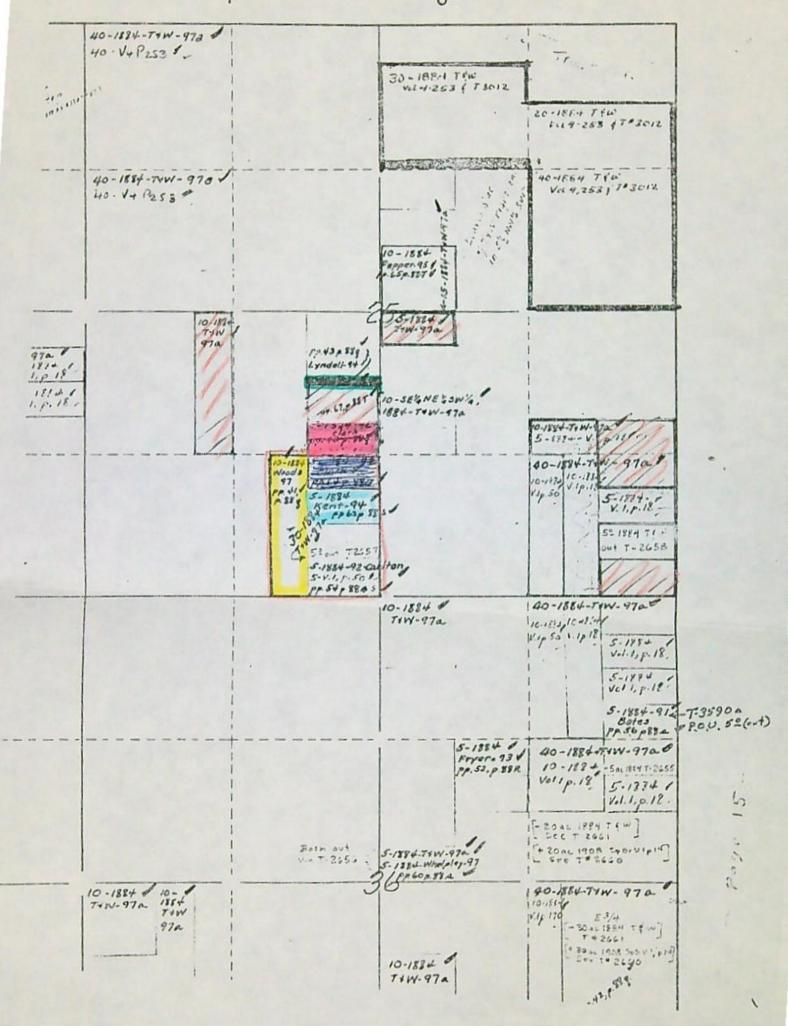
Subscribed and sworn to before me this 8th day of January, 1982.

SEAL

My commission expires August 8, 1984



# Township 395 Range 22 E



STATE OF OREGON ) ss
County of )
(I, We),
, being first duly sworn, depose and say that
(I, we) have personal knowledge that the water right appurtenant to the lands
located in SE4 SW4, Section 25, T. 39 S., R. 35 E., W.M., in the County of
Harney, Oregon, said water right issued in the name of William Kent, evidencing
the right to the use of water from Trout Creek, as established by decree of
Circuit Court, Harney County, entered February 23, 1916, has not been used
upon the above described lands or from this source for a period of five or
more successive years or from to
(I, We) have lived in the vicinity of these lands and have had
occasion to view these lands for the past years and know of (my, our)
own personal knowledge that these lands have not been
from the above mentioned stream for years.
In event of a hearing before the Water Resources Director concerning
the above referred to water right on the subject of abandonment and nonuse,
(I, we) will testify to the facts as set forth in this affidavit.
IN WITNESS WHEREOF, (I, we) have hereunto set (my, our) hand(s)
this, 1980.
Subscribed and sworn to before me this day of
, 1980
N-4 5 1 2 2 6 6
Notary Public of Oregon
My Commission expires

STATE OF OREGON ) ss County of )
(I, We),
, being first duly sworn, depose
and say that (I, we) have personal knowledge that the water right appurtenant
to the lands located in SE4 SW4, Section 25, T. 39 S., R. 35 E., W.M., in the
County of Harney, Oregon, said water right issued in the name of Blanche Lyndall,
evidencing the right to the use of water from Trout Creek as established by decre
of Circuit Court, Harney County, entered February 23, 1916, has not been used
upon the above described lands or from this source for a period of five or more
successive years or from until
(I, We) have lived in the vicinity of these lands and have had
occasion to view these lands for the past years and know of (my, our)
own personal knowledge that these lands have not been
from the above mentioned stream for years.
In event of a hearing before the Water Resources Director concerning
the above referred to water right on the subject of abandonment and nonuse,
(I, we) will testify to the facts as set forth in this affidvait.
IN WITNESS WHEREOF, (I, we) have hereunto set (my, our) hand(s)
this, 1980.
Subscribed and sworn to before me this day of
, 1980.
Notary Public of Oregon
My Commission expires

STATE OF OREGON )	
County of ) ss	
(I, We),	
(1, WE),	
	, being first duly sworn, depose and
say that (I, we) have personal knowledge	ge that the water right appurtenant to the
lands located in NE% SW%, Section 25,	T. 39 S., R. 35 E., W.M., in the County
of Harney, Oregon, said water right is	sued in the name of Lawrence Clark,
evidencing the right to the use of water	er from Trout Creek, as established by
decree of Circuit Court, Harney County	, entered February 23, 1916, has not been
used upon the above described lands or	from this source for a period of five or
more successive years or from	until
(I, We) have lived in the vio	cinity of these lands and have had
occasion to view these lands for the pa	ast years and know of (my, our)
own personal knowledge that these lands	s have not been
from the above mentioned stream for	years.
In event of a hearing before	the Water Resources Director concerning
the above referred to water right on the	he subject of abandonment and nonuse,
(I, we) will testify to the facts as so	et forth in this affidavit.
IN WITNESS WHEREOF, (I, we)	have hereunto set (my, our) hand(s)
this day of	, 1980.
Subscribed and sworn to befo	re me this day of
	Notary Public of Oregon
	My Commission expires

STATE OF OREGON ) ss County of )		
(I, We),		
, being	first duly sworn, depose and	
say that (I, we) have personal knowledge that th	ne water right appurtenant to	
the lands located in S12, Section 25, T. 39 S., F	R. 35 E., W.M., in the County of	
Harney, Oregon, said water right issued in the name of C.E. Thomas and L.W.		
Walter, transferres American Land and Livestock	Company, evidencing the right	
to the use of water from Trout Creek, as establi	shed by decree of Circuit Court	
Harney County, entered February 23, 1916, has no	ot been used upon the described	
lands or from this source for a period of five or more successive years or from until		
(I, We) have lived in the vicinity of		
occasion to view these lands for the past		
personal knowledge that these lands have not bee		
from the above mentioned stream for year	·S.	
In event of a hearing before the Water		
the above referred to water right on the subject	of abandonment and nonuse,	
(I, we) will testify to the facts as set forth i	n this affidavit.	
IN WITNESS WHEREOF, (I, we) have hereu	into set (my, our) hand(s)	
this, 198	00.	
_		
Subscribed and sworn to before me this	day as	
, 1980.	uay or	
, ,500.		
Notar	ry Public of Oregon	
My Co	ommission expires	

STATE OF OREGON ) SS	
County of	
(I, We),	
, being	first duly sworn, depose and say
that (I, we) have personal knowledge that t	the water right appurtenant to the
lands located in SE4 SW4, Section 25, T. 39	S., R. 35 E., W.M., in the
County of Harney, Oregon, said water right	issued in the name of Clarence
Clark, evidencing the right to the use of w	water from Trout Creek as estab-
lished by decree of Circuit Court, Harney C	County, entered February 23, 1916,
has not been used upon the above described	lands or from this source for a
period of five or more successive years or	from until
(I, We) have lived in the vicinit	cy of these lands and have had
occasion to view these lands for the past _	years and know of (my, our)
own personal knowledge that these lands have	ve not been
from the above mentioned stream for	_years.
In event of a hearing before the	Water Resources Director concerning
the above referred to water right on the su	bject of abandonment and nonuse,
(I, we) will testify to the facts as set for	orth in this affidavit.
IN WITNESS WHEREOF, (I, we) have	hereunto set (my, our) hand(s)
this day of	<u> </u>
Subscribed and sworn to before me	this day of
, 1980.	
	Notary Public of Oregon

My Commission expires

STATE OF OREGON	ss	
County of	)	
(1,	We),	
		hoing first d.l days and a
that (I, we) have	personal knowledge that	_, being first duly sworn, depose and say the water right appurtenant to the lands
		39 S., R. 35 E., W.M., in the County of
		n the name of Michael J. Woods, evidencing
		Branch of Trout Creek, as established
		, entered February 23, 1916, has not been
used upon the abo	ve described lands or fro	om this source for a period of five or
more successive y	ears or from	until
		cinity of these lands and have had
occasion to view	these lands for the past	years and know of (my, our) own
personal knowledg	e that these lands have	not been
from the above me	ntioned stream for	years.
In e	vent of a hearing before	the Water Resources Director concerning
the above referre	d to water right on the	subject of abandonment and nonuse, (I, we)
vill testify to t	he facts as set forth in	this affidavit.
IN W	ITNESS WHEREOF, (I, we)	have hereunto set (my, our) hand(s)
this da	y of	, 1980.
Subs	cribed and sworn to before	re me this day of
	, 1980.	
		Notary Public of Oregon
		My Commission expires

MEMO TO: Bill Beal, Watermaster DATE: August 6, 1981

FROM:

Jim Carver Jim C.

REFERENCE: Files G-4409 and G- 4410

Here is a copy of an affidavit we received through Don Orlando, Trout Creek Ranch, in connection with what are claimed to unused water rights from Trout Creek on lands he is covering with a center pivot sprinkler.

Before we go any further with this, we need a copy of the Assessor's map for the St of Section 25, T 39 S, R 35 E, together with deed record information as to who owns what in the south half of the section.

# RECEIVED

STATE OF CHEGON

County of Harney

AUG 3 1981
WATER RESOURCES DEPT
SALEM, OREGON

We, Rolph. D KERR & Dolly Holloway
, being first duly sworn, depose and
say that (we) have personal knowledge that the water right appurtenant to
the lands located in S1, Section 25, T. 39 S., R. 35 E., W.M., in the County of
Harney, Oregon, said water right issued in the mame of C.E. Thomas and L.W.
Walter, transferres American Land and Livestock Company, evidencing the right
to the use of water from Trout Creek, as established by decree of Circuit Court,
Harney County, entered February 23, 1916, has not been used upon the described
lands or from this source for a period of seven or more successive years.
(We) have lived in the vicinity of these lands and have had occasion to view these lands for the past 16 years and know of (our)
personal knowledge that these lands have not been irrigated
from the above mentioned stream for seven years.
In event of a hearing before the Water Resources Director concerning
the above referred to water rights on the subject of abandonment and nonuse,
(we) will testify to the facts as set forth in this affidavit.
IN WITNESS WHEREOF, (we) have hereunto set (our) hand(s)
this 25 day of 1/4 . 1981.
Folh & Kerr Dolly Holloway
Subscribed and s orn to before me this day of
<u>Suly</u> , 1981.
The Manney

Orlando Trout Creek Ranch

20780 BOYCE LANE SARATOGA CA 95070

( LOS

Notary Public of Oregon

My Commission expires 2-26-84

1				
A CONTRACTOR OF THE PARTY OF TH	Tom 5.  DATE 8/12 TIME 4:10			
	WHILE YOU WERE OUT			
	Don Orlando CALLED			
	Fields			
	PHONE 495-2212			
I	TELEPHONED IN PERSON TO SEE YOU			
	PLEASE CALL WANTS TO SEE YOU			
	WILL CALL AGAIN RETURNED YOUR CALL			
	application No.			
	G-4409			
	G-4410			
	"adverse use"			
	Please call 8/13 a.m.			
	TAKEN BY			
	ACID.			

Surface right has not been use of for 5t years. D. Orlando Will submit statement to that effect. He said a neighbor also kas personol Knowledge of nonuse I intend to sent forms so they can prepare officiality Also, send proof for permit 6-4156 care elle une sens



# Water Resources Department MILL CREEK OFFICE PARK

555 13th STREET N.E., SALEM, OREGON 97310

PHONE

378-8508 or 1-800-452-7813

February 9, 1981

Don S. Orlando Orlando Trout Creek Ranch Fields, OR 97710

REFERENCE: Files G-4409 and G-4410

Dear Mr. Orlando:

We have been holding action on your files pending reply to my letter dated September 24, 1980.

Will you please advise us as to the progress being made toward completing the required information.

We made a survey of the project in June of 1976 and we will have to issue a certificate of water right confirming the use prior to June 1981. If we are unable to meet this deadline, another survey of your project will be made because it will be more than five years since the survey was made. As you are aware, a water right remains valid indefinately but is subject to forfeiture by failure to exercise the right for five successive years. We should not confirm a water right more than five years after a survey has been made

Sincerely,

THOMAS E. SHOOK Water Rights Engineer

TES:wpc 3848 A 2

# Monday May 1977

8:00	Report on file
8:30	6-4410
9:00	ONLY Well irrigates
9:30	
10:00	land south of road
10:30	
11:00	Has Thut Creek
11:30	, ,
12:00	night been
1:00	, , , , , ,
1:30	adaudones ?
2:00	8
2:30	-1
3:00	5-38 · 9-80
3:30	Bolt Man Said
4:00	unlikely Trout Creek
4:30	water used 5 of road
5:00	0



# Water Resources Department MILL CREEK OFFICE PARK

555 13th STREET N.E., SALEM, OREGON 97310

PHONE 378-8508 or 1-800-452-7813

September 24, 1980

Don S. Orlando Orlando Trout Creek Ranch Fields, Oregon 97710

Dear Mr. Orlando:

REFERENCE: File number G-4409 and G-4410

Here are forms to be used as guides in preparing your affidavits of personal knowledge of nonuse of the old Trout Creek water rights. We will need at least two parties to submit affidavits for each right in question. Please have your own affidavits typed. Do not used the forms I have enclosed.

The information I have given you is probably confusing. I have enclosed a map showing the lands in question. The colors on the map represent the right described on the affidavit with the corresponding in the upper left hand corner. Please note, the map represents the location of the original Trout Creek water rights and as you are aware over the years we have received applications requesting changes in place of use.

If the information is still confusing, please call me at our toll-free number 1-800-452-7813.

Sincerely,

THOMAS E. SHOOK Water Rights Engineer

TES:wpc 2303A





## Water Resources Department

#### MILL CREEK OFFICE PARK

555 13th STREET N.E., SALEM, OREGON 97310

PHONE 378-8508

August 7, 1980

File No. G-4409 G-4410

Don S. Orlando Orlando Trout Creek Ranch Fields, OR 97710

Dear Mr. Orlando:

We have been holding action on your files for over a year pending a reply to my letter of April 11, 1979.

It was my understanding you were going to furnish us ownership maps to provide the cancellation of a portion of the earlier water rights or to submit a transfer requesting a change in place of use.

Further action will be held on this file for a reasonable length of time pending your reply.

Sincerely,

Thomas E. Shook Water Rights Engineer

TES:1rs



## Water Resources Department

#### MILL CREEK OFFICE PARK

555 13th STREET N.E., SALEM, OREGON 97310

PHONE 378-8508

April 11, 1979

File No. G-4409 G-4410

Don S. Orlando Orlando Trout Creek Ranch Fields, OR 97710

Dear Mr. Orlando.

We are prepared to send you the findings of our survey made during the summer of 1976 in connection with your ground water permit No. G-4155. There are a couple of problems that will have to be resolved first, however.

Our records show existing water rights from Trout Creek for some of the lands you irrigate in Section 36, Township 39 South, Range 35 East, W. M. We should have brought this information to your attention before the permit was issued. I apologize for the oversight. The areas in question are shown in red on the enclosed map. Please compare it with your permit map.

The 0.3 acre within the NE¼ NE¾ of Section 36 was not included in your application, but perhaps Mr. Young unintentionally left this area out. If your well is the only source of supply within the circle, the 0.3 acre will have to be canceled. Also, the 9.4 acres within the NW¼ NE¾ of Section 36 enjoys a water right from Trout Creek and this will have to be canceled before we can proceed with your permit G-4155 towards the final certificate of water right.

If you will advise us of the lands you own within the N½ NE½ of Section 36, Township 39 South, Range 35 East, W. M. by sending a description as shown on your deed, we will prepare an affidavit of abandonment. This will allow us to clear our records of the old rights and then we can send the proof of appropriation of water for your approval.

We will also send you findings of our survey for your permit G-4156. Please note, only the area shown on the map hachured in Section 24 can be allowed under the proof of this permit because the primary source, Trout Creek, is not used south of the county road in Section 25, Township 39 South, Range 35 East, W. M. You will have to submit an application for a new permit to irrigate the unhachured area within the circle system in Section 25 if you wish to establish a legal right for this area.

Further action will be held on these files for a reasonable length of time pending your reply.

Sincerely,

Thomas E. Shook, Water Rights Engineer



# Water Resources Department

## MILL CREEK OFFICE PARK

555 13th STREET N.E., SALEM, OREGON 97310

PHONE 378-8508

September 28, 1978

File No. G-4409 G-4410

Don S. Orlando Orlando Trout Creek Ranch Fields, OR 97710

Dear Mr. Orlando,

We are preparing to send you the findings of the survey made during the summer of 1976 in connection with your ground water permits numbered G-4155 and G-4156.

Our engineer has reported that the well is the only source of supply for the lands south of the county road in Sections 25 and 36. I have enclosed a portion of a map showing the area in question.

Will you please advise us as to whether or not the primary source of supply from Trout Creek is being used and will continue to be used on the lands described in your permits?

Further action will be held on your file for a reasonable length of time pending your reply.

Sincerely,

Thomas E. Shook Water Rights Engineer

TES/dw



### STATE ENGINEER

#### WATER RESOURCES DEPARTMENT

1178 CHEMEKETA STREET N.E. • SALEM, OREGON • 97310 • Phone 378-3739

Bon S. Orlando Orlando Trout Creek Ranch Fields, OR 97710 November 8, 1971

G-4410

Bear Sir:

This will acknowledge receipt of your notice to the effect that complete application of water has been made under permit No.  $_{G-4156}$ .

Pursuant to your report and in line with the general practice of this office, a survey will be made at a later date.

After this survey, proof may be made and certificate issued covering the actual use of water as found by the engineer. In case of irrigation, any lands described in the permit that have not been irrigated will be automatically eliminated from the water right.

In the meantime, the permit which you hold will be valid evidence of the water right in question so long as you continue to use the water.

Very truly yours

CHRIS L. WHEELER State Engineer

Form 128

reo

February 26, 1969

Don S. Orlando Orlando Trout Creek Hanch Andrews Oregon 97710

G-4409 G-4410

G-4409, permit No. G-4155, application No. G-4410, permit No. G-4155 with a blue rint.

September 6, 1968

Don S. Orlando Orlando Trout Creek Ranch Indrews Oregon 97710

Dear Sir:

This will acknowledge receipt of the returned applications No. G-4409 and G-4410, superseding applications, map, and the fees of \$6.15 for application No. G-4409 for which our receipt No. 11122 is enclosed and \$4.47 for application No. G-4410 for which our receipt No. 11123 is enclosed. These applications have received the new dates of priority of August 22, 1968.

These applications are now in satisfactory form for approval by issuance of permits.

Very truly yours,

CHRIS L. WHEELER State Engineer

By Larry W. Jebousek Assistant

LWJ:dlw
Enclosures
cc: C. N. Young
County Surveyor
Burns, Oregon 97720

August 26, 1968

Mr. Don S. Orlando Andrews Oregon 97710

Dear Mr. Orlando:

In response to your request, I have checked the files and Mr. Young did return your applications Nos. G-4409 and G-4410 on August 22, 1968. Therefore, they were reinstated and given a new date of priority on that date.

There have not been any intervening filings in the vicinity of your well; therefore the change in priority is not material. Under the law I have no choice even if it were material, but to give them the new priority as of the date they were received.

Very truly yours,

CHRIS L. WHEELER State Engineer

CLW:eh

August 20, 1968

Don J. Orlando Orlando Trout Creek Ranch Indrews Oregon 97710

Dear Sir:

Your applications to. 6-14-09 and G-14-10, which were returned to you for completion and correction, endorsed so that in order to retain their dates of priority should have been returned to this office on or before tugust 19, 1968, have not been received.

They have, therefore, lost their priority but may be reinstated and given a new priority date as of the day they are again received.

Very truly yours,

State Engineer

By Larry ... Jebousek ssistant

LMJ:ks

G-4409 G-4410 G-3681 G-1949

July 26, 1968

Conn and Lynch Attorneys at Law 620 North First Street Lakeview, Oregon 97630

ATTENTION: Theodore R. Conn

Dear Mr. Conn:

I am enclosing a certified true copy of permit No. G-3487 issued to Mrs. J. E. Calderwood as requested.

Applications G-4409 and G-4410 were filed May 27, 1968 by Don S. Orlando for a permit to appropriate 3000 gallons per minute from a well for irrigation of 744 acres and for a permit to appropriate 3000 gallons per minute from a well for supplemental irrigation of 300 acres. These applications were not complete and not accompanied by the required map so were returned to the applicant on June 19, 1968 for completion, and they have not yet been returned to us. If you wish, we will furnish copies when these applications are returned.

The only water well report we have for a well drilled in Sec. 31, T. 39 S., R. 36 E., except for the Calderwood well, is for Columbus Groves and is enclosed. No permit exists for appropriation of ground water from this well, but the report indicates this was drilled for domestic use.

C. D. Morris was issued permit No. 5-1791 for the appropriation of water from a well in the SWA NEA, Sec. 31, T. 39 S., R. 36 E. and this was assigned to James E. Calderwood. We do not have a water well report for this well.

There are no permits for appropriation of ground water for use in Secs. 25 and 36, T. 39 S., R. 35 E.

Our receipt No. 10731 for the \$10.00 you submitted is enclosed. The fee for the documents enclosed is \$3.00. If no other copies are required we will refund the balance of \$7.00.

Very truly yours,

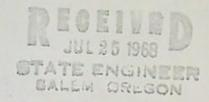
CHRIS L. WHEELER State Engineer

Trevor Jones Assistant

TJ:slh Enclosures

MAILING ADDRESS: POST OFFICE BOX 351 PHONE 947-2196

July 24, 1968



Ir. Chris Wheeler State Engineer 516 Public Service Building Salem, Oregon 97310

Dear Chris:

Enclosed find my check in the sum of \$10 for which please send me copies of the application and permit and, if completed, final proof on a well owned by a man by the name of Orville Orlando in Section 25 of Township 39 South, Range 35 E.W.H., which may have a number of G4409 or G4410; also a log of a well located in Section 31, Township 39 South, Range 36 E.W.H., which should be in the SWk NFk and drilled by Dale Morris.

I also would like certified copy of Application G3681, Permit No. G3487, dated September 23, 1966.

Very truly yours,

CONN & LYNCH

By: THEODORE R. CONN

TRC:ak

Enclosura

June 19, 1968

Don J. Orlando Orlando Trout Creek Ranch Andrews Cregon 97710

Dear Sir:

This will acknowledge receipt of your application for a permit to appropriate 3000 gallons of water per minute from a well for the primary irrigation of 744 acres, a map, and the fee of \$52.70 for which our receipt No. 9205 is enclosed. This application, which has been filed and numbered G-4409, requires an additional \$10 recording fee.

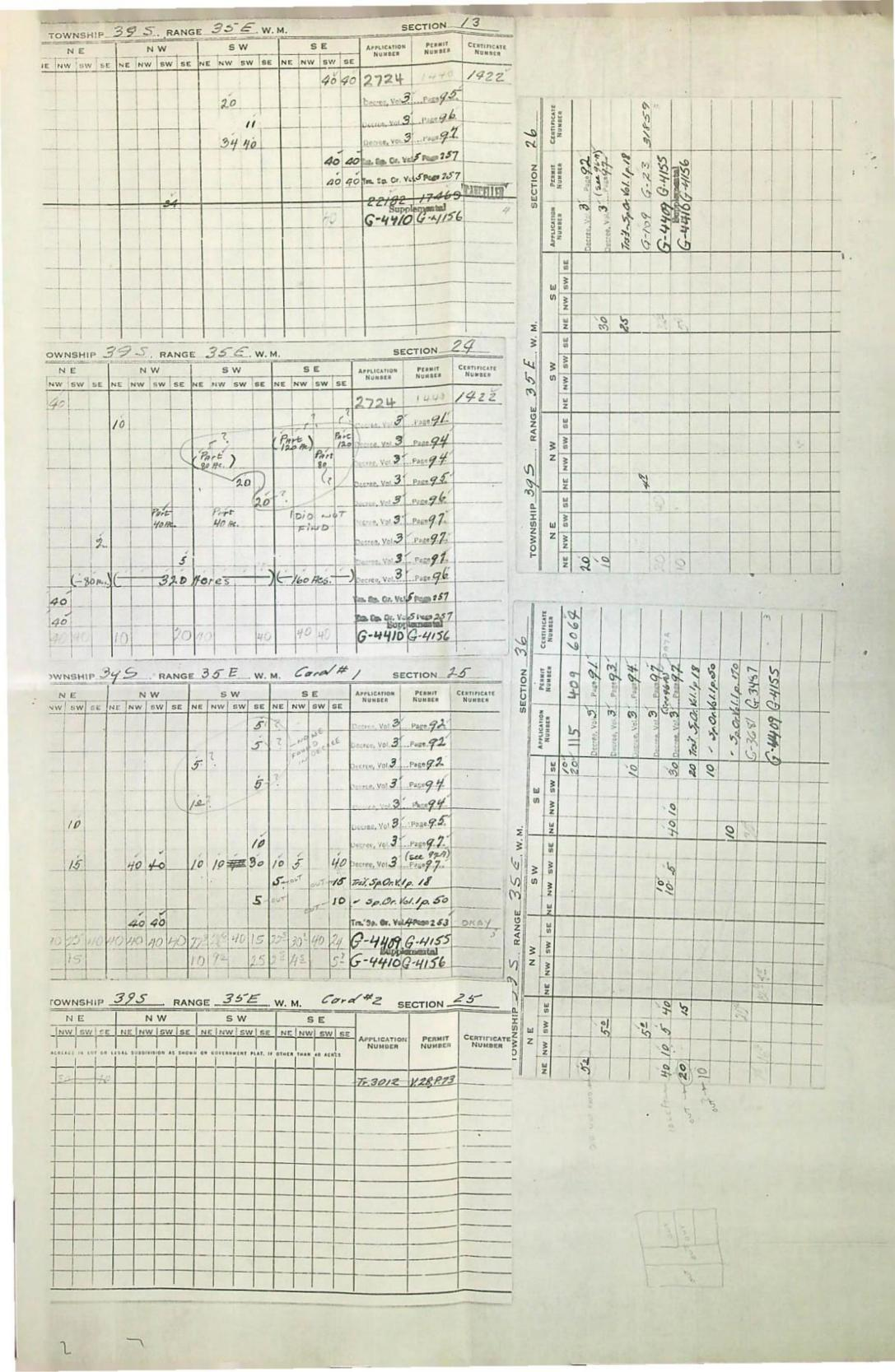
Also acknowledged is receipt of your application for a permit to appropriate 3000 gallons of water per minute from a well for the supplemental irrigation of 300 acres, and the fee of \$40.50 for which our receipt No. 9206 is enclosed. This application has been filed and numbered G-4410.

The application map must be submitted on a good quality of tracing paper or tracing cloth so that it may be easily reproduced. The map submitted on typing paper is not satisfactory. The well must be described on the map in reference to a government survey corner, and not a county road. Them No. 4 on both applications should then be amended to agree with the map, and also describe in which quarter-quarter section, the well is located.

The map must separately designate the number of acres of primary and supplemental irrigation in each forty. Item No. 12 on application No. G-4409 must then describe the number of acres irrigated in each forty.

Application No. G-4409 designates the entire 744 acres as being primary irrigation. Our records indicate a number of water rights in the sections designated, and it would appear that much of the land filed on should be designated as supplemental irrigation, if the existing rights are valid and you intend to continue using them.

Don S. Orlando Page 2 June 19, 1968 Anytime the owner of a perfected water right goes for a period of five successive years or more without exercising that right, it is considered abandoned by law and should be canceled. If this well is in fact the primary source of water for the 744 acres described, then I will prepare for your signature, the necessary affidavit of abandonment for any water rights appurtenant to these lands. I am returning both applications and the map for completion and correction. The applications are endorsed so that in order to retain its date of priority, it must be returned on or before August 19, 1968. Very truly yours, CHRIS L. WHEELER State Engineer Ву Larry W. Jebousek Assistant LWJ:dlw Enclosures





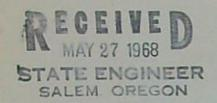


Permit	No.	G
T CTITLE	110.	~

#### APPLICATION FOR A PERMIT

# To Appropriate the Ground Waters of the State of Oregon

I, Don S. Orlando of ORLANDO TROUT CREEK RANCH	
ofAndrews , county of Harney ,	
state of .Oregon, do hereby make application for a permit to approp following described ground waters of the state of Oregon, SUBJECT TO EXISTING RIGHTS:	
If the applicant is a corporation, give date and place of incorporation	
1. Give name of nearest stream to which the well, tunnel or other source of water develo	pment is
situated Trout Greek (Name of stream)  tributary of	
2. The amount of water which the applicant intends to apply to beneficial use is	
3. The use to which the water is to be applied isSupplementalto	
Trout Creek	
rtheast corner of the NW% of the SE% of Section 25.	
W. M., in the county of Harney	
5. The Pipe Line & Canal to be 1 3/4 to be 1 3/4	miles
in length, terminating in the SW 1/4 SE 1/4 of Sec. 13 , Twp. 3	
R35E, W. M., the proposed location being shown throughout on the accompanying map.	
6. The name of the well or other works is	
DESCRIPTION OF WORKS	
<ol> <li>If the flow to be utilized is artesian, the works to be used for the control and conservations supply when not in use must be described.</li> </ol>	on of the
Not artesian	
	······································
8. The development will consist of	having a
diameter of .24! inches and an estimated depth of feet. It is estimated that	400
	400



6-4410

Permit No. G-

#### APPLICATION FOR A PERMIT

# To Appropriate the Ground Waters of the State of Oregon

I, Don S. Orlando of ORLANDO TROUT CREEK RANCH

(Name of applicant)
of Andrews , county of Harney ,
state of .Oregon, do hereby make application for a permit to appropriate the following described ground waters of the state of Oregon, SUBJECT TO EXISTING RIGHTS:
If the applicant is a corporation, give date and place of incorporation
Give name of nearest stream to which the well, tunnel or other source of water development is
THE RESERVE WHEN PERSON NAMED IN COLUMN TWO IS NOT THE OWNER, THE PARTY OF THE PART
7530
4. The well or other source is located 150 ft. s and 1900 ft. w from the corner of County Road and Boundary Line Fence in the 1/4 of the (Section or subdivision)
SE 1/4 of Section 25 (If preferable, give distance and bearing to section corner)
(If there is more than one well, each must be described. Use separate sheet if necessary)
being within the
W. M., in the county ofHarney
5. The Pipe Line & Canal to be 1 3/4 miles
in length, terminating in the SW 1/4 SE 1/4 of Sec. 13 Twp. 39 S , (Smallest legal subdivision)
R35E, W. M., the proposed location being shown throughout on the accompanying map.
6. The name of the well or other works is . "Big RYE"
DESCRIPTION OF WORKS
7. If the flow to be utilized is artesian, the works to be used for the control and conservation of the supply when not in use must be described.
Not artesian
8. The development will consist of
diameter of .24" inches and an estimated depth of feet. It is estimated that .400
feet of the well will require 1/4"lateol casing. Depth to water table is estimated (Kind)

#### CANAL SYSTEM OR PIPE LINE-

9. (a) Gi	ive dimensions at ea	ach point of cand	al where materially change	ed in size, stating miles from
headgate. At he	eadgate: width on to	p (at water line,	<u> </u>	feet; width on bottom
1	feet; depth of u	oater2	feet; grade1	feet fall per one
thousand feet.				
(b) At	1 1/4 mil	es from headgat	e: width on top (at water	line) 2
	feet; width on l	oottom 1	feet; depth of wo	iter feet;
grade1	feet fall p	er one thousand	feet.	
(c) Leng	th of pipe,317.8	ft.; siz	e at intake 12 in	n.; in size at 3178 ft.
from intake1	2 in.; si	ze at place of us	e12 in.; diffe	erence in elevation between
intake and place	e of use,2	ft. Is g	rade uniform?yes	Estimated capacity,
3000gal	ærcttx per m	inute		
10. If pur	nps are to be used, g	give size and type	32stage 14"Hb	6w1; 2001-6r /2"
colum	n;turbine M	ake:Jacuzzi	• • • • • • • • • • • • • • • • • • • •	
Give hors	epower and type of	motor or engine	to be used125HP	US Hollow Shaft
a natural stream the difference in	or stream channel elevation between	, give the distan the stream bed	ce to the nearest point or	s than one-fourth mile from n each of such channels and t the source of development  + Cost k
12. Locat	ion of area to be irr	igated, or place	of use	
Township N. or S.	Range E. or W. of Willamette Meridian	Section	Forty-acre Tract	Number Acres To Be Irrigated
39 S	35 E	24	NE 1/4 of SW 1	/4 40
39 S	35 E	24	SE 1/4 of SW 1	/4 40
39 S	35 E	24	NW 1/4 of SE 1	/4 37
39 S			The same and the same and the	
39 S	35 E	24	SW 1/4 of SE 1	/4 33

(If more space required, attach separate sheet)

SW 1/4 of NW 1/4 40

SW 1/4 of SE 1/4

SE 1/2 SE 1/4 of NW 1/4 20

SE 1/4 NE 1/4 of NW 1/4 10

Character of soil Silty Clay Loam

35 E

35 E

35 E

35 E

24

24

24

13

Kind of crops raised ... Hay....

39 S

39 S

39 S

39 S

MUNICIPAL SUPPLY—	
13. To supply the city of	
in county, having a present popular	ulation of
and an estimated population of in 19	
ANSWER QUESTIONS 14, 15, 16, 17 AND	18 IN ALL CASES
14. Estimated cost of proposed works, \$. 10.000.00.	
15. Construction work will begin on or beforelMaj	7. 1968
16. Construction work will be completed on or before	1June 1968
17. The water will be completely applied to the propose	ed use on or before 1June 1968
18. If the ground water supply is supplemental to an cation for permit, permit, certificate or adjudicated right tacerage on application	o appropriate water, made or held by the right from Trout Creek since
applicant. Decree all/1884 filed and entered	23 Feb 1916 Harney County, Or
Dalton Biggs, Circuit Judge.	
	And
Remarks:	(Stheature of applicant)
STATE OF OREGON, County of Marion,	
	application together with the accompanying
This is to certify that I have examined the foregoing of	Correction
maps and data, and return the same for Completion and	COLLECTION
	1. 4. G B
In order to retain its priority, this application must be	returned to the State Engineer, with correc-
tions on or beforeAugust 19th, 19 68.	
2011	Tune 68
WITNESS my hand this 19th day of	une , 19.08

RECEIVED

AUG 2 2 1968

By AUG 12 1968

STATE ENGINEER

SALEM OREGON

CHRIS L. WHEELER

STATE ENGINEER

ASSISTANT

#### PERMIT

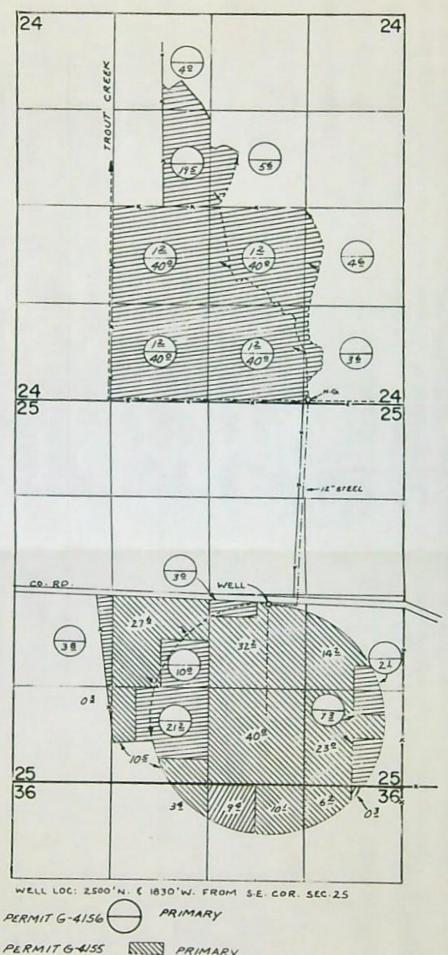
This is to certify that I have examined the foregoing application and do hereby grant the same, SUBJECT TO EXISTING RIGHTS and the following limitations and conditions:

The rigi	ht herein granted	is limited to the amou	int of water	which can b	e applied to be	eneficial use
and shall not e	exceed	cubic feet per seco	nd measure	d at the point	of diversion fr	om the well
or source of a	ppropriation, or its	s equivalent in case of	rotation wi	th other wate	er users, from .	
The use	to which this wat	er is to be applied is .				
If for ir	rigation, this appre	opriation shall be limi			f one cubic foo	
or its equivale	ent for each acre in	rigated and shall be f	urther limit	ed to a divers	ion of not to ea	cceed
acre feet per d	acre for each acre	irrigated during the i	rrigation sec	ison of each y	ear;	
***************************************						
***************************************						
***************************************						
***************************************						
			***************************************			
and shall be an	biast to such some	onable rotation system				-46:
The wel	l shall be cased as	necessary in accorda apping and control va	nce with go	ood practice of	and if the flow	is artesian
The wor	rks constructed sh	all include an air line er level elevation in	and pressur	re gauge or an		
The per	mittee shall instal	l and maintain a weir the amount of groun	, meter, or	other suitab	le measuring	device, and
siture neep a c	omplete record of	the amount of groun				
The pric	ority date of this p	permit is				
Actual	construction work	shall begin on or befo	re			and shall
thereafter be	prosecuted with 1	reasonable diligence a	nd be comp	leted on or b	efore October	1, 19
Comple	te application of th	ne water to the propos	ed use shall	be made on o	r before Octobe	er 1, 19
WITNE	SS my hand this	day of			, 19	
		-			STAT	TE ENGINEER
		9 2 1	:	: :	of	
	B	in th				J
7/10	ROUN	em, C				STATE ENGINEER
7	E GROI STATE	Modern Sal			1ge	page.
5	PERMIT PRIATE THE RS OF THE OF OREGON	s firs			on po	18
No.	ERI OF OR	Engir y of	cant:		ook N	No.
ation t No.	PE APPROPRI WATERS OF	tate tate 2. da	ıpplic		in bo r Per	Basin
Application No.	PERMIT APPROPRIATE THE GROUND WATERS OF THE STATE OF OREGON	his instrument was first received in the e of the State Engineer at Salem, Oregon, the 27th, day of May.  8, at 7:30, o'clock, M.	rned to applicant:	d:	ecorded in book No	ainage Basin No.
A G	0	his e of	rne	roved:	eco:	rain

Signarded 8-22-68

11011

## T.39S.R.35E.W.M.



PERMIT G-4156

PRIMARY WIIII SUPPLEMENTAL

FINAL PRODUCTION

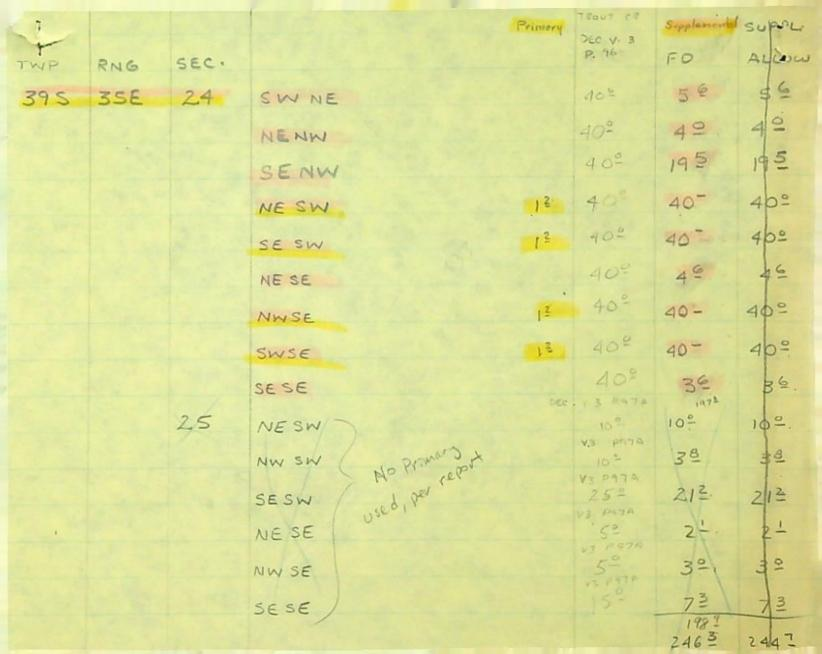
UNDER

G-4155 G-4156

\*26-Z

DON S. ORLANDO - TROUT CR RANCH

S JUNEA 76 R MUCHEN



## Abstract of Permit No. 0-4156

Application No.

G-4410 / Certificate No.

Name

Bon S. Orlando of Orlando Trout Creek Banch '

Address

Fields

Androws, creson Sam toga CA 95070

Source of water supply

A WELL - TRIB. TROUT CREEK

Note report primary irrigation of 4. 8 acres and Supplemental irrigation of 197 3 Acres

Point of diversion

1790' . 810 22' . from the cor. Heav 35, being within and Sar, Sec. 25, 1. 39 S., A. 35 T., W. H., county of

Number of acres 27702

2500'N, \$ 1830'W FROM S.E. COR, SEC. 25

#### DESCRIPTION OF LAND TO BE IRRIGATED OR PLACE OF USE

Twp.	Banca	Range	Sec.			NE1/4		NW14			SW1/4				SE¼			
	range	Sec.	NE14	NW34	SW14	SE14	NE%	NW14	sw:4	SEV4	NE%	NW!4	SW14	SE14	NE34	NW14	SW14	SE14
395	35	13														/	40	
		24,		40	40		10	-		20	40		/	40		40	40	
		26 .	10			\									5			
		25			15				>	1	10	9.5		25	2.5	4.5		5.7
								/			-	-						
				118		/							1	1			- 1	
			# 5 a	itt 16	porty	date	ef 12	5 der	being	Tran	feren	6 50	e: 7	4 C-	ear	- W	ITH	DRA
		-	1	ben )	Broof	13 10	ede .	Prima	y I	riga.	for x	1111	ie or	Vore.	fro	m 14.	e we	11
	1		01	1 the	1000	5 WA	rre /	10 20	27000	1619	15 4	ure a	reen	Trans	1-1-	-		

Priority date

August 22, 1968

Amount of water

90/7 C.f.B.

Time limit to begin construction

Time limit to complete construction

tellar extended to

extended to

extended to

Remarks: This appropriation shall be limited to 1/80th of one cubic feet per second or its equivalent for each acre irrigated and shall be further limited to a diversion of not to exceed 3 acre feet per acre for each acre irrigated during the irrigation season of each year; previded further that the right ellower herein shall be limited to any deficiency in the ever lable supply of any prior right existing for the same land and shall not exceed the limitation allows herein and shall be subject to such reasonable retation and and may be ordered by the proper state officer.

SP\*12996-119 0685B

ON HERET IS INDIVIDUA

INFO: Don Orlando.

Does not in appeal N. 1/2 mile. Ther is high ground which blocks flow I the N. Surveyed all classed. Other also in section 24.

Land S. of Rd is only in from well.

Pamps via 12" living main to a the ditch system

from which they flood.

Penge up to 3000 G. P.M. though This pipe.

DITCH - 3' BOTTOM, 5' TOP, 1º DEEP

6-16-17-76 R.G. Muchen