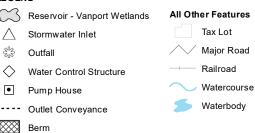


LEGEND



Application for an Alternate Reservoir in the Name of Port of Portland


Township 1 North, Range 1 East, Section 4 (W.M.) Tax Lot 400


E-RECEIVED DEC 13 2024 **OWRD**

DISCLAIMER

This map was prepared for the purpose of identifying the location of a water right only and it is not intended to provide legal dimensions or location of property ownership lines.

Date: June 14, 2024 Data Sources: BLM, ESRI, OWRD, USGS





Forebay

Property