Sara Haynes Browne Consulting, LLC 50809 Ellis Road North Powder, OR 97867

RECEIVED BY OWRD

AUG 14 2014

SALEM, OR

August 12, 2014

Oregon Water Resources Dept 725 Summer Street NE, Suite A Salem, OR 97301

Please accept this Application for a Permit to Store Water in a Reservoir (Alternate Review) that we are submitting on behalf of John & Dian Frisch. I discussed this application with the Watermaster for this region, Shad Hattan (District 6), and he said he would review the application after it had been submitted to the Water Resources Department.

I believe all other required documentation and fees have been included accurately, but please contact me if you have any questions/concerns.

Thank you for your time.

Sara Haynes

Browne Consulting, LLC

(541) 523-5170

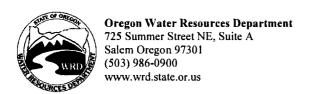
sara@browneconsulting.biz

RECEIVED BY OWRD

SEP 04 2014

SEP 0 4 2014

AUG 14 2014



# Store Water in a Reservoir

(Alternate Review)

Alternate Review Process (ORS 537.409): You may use this form for any reservoir storing less than 9.2 acre-feet *or* with a dam less than 10 feet high.

### Use a separate form for each reservoir

Please type or print in dark ink. If your application is found to be incomplete or inaccurate, we will return it to you. If any requested information does not apply, insert "n/a". A summary of review criteria and procedures that are generally applicable to these applications is available at www.wrd.state.or.us/OWRD/PUBS/forms.shtml.

### 1. APPLICANT INFORMATION

Applicant: John & Dian	Frisc	h
Mailing Address: 62816 Lower Cove R	oad	Last
Cove	OR	97824
City Phone: (541) 786-0078	State	Zip
Home Fax:	Work E-Mail Address*: fffarms(	Other  Other
* By providing an e-mail address, consected the final electronically. (paper copies of the final electronically).	ent is given to receive all corres	spondence from the department
The agent is authorized to rep	2. AGENT INFORMATION resent the applicant in all ma	N atters relating to this application.
Agent: Sara	Haynes	•
Mailing Address: 50809 Ellis Road		Last
North Powder	OR	97867
City Phone:	State (541) 523-5170	Zip
Home Fax: (541) 523-5170	Work E-Mail Address*: sara@b	Other Other
* By providing an e-mail address, conselectronically. (paper copies of the final	ent is given to receive all corres	spondence from the department
	3. LOCATION AND SOURC	CE
A. Reservoir Name: N/A		
B. Source: Provide the name of the wat of the stream or lake it flows into. Indic Source: Diffuse Run Off		
C. County in which diversion occurs:	Union	
App. No. <u>ρ-38ο</u> (	For Department Use Permit No.	Date

AUG 14 2014

### D. Reservoir Location

SALEM, OR

Township (N or S)	Range (E or W)	Section	quarter/quarter	tax lot number
02 S.	40 E.	29	SWSE	4601

E. Dam	: Maximum height of dam: 4.5	feet. If excavate	ed, write "zero feet".	
F. Qua	ntity: Amount of water to be stored in t: 9.18	the reservoir at maximu	m capacity. List volu	ume in
Is this p dollars)	roject fully or partially funded by the A	American Recovery and	Reinvestment Act? (F	Federal stimulus
		4. WATER USE		
use" for Multipu agricult	the proposed use(s) of the stored water your reservoir. Multipurpose use ourpose covers all uses including: store ture, fire protection and pollution about of storage listed, a secondary application	does not limit the types ckwater, fish and wildli batement. If any use wil	of future uses for the fe, aesthetics, domes I be out of reservoir u	stic, irrigation, use, regardless of
stock Lando	ourpose use: aesthetics, domest water, wetland enhancement. owner plans to use the reservoir ng the water for recreational enj	to mainly assist with	spring flood cont	trol in addition
	5. PRO	OPERTY OWNERSHI	P	
Please	provide a copy of the recorded deed	d(s).		
	own all the land where you propose to please check appropriate box below the		e water?	
$\checkmark$	There are no encumbrances			
	This land is encumbered by easement	s, right of way, roads of	way, roads or other e	ncumbrances
No (1	Please check the appropriate box below	w)		
	I have a recorded easement or written			
	I do not currently have written author			
state-ov (Do not	Written authorization or an easement when submersible lands, and this application check this box if you described your to the check the chec	cation is for irrigated and	l/or domestic use only	nds I do not own are y (ORS 274.040).
List the	names and mailing addresses of all af	fected landowners:		RECEIVED BY (
				SEP 0 4 2014

R-88011

### AUG 1 4 2014 6. ENVIRONMENTAL IMPACT A. Channel: Is the reservoir: in-stream or off channel? SALEM, OR **B.** Wetland: Is the project in a wetland? Yes No ☐ Don't know C. Existing: Is this an existing reservoir? Yes V No If yes, how long has it been in place? years. D. Fish Habitat: Is there fish habitat upstream of the proposed structure? Yes ✓ No Don't know If yes, how much? miles. Yes ✓ No **E. Partnerships:** Have you been working with other agencies? Indicate agency, staff and phone numbers of those involved. Also indicate any agencies that are cost sharing in this project. 7. WITHIN A DISTRICT Check here if the point of diversion or place of use are located within or served by an irrigation or other water district. Irrigation District Name Address

#### 8. DESCRIPTION

State

Provide a description of the design and operation of the proposed diversion, including a description of how live flow will be passed outside the authorized storage season. Use this space for narrative. You may also provide narrative and sketches on separate pages.

Currently, the ditch bisects the Frisch property a the low point of the parcel and floods during spring runoff. The pond will be created from that existing ditch which receives water from wastewater and/or runoff that flows into Catherine Creek (Grand Ronde Old Channel). During the spring, Catherine Creek is known to flood back upstream into the ditch. The landowner plans to install slide gates at the bottom and top of the pond which, in essence, will allow live flow to pass through the current ditch. This will effectively create a bubble in the current water system that will help mitigated spring flood events.

To build the pond, the landowner plans to widen the existing ditch by excavating some of the low-lying vegetation and soil in order to create a gradually sloped berm on the northern length of the pond. The southern end has an already established berm and is at final proposed elevation.

The inflow and outflow will be established as culverts with slide gates installed to control flow into or out of the pond area. The maximum height of these culverts will control the pond water level during allowed storage times as well as let the water flow naturally during the remainder of the year.

RECEIVED BY OWRD

Zip

SEP 0 4 2014

SALEM, OR

City

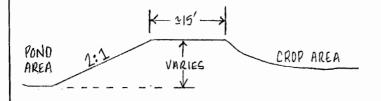
AUG 1 4 2014

SALEM, OR

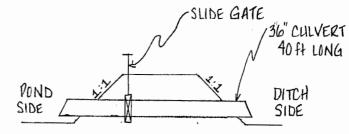
If the diversion involves a dam, use this space for sketches of the diversion (e.g. cross-section of the dam with its dimensions, dimension and placement of outlet pipe, means of passing live flow outside of the authorized storage season, and means for providing fish passage).

The diversion will not involve a dam but instead will utilize culverts with slide gates to control flow into and out of the pond. The north and south sides of the dam will consist of compacted berms made from soil excavated from the interior of the pond bottom.

It is unlikely that fish exist in this ditch since it currently is more similar to a marsh than an area where water flows.



X-SXN OF BERM



X-SXN OF VALVE(S)

1 in = 20 ft

### 9. SIGNATURE

I swear that all statements made and information provided in this application are true and correct to the best of my knowledge.

iy kilowicage.

Landowner Signature

8/12/2014 Date

RECEIVED BY OWRE

#### Before you submit your application be sure you have:

Answered each question completely.

Included a legible map that includes Township, Range, Section, quarter-quarter and tax lot number.

SEP **0 4** 2014

- The map must meet map requirements to be accepted.
- Included a land use form or receipt stub signed by a local planning official.
- Included a check payable to Oregon Water Resources Department for the appropriate amount.

SALEM, OR

**FEE STRUCTURE:** The fee is based on the number of acre-feet proposed to be stored. The base fee is \$300. In addition, there is a fee of \$25 per acre-foot or fraction thereof. Example: 0.3 AF= \$325; 1.5 AF= \$350; 20.0 AF= \$800; 30.0 AF= \$1050. Plus a permit recording fee of \$400 (this fee is refunded if no permit is issued).

### STATUTORY WARRANTY DEED

R. Jay Breshears, Grantor, conveys and warrants to John A. Frisch and Dian S. Frisch, husband and wife, Grantee, the following described real property free of liens and encumbrances, except as specifically set forth herein:

All that portion of the South half of the South half of Section 29, Township 2 South, Range 40 East of the Willamette Meridian, Union County, Oregon, lying Easterly of the center line of the Grande Ronde River.

EXCEPTING THEREFROM, the parcel of land conveyed to Union County, Oregon, by Bargain and Sale Deed, recorded March 24, 1971, as Microfilm Document No. 32328, and Correction Deed, recorded May 20, 1977, as Microfilm Document No. 33231, Deed Records of Union County, Oregon.

(02S40-4601; Ref. #11975)

This property is free from liens and encumbrances, EXCEPT:

Those of record

"BEFORE SIGNING OR ACCEPTING THIS INSTRUMENT, THE PERSON TRANSFERRING FEE TITLE SHOULD INQUIRE ABOUT THE PERSON'S RIGHTS, IF ANY, UNDER ORS 195.300, 195.301 AND 195.305 TO 195.336 AND SECTIONS 5 TO 11, CHAPTER 424, OREGON LAWS 2007, AND SECTIONS 2 TO 9 AND 17, CHAPTER 855, OREGON LAWS 2009, AND SECTIONS 2 TO 7, CHAPTER 8, OREGON LAWS 2010. THIS INSTRUMENT DOES NOT ALLOW USE OF THE PROPERTY DESCRIBED IN THIS INSTRUMENT IN VIOLATION OF APPLICABLE LAND USE LAWS AND REGULATIONS. BEFORE SIGNING OR ACCEPTING THIS INSTRUMENT, THE PERSON ACQUIRING FEE TITLE TO THE PROPERTY SHOULD CHECK WITH THE APPROPRIATE CITY OR COUNTY PLANNING DEPARTMENT TO VERIFY THAT THE UNIT OF LAND BEING TRANSFERRED IS A LAWFULLY ESTABLISHED LOT OR PARCEL, AS DEFINED IN ORS 92.010 OR 215.010, TO VERIFY THE APPROVED USES OF THE LOT OR PARCEL, TO DETERMINE ANY LIMITS ON LAWSUITS AGAINST FARMING OR FOREST PRACTICES, AS DEFINED IN ORS 30.930, AND TO INQUIRE ABOUT THE RIGHTS OF NEIGHBORING PROPERTY OWNERS, IF ANY, UNDER ORS 195.300, 195.301 AND 195.305 TO 195.336 AND SECTIONS 5 TO 11, CHAPTER 424, OREGON LAWS 2007, AND SECTIONS 2 TO 9 AND 17, CHAPTER 855, OREGON LAWS 2009, AND SECTIONS 2 TO 7, CHAPTER 8, OREGON LAWS 2010."

The true consideration for this conveyance is \$485,000.00. (Here comply with requirements of ORS 93.030)

Dated this 24 day of May, 2013.

R Jay Breshears

RECEIVED BY OWRD

RECEIVED BY OWRD

STATE OF OREGON

SEP **0 4** 2014

AUG 14 2014

COUNTY OF UNION

SALEM, OR

SALEM, OR

Signed or attested before me on this 24 day of May, 2013 by R. Jay Breshears.

)ss.

day of May, 2013 by R. Jay Bresheats.

R-880U



Margaret N. Schonbachler

Notary Public for the State of: Oregon

RECEIVED BY OWRD

STATE OF OREGON

County of Union

SS

1 Certify that this instrument was recieved and recorded in the book of records of said county.

ROBIN A. CHURCH

R-88011

RECEIVED BY OWRD

SEP 0 4 2014

AUG 14 2014

SALEM, OR

### WATERMASTER ALTERNATE RESERVOIR APPLICATION REVIEW SHEET

Recommendations for Water Right Applications under the Alternate Reservoir review process (ORS 537.409)

In lieu of the water right application process set forth in ORS 537.140 to 537.211, an owner of a reservoir may submit an alternate reservoir application for a reservoir that has a storage capacity less than 9.2 acre-feet or a dam or impoundment structure less than 10 feet in height. ORS 537.409 describes the criteria used to evaluate alternate reservoir applications.

The review shall be limited to issues pertaining to: a) water availability, b) potential detrimental impact to existing fishery resources; and c) potential injury to existing water rights. (ORS 537.409 (6))

Within 60 days after the department provides public notice...any person may submit detailed, legally obtained information in writing, requesting the department to deny the application for a permit on the basis that the reservoir: (a) Would result in injury to an existing water right; or (b) Would pose a significant detrimental impact to existing fishery resources. (ORS 537.409 (5))

The review of alternate reservoirs is limited to these criteria only.

Application #: R-	Applicant's Name: John & De	ion Frisch		
1) Does the proposed rese	rvoir have the potential to injure existing water r	ights? \□\NO	☐ YES	
Explain:				
2) Can conditions be appl If YES, which conditions	ied to mitigate the potential injury to existing wa	,	☐ YES	
3) Did you meet with staf	f from another agency to discuss this application	? 🥦 □	YES	
Who:	Agency:	Date:		RECEIVED BY OWRD
Who:	Agency:	Date:		050 0 4 22
	,			SEP 0 4 2014
Watermaster signature:	Shall Witton Date:	8/29/14		SALEM, OR
WRD Contact: Casework	rker: Water Rights Division, 503-986-0900 /	Fax 503-986-0901	REC	CEIVED BY OWRD
				AUG 1 4 2014
NOTE: This comple	ted form must be returned to the appl	icant		SALEM, OR

AUG 14 2014

### **ODFW Alternate Reservoir Application Review Sheet**

his portion to be completed by	ysthe applicant.	SALEM
Applicant Name/Address/Phone/	Email: John & Dian Frisch	
	, OR 97824, (541)786-0078, fffarms	s@oregonwireless.com
Reservoir Name; N/A	Source: Run Off	Volume (AF): 9.18
Twp Rng Sec QQ: T02S, R40E	S, Sxn 29, SWSE Basin Name: Gran	nde Ronde ☐ in-channel Moff-channel
	able to complete this form while you wait, never provide any necessary clarifications. See pg.	
This portion to be completed b	y Oregon Department of Fish and W	lidlife (ODFW) District staff.
Is the proposed project and AO <sup>1</sup> (if yes then proceed to #4; if no	off channel? o then proceed to #2)	XYES DNO
Is the proposed project or AO loc (if yes then proceed to #3; if no	cated where NMF <sup>2</sup> <u>are or were historical</u> then proceed to #4)	lly present?   YES   NO
	oresent:   fish-passage plan?   fish-passage waiver or exemption?	
ward with the application. If res	RS 509.580 through .910, then either 3(a) ponses to 3(a) and 3(b) are "No", then the assage Law and shall not be constructed	ne proposed reservoir does not meet
ally or downstream?	e any other significant detrimental impact st STE species or other existing fishery res	YES DNO
through	of water for storage during a certain time p cisting fishery resource, then ODFW should	impact to existing fishery resources.  period would cause a significant  d recommend conditions or limitations.)
	the project site or point of water diversion t with screening criteria will be required.	then the applicant should be advised
Dam. ODFW has determine	ervoir contemplates impounding water in the ned that additional diversions of water in the resources during the period April 15 throug	is area pose a significant detrimental
5 a The penal	I use should be timb	1 to oct 1 - April 14.
		RECEIVED BY O
O = Artificial Obstruction means any	dam, diversion, culvert or other human-made	device placed in waters of this state phat 4 2014

<sup>&</sup>lt;sup>2</sup> NMF = Native Migratory Fish Species in Oregon as defined by OAR 635 - 412 - 0005 (32)

1	1	
If YES, can conditions be applied to mitigate the sign	nificant detrimental impact to an existing Menu of Conditions on next page)	g fishery resource?
		1,000
ODFW Signature: D. J.	Print Name: Timothy D.  Date: 8-12-14	Bailey
ODFW Title: La Course Distalt Fish Bio.	Date: 8-12-14	•
NOTE: This completed form must be returned to the		
Revised 10/4/12	RECEIVED BY OWRDREC	EIVED BY OWRD
	SEP 0 4 2014	AUG 14 2014

R-88011

SALEM, OR SALEM, OR

### Land Use **Information Form**



### NOTE TO APPLICANTS

In order for your application to be processed by the Water Resources Department (WRD), this Land Use Information Form must be completed by a local government planning official in the jurisdiction(s) where your water right will be used and developed. The planning official may choose to complete the form while you wait, or return the receipt stub to you. Applications received by WRD without the Land Use Form or the receipt stub will be returned to you. Please be aware that your application will not be approved without land use approval.

### This form is NOT required if:

- 1) Water is to be diverted, conveyed, and/or used only on federal lands; OR
- 2) The application is for a water right transfer, allocation of conserved water, exchange, permit amendment, or ground water registration modification, and all of the following apply:
  - a) The existing and proposed water use is located entirely within lands zoned for exclusive farm-use or within an irrigation district:
  - b) The application involves a change in place of use only;
  - c) The change does not involve the placement or modification of structures, including but not limited to water diversion, impoundment, distribution facilities, water wells and well houses; and
  - d) The application involves irrigation water uses only.

12<del>-8</del>9011

### NOTE TO LOCAL GOVERNMENTS

The person presenting the attached Land Use Information Form is applying for or modifying a water right. The Water Resources Department (WRD) requires its applicants to obtain land-use information to be sure the water rights do not result in land uses that are incompatible with your comprehensive plan. Please complete the form or detach the receipt stub and return it to the applicant for inclusion in their water right application. You will receive notice once the applicant formally submits his or her request to the WRD. The notice will give more information about WRD's water rights process and provide additional comment opportunities. You will have 30 days from the date of the notice to complete the land-use form and return it to the WRD. If no land-use information is received from you within that 30-day period, the WRD may presume the land use associated with the proposed water right is compatible with your comprehensive plan. Your attention to this request for information is greatly appreciated by the Water Resources Department. If you have any questions concerning this form, please contact the WRD's Customer Service Group at 503-986-0801.

RECEIVED BY OWRD

RECEIVED BY OWRD

AUG 1 4 2014

SEP 0 4 2014

SALEM, OR

## Land Use Information Form

RECEIVED BY OWRD

SEP 0 4 2014



Oregon Water Resources Department
725 Summer Street NE, Suite A
Salem, Oregon 97301-1266
(503) 986-0900
www.wrd.state.or.RECEIVED BY OWRD

Applicant(	s):	John &	z Dian Fri	sch	SALEM, OR				AUG 1 4 2014
Mailing Ac	ldress:	62816	Lower Co	ove Road					SALEM, OR
City:(	Cove			State:	OR Zip Code:	98724	Daytime P	hone: <u>(5</u> 4	41) 786-0078
A. Land	and Loca	ation							
and/or used	l or develop	ped. Applic	cants for mu	inicipal use, o	here water will be diver r irrigation uses within on requested below.				
Township	Range	Section	1/4 1/4	Tax Lot #	Plan Designation (e.g., Rural Residential/RR-5)		Water to be:		Proposed Land Use:
02S	40E	29	SWSE	4601	EFU	☐ Diverted	☐ Conveyed	☑ Used	Multipurpose
						Diverted	☐ Conveyed	Used	
						Diverted	☐ Conveyed	Used	
						☐ Diverted	Conveyed	☐ Used	
Permi		be filed w tore Water	ith the Wate	er Resources lar Right Transfe	r Permit	: Amendment	or Ground Wat	er Registra	tion Modification
Source of v				Ground Water	Surface Water (		Run Off		
			led: 9.18		_	gallons per n		acre-feet	
Intended u	se of water	:		Commercial Quasi-Munic	☐ Industrial		estic forN	_ househo //ultipurj	
Briefly des				11 1.0			.1 1	•	
1	•			•	multipurpose use; development.	recreation,	wetland en	hancem	ent, etc.
									<b></b>
					nnot be completed while				

See bottom of Page 3.  $\rightarrow$ 

R-88011

Department.

SEP 0 4 2014

### For Local Government Use Only

AUG 14 2014

11

The CALCAMG OF ion must be completed by a planning official from each county and city listed unless the project will be located entirely within the city limits. In that case, only the city planning agency must complete this form. This deals only with the local land-use plan. Do not include approval for activities such as building or grading permits.

Please check the appropriate box be Land uses to be served by the proposed water your comprehensive plan. Cite applicable or		llowed outright	or are not regulated by
	cumentation of applicable land-use approvals ompanying findings are sufficient.) If approva	which have alre	eady been obtained.
Type of Land-Use Approval Needed (e.g., plan amendments, rezones, conditional-use permits, etc.)	Cite Most Significant, Applicable Plan Policies & Ordinance Section References	Land	-Use Approval:
permis, swift		☐ Obtained ☐ Denied	☐ Being Pursued ☐ Not Being Pursued
		☐ Obtained ☐ Denied	☐ Being Pursued ☐ Not Being Pursued
		☐ Obtained ☐ Denied	☐ Being Pursued ☐ Not Being Pursued
		☐ Obtained ☐ Denied	☐ Being Pursued ☐ Not Being Pursued
		☐ Obtained ☐ Denied	☐ Being Pursued ☐ Not Being Pursued
Name: Hartell Signature:	Title: Associo Phone: 541963 Ay Planning Dept.	de Pla 3-1014	nner Date: 8-7-14
Note to local government representative: Plesign the receipt, you will have 30 days from the Information Form or WRD may presume the laplans.	ease complete this form or sign the receipt below Water Resources Department's notice date to	return the com	pleted Land Use
Receipt f	for Request for Land Use Informa	ation	
Applicant name:			
City or County:	Staff contac	t:	
Signature:	Phone:		Date:

R-88011



August 15, 2014

### Water Resources Department

North Mall Office Building 725 Summer St NE, Suite A Salem, OR 97301 Phone (503) 986-0900 Fax (503) 986-0904 www.wrd.state.or.us

Broowne Consulting LLC Attn: Sara Haynes 50809 Ellis Rd. North Powder, Oregon 97867

#### Dear Sara:

The Water Resources Department has received your application to store water. At this time however, we are unable to accept your application, because the minimum filing requirements are not met according to the Oregon Revised Statutes (ORS 537.409).

We are hereby returning the incomplete application and the fees submitted. Please return the application, the required information, and <u>this checklist</u>, so the Department may begin processing your application in a timely manner.

This review is based only on the completeness of your application. Any determination of water availability, compliance with basin plan rules, or any other water related issues has not been made.

Should you have any questions, please do not hesitate to contact me at the address above or by telephone at 503-986-0817.

Sincerely

Jerry Sauter

Water Rights Program Analyst

Cc: OWRD Fiscal

Shad completed See attached

RECEIVED BY OWRD

SEP 0 4 2014