# RECEIVED BY OWRD

Application for a Permit to Use

NOV 07 2014 Surface Water



**Oregon Water Resources Department** 725 Summer Street NE, Suite A Salem Oregon 97301-1266 (503) 986-0900 www.wrd.state.or.us

# **SECTION 1: APPLICANT INFORMATION AND SIGNATURE**

#### **Applicant Information**

NAME	PHONE (HM)			
HENRY RUSSEL AND DEBBIE HACKLER				
PHONE (WK)	CELL			FAX
ADDRESS				
76 DANITA LANE				
СІТҮ	STATE	ZIP	E-MAIL *	
ROSEBURG	OR	97470		

### **Organization Information**

NAME			PHONE	FAX
ADDRESS				CELL
СПТҮ	STATE	ZIP	E-MAIL *	

### **Agent Information** – The agent is authorized to represent the applicant in all matters relating to this application.

AGENT / BUSINESS NAME			PHONE	FAX
ADDRESS				CELL
СПТҮ	STATE	ZIP	E-MAIL *	

Note: Attach multiple copies as needed

\* By providing an e-mail address, consent is given to receive all correspondence from the department electronically. (paper copies of the final order documents will also be mailed.)

### By my signature below I confirm that I understand:

- I am asking to use water specifically as described in this application.
- Evaluation of this application will be based on information provided in the application packet.
- I cannot legally use water until the Water Resources Department issues a permit to me.
- The Department encourages all applicants to wait for a permit to be issued before beginning construction of any proposed diversion. Acceptance of this application does not guarantee a permit will be issued.
- If I begin construction prior to the issuance of a permit, I assume all risks associated with my actions.
- If I get a permit, I must not waste water.
- If development of the water use is not according to the terms of the permit, the permit can be cancelled.
- The water use must be compatible with local comprehensive land use plans.
- Even if the Department issues a permit, I may have to stop using water to allow senior water right holders to get water to which they are entitled.

### I (we) affirm that the information contained in this application is true and accurate.

Dobber Q	Jockle
Applicant Signature	
Hy Mul	
Applicant Signature	

DEBBIC J. HACKLER Print Name and title if applicable HENNEY T. RUSSEE Print Name and title if applicable

AUGUARDINE T. SALE

Revis

# SECTION 2: PROPERTY OWNERSHIP

Please indicate if you own all the lands associated with the project from which the water is to be diverted, conveyed, and used.

 $\boxtimes$  Yes

There are no encumbrances.
 This land is encumbered by easements, rights of way, roads or other encumbrances.

No No

I have a recorded easement or written authorization permitting access.

I do not currently have written authorization or easement permitting access.

Written authorization or an easement is not necessary, because the only affected lands I do not own are state-owned submersible lands, and this application is for irrigation and/or domestic use only (ORS 274.040).

Water is to be diverted, conveyed, and/or used only on federal lands.

List the names and mailing addresses of all affected landowners (attach additional sheets if necessary).

You must provide the legal description of : 1. The property from which the water is to be diverted, 2. Any property crossed by the proposed ditch, canal or other work, and 3. Any property on which the water is to be used as depicted on the map.

# **SECTION 3: SOURCE OF WATER**

### **A. Proposed Source of Water**

Provide the commonly used name of the water body from which water will be diverted, and the name of the stream or lake it flows into. If unnamed, say so:

Source 1: North Umpqua River	Tributary to: <u>Umpqua River</u>	
Source 2:	Tributary to:	RECEIVED BY OWRD
Source 3:	Tributary to:	NOV 07 2014
Source 4:	Tributary to:	SALEM, OR

If any source listed above is stored water that is authorized under a water right permit, certificate, or decree, attach a copy of the document or list the document number (for decrees, list the volume, page and/or decree name).

### **B.** Applications to Use Stored Water

5-98031

Do you, or will you, own the reservoir(s) described in item 3A above?

T Yes.

No. (Please enclose a copy of your written notification to the operator of the reservoir of your intent to file this application, which you should have already mailed or delivered to the operator.)

If *all* sources listed in item 3A are stored water, the Department will review your application using the expedited process provided in ORS 537.147, unless you check the box below. Please see the instruction booklet for more information.

- By checking this box, you are requesting that the Department process your application under the standard process outlined in ORS 537.150 and 537.153, rather than the expedited process provided by ORS 537.147. To file an application under the standard process, you must enclose the following:
  - A copy of a signed non-expired contract or other agreement with the owner of the reservoir (if not you) to impound the volume of water you propose to use in this application.
  - A copy of your written agreement with the party (if any) delivering the water from the reservoir to you.

# **SECTION 4: WATER USE**

Provide the amount of water you propose to use from each source, for each use, in cubic feet-per-second (cfs) or gallons-per-minute (gpm). If the proposed use is from storage, provide the amount in acre-feet (af):

(1 cfs equals 448.8 gpm. 1 acre-foot equals 325,851 gallons or 43,560 cubic feet)

SOURCE	USE	PERIOD OF USE	AMOUNT	
North Umpqua River	Domestic Expanded	Year Round	.01	🛛 cfs 🗌 gpm 🗌 af
				🗌 cfs 🗌 gpm 🗌 af
				🗌 cfs 🗌 gpm 🔲 af
				🗌 cfs 🗌 gpm 🗌 af

### For irrigation use only:

Please indicate the number of primary and supplemental acres to be irrigated.

Primary: <u>.50</u> Acres Supplemental: \_\_\_\_\_ Acres

List the Permit or Certificate number of the underlying primary water right(s): \_\_\_\_\_

Indicate the maximum total number of acre-feet you expect to use in an irrigation season: \_\_\_\_

• If the use is municipal or quasi-municipal, attach Form M

• If the use is **domestic**, indicate the number of households: 1

• If the use is **mining**, describe what is being mined and the method(s) of extraction. RECEIVED BY OWRD

NOV 07 2014

SALEM, OR

Surface Water/5

# SECTION 5: WATER MANAGEMENT

### A. Diversion and Conveyance

What equipment will you use to pump water from your source?

Pump (give horsepower and type): <u>2 Horsepower</u>

Other means (describe): \_\_\_\_\_

Provide a description of the proposed means of diversion, construction, and operation of the diversion works and conveyance of water. Water will be pumped from the North Umpqua River for domestic purposes and .50 acre irrigation.

### **B.** Application Method

What equipment and method of application will be used? (e.g., drip, wheel line, high-pressure sprinkler) Household plumbing system and residential lawn/garden sprinkler irrigation.

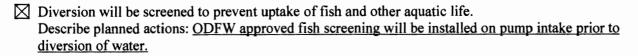
# C. Conservation

Please describe why the amount of water requested is needed and measures you propose to: prevent waste; measure the amount of water diverted; prevent damage to public uses of affected surface waters.

Water is needed for domestic use and lawn/garden irrigation on the property. Best residential management practices will be used to prevent waste, erosion, and control run-off.

# **SECTION 6: RESOURCE PROTECTION**

In granting permission to use water from a stream or lake, the state encourages, and in some instances requires, careful control of activities that may affect the waterway or streamside area. See instruction guide for a list of possible permit requirements from other agencies. Please indicate any of the practices you plan to undertake to protect water resources.



- Excavation or clearing of banks will be kept to a minimum to protect riparian or streamside areas. Describe planned actions: None planned.
- Operating equipment in a water body will be managed and timed to prevent damage to aquatic life. Describe: None planned.
- Water quality will be protected by preventing erosion and run-off of waste or chemical products. Describe: <u>Will use best residential management practices to prevent erosion and run-off.</u>

# RECEIVED BY OWRD

NOV 07 2014

# SALEM, OR

Surface Water/6

# **SECTION 7: PROJECT SCHEDULE**

Date construction will begin: Upon issuance of permit

Date construction will be completed: October 1, 2015

Date beneficial water use will begin: October 1, 2016

# **SECTION 8: WITHIN A DISTRICT**

Check here if the point of diversion or place of use are located within or served by an irrigation or other water district.

Irrigation District Name	Address	
City	State	Zip

# **SECTION 9: REMARKS**

Use this space to clarify any information you have provided in the application.

# RECEIVED BY OWRD

NOV 07 2014

SALEM, OR

GLAS	2017			Douglas (		•			
	PI	anni	ng and Sar	nitation Pro	e-Appli	cation			BY OWRD
OREGO	N		<u>0</u>	DTHER A	<u>\CTI(</u>	<u>)N</u>	N	NOV 07	7 2014
Worksheet Numb	her			Applicant			Owner	SALEN	<del>I, OR</del>
	4-0763			Applicant RUSSEL, HENRY T & 1532 ECHO DR ROSEBURG, OR 97470 (541) 680-7285			RUSSEI 1532 EC		
			1	SITE INFOR	RMATIC	DN			
	DR ROSEBUI	RG, OR		MTL 26-05W-14C-0		Property ID R695		ary)	Size (Acres) 0.58
Existing Structure	PRIVATE RIV res (Number and T		МР			Distance o	se Compatibili		ment r, Creek, or Stream Bank
NA Directions NA						>50'			
114									
	behalf of, all p F SIGNATUR	RE: /	Coblin f	Hackle			DATE: 2	o/3,	/14
		P	LANNING	DEPARTMI		SORMA	TION		
Zoning 5R				C	Overlays FP				
	and the of W		SETF	BACKS (Rural Re	esidential - 5			T-torio	
Front Property Lin 30 Feet	ne of Right or wa	<u>ay</u>		Rear Line 10 Feet		Side Line 10 Feet		Exterior NA	r Side Line
Sign Code				Special Setback		Riparian Sett		144	
NO SIGN PR	ROPOSED - N/A	/A		NA		50 FEET	Г		
Parking Spaces Re NA	equired			Building Height 45 Feet		Flood Plain Yes	Floor Heig NA-LU	ight Above	Ground
Conditions of App	OREGON WAT	TER RE	SOURCES DEPT	T. FOR PRIVATE W	VATER PUM			····	SETBACK
Sanitation			Sanitary	y District		Water	er	T	Access Permit Required?
N/A						N/A			NO
Report Codes	TTAL N/A								
Refer To	TURAL N/A N	<u>N/A</u>							
torrey ad Ry		Date:		Dessint #		Amount:		Expiratio	Data:
Approved By: JKA		Date: 10/31	1/2014	Receipt #: <b>P18605</b>		Amount: \$ 55.00		Expiration 10/30/2	
·			SANI	TATION INI	FORMA	TION			
SE#	STP#		Existing System			System:	Approved	_ Denied	
Remarks			11-1					an der geby	
By:			Date:			CSC Date:			

ς-	8803	]

# Land Use Information Form

Applicant(s): Henry Russel and Debbie Hackler

Mailing Address: 76 Danita Lane

City: Roseburg

State: OR

Zip Code: <u>97470</u>

Daytime Phone: 541-680-7285

# A. Land and Location

Please include the following information for all tax lots where water will be diverted (taken from its source), conveyed (transported), and/or used or developed. Applicants for municipal use, or irrigation uses within irrigation districts may substitute existing and proposed service-area boundaries for the tax-lot information requested below.

Township	Range	Section	1/4 1/4	Tax Lot #	Plan Designation (e.g., Rural Residential/RR-5)		Water to be:		Proposed Land Use:
<u>26S.</u>	<u>5W.</u>	<u>14</u>		<u>1700</u>		Diverted	Conveyed	🛛 Used	
						Diverted	Conveyed	Used Used	
						Diverted	Conveyed	🗌 Used	
						Diverted	Conveyed	Used Used	


List all counties and cities where water is proposed to be diverted, conveyed, and/or used or developed: Douglas County

	CONCEDENCOVE
	NOV 07 2014
B. Description of Proposed Use	SALEM, OR
Sype of application to be filed with the Water Resources Department:         Permit to Use or Store Water       Use or Store Water         Limited Water Use License       Allocation of Conserved Water	ter Registration Modification
ource of water: 🗌 Reservoir/Pond 🔲 Ground Water 🛛 Surface Water (name) <u>North Umpqua F</u>	River
stimated quantity of water needed: $.01$ $\boxtimes$ cubic feet per second $\square$ gallons per minute $\square$	acre-feet
atended use of water:       Irrigation       Commercial       Industrial       Domestic for 1 hou         Municipal       Quasi-Municipal       Instream       Other         wriefly describe:       Other       Other	usehold(s)
Water is needed for domestic purposes and irrigation of .50 acre lawn/garden.	
	1 Cardena
lote to applicant: If the Land Use Information Form cannot be completed while you wait, please have a lepresentative sign the receipt at the bottom of the next page and include it with the application filed with t	local government

Department.

See bottom of Page 3.  $\rightarrow$ 





RECEIVED BY OWE

# For Local Government Use Only

NOV 07 2014

The following section must be completed by a planning official from each county and city listed unless the project will be located entirely within the city limits. In that case, only the city planning agency must complete this form. This deals only with the local land-use plan. Do not include approval for activities such as building or grading permits.

# Please check the appropriate box below and provide the requested information

- K Land uses to be served by the proposed water uses (including proposed construction) are allowed outright or are not regulated by your comprehensive plan. Cite applicable ordinance section(s): Section 3.2.000
- Land uses to be served by the proposed water uses (including proposed construction) involve discretionary land-use approvals as listed in the table below. (Please attach documentation of applicable land-use approvals which have already been obtained. Record of Action/land-use decision and accompanying findings are sufficient.) If approvals have been obtained but all appeal periods have not ended, check "Being pursued."

Type of Land-Use Approval Needed (e.g., plan amendments, rezones, conditional-use permits, etc.)	Cite Most Significant, Applicable Plan Policies & Ordinance Section References	Land-Use Approval:		
		<ul> <li>Obtained</li> <li>Denied</li> </ul>	<ul> <li>Being Pursued</li> <li>Not Being Pursued</li> </ul>	
		Obtained Denied	<ul> <li>Being Pursued</li> <li>Not Being Pursued</li> </ul>	
		Obtained Denied	<ul> <li>Being Pursued</li> <li>Not Being Pursued</li> </ul>	
		Obtained Denied	<ul> <li>Being Pursued</li> <li>Not Being Pursued</li> </ul>	
		Obtained Denied	<ul> <li>Being Pursued</li> <li>Not Being Pursued</li> </ul>	

Local governments are invited to express special land-use concerns or make recommendations to the Water Resources Department regarding this proposed use of water below, or on a separate sheet.

> **DOUGLAS COUNTY PLANNING DEPARTMENT ROOM 106, JUSTICE BUILDING** DOUGLAS COUNTY COURTHOUSE ROSEBURG, OR 97470

Name: Jennifer Arnold	Title: Planner	
Name: Jennifer Arnold Signature: Jennifer Arnold	Phone: 541-440-4289 Date: 10-31-14	
Government Entity: Douglas County	Planning Dept.	

Note to local government representative: Please complete this form or sign the receipt below and return it to the applicant. If you sign the receipt, you will have 30 days from the Water Resources Department's notice date to return the completed Land Use Information Form or WRD may presume the land use associated with the proposed use of water is compatible with local comprehensive plans. iterini Po

# **Receipt for Request for Land Use Information**

Applicant name:		
City or County:	Staff contact:	
Signature:	Phone:	Date:

Revised 2/8/2010

a - 70

-9

#### EXHIBIT "A"

# BOOK 1787 PAGE 710

ļ

. .

1

.

Ŀ

Lot 7, Echo Bend Estates Third Addition, Douglas County, Oregon,


#### SUBJECT TO:

- 1. Roads and highways and the rights of the public therein.
- 2. 2001-2002 taxes are a lien but not yet payable.
- 3. Rights of the public and governmental bodies in and to that portion of the premises described herein, now or at any time, lying below the ordinary high water mark of the North Umpqua River, including any ownership rights of the State of Oregon as to any portion of the premises, now or at any time, lying below the ordinary high water mark.
- 4. Any adverse claim based upon the assertion that said land or any portion thereox is now, or at any time has been below high water mark of the North Unpqua River.
- Right of way, including the terms and provisions thereof, granted by Albert E. Kent, et ux, to Pacific Telephone and Telegraph Company, recorded March 5, 1947, in Voluma 136, Page 136, Recorder's No. 61654, Deed Records of Douglas County, Oregon. (blanket easement)
- Right of way, including the terms and provisions thereof, granted by D&S Developers, to Pacific Power and Light Company, recorded November 7, 1969, in Book 436, Recorder's No. 69-12195, Records of Douglas County, Oregon. (blanket easement)
- 7. Covenants and restrictions, including the terms and provisions thereof, Recorder's No. 73-10001, and Republication and Extension of Protective Covenants, Recorder's No. 98-9563, Records of Douglas County, Oregon; BUT OMITTING ANY COVENANT, OR RESTRICTION BASED ON RACE, COLOR, RELIGION, SEX, HANDICAP, FAMILIAL STATUS, OR NATIONAL ORIGIN UNLESS AND ONLY TO THE EXTENT THAT SAID COVENANT (a) IS EXEMPT UNDER CHAPTER 42, SECTION 3607 OF THE UNITED STATES CODE OR (b) RELATES TO HANDICAP BUT DOES NOT DISCRIMINATE AGAINST HANDICAPPED PERSONS.

STATE OF OREGON J SS COUNTY OF DOLIGLAS J SS I, DOYLE SHUTCH, JR., COUNTY CLERK AND RECORDER OF CONVEXANCER, DO HEREBY CERTIFY THAT THIS DETROMENTIONS RECORDED

01 AUG 13 PH 2: 12

DOYLE SHAVER JR. DOUGLAS COUNTY CLERK



88031

114

RECEIVED NOV 12 2014 OWRD

2001-18731

### VA ROSEBURG HEALTHCARE SYSTEM

913 GARDEN VALLEY BLVD ROSEBURG, OR 97470

АХ

K KAVANAGGE To:

Phone:

**Company Name:** 

Fax: 503 986 0901

. Hadder H. Russel From: Phone: 541 680 7285

Company Name: VA ROSEBURG HEALTHCARE SYSTEM

Fax: 541 677 3189

Number of Pages: 2 Induding Cover

**Urgent:** No

Action Requested: Missing inter application.

Thank you : Debbie

RECEIVED NOV 12 2014 OWRD (-BB031

# KAVANAGH Kerry L

From:	KAVANAGH Kerry L
Sent:	Friday, November 07, 2014 3:33 PM
То:	debbie.hackler@va.gov
Cc:	GREW Scott A; SAUTER Jerry K; KAVANAGH Kerry L
Subject:	Surface water application for a permit received 11-7-14 in the name of Henry Russell & Debbie Hackler

Hi Debbie,

As I mentioned in our recent telephone conversation, the application materials we received today did not include the legal description of all lands where water will be diverted, crossed, and used. The legal description includes the metes and bounds or other government survey description. A copy of the deed, lands sales contract or title insurance policy may contain this information.

You may either send the legal description as an attachment to an email or you may fax a hard copy to 503-986-0901.

I understand that you will be out of town early next week, but will address this issue on Wednesday, November 12, 2014. Please call if you have any questions.

Thank you, Kerry

Kerry Kavanagh | Certificate Specialist, Water Rights Services Division

Oregon Water Resources Department | 725 Summer St. NE, Suite A, Salem, Oregon 97301 Voice 503.986.0927 | Fax 503.986.0901 Email: <u>Kerry,L,Kavanagh@state.or.us</u> Web: <u>http://oregon.gov/ORWD</u>