		Application	No. P. 78984		Date	FEES PAID	Receipt No.
		Permit	No		Date	Amount	Receipt No.
	FILE#: P 78984		No				
ELLEN DEYOUNG THOMAS, STANLEY		Certificate	110.				
3245 E FORK RD		Stream In	dex, Page No.				
WILLIAMS, OR	97544	ou cum m	uen, zuge 110.			Cert. Fee	
Date filed					Date	FEES REFUNDE	Check No.
Priority							
Action suspended until		Date	To Whom	ASSIGNMENTS Addres	5	Volum	ne Page
Return to applicant							
Date of approval							
CONSTRUC	CTION			REMARKS			
Date for beginning							
Date for completion			<u>.</u>				
Extended to				c			
Date for application of water							
Extended to							
PROSECUTION	OF WORK						
Form "A" filed							
Form "B" filed							
Form "C" filed							
FINAL PR	ROOF						
Blank mailed							
Proof received					×.,		
Date Certificate issued							

Application INO. 1- 1010 Permit No. STATE OF OREGON WATER RESOURCES DEPARTMENT NOTICE OF EXEMPT RESERVOIR SFELME C This notice is submitted pursuant to ORS 537.141, which provides that a water right is not needed for certain ponds/reservoirs which were in existence before January 1, 1993, are located off-channel and store less than 9.2 acre-feet of water or have a dam less than 10 feet in height. 0026 Landowner: (SON) Authorized Agent: (if applicable) STANLEY thomas EAST FORK ROAD 1245 Address: Telephone No. I/WE SUBMIT NOTICE OF THE FOLLOWING RESERVOIR(S): NOTE: Multiple reservoirs may be included in a single notification. For items 1-6 below, attach extra sheets for additional reservoir descriptions. 1. a tax lot map showing the location of the reservoir(s). Copies of portions of the maps are acceptable, provided SWNN information on the copy verifies the correct legal description.) Source of water: KUN Off / WINTER STREAM 2. з. Maximum height of the dam: Maximum water depth in the reservoir: 4. 5. Maximum storage capacity of reservoir: Size, description and location of any outlet pipe: NONE 6. Spill ways only 12/23 - Ellen De Young -will send in map. 🔬 🤄 January 7. Enclose evidence that t 1, 1993, such as one of 7.1 A dated aerial pho 😪 late area above, below and affidavit s 7.2 An other r zed); knowledgeable per 7.3 A dated map prepa al agency showing the locat 7.4 Construction rece ntation.

Declaration by Owner/Authorized Agent: Each of the reservoirs described herein was in existence before January 1, 1993, is located off-channel and stores less than 9.2 acre-feet of water or has a dam less than 10 feet in height. I/We believe the reservoir(s) qualifies under ORS 537.141 and OAR 690-11-014 for exemption from Oregon's water right filing requirements. Notice to Owners/Authorized Agent: Reservoirs that qualify for exemption under ORS 537.141 and OAR 690-11-014 shall be subject to the following conditions: The right to store or use water in the reservoir shall not 1. have priority over any water right; and The right to store and use water in the reservoir(s) shall be 2. subordinate to all future permitted or certificated water rights. THE UNDERSIGNED VERIFIES THAT TO THE BEST OF HIS/HER KNOWLEDGE AND BELIEF THE INFORMATION CONTAINED IN THIS NOTICE IS TRUE, CORRECT AND COMPLETE. Tanley Landowner/agent signature: romas SON (Print Name and Title) STANLEY Date: FOR WATER RESOURCES DEPARTMENT USE ONLY The foregoing Notice and accompanying data have been examined by authorized staff of the Water Resources Department. Based on

review of the information submitted, this Notice is received on , 1994 and assigned FILE NUMBER

cc: Watermaster District #

2153form9/19/94

LIFORNIA ALL-PURPOSE ACKNOWL	NALL:
	NININININININININININININININININININI
State of CALIFORNIA	· · · · · · · · · · · · · · · · · · ·
County of <u>SONOMA</u>	
on 14th Martine - 1994 hotors	me, MITCHELL M SESSI, NOTARY PUBLIC", NAME, TITLE OF OFFICER - E.G., "JANE DOE, NOTARY PUBLIC"
DATE DEIDIE I	NAME, TITLE OF OFFICER - E.G., "JANE DOE, NOTARY PUBLIC"
personally appeared	Y THOMAS
_	proved to me on the basis of satisfactory evidence
	to be the person(s) whose name(s) are
	subscribed to the within instrument and ac-
	knowledged to me that he/spe/they executed
MITCHELL M SESSI	the same in high that by high states
COMM. # 985703	capacity(ies), and that by bished/their signature(s) on the instrument the person(s),
SONOMA COUNTY SONOMA COUNTY My Comm. Expires Feb. 28, 1997	or the entity upon behalf of which the
AND ALL MAY COMMENT OF A STATE OF	person(s) acted, executed the instrument.
	WITNESS my hand and official seap
	An Manual .
<u> </u>	
	SIGNATURE OF NOTARY
	SIGNATURE OF NOTARY
	OPTIONAL
	OPTIONAL
Though the data below is not required by law, it may	OPTIONAL
Though the data below is not required by law, it may	OPTIONAL
Though the data below is not required by law, it may fraudulent reattachment of this form.	OPTIONAL prove valuable to persons relying on the document and could preven
Though the data below is not required by law, it may fraudulent reattachment of this form.	OPTIONAL prove valuable to persons relying on the document and could prever DESCRIPTION OF ATTACHED DOCUMENT
Though the data below is not required by law, it may fraudulent reattachment of this form. CAPACITY CLAIMED BY SIGNER INDIVIDUAL CORPORATE OFFICER	OPTIONAL prove valuable to persons relying on the document and could prever DESCRIPTION OF ATTACHED DOCUMENT
Though the data below is not required by law, it may fraudulent reattachment of this form. CAPACITY CLAIMED BY SIGNER INDIVIDUAL CORPORATE OFFICER TITLE(S)	OPTIONAL prove valuable to persons relying on the document and could prever DESCRIPTION OF ATTACHED DOCUMENT NOTICE OF EXEMPT RESERVOIR
Though the data below is not required by law, it may fraudulent reattachment of this form. CAPACITY CLAIMED BY SIGNER INDIVIDUAL CORPORATE OFFICER	OPTIONAL prove valuable to persons relying on the document and could prever DESCRIPTION OF ATTACHED DOCUMENT NOTICE OF EXEMPT RESERVOIR
Though the data below is not required by law, it may fraudulent reattachment of this form. CAPACITY CLAIMED BY SIGNER INDIVIDUAL CORPORATE OFFICER TITLE(S) PARTNER(S)	OPTIONAL prove valuable to persons relying on the document and could prever DESCRIPTION OF ATTACHED DOCUMENT NOTICE OF EXEMPT RESERVOIR
Though the data below is not required by law, it may fraudulent reattachment of this form. CAPACITY CLAIMED BY SIGNER INDIVIDUAL CORPORATE OFFICER TITLE(S) PARTNER(S) LIMITED GENERAL ATTORNEY-IN-FACT TRUSTEE(S)	OPTIONAL prove valuable to persons relying on the document and could prever DESCRIPTION OF ATTACHED DOCUMENT MOTICE OF EXEMPT RESERVOIR TITLE OR TYPE OF DOCUMENT MUE
Though the data below is not required by law, it may fraudulent reattachment of this form. CAPACITY CLAIMED BY SIGNER INDIVIDUAL CORPORATE OFFICER TITLE(S) PARTNER(S) LIMITED GENERAL ATTORNEY-IN-FACT	OPTIONAL prove valuable to persons relying on the document and could prever DESCRIPTION OF ATTACHED DOCUMENT MOTICE OF EXEMPT RESERVOIR TITLE OR TYPE OF DOCUMENT MUMBER OF PAGES
Though the data below is not required by law, it may fraudulent reattachment of this form.	OPTIONAL prove valuable to persons relying on the document and could prever DESCRIPTION OF ATTACHED DOCUMENT MOTICE OF EXEMPT RESERVOIR TITLE OR TYPE OF DOCUMENT MUE
Though the data below is not required by law, it may fraudulent reattachment of this form.	OPTIONAL prove valuable to persons relying on the document and could preven DESCRIPTION OF ATTACHED DOCUMENT DESCRIPTION OF ATTACHED DOCUMENT DOCTOCE OF EXEMPT RESERVED TITLE OR TYPE OF DOCUMENT DUE NUMBER OF PAGES 11-14-94
Though the data below is not required by law, it may fraudulent reattachment of this form.	OPTIONAL prove valuable to persons relying on the document and could preven DESCRIPTION OF ATTACHED DOCUMENT DESCRIPTION OF ATTACHED DOCUMENT DESCRIPTION OF FXEMT RESERVOIR TITLE OR TYPE OF DOCUMENT DWE NUMBER OF PAGES 11-14-94
Though the data below is not required by law, it may fraudulent reattachment of this form.	OPTIONAL prove valuable to persons relying on the document and could preven DESCRIPTION OF ATTACHED DOCUMENT DESCRIPTION OF ATTACHED DOCUMENT DESCRIPTION OF FXEMT RESERVOIR TITLE OR TYPE OF DOCUMENT DWE NUMBER OF PAGES 11-14-94

©1993 NATIONAL NOTARY ASSOCIATION • 8236 Remmet Ave., P.O. Box 7184 • Canoga Park, CA 91309-7184

11;

. j. .

WATER RECE SALED, OI, 1994

Water Resources Department of Oregon 3850 Portland Road N.E. Salem, Oregon 97310

Ellen DeYoung bought the property, as stated on the Notice of Exempt Reservoir, in 1986. The pond existed at the time of purchase and the previous owners said the pond was built in or about 1975.

> STANLEY THOMAS AUTHORIZED AGENT/KNOWLEDGEABLE PERSON

/homas 11/14/94 Tenley

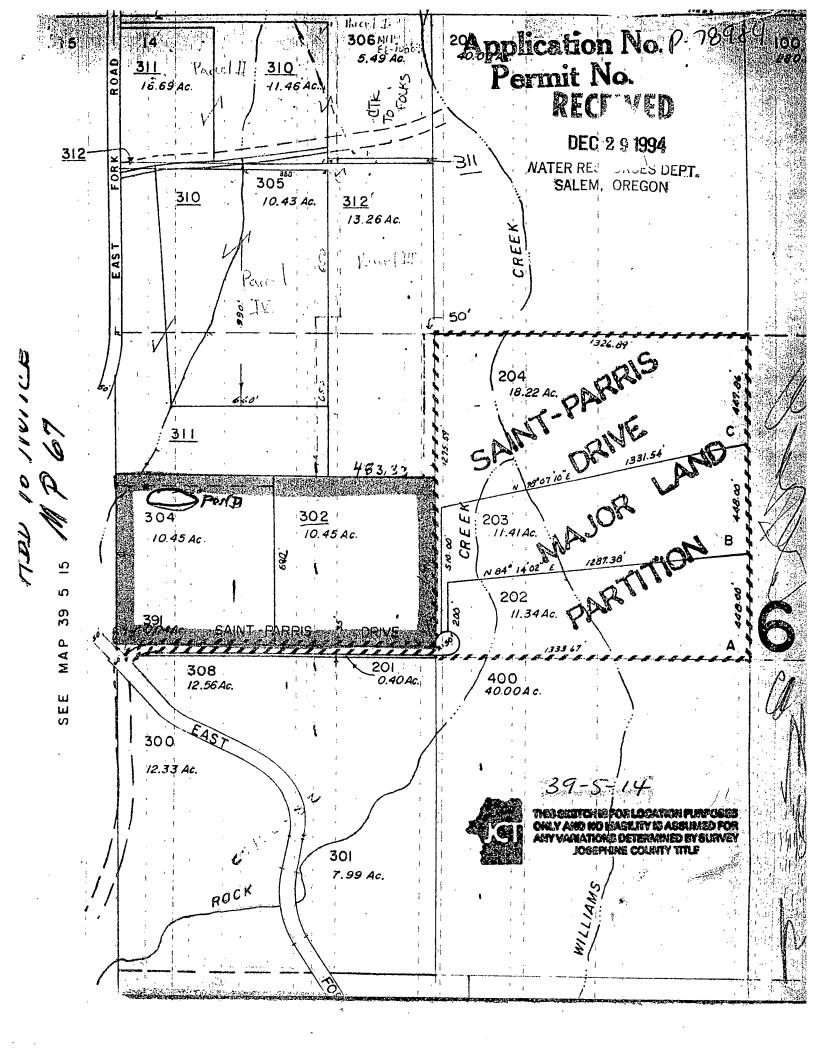
44 C	 ł	13	

. -

ί. • •	Name of the High
LIFORNIA ALL-PURPOSE ACKNOWLEDGMENT	NOV 2 8 1994
	SALEM, CHECON
State of CAUFORNIA	
County of SONOMA	
On 1417 November, 1994 before me, MITCHELL OF	OFFICER - E.G., "JANE DOE, NOTARY PUBLIC"
personally appeared <u>STANLEY</u> THOMAS	
personally known to me - OR - X proved to me on the	
•	on(\$) whose name(\$)(13/a
	ne within instrument and a
-	ne that he/ske/they execute
	http://http://their authorize and that by http://h
	the instrument the person(
_ ,,	upon behalf of which th
	d, executed the instrumer
COMM. # 985703 Ω NOTARY PUBLIC - CALIFORNIA Ω	
SONOMA COUNTY My Comm. Expires Feb. 28, 1997	nd and official seal.
Muche	SIGNATURE OF NOTARY
Unthe	SIGNATURE OF NOTARY
OPTIONAL	SIGNATURE OF NOTARY
Though the data below is not required by law, it may prove valuable to persons r	· · · · · · · · · · · · · · · · · · ·
Though the data below is not required by law, it may prove valuable to persons refraudulent reattachment of this form.	· · · · · · · · · · · · · · · · · · ·
Though the data below is not required by law, it may prove valuable to persons refraudulent reattachment of this form.	elying on the document and could pre-
Though the data below is not required by law, it may prove valuable to persons refraudulent reattachment of this form. CAPACITY CLAIMED BY SIGNER DESCRIP	elying on the document and could prev
Though the data below is not required by law, it may prove valuable to persons refraudulent reattachment of this form. CAPACITY CLAIMED BY SIGNER DESCRIP INDIVIDUAL CORPORATE OFFICER DURCHAS	elying on the document and could prev
Though the data below is not required by law, it may prove valuable to persons refraudulent reattachment of this form. CAPACITY CLAIMED BY SIGNER	elying on the document and could pre-
Though the data below is not required by law, it may prove valuable to persons refraudulent reattachment of this form. CAPACITY CLAIMED BY SIGNER	elying on the document and could prev
Though the data below is not required by law, it may prove valuable to persons refraudulent reattachment of this form. CAPACITY CLAIMED BY SIGNER	elying on the document and could prev
Though the data below is not required by law, it may prove valuable to persons refraudulent reattachment of this form.	elying on the document and could prev TION OF ATTACHED DOCUMEN THE DATE OF PROPERTY LE OR TYPE OF DOCUMENT RET
Though the data below is not required by law, it may prove valuable to persons refraudulent reattachment of this form.	elying on the document and could prev TION OF ATTACHED DOCUMEN THE DATE OF PROPERTY LE OR TYPE OF DOCUMENT RET
Though the data below is not required by law, it may prove valuable to persons refraudulent reattachment of this form. CAPACITY CLAIMED BY SIGNER CAPACITY CLAIMED BY SIGNER DESCRIP INDIVIDUAL CORPORATE OFFICER TITLE(S) PARTNER(S) LIMITED GENERAL ATTORNEY-IN-FACT TRUSTEE(S)	Pelying on the document and could prevent of the document and could prevent of the document of
Though the data below is not required by law, it may prove valuable to persons refraudulent reattachment of this form.	elying on the document and could prev TION OF ATTACHED DOCUMEN THE DATE OF PROPERTY LE OR TYPE OF DOCUMENT RET
Though the data below is not required by law, it may prove valuable to persons refraudulent reattachment of this form. CAPACITY CLAIMED BY SIGNER DESCRIP INDIVIDUAL CORPORATE OFFICER TITLE(S) PARTNER(S) GUARDIAN/CONSERVATOR GUARDIAN/CONSERVATOR SIGNER IS REPRESENTING:	Pelying on the document and could prevent of the document and could prevent of the document of
Though the data below is not required by law, it may prove valuable to persons refraudulent reattachment of this form. CAPACITY CLAIMED BY SIGNER DESCRIP INDIVIDUAL CORPORATE OFFICER TITLE(S) PARTNER(S) LIMITED GENERAL ATTORNEY-IN-FACT GUARDIAN/CONSERVATOR OTHER: SIGNER IS REPRESENTING: NAME OF PERSON(S) OR ENTITY(IES)	Pelying on the document and could prevent of the document and could prevent of the document of

•

©1993 NATIONAL NOTARY ASSOCIATION • 8236 Remmet Ave., P.O. Box 7184 • Canoga Park, CA 91309-7184



March 9, 1995

_ · .a. .

ELLEN DEYOUNG THOMAS, STANLEY 3245 E FORK RD WILLIAMS, OR 97544 Oregon

WATER RESOURCES DEPARTMENT

REFERENCE:

File # P-78984; Notice of Exempt Reservoir (Pond)

Your exempt reservoir notice has been received by the Department and has been assigned the above-referenced file number. We would like to ask you to refer to this number if you should need to contact us about the notice, your pond, or ponds if you have more than one.

To avoid any misunderstanding, we feel it is important to tell you that although we have received and filed your notice, we have not yet determined whether you are exempt from water right requirements. The watermaster responsible for the area in which the pond(s) is (are) located will help us apply the Water Resources Commission's administrative rules to your situation. These rules set the standards that determine which ponds require water rights and which are exempt. We will let you know the results as soon as we are able to complete our review of your pond(s)'s nature.

Since the department must rely initially on the information you submit to us, it is very important that the information be complete and accurate. If inspections show that your pond(s) does (do) not qualify as exempt, you could be asked to drain the pond(s) or submit a water right application or both. If you submit your application after January 1, 1995, it will be processed like any other application, since that is the deadline for filing water rights under the pond amnesty program.

The department will process your information as quickly as possible. However, because water right processing staff members are working hard to reduce a backlog of applications, it may be some weeks before you hear from us.

If you have questions, you may contact your watermaster. The enclosed brochure lists watermaster names, telephone numbers and addresses by county.

Sincerely,

Mr. Cory C. Engel Water Rights Research Assistant Water Rights/Adjudication Division

Enclosure: New Water Right Law for Pond Owners Brochure



Commerce Building 158 12th Street NE Salem, OR 97310-0210 (503) 378-3739 FAX (503) 378-8130



- **3** - **4** - **4**

RVD REGION:

97544

NAME: ELLEN DEYOUNG ADDRESS: 3245 E FORK RD CITY, STATE: WILLIAMS, OR PHONE NO. 503- 846-76/7

FILE #:P78984 RVD SALEM:

TRSQQ: 39-5-14

8/04/95

MAP & TL: 72 304

INSPECTED BY DAVID L - COWGIII INSPECTION DATE 11-14-95 TALKED TO:

SOURCE(S) OF WATER: SEEPALE FRUNOFF

USE(S) OF WATER: IRRIGATION

DESCRIBE POND: EXCAUATION

DESCRIBE DAM: EARTHEN &

SURFACE AREA: $A | R \in A /$


ASSUMED AVERAGE DEPTH: 12

DISCREPANCIES:

REMARKS:

COUNTY: JO

EXEMPT? N Roll OUER BERQUSE OF USE



March 9, 1995

Oregon

ELLEN DEYOUNG THOMAS, STANLEY 3245 E FORK RD WILLIAMS, OR 97544 W A T E R R E S O U R C E S D E P A R T M E N T

REFERENCE:

File # P-78984; Notice of Exempt Reservoir (Pond)

Your exempt reservoir notice has been received by the Department and has been assigned the above-referenced file number. We would like to ask you to refer to this number if you should need to contact us about the notice, your pond, or ponds if you have more than one.

To avoid any misunderstanding, we feel it is important to tell you that although we have received and filed your notice, we have not yet determined whether you are exempt from water right requirements. The watermaster responsible for the area in which the pond(s) is (are) located will help us apply the Water Resources Commission's administrative rules to your situation. These rules set the standards that determine which ponds require water rights and which are exempt. We will let you know the results as soon as we are able to complete our review of your pond(s)'s nature.

Since the department must rely initially on the information you submit to us, it is very important that the information be complete and accurate. If inspections show that your pond(s) does (do) not qualify as exempt, you could be asked to drain the pond(s) or submit a water right application or both. If you submit your application after January 1, 1995, it will be processed like any other application, since that is the deadline for filing water rights under the pond amnesty program.

The department will process your information as quickly as possible. However, because water right processing staff members are working hard to reduce a backlog of applications, it may be some weeks before you hear from us.

If you have questions, you may contact your watermaster. The enclosed brochure lists watermaster names, telephone numbers and addresses by county.

Sincerely,

Mr. Cory C. Éngel Water Rights Research Assistant Water Rights/Adjudication Division

Enclosure: New Water Right Law for Pond Owners Brochure



Commerce Building 158 12th Street NE Salem, OR 97310-0210 (503) 378-3739 FAX (503) 378-8130 Application No. 7-18787 Permit No. STATE OF OREGON WATER RESOURCES DEPARTMENT

NOTICE OF EXEMPT RESERVOIR

WATER RESOURCES DEPT. SALEM, OREGON

NOV 2 8 1994

PECCINE

This notice is submitted pursuant to ORS 537.141, which provides that a water right is not needed for certain ponds/reservoirs which were in existence before January 1, 1993, are located off-channel and store less than 9.2 acre-feet of water or have a dam less than 10 feet in height.

Add	ress: <u>3245</u> E	-	and the second second second second second
rv	ity State	<u>97544</u> Zip	503 846 761 Telephone No.
I/W	E SUBMIT NOTICE OF THE	FOLLOWING RESERVOIF	R(S):
NOTE	: Multiple reservoirs may be	e included in a single no	tification. For items 1-6
belo	ow, attach extra sheets for a	additional reservoir desc	criptions.
1.	The reservoir is . will. Ams 35, Range	located in Section	Township
	County. (Enclose a U	JS Geological Survey	topographical map or
Int	a tax lot map show Copies of portions		of the reservoir(s). acceptable, provided
NN	information on the		
	description.)	0.0 /	
2.	Source of water: Ru	IN Off / WINTER	STREAM
3.	Maximum height of the	e dam: 🖉 🖉 🗶	ŧ
4.	Maximum water depth i	in the reservoir:	B ft 14400 0000
5.	Maximum storage capac	city of reservoir:	Approx the former
6.			itlet pipe: NONE
0.		a rocacton or any of	TOTAL PIPE. TOOME
	Spill ways only		
7	Englogo outidongo that	t the recordination (z) of	visted before Tanuary
7.	1, 1993, such as one		xisted before January lowing:
		photograph which sho d surrounding the re	ws the immediate area eservoir(s);
		signed by the serson (signature mus	landowner or other st be notarized);
	7 3 A dated man pres	pared by a local st	ate or federal agency

SW

- 7.3 A dated map prepared by a local, state or federal agency showing the location of the reservoir; or
- 7.4 Construction receipts or other forms of documentation.

Declaration by Owner/Authorized Agent:

Each of the reservoirs described herein was in existence before January 1, 1993, is located off-channel and stores less than 9.2 acre-feet of water or has a dam less than 10 feet in height.

of com

I/We believe the reservoir(s) qualifies under ORS 537.141 and OAR 690-11-014 for exemption from Oregon's water right filing requirements.

Notice to Owners/Authorized Agent:

Reservoirs that qualify for exemption under ORS 537.141 and OAR 690-11-014 shall be subject to the following conditions:

- The right to store or use water in the reservoir shall not have priority over any water right; and
- The right to store and use water in the reservoir(s) shall be subordinate to all future permitted or certificated water rights.

THE UNDERSIGNED VERIFIES THAT TO THE BEST OF HIS/HER KNOWLEDGE AND BELIEF THE INFORMATION CONTAINED IN THIS NOTICE IS TRUE, CORRECT AND COMPLETE.

AND COMPLETE. Landowner/agent signature: Stanley Thomas

(Print Name and Title) STANLEY Thomas Son

Date:

FOR WATER RESOURCES DEPARTMENT USE ONLY

The foregoing Notice and accompanying data have been examined by authorized staff of the Water Resources Department. Based on review of the information submitted, this Notice is received on , 1994 and assigned FILE NUMBER

cc: Watermaster District #

11/14

2153form9/19/94

	NOV 2 8 1994
LIFORNIA ALL-PURPOSE ACKNOWL	EDGMENT WATCH WATCH DE DEPL
State of CALIFORNIA	
County of SONOHA	
On <u>14TH NOVEMBER, 1994</u> before n	me, MITCHELL M SESSI, NOTARY PUBLIC, NAME, TITLE OF OFFICER - E.G., "JANE DOE, NOTARY PUBLIC"
personally appeared	Y THOMAS
	proved to me on the basis of satisfactory evidence to be the person(s) whose name(s) share subscribed to the within instrument and ac- knowledged to me that he/she/they executed the same in hts/her/their authorized capacity(ies), and that by bis/het/their signature(s) on the instrument the person(s), or the entity upon behalf of which the person(s) acted, executed the instrument.
e	SIGNATURE OF NOTARY
	OPTIONAL
I hough the data below is not required by law, it may fraudulent reattachment of this form.	prove valuable to persons relying on the document and could preven
CAPACITY CLAIMED BY SIGNER	DESCRIPTION OF ATTACHED DOCUMENT
INDIVIDUAL CORPORATE OFFICER	NOTICE OF EXEMPT RESERVOIR TITLE OR TYPE OF DOCUMENT
INDIVIDUAL CORPORATE OFFICER TITLE(S) PARTNER(S) LIMITED GENERAL	NOTICE OF EXEMPT RESERVOIR TITLE OR TYPE OF DOCUMENT DNE
	NOTICE OF EXEMPT RESERVOIR TITLE OR TYPE OF DOCUMENT
INDIVIDUAL CORPORATE OFFICER TITLE(S) PARTNER(S) LIMITED GENERAL ATTORNEY-IN-FACT TRUSTEE(S)	NOTICE OF EXEMPT RESERVOIR TITLE OR TYPE OF DOCUMENT DNE
 INDIVIDUAL CORPORATE OFFICER TITLE(S) PARTNER(S) LIMITED GENERAL ATTORNEY-IN-FACT TRUSTEE(S) GUARDIAN/CONSERVATOR 	NOTICE OF EXEMPT RESERVOIR TITLE OR TYPE OF DOCUMENT DNE NUMBER OF PAGES
 INDIVIDUAL CORPORATE OFFICER TITLE(S) PARTNER(S) LIMITED GENERAL ATTORNEY-IN-FACT TRUSTEE(S) GUARDIAN/CONSERVATOR 	NOTICE OF EXEMPT RESERVOIR TITLE OR TYPE OF DOCUMENT DNE NUMBER OF PAGES

Water Resources Department of Oregon 3850 Portland Road N.E. Salem, Oregon 97310

Ellen DeYoung bought the property, as stated on the Notice of Exempt Reservoir, in 1986. The pond existed at the time of purchase and the previous owners said the pond was built in or about 1975.

> STANLEY THOMAS AUTHORIZED AGENT/KNOWLEDGEABLE PERSON

Stanley Thomas 1/14/94

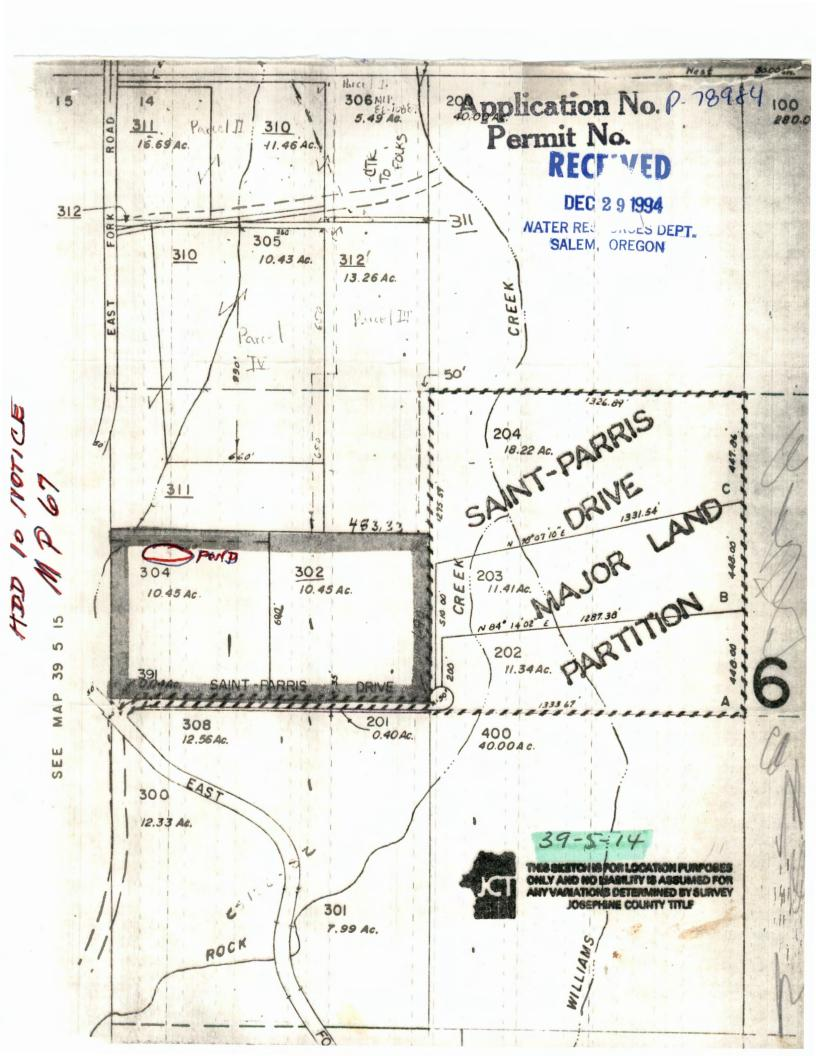
100		1			
11 13				· 8 /	
			17 1	1.1	

LIFORNIA ALL-PURPOSE ACKNOWLE	DGMENT WATER
	SALEM, OREGON
State of CALIFORNIA	_
County of SONOMA	_
On 1417 Novemberg 1994 before me	MITCHECL M SESSI, NOTARY PUBLIC, NAME, TITLE OF OFFICER - E.G., "JANE DOE, NOTARY PUBLIC"
personally appeared STANLEY TR	NAME(S) OF SIGNER(S)
MITCHELL M SESSI COMM. # 985703 NOTARY PUBLIC - CALIFORNIA SONOMA COUNTY My Comm. Expires Feb. 28, 1997	wed to me on the basis of satisfactory evidence to be the person(s) whose name(s) s/are subscribed to the within instrument and ac- knowledged to me that he/ske/they executed the same in hs/her/their authorized capacity(ies), and that by hs/her/their signature(s) on the instrument the person(s), or the entity upon behalf of which the person(s) acted, executed the instrument. WITNESS my/hand and official seal.
	PTIONAL
Though the data below is not required by law, it may pro fraudulent reattachment of this form.	PTIONAL
Though the data below is not required by law, it may pro fraudulent reattachment of this form. CAPACITY CLAIMED BY SIGNER	
Though the data below is not required by law, it may pro fraudulent reattachment of this form.	PTIONAL
Though the data below is not required by law, it may profraudulent reattachment of this form.	PTIONAL
Though the data below is not required by law, it may profraudulent reattachment of this form.	PTIONAL
Though the data below is not required by law, it may profraudulent reattachment of this form. CAPACITY CLAIMED BY SIGNER INDIVIDUAL CORPORATE OFFICER TITLE(S) PARTNER(S) LIMITED GENERAL ATTORNEY-IN-FACT	PTIONAL ove valuable to persons relying on the document and could prevent DESCRIPTION OF ATTACHED DOCUMENT PURCHASE DATE OF PROPERTY TITLE OR TYPE OF DOCUMENT REPORT
Though the data below is not required by law, it may pro- fraudulent reattachment of this form. CAPACITY CLAIMED BY SIGNER INDIVIDUAL CORPORATE OFFICER INDIVIDUAL CORPORATE OFFICER INDIVIDUAL GENERAL GENERAL GENERAL GENERAL GUARDIAN/CONSERVATOR	PTIONAL ove valuable to persons relying on the document and could prevent DESCRIPTION OF ATTACHED DOCUMENT PURCHASE DATE OF PROPERTY TITLE OR TYPE OF DOCUMENT REPORT
Though the data below is not required by law, it may pro- fraudulent reattachment of this form. CAPACITY CLAIMED BY SIGNER INDIVIDUAL CORPORATE OFFICER INDIVIDUAL CORPORATE OFFICER INDIVIDUAL GENERAL GENERAL GENERAL GENERAL GUARDIAN/CONSERVATOR	PTIONAL we valuable to persons relying on the document and could prevent DESCRIPTION OF ATTACHED DOCUMENT PURCHASE DATE OF PROPERTY TITLE OR TYPE OF DOCUMENT REPORT NUMBER OF PAGES 11-14-94

8

e.

©1993 NATIONAL NOTARY ASSOCIATION • 8236 Remmet Ave., P.O. Box 7184 • Canoga Park, CA 91309-7184



7. 78984

MINIMUM APPLICATION REQUIREMENTS TO FILE:

T 2152 - orrighting anall HUHUM nonda
B 2153 - existing, small, EXEMPT ponds
28.29 Z.21.95 JD NOTICE OF EXEMPT RESERVOIR form (or letter if prior to April 8, 1994).
ate & initials) if prior to April 8, 1994).
Appropriate map (see item 1 on form).
$\frac{1}{\sqrt{\Omega}}$ Appropriate map (see item 1 of iorm).
Evidence that reservoir existed before anuary 1, 1993 (one or more of the following: dated aerial hoto, NOTARIZED affidavit, dated map from agency, construction eccipts or other documentation).
Items 2, 3, 4, 5, and 6 are completed.
AB Signature (and title, if applicable)
IB 2153 - non-exempt existing ponds (large, on-channel)
complete Minimum Requirements to File on reverse, except <u>before</u> outing to Data Center, change priority date to 1/1/1993. Also, confirm the following:
Possint of pridonar that reprint original
Receipt of evidence that reservoir existed before January 1, 1993 (one or more of the following: dated derial photo, NOTARIZED affidavit, dated map from agency, construction receipts or other documentation)
Defore January 1, 1993 (one or more of the following: dated derial photo, NOTARIZED affidavit, dated map from agency, construction receipts or other documentation)
efore January 1, 1993 (one or more of the following: dated derial photo, NOTARIZED affidavit, dated map from agency, construction receipts or other documentation) HB 2107 - wetland, stream restoration and storm water
Defore January 1, 1993 (one or more of the following: dated derial photo, NOTARIZED affidavit, dated map from agency, construction receipts or other documentation)
efore January 1, 1993 (one or more of the following: dated derial photo, NOTARIZED affidavit, dated map from agency, construction receipts or other documentation) HB 2107 - wetland, stream restoration and storm water
<pre>defore January 1, 1993 (one or more of the following: dated derial photo, NOTARIZED affidavit, dated map from agency, construction receipts or other documentation)</pre> HB 2107 - wetland, stream restoration and storm water management Complete Minimum Requirements to File on reverse EXCEPT DO NOT ROUTE TO DATA CENTER, BUT DO ROUTE TO CAROL. Also confirm the following: Name/address of adjacent property owner
Defore January 1, 1993 (one or more of the following: dated derial photo, NOTARIZED affidavit, dated map from agency, construction receipts or other documentation) HB 2107 - wetland, stream restoration and storm water management Complete Minimum Requirements to File on reverse EXCEPT DO NOT ROUTE TO DATA CENTER, BUT DO ROUTE TO CAROL. Also confirm the following: Name/address of adjacent property owner within 1/4 mile
Defore January 1, 1993 (one or more of the following: dated derial photo, NOTARIZED affidavit, dated map from agency, construction receipts or other documentation) HB 2107 - wetland, stream restoration and storm water Management Complete Minimum Requirements to File on reverse EXCEPT DO NOT Complete Minimum Requirements to File on reverse EXCEPT DO NOT ROUTE TO DATA CENTER, BUT DO ROUTE TO CAROL. Also confirm the following: within 1/4 mile Map with scale not less than 2 in.=1 mi.
Defore January 1, 1993 (one or more of the following: dated derial photo, NOTARIZED affidavit, dated map from agency, construction receipts or other documentation) HB 2107 - wetland, stream restoration and storm water management Complete Minimum Requirements to File on reverse EXCEPT DO NOT ROUTE TO DATA CENTER, BUT DO ROUTE TO CAROL. Also confirm the following: within 1/4 mile Map with scale not less than 2 in.=1 mi. CWRE map if > 10 feet dam or > 9.2 AF Description of proposed use
Defore January 1, 1993 (one or more of the following: dated derial photo, NOTARIZED affidavit, dated map from agency, construction receipts or other documentation) HB 2107 - wetland, stream restoration and storm water management Complete Minimum Requirements to File on reverse EXCEPT DO NOT ROUTE TO DATA CENTER, BUT DO ROUTE TO CAROL. Also confirm the following: within 1/4 mile Map with scale not less than 2 in.=1 mi. CWRE map if > 10 feet dam or > 9.2 AF Description of proposed use Condition addressed
Defore January 1, 1993 (one or more of the following: dated derial photo, NOTARIZED affidavit, dated map from agency, construction receipts or other documentation) HB 2107 - wetland, stream restoration and storm water management Complete Minimum Requirements to File on reverse EXCEPT DO NOT ROUTE TO DATA CENTER, BUT DO ROUTE TO CAROL. Also confirm the following: within 1/4 mile Map with scale not less than 2 in.=1 mi. CWRE map if > 10 feet dam or > 9.2 AF Description of proposed use
Defore January 1, 1993 (one or more of the following: dated derial photo, NOTARIZED affidavit, dated map from agency, construction receipts or other documentation) HB 2107 - wetland, stream restoration and storm water management Complete Minimum Requirements to File on reverse EXCEPT DO NOT ROUTE TO DATA CENTER, BUT DO ROUTE TO CAROL. Also confirm the following: within 1/4 mile Map with scale not less than 2 in.=1 mi. CWRE map if > 10 feet dam or > 9.2 AF Description of proposed use Condition addressed
Defore January 1, 1993 (one or more of the following: dated Aerial photo, NOTARIZED affidavit, dated map from agency, construction receipts or other documentation) AB 2107 - wetland, stream restoration and storm water management Complete Minimum Requirements to File on reverse EXCEPT DO NOT ROUTE TO DATA CENTER, BUT DO ROUTE TO CAROL. Also confirm the following: