	Applica	tion No	4848	3			FEES I		
Name GEORGE HORNING			3642			7-23-71	Amou 30.		Receipt No. 24905
Ву					1716	***************************************			
Address Route 3, Box 588	Certific	cate No.	11000	Cort. No. D		************************	**********		************
Corvallis, Oregon 97330		row	Cancelled - sp. or F	Rec. Vol. P. 201		************************	**********		**************
	Stream	Index, Page 1	No. 2-1/E			3-20-75	1.50	)	45750
								UNDEI	
Date filed July 23, 1971						Date	Amou		Check No.
Priority July 23, 1971				ACCICALMENTS		***************************************	*********		************
'Action suspended until	Date		To Whom	ASSIGNMENTS	Addr	ess	1.	Volume	Page
3 3 5 6 5 5			***************************************		**************	******************		***********	
Returned to applicant					*************	******************		***********	******************************
Date of approval March 13, 1973			***************************************		***************	****************		**********	**
CONSTRUCTION				REMARKS					
Date for beginning March 13, 1974	1.3	efs from Lor	g Tom River	for Irrigation a	nd supp	lemental in	rigati	lon	
Date for completion October 1, 1974	of 10	3.3 acres	**********************	**********************		***********		)*************************************	
Extended to		***************************************	***************************************			~~~~~~~~~~	***********		
***************************************					************	***********	***********		
Date for application of waterOctober 1, 1975		***************			~*********	**********************			***********
Extended to		*****************		***********************************		************			***********
***************************************	******************	******************	***************************************			**********************		************	********
PROSECUTION OF WORK		***************		***************************************			***********	************	***************************************
Form "A" filed		****************	**************	***************************************		************	***********		
Form "B" filed	***************************************	*****************	*******************************	***************************************		*********	**********	*************	
Form "C" filed <i>Apull</i> 11, 1923		***********			•••••••	***************	***********	**********	
***	***************************************		*******************************			*************	***********	*******	************
FINAL PROOF	***********	**********					***********	************	
Blank mailed FEB 27 1975		************				*****************	***********	**********	****************
Proof received			***********************		.,	*****************	************	**********	**********
Date certificate issued APR 1 4 1975			***************************************			******************	**********	***********	***********
NOV 17 1983		SP*44058-	119						

#### Form C

IMPORTANT—This form is a notice to the State Engineer that permittee is ready to make final proof to the extent to which the water has actually been applied to the intended use under the terms of the permit. Permittee is cautioned that Certificate of Water Right will be issued based on the extent of the quantity and use as determined by the final proof inspection and survey which will be made in response to the filing of this Form C.

NOTE: In the case of an irrigation scribed in the permit, which is the permit in the permit in the permit is the permit in the permit in the permit in the permit is the permit in the p	permit, this Form C should n h it is intended to irrigate un il to the State Engineer, Salem, O	ot be mailed to the der this permit at regon 97310, when all	e State Engineer until any time, has actually l of the water has been app	all of the land de-
				No. 48483
NOTICE OF CO	MPLETE APPLICATION	OF WATER T		
I George Ho	ming	,	the holder of Permi	t No. 36422
to appropriate the public water		-	eucy.	beneficial use in
Remarks:		***********		************************
	A.	**********	***********************	*********************
IN WITNESS WHEREO	F, I have hereunto set my	hand this 4	day of Afen	il , 1973 ellis, Osego
	Cancele Entered Mark Records:	ed Sp. Or. V	37, page 309	
	Index Cards Decree/Vault Decree/safe Certificate Plat Cards		Str. Index map Str. Index list Name Chaindex X Ref. Chaindex Permit File	

Orders to:

Order Book

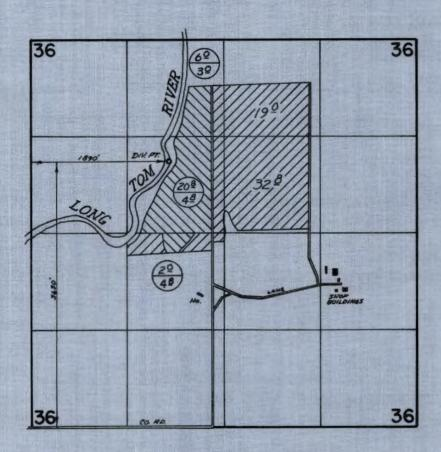
Watermaster Party Submitting Affidavit

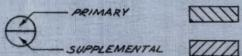
X Ref. Chainder Permit File

Adj. Folder

Permit Folder Transfer File

## T.13S., R.5W., W.M.





# FINAL PROOF SURVEY

Application N	o. 48483 IN NA	ME OF	No. 36	422
GE	ORGE	HORN	ING	
Surveyed Amer	24 19	73, by 3	NoRBY	

7:11

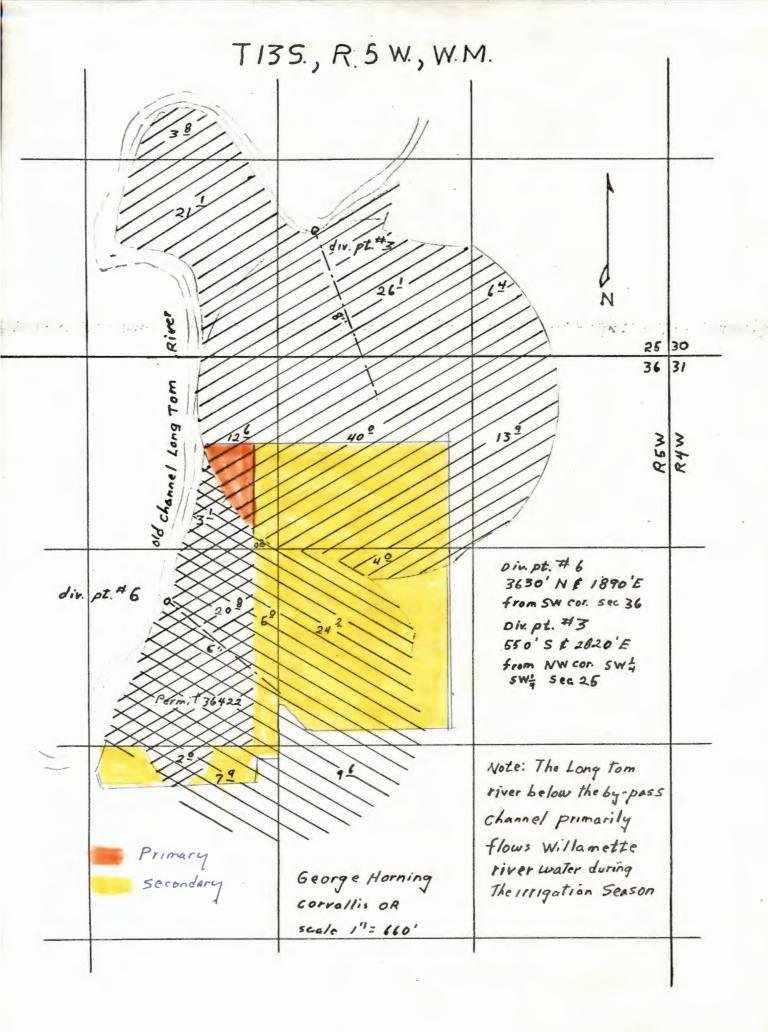
## RECEIVED

MAY 1 2 1983

WATER RESOURCES DEPT. SALEM, OREGON

#### AFFIDAVIT

(1), (We), George Horning , being first duty sworn, depose
and say that (I am), (we are) the owner(s) of the following described land:
In tsec 36 T 13 S R 5 W east of Long Tom River described in detail with legal description filed with permit 36422
and the water right appurtenant thereto, which is for the appropriation of $1.17$
cubic foot of water persecond from Long Tom River for the irrigation  Supplemental of: 19.0 acres NW1 NE1 2.9 acres NE1 NW1 32.6 acres SW1 NE1 Sec 36 T 13 S R 5 W  3.0 acres NE2 NW2 as identified further by 1.8 acres NE2 SW1 Sec 36 T 13 S R 5 W.
with a priority date of July 23 1971 , as evidenced by the certificate
recorded at Page 41983 , Volume 34 , State Record of Water Right Certificates
that (I), (we) have abandoned any and all interest in and to said water right and
request the same be canceled.
IN WITNESS WHEREOF, (I), (we) have hereunto set (my), (our) hand(s)
this, day of
George Horning
Subscribed and sworn to before me this //d day of May
, 1983.
Beonn
Notary Public for Oregon
My Commission Papires



#### STATE OF OREGON

COUNTY OF THE PROPERTY.

### CERTIFICATE OF WATER RIGHT

This Is to Certify, That

079

of Route 3, Box 580, Corvallie , State of Oregon, has made proof to the satisfaction of the STATE ENGINEER of Oregon, of a right to the use of the waters of Long Ton River

a fributary of 19.9 Willamotte River for the purpose of irrigation of 20.0 acres and supplemental irrigation of 64.4 acres

under Permit No. 36422 of the State Engineer, and that said right to the use of said waters has been perfected in accordance with the laws of Oregon; that the priority of the right hereby confirmed dates from July 23, 1971

that the amount of water to which such right is entitled and hereby confirmed, for the purposes aforesaid, is limited to an amount actually beneficially used for said purposes, and shall not exceed 1.17 cubic feet per exceed

or its equivalent in case of rotation, measured at the point of diversion from the stream. The point of diversion is located in the SEL END, Section 36, T. 13 S., E. 5 W., W. H., 3630 feet North and 1890 feet East from SV Corner Section 36.

The amount of water used for irrigation, together with the amount secured under any other right existing for the same lands; shall be limited to amount dationsh of one cubic foot per second per acre, or its equivalent for each earn irrigated and shall be further limited to a diversion of not to exceed 20 more foot per acre for each acre irrigated during the irrigation exceed a condition provided further that the right allowed herein shall be limited to any deficiency in the available supply of any prior right existing for the same land and shall not exceed the limitation allowed herein.

and shall

conform to such reasonable rotation system as may be ordered by the proper state officer.

A description of the place of use under the right hereby confirmed, and to which such right is appartenant, is as follows:

Supplemental

1017 2033 12.84


3./ -6.0 acres 20.8 acres 2.0 acres 29:0 acres -30:0 acres -3:0 acres -4:0 acres -4:0 acres Section 36 T. 13 S., R. 5 V., V. H.

These stay

This certificate describes that portion of the water right confirmed by the prior certificate recorded at page  $\frac{91983}{1983}$ , Volume  $\frac{34}{1983}$ , State Record of Water Right Certificates, NOT canceled by the provisions of an order of the Water Resources Director entered on  $\frac{5-2}{3}$ ,  $\frac{1983}{3}$ .

The issuance of this superseding certificate does not confirm the status of the water right in regard to the provisions of ORS 540.610 pertaining to forfeiture or abandonment.

7006B



## Water Resources Department

### MILL CREEK OFFICE PARK

555 13th STREET N.E., SALEM, OREGON 97310

PHONE 378-3066

May 31, 1983

George Horning Route 3, Box 588 Corvallis, OR 97330

REFERENCE: File 48483

Enclosed is a copy of the Water Resources Director's order entered May 23, 1983, canceling a part of the water right evidenced by the certificate recorded at page 41983, Volume 34, State Record of Water Right Certificates, as authorized by your affidavit.

Our records have been changed and the part of the water right evidenced by the certificate will be of no further force or effect.

Sincerely,

SAMUEL R. ALLISON Supervisor Transfer Section SRA:wpc

cc: L. Gene McGinnis, Watermaster

enclosure

0056/I 6700B

## BEFORE THE WATER RESOURCES DIRECTOR OF OREGON BENTON COUNTY

IN THE MATTER OF CANCELLATION	)	
OF A PORTION OF A WATER RIGHT IN THE NAME OF GEORGE HORNING	)	ORDER

On May 12, 1983, George Horning submitted an affidavit that he is the owner of a certain water right and the lands to which the water right is appurtenant; that he has abandoned any and all interest in and to the said water right and requests the same be canceled.

The water right in question is a portion of the right described by the certificate recorded at page 41983, Volume 34, State Record of Water Right Certificates, in the name of George Horning, and is for the use of not to exceed 0.84 cubic foot per second of water from Long Tom River, with a date of priority of July 23 1971, for primary irrigation of 2.9 acres in NE 1/4 NW 1/4 and supplemental irrigation of 19.0 acres in NW 1/4 NE 1/4, 32.6 acres in SW 1/4 NE 1/4, 3.0 acres in NE 1/4 NW 1/4, 4.8 acres in SE 1/4 NW 1/4 and 4.8 acres in NE 1/4 SW 1/4, Section 36, Township 13 South, Range 5 West, WM.

ORS 540.621 provides that: "Whenever the owner of a perfected and developed water right certifies under oath to the Water Resources Director that the water right has been abandoned by him and that he desires cancellation thereof, the Water Resources Director shall enter an order canceling the water right."

NOW, THEREFORE, it hereby is ORDERED that the said water right, being a portion of the right described by the certificate recorded at page 41983, Volume 34, State Record of Water Right Certificates, is canceled.

It is FURTHER ORDERED that the said certificate of water right is canceled, and in lieu thereof a new certificate be issued to describe the balance of water right NOT involved in this proceeding.

Dated at Salem, Oregon, this 23rd day of May, 1983.

JAMES E. SEXSON

Director

0056/r 6571B

Robert W. Straub XXXXXXXXXX

February 27, 1975

George Horning Route 3, Box 588 Corvallis, OR 97330 48483

Dear Mr. Horning:

Enclosed is the final proof in connection with the incomplete water right represented by your permit number. 36422.

The data contained in the proof, which is based on an inspection and survey of your project made by a representative of this department, defines the extent to which your water right has been completed within the terms of your permit. The proof should be dated and signed by you and returned to this office.

Upon receipt of the proof, properly executed and accompanied by the statutory recording fee of \$1.50, a certificate of water right will be issued confirming the right thereunder and, after being recorded in the county records, will be forwarded to you.

Very truly yours,

Z. sheler

CHRIS L. WHEELER State Engineer

Form 117

Enclosure

The enclosed map may be retained for your own records.

## STATE ENGINEER

#### WATER RESOURCES DEPARTMENT

1178 CHEMEKETA STREET N.E. • SALEM, OREGON • 97310 • Phone 378-3739

April 11, 1973

File No. 48482 48483

Ivan and George Horning Route 3, Box 588 Corvallis, OR 97330

#### Gentlemen:

This will acknowledge receipt of your notice to the effect that complete application of water has been made under permit No. 36421 and 36422.

Pursuant to your report and in line with the general practice of this office, a survey will be made at a later date.

After this survey, proof may be made and certificate issued covering the actual use of water as found by the engineer. In case of irrigation, any lands described in the permit that have not been irrigated will be automatically eliminated from the water right.

In the meantime, the permit which you hold will be valid evidence of the water right in question so long as you continue to use the water.

Very truly yours,

CHRIS L. WHEELER State Engineer

Form 128 gkd

March 28, 1973

George Horning Route 3, Box 588 Corvallis, OR 97330 48483

48483, permit No. 36422 with map.

48483 48482 G-1433 G-3980

Mr. Harold Werth County Agent OSU Extension Service P. O. Box B Corvallis, Oregon

Dear Mr. Werth:

It is not mandatory that Ivan Horning enter into a contract for purchase of stored water in Fern Ridge Reservoir to complete his application 48483. Any permit issued would provide for appropriation of the natural flow of the reservoir available at the diversion point over that required to satisfy existing rights. Although water may enter the Long Tom Channel from the Willamette River, a permit would not provide for the right to demand that the Willamette flow be maintained at a level so it would flow to the Long Tom Channel.

The application requires some change in item 8 in the listing of acreage for supplemental irrigation. A right exists where the irrigation of the lands shown on the enclosed (final proof map made in connection with permit 6-3165 except for that part with a double hatcheuring on the North side which was canceled. This leaves 2.2 acres in the NE% NW%, 4.2 acres in the SE% NW%, 25.0 acres in the NW% NE%. The supplemental tabulation in item 8 of application 48483 should agree with this.

Application 48482 is made to supply a supplemental supply for lands under permit \$7737. If there is a discrepancy between the acreage figures for the NEW SWW and SEW SWW, Section 25, which is minor, but it should agree with the first permit. I am enclosing a copy of the map submitted with the application which was approved by permit G-3737 for your information.

Application 48243 is in satisfactory form.

I am returning applications 48482 and 48483 for correction. Both applications are endorsed so that in order to retain the original dates of priority they must be received in this office on or before April 30, 1973.

Very truly yours,

Trevor Jones Assistant

TJ:st Enc. October 11, 1972

Mr. George Horning Route 3, Box 588 Corvallis, OR 97330

Dear Sir:

This will acknowledge an application for a permit to appropriate 1.3 cubic feet of water per second from the Long Tom River for the irrigation of 31.9 acres and the supplemental irrigation of 70.8 acres, a reproducible map, and the fees of \$30.65 for which our receipt numbered 24905 is enclosed.

This application has been filed and numbered 48483.

Although your application is in satisfactory form for the issuance of a permit, perhaps it would be advisable to negotiate a contract with the Bureau of Reclamation for the release of a specific number of acre feet of stored water from the Fern Ridge Reservoir for the irrigation of your lands since the natural flow of the Long Tom River has been appropriated. If you do wish to enter into a contract with the Bureau of Reclamation, it will be necessary to amend your application to include the Fern Ridge Reservoir as a source of water.

Further action will be held on your application for a reasonable length of time pending your reply.

Very truly yours,

Thomas E. Shook

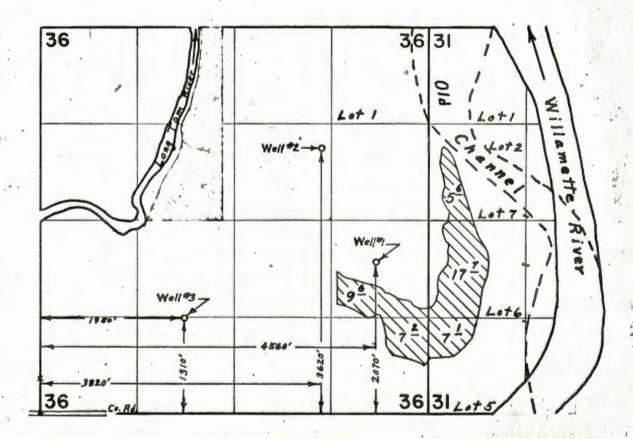
02 1 3 4 h "

(30)

TES:bjs Enclosure Trev
Proof Sent
on only
one well

W. acreage deleted according to A-48483

# T.13 S.R. 4 & 5 W. W.M.



# FINAL PROOF SURVEY

Application No. G-3837 Permit No. G-3693 IN NAME OF

GEORGE HORNING

Surveyed Sept. 1. 1970, by L. E. Gould

a tributary of

### STATE OF OREGON

COUNTY OF

HENTON

RECEIVL MAR 2 0 1975 STATE ENGINEER SALEM, OREGON

### Proof of Appropriation of Water

GEORGE HORNING

of Route 3, Box 588, has applied beneficially the waters of

, State of Oregon

97330

Long Tom River

Willamette River

for the purpose of

irrigation of 28.8 acres and supplemental irrigation of 64.4 acres

under Permit No. 36422 of the State Engineer, and that completed under the terms of said permit; that the priority of the under Permit No. of the State Engineer, and that the use of said waters has been right dates from

July 23, 1971

that the amount of water for the purposes aforesaid, has been actually beneficially used in the amount of

1.17 cubic feet per second

or its equivalent in case of rotation, measured at the point of diversion from the stream. The point of diversion is located in the SE NV., Section 36, T. 13 S., R. 5 W., W. M., 3630 feet North and 1890 feet East from SW Corner Section 36.

The amount of water used for irrigation, together with the amount secured under any other right existing for the same lands, shall be limited to one-eightieth of one cubic foot per second per acre, or its equivalent for each acre irrigated and shall be further limited to a diversion of not to exceed 2% acre feet per acre for each acre irrigated during the irrigation season of each year, provided further that the right allowed herein shall be limited to any deficiency in the available supply of any prior right existing for the same land and shall not exceed the limitation allowed herein,

conform to such reasonable rotation system as may be ordered by the proper state officer. A description of the place of use under the right, and to which such right is appurtenant, is as follows:

Primary	Supplemental	
	19.0 acres	nwi nei
	32.8 acres	SW NE
6.0 acres	3.0 acres	net nwi
20.8 acres	4.8 acres	SET NW
2.0 acres	4.8 acres	net swi
	Section 36	
	2. 13 8 R. 5 W., W. M.	

I have read the above and foregoing proof of appropriation of water; I know the contents thereof, and that the facts therein stated are true.

IN WITNESS WHEREOF, I have hereunto set my hand this 19 day of March

19.75.

George Horning

ECEIVED T135 R4 \$5 W W.M. SALEM OREGON Water Right Mag Walland Five 0 of Permit GBLS N 920 30 L Ref. Cor W810' Rt 3 Box 588, Corvollis Oregon 500/01=660' Unne 1971 Application No. 48483
Permit No. 36422 STATE ENGINEER SALEM OREGON

## Abstract of Permit No.

Application No.

Certificate No.

Name

George Horning Route 3, Box 588

Address

Corvallis, Oregon

Source of water supply

Use

supplemental irrigation of

Point of diversion

3630' N & 1890' E From SW COR SEC 36 set NWt of Sec. 36, T. 13 S., R. 5 W., W.N.,

Number of acres

DESCRIPTION OF LAND TO BE IRRIGATED OR PLACE OF USE

100		0	200	NE	31/4	43	153	N	V1/4	4		SV	V1/4		SE¼		14	
Twp.	Range	Sec.	NE!4	NW1/4	SW14						NE¼ NW¼ SW¼			SE14				
	-	-		+	+		2.24			24,5				8				
138	5W	36		23.0	40.0		0.04	Sec. 1	- AN		4	-2000	(May	Van in				1
		and the			Vn y					106.30	2			Ch.	03	4		100
	T. A.			+	sup	plum	entel	-	GR-2440	G-1433	6-2027			A	VO S		6.	Lu
				2	pri	nary				6-1365 54534	G-1865 32406		11/2		80	2: 1	Sep	Je Je
			NIV	14 1	VE4	a			40-								190	1
			SW	4 1	VE4	-			290	40°			9		0		32 <sup>8</sup>	A.
			NE	4 1	W4	-			44	40		( (n =		334			3.0	60
			SE	7 1	VW4	-			15	43							48	20
		1	NE	4 5	W4				15		336				1.4		48	20

Priority date

Amount of water

Time limit to begin construction

Time limit to complete construction \_\_\_\_\_\_ extended to

Time limit to completely apply water 10.138 extended to

extended to

extended to

This appropriation shall be limited to 1/80 of one cubic foot per second or its equivalent for each acre irrigated and shall be further limited to a diversion of not to exceed 24 acre feet per acre for each acre irrigated during the irrigation season of each year, provided further that the right allowed herein shall be limited to any deficiency in the available supply of any prior right existing for the same land and shall not exceed the limitation allowed herein, and shall b

INFO- Ivan Horning - He showed us land and D.v. PT , MARE ON HIMTE to toptedA Source - Long Tom River Beerge Borning DIV. Pt - Directly out of River

Vanne

Adaress

Source of water making Lone Took Blver

Moror - Orrelosed moraginal informations & malesginal 40 PQ 3550

Point of diversion

Number of acres TO A PERSON NAMED IN COLUMN TWO

Pump - Jacob Expans no darabuse as or dia sa nonsequence RIPE - 36,000 " 6" Alum. 53,000' 3" How Some 4" & E" ACTOS - 360 RB 30 3/6×0 (100 mox) LIFT - H15'

PROP MINT

Priority date

A MOUNT OF WATER

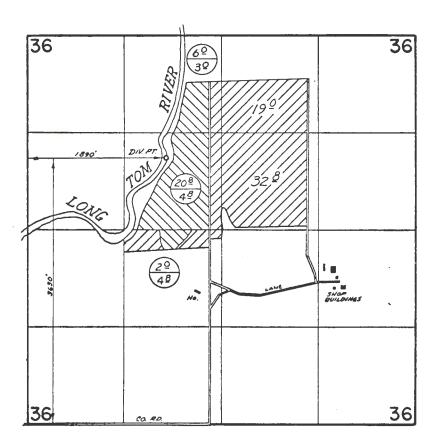
TIE - SWCOK Sec 36 Land and D.P. on Photo DF Jogeth Computer in the same

Time knot to completely apply Carter to Lateraled to

no bandes may book alder one to only as bested beautification to an anti-control of the section needen ere and grayup being trat eres done not for \$4 73 01 one of basses at the heddelf so lines stated beyolds ofth will had redicted believed accept does to observe to may definite any in the evelingly along the retain and all the reserve of the constant of t descriptional and distributions altered benefit and resident and happen son flash ben book WAS THE RESERVE OF THE PARTY OF

PECEIVED EU. STATE ENGINEER T/35 R4 \$5 W W.M. SALEM. OREGON Woter Right Map Willands Fire River of Permit GIBLS div. pt.1 N 920 306 -CRef.Cor Rt 3 Box 588, Corullis Oreson Scole 1°=660' Unne 1971 Application No. 48483-Permit No. 36422 SALEM. OREGON

## T.13S., R.5W., W.M.





### FINAL PROOF SURVEY **UNDER**

Application No. 48483 Permit No. 36422 IN NAME OF
GEORGE HORNING
Surveyed April 24 1973 by D. Nazsy