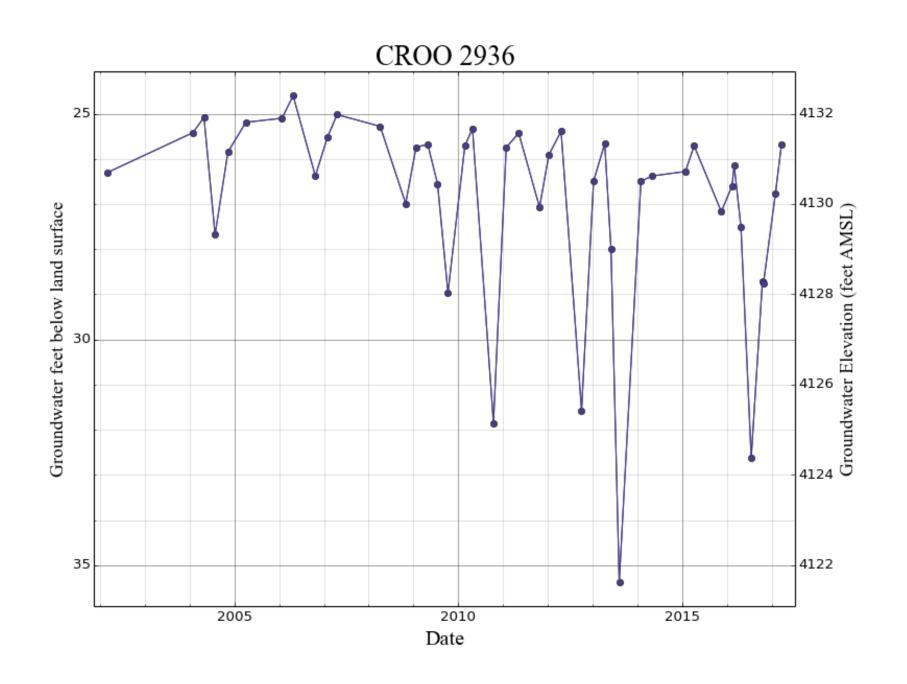
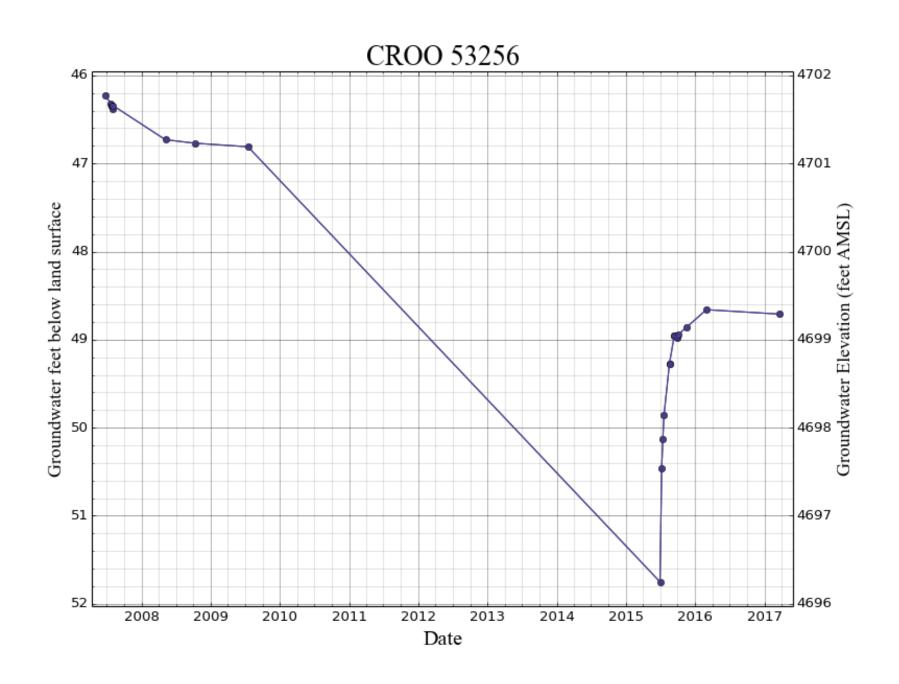
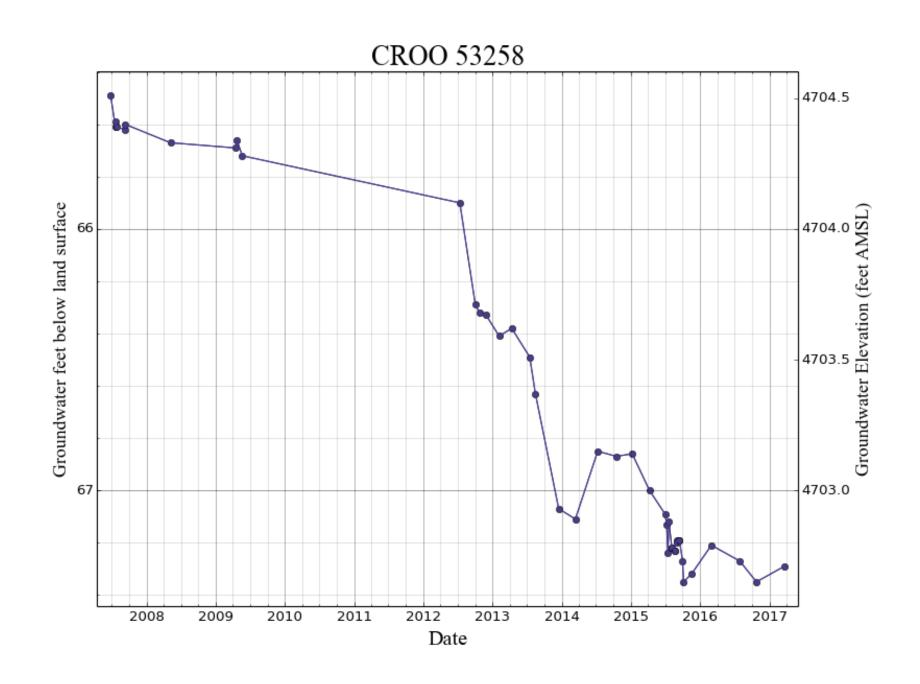
## Harney Basin Synoptic Well Hydrographs

Harney Basin Groundwater Study Advisory Committee Meeting April 20, 2017

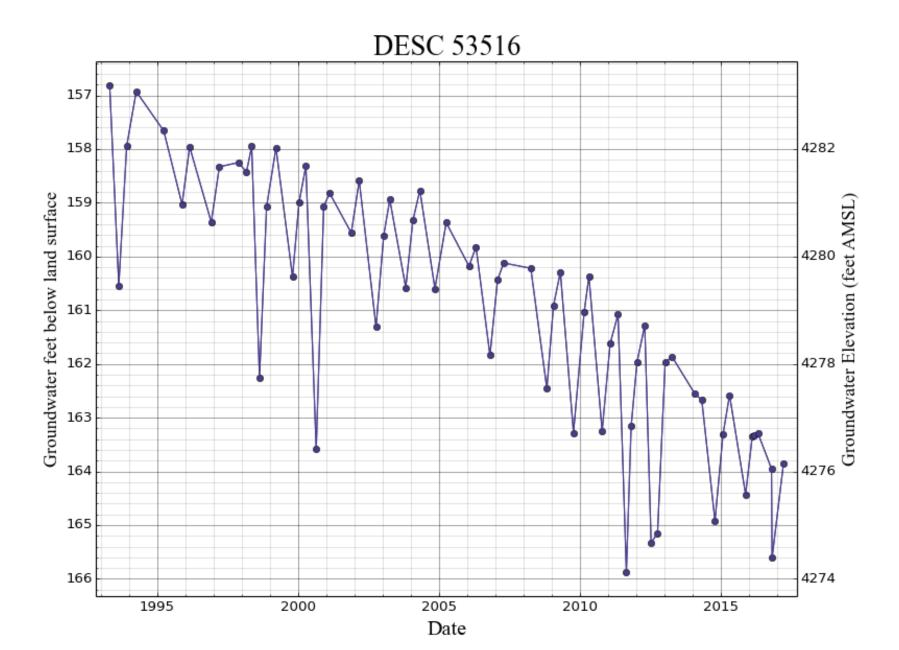


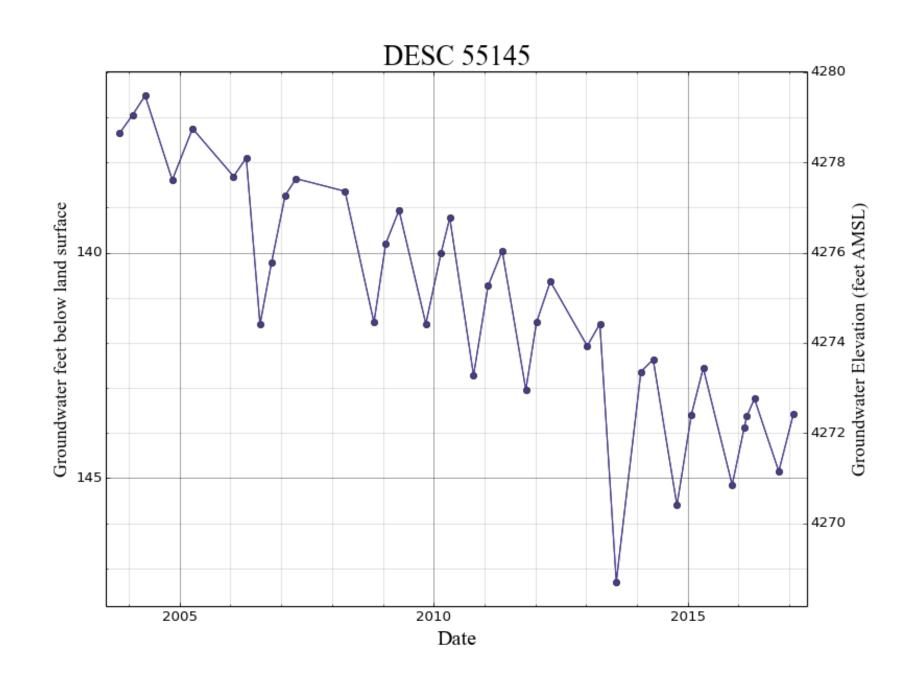


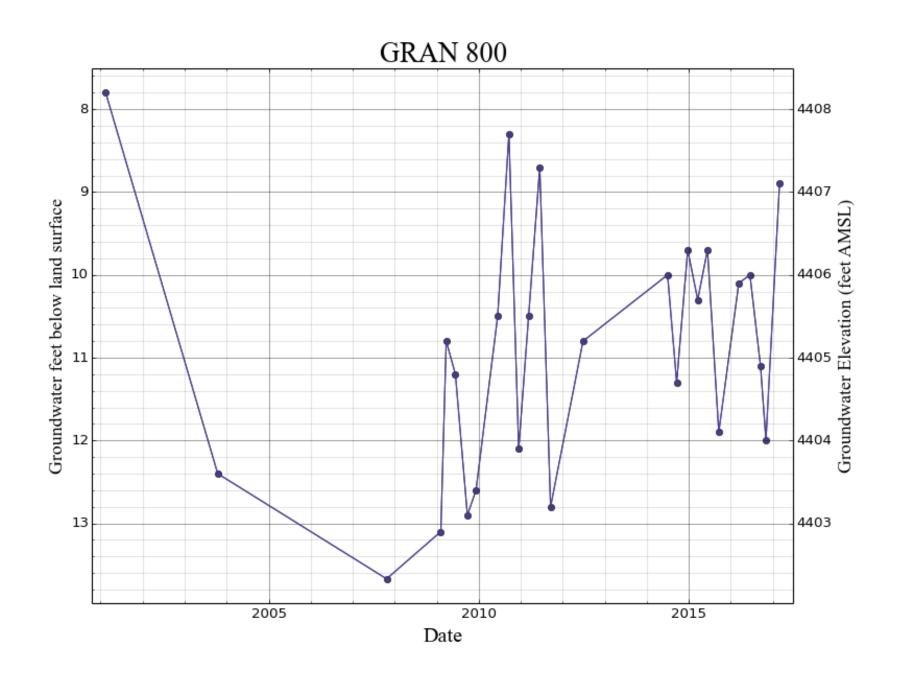


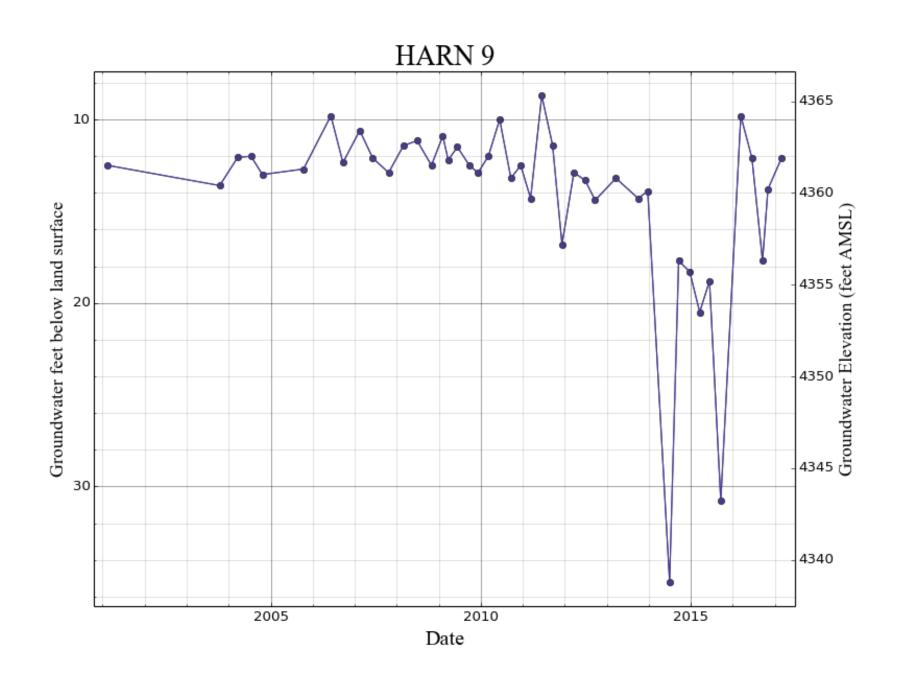


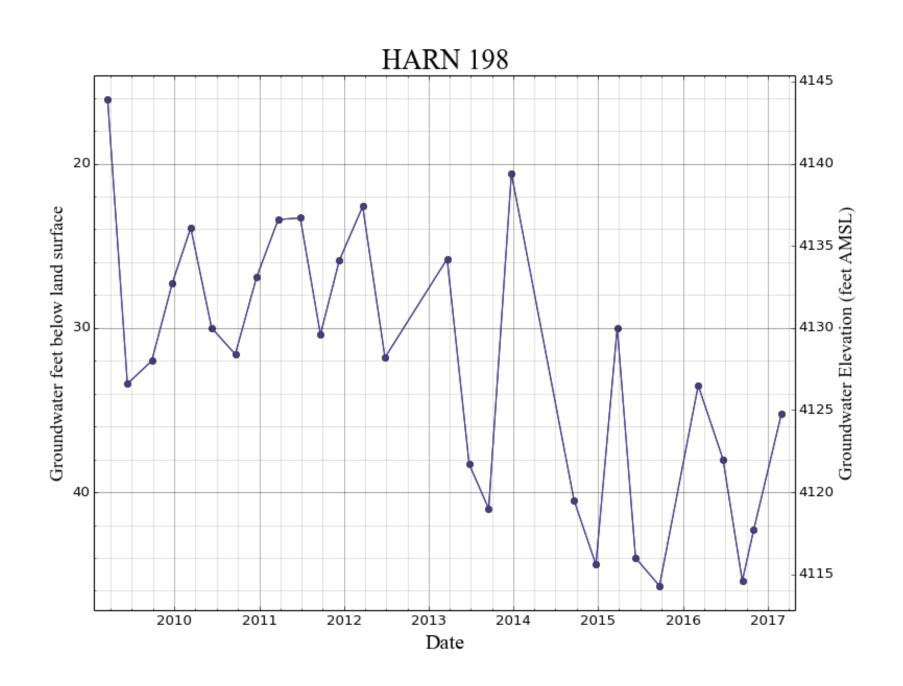


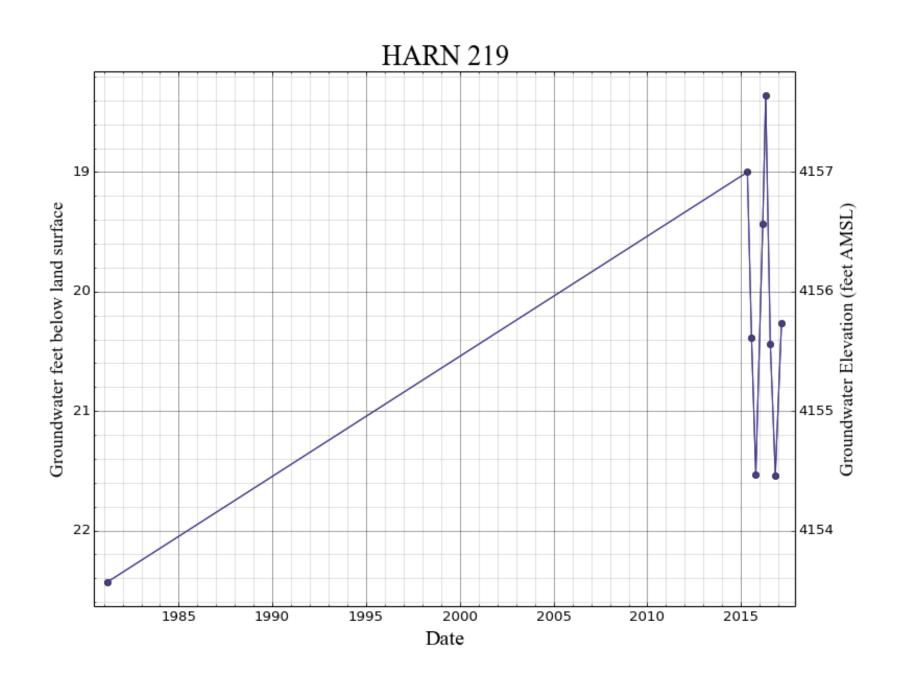


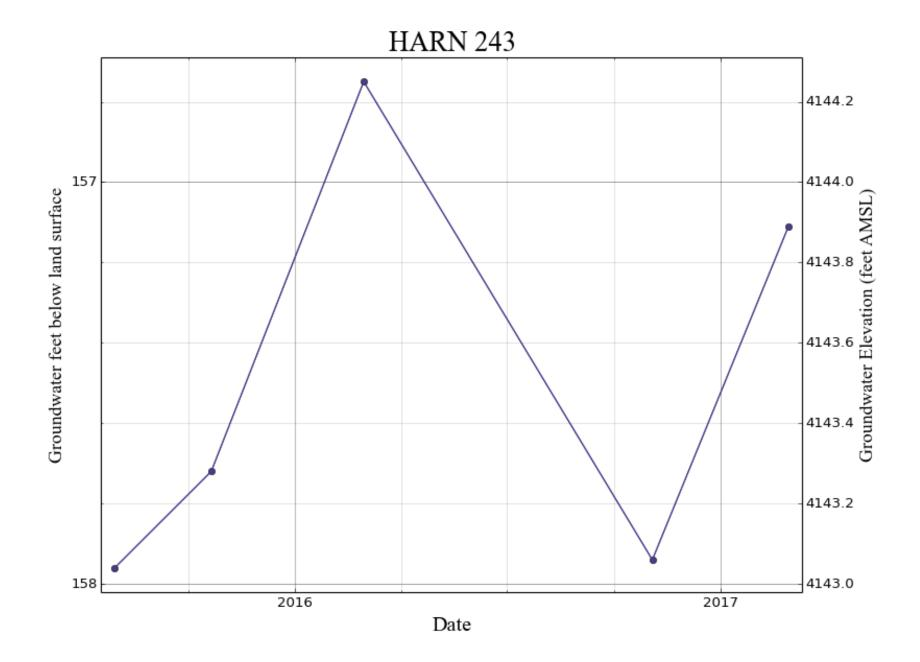


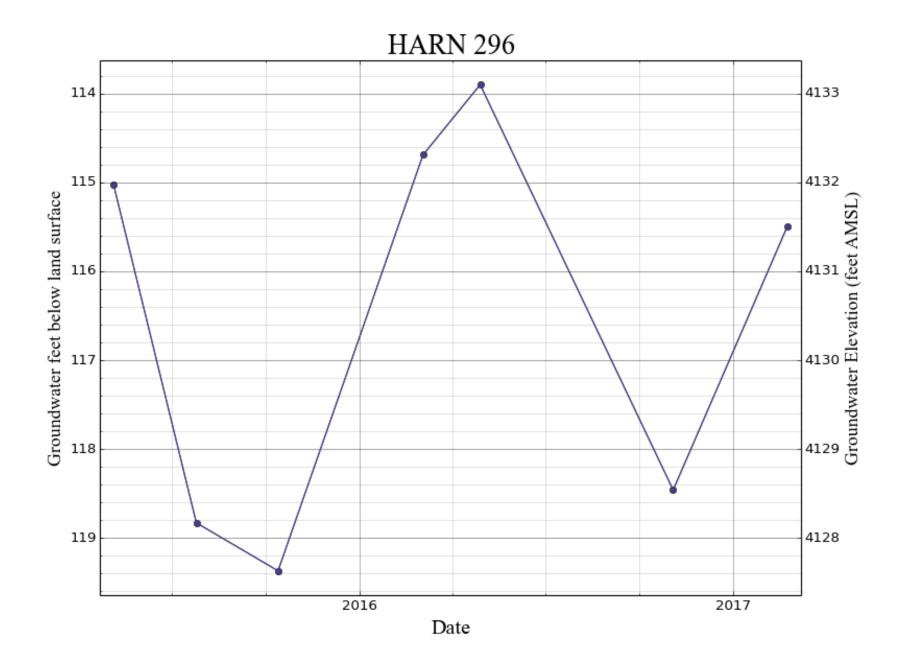


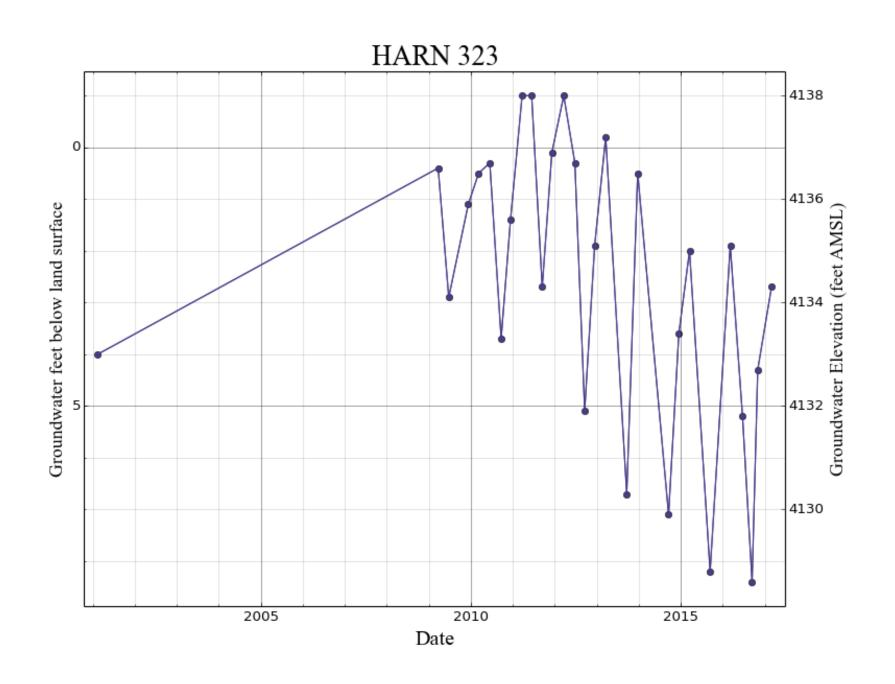


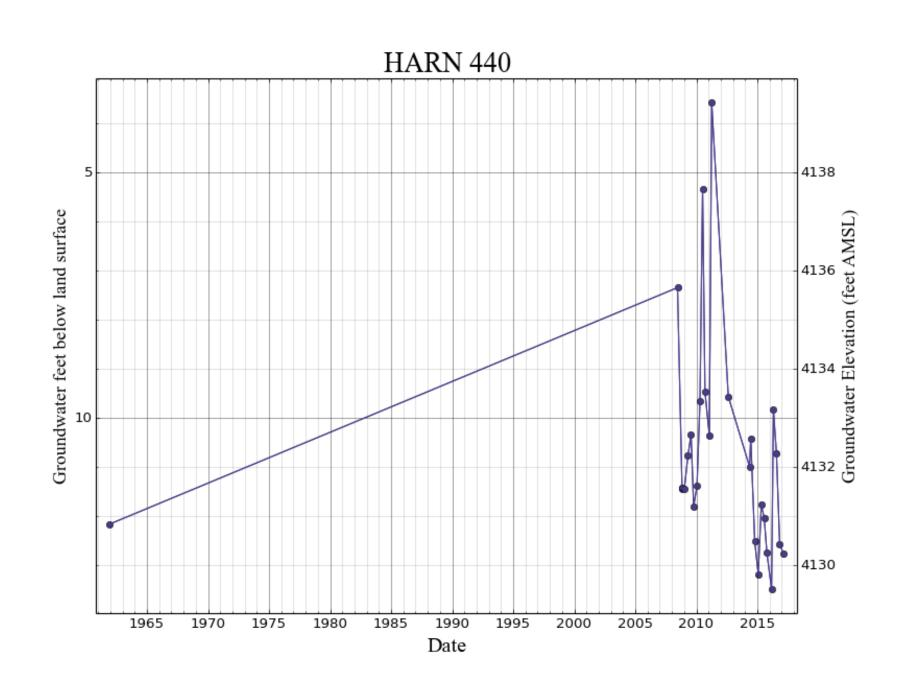


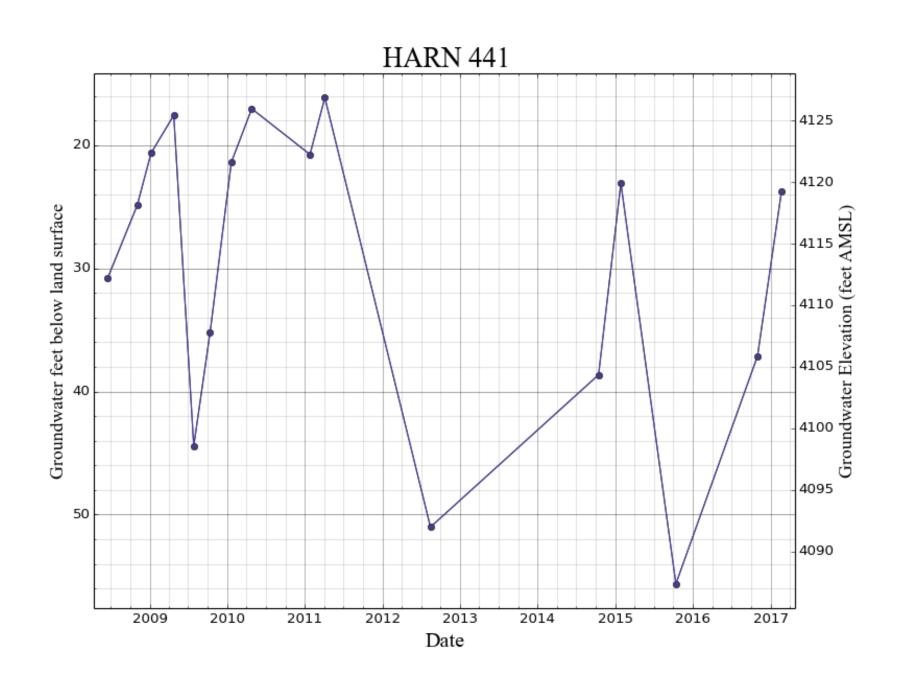


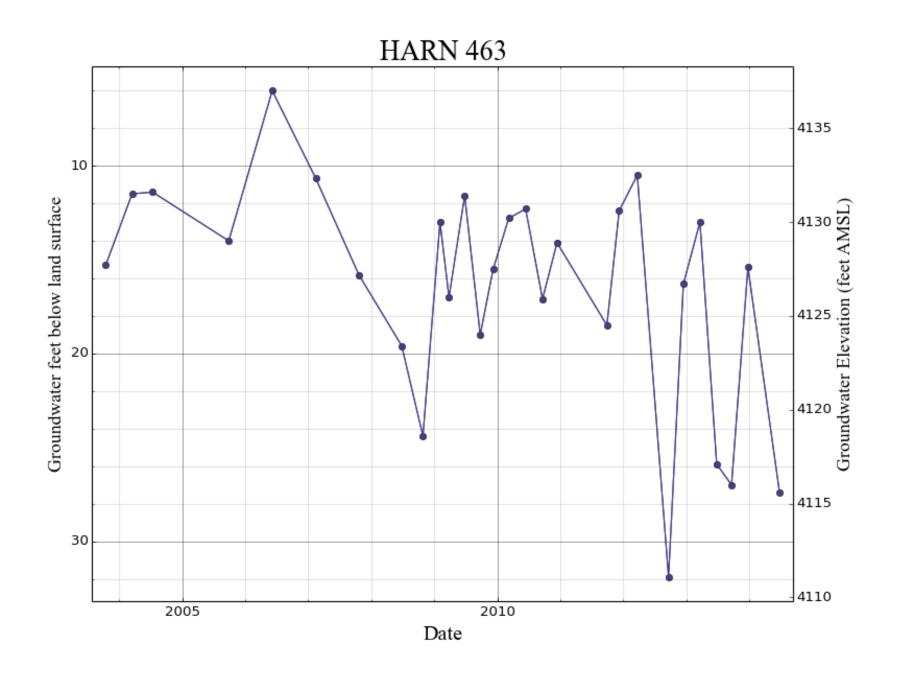


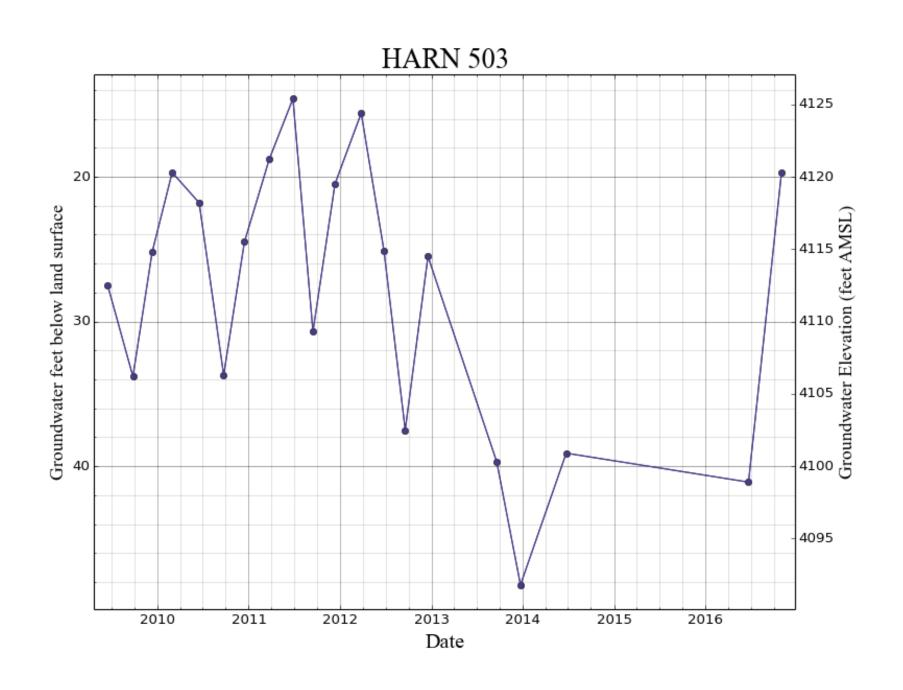


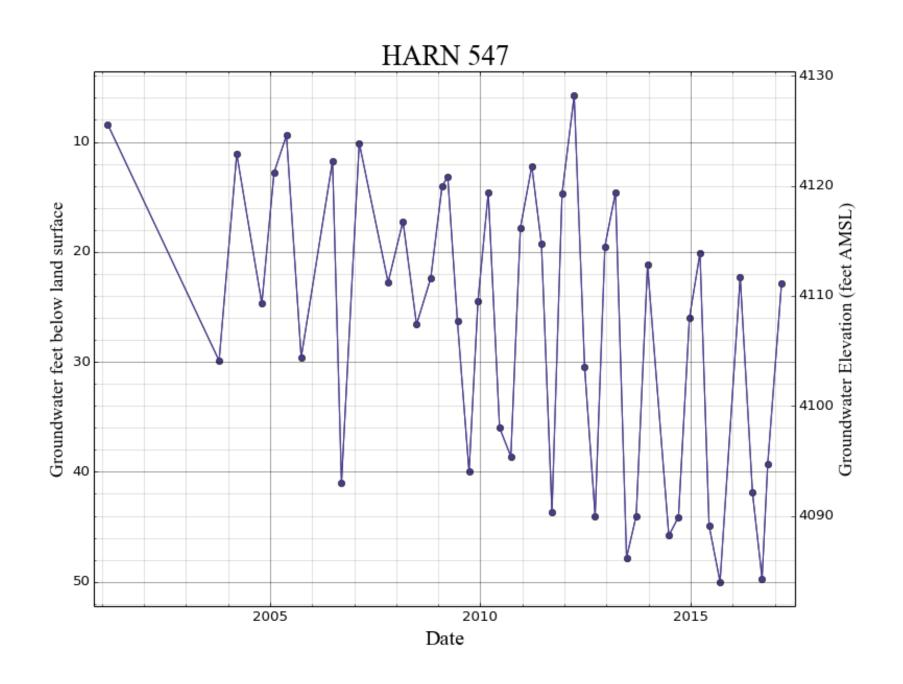


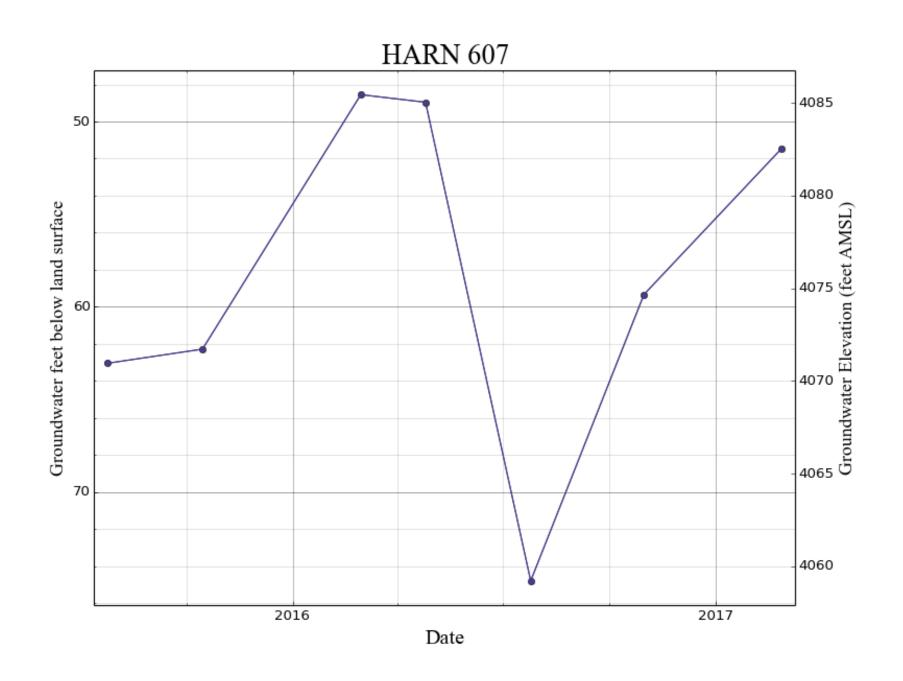


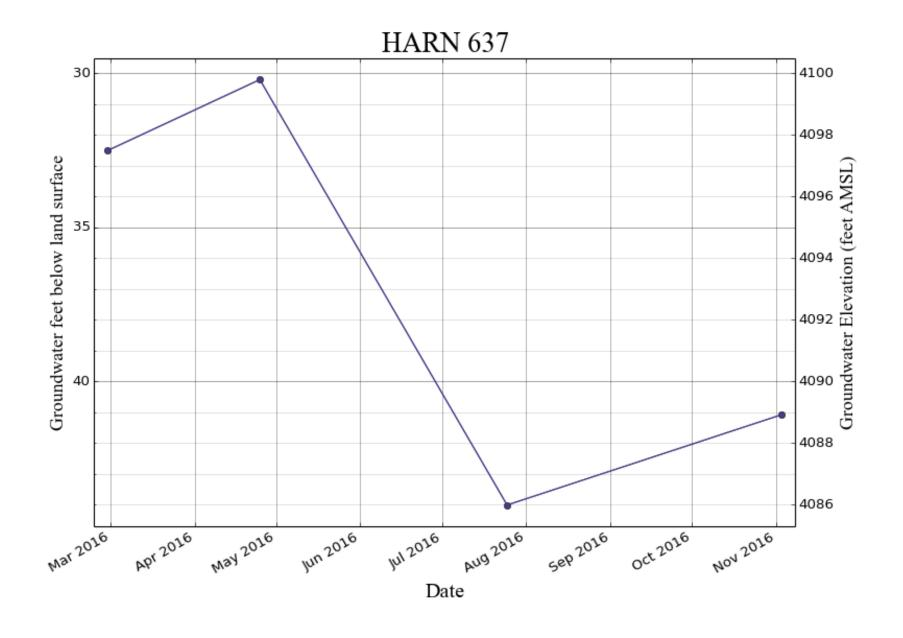


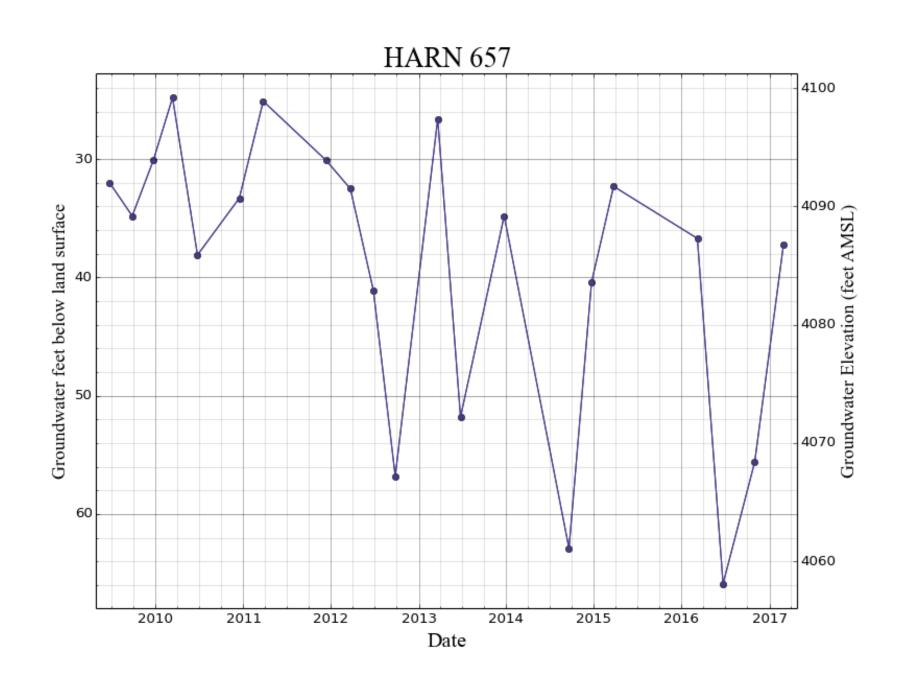


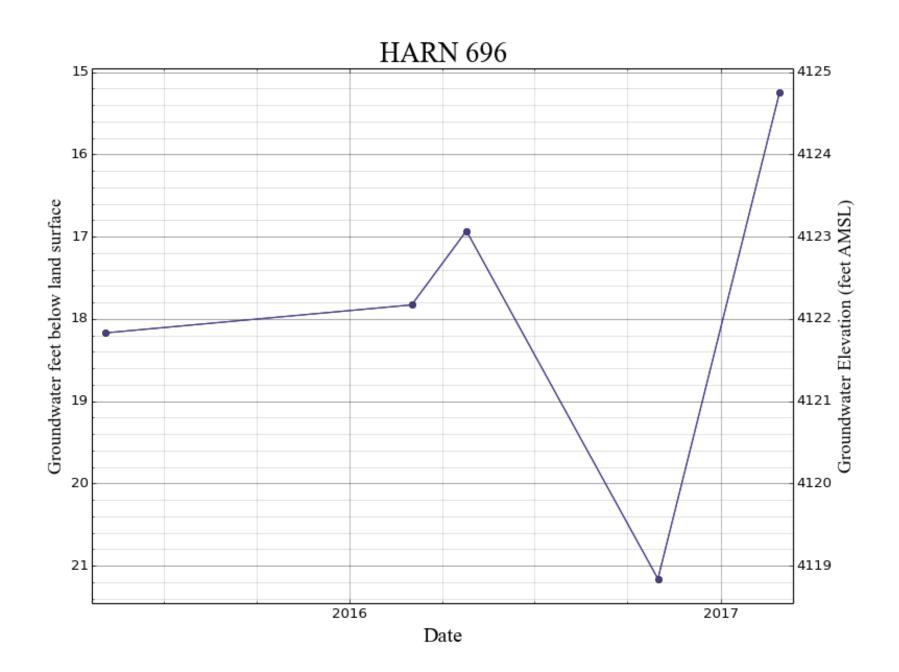


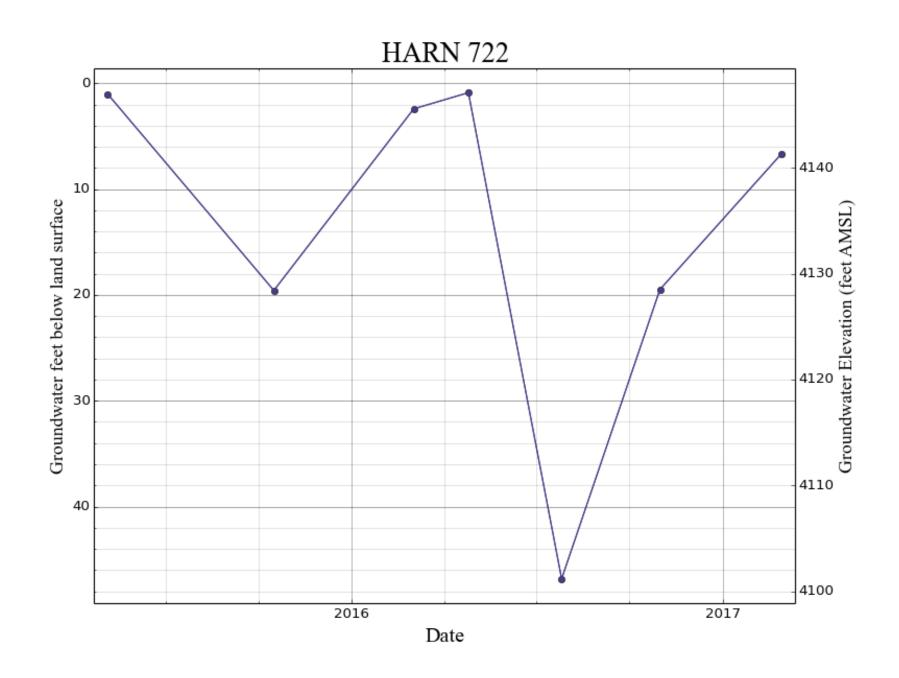


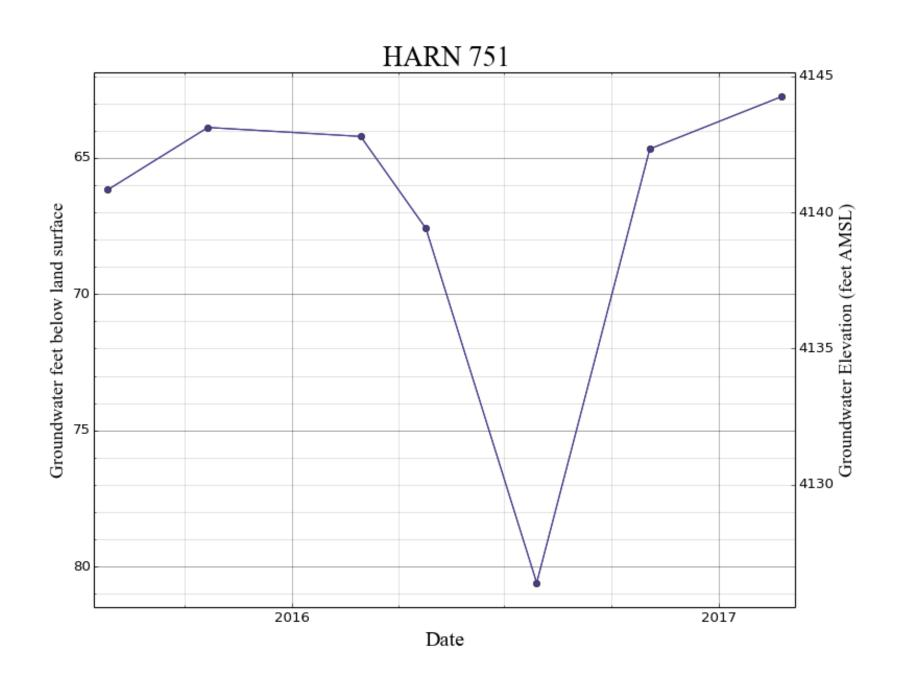


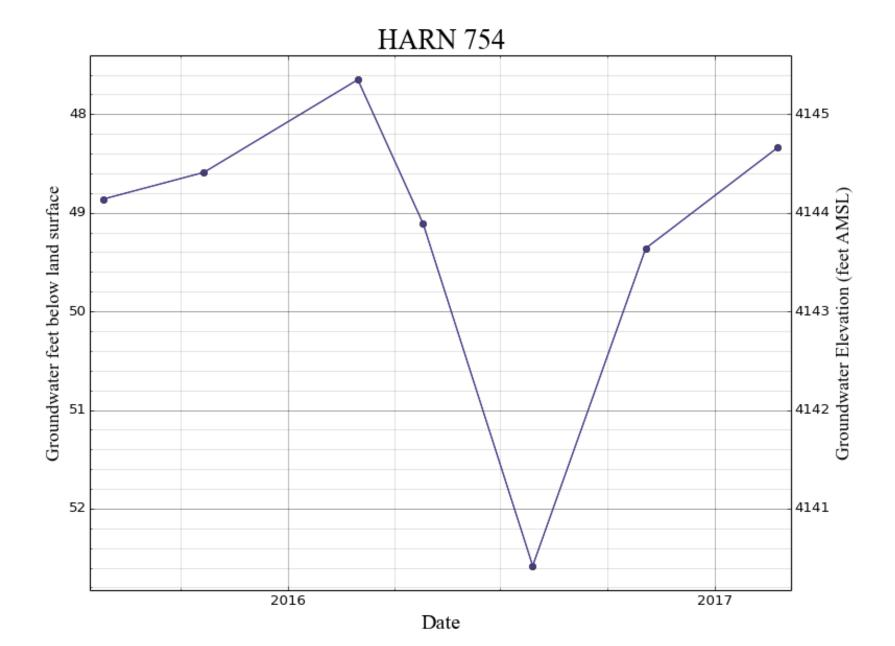


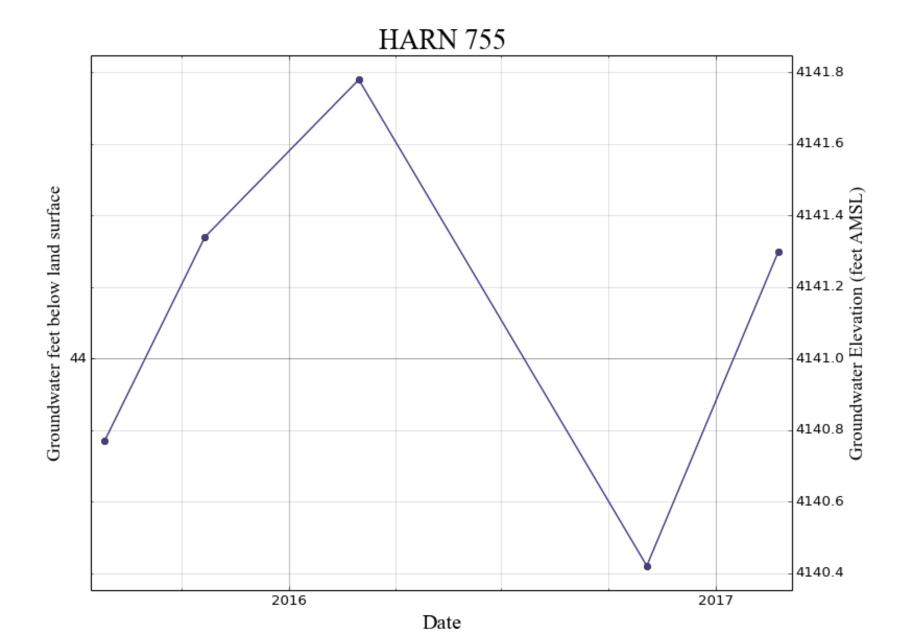


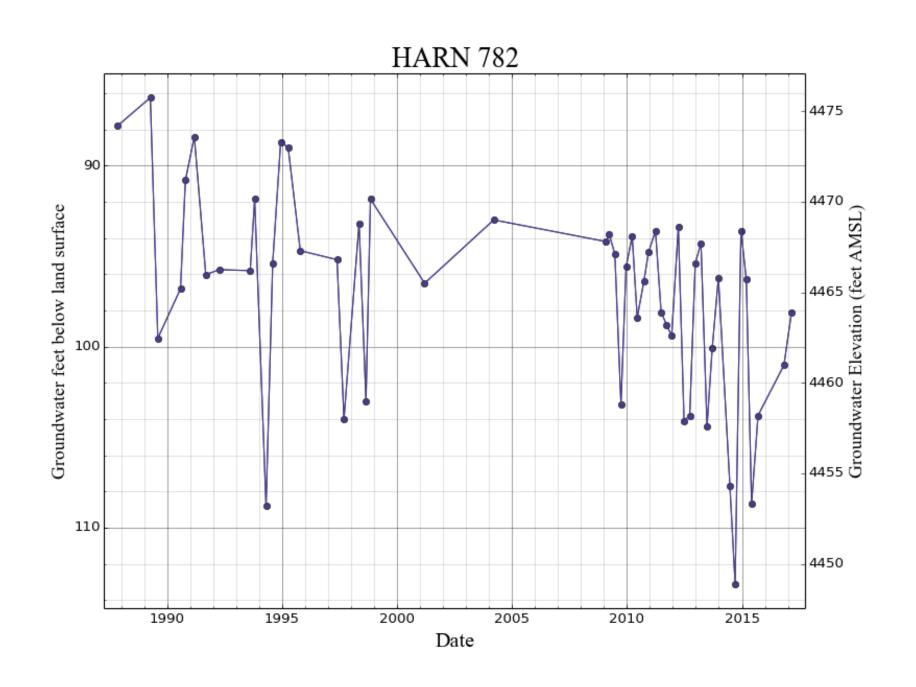


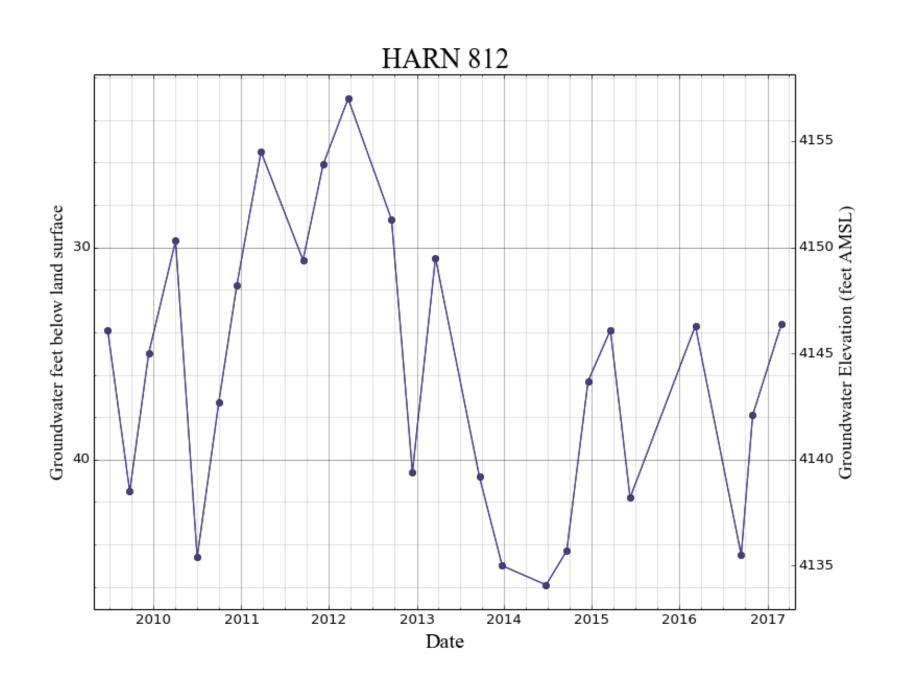


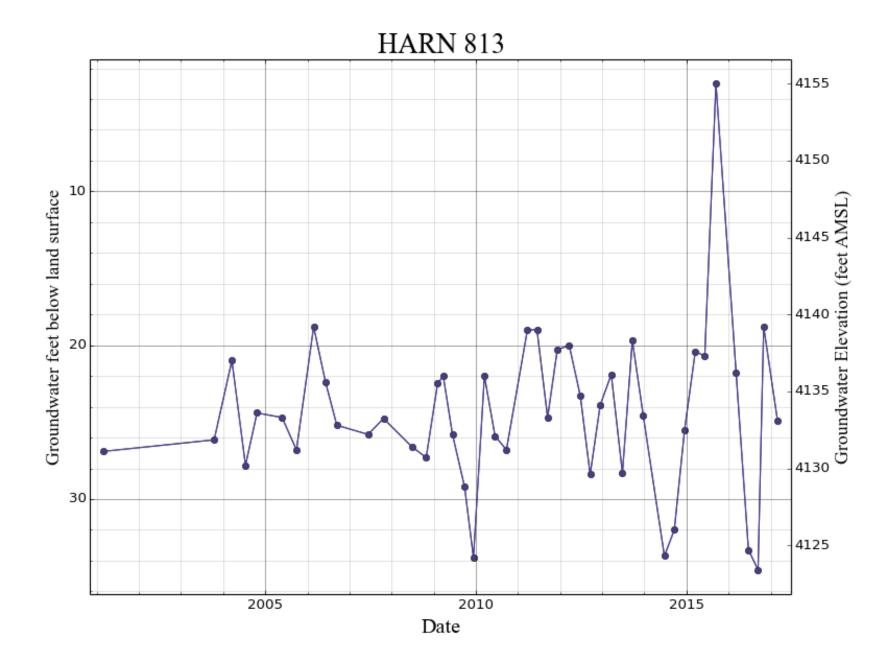


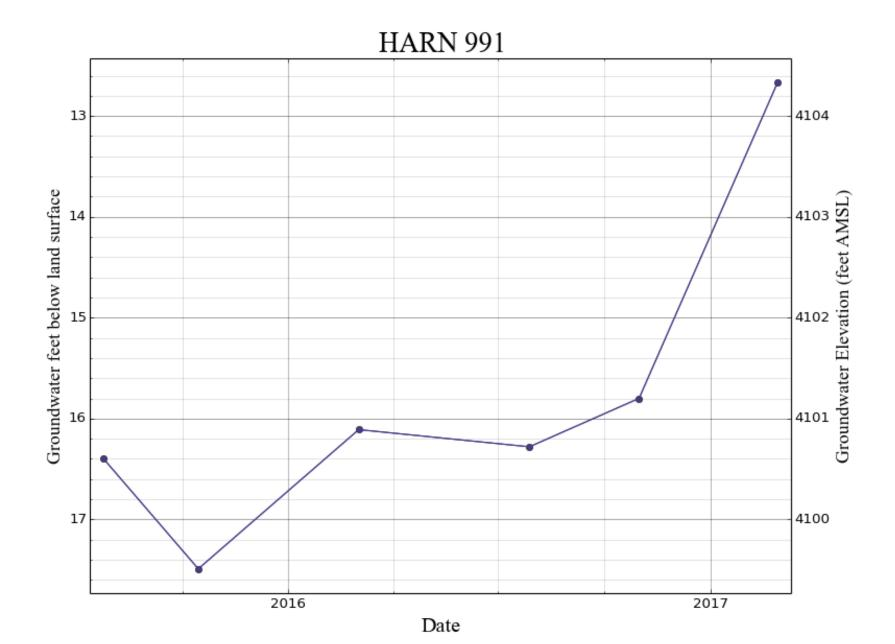






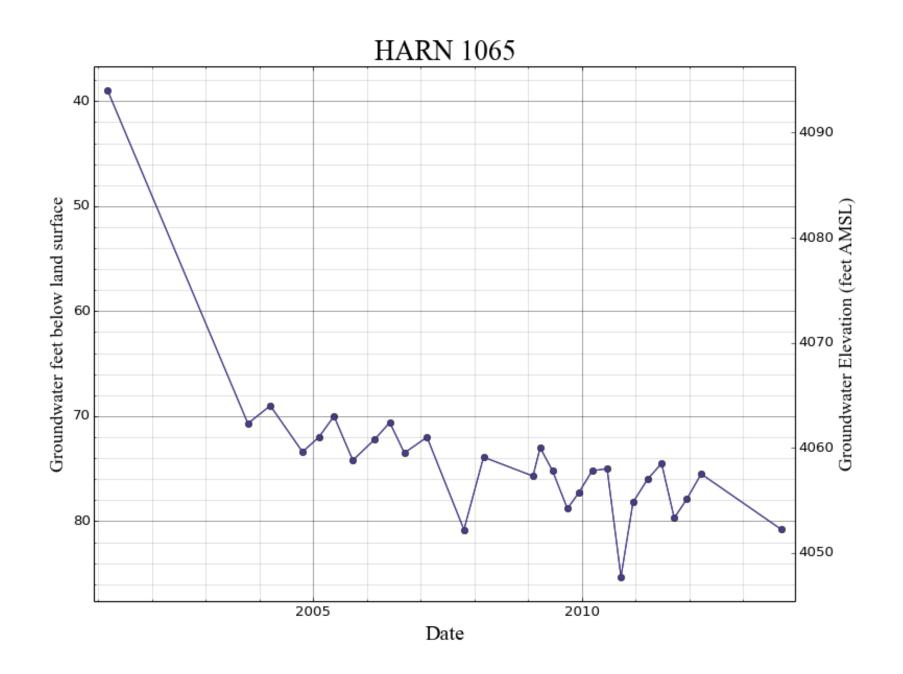


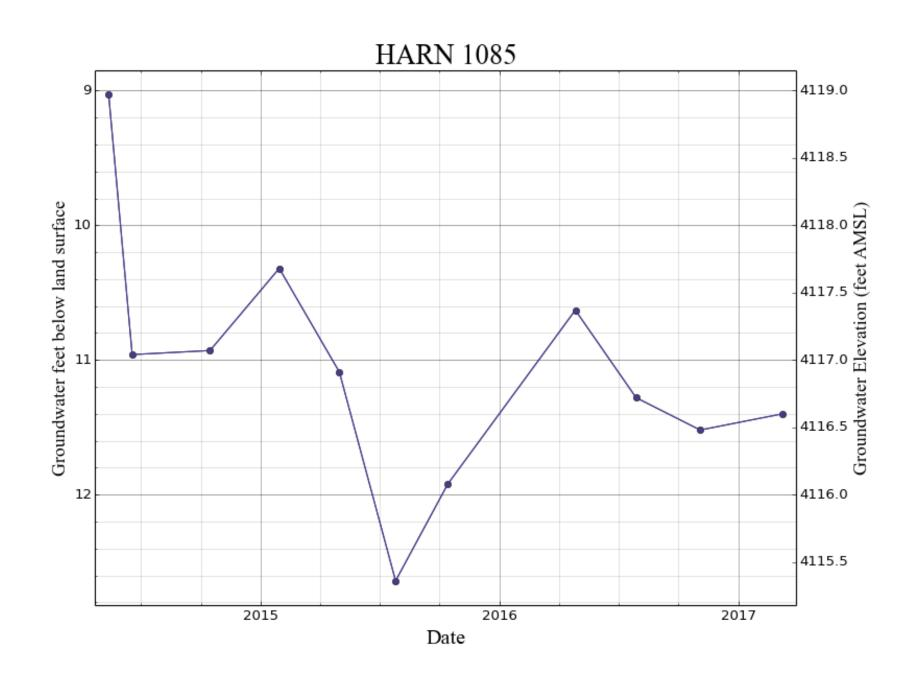


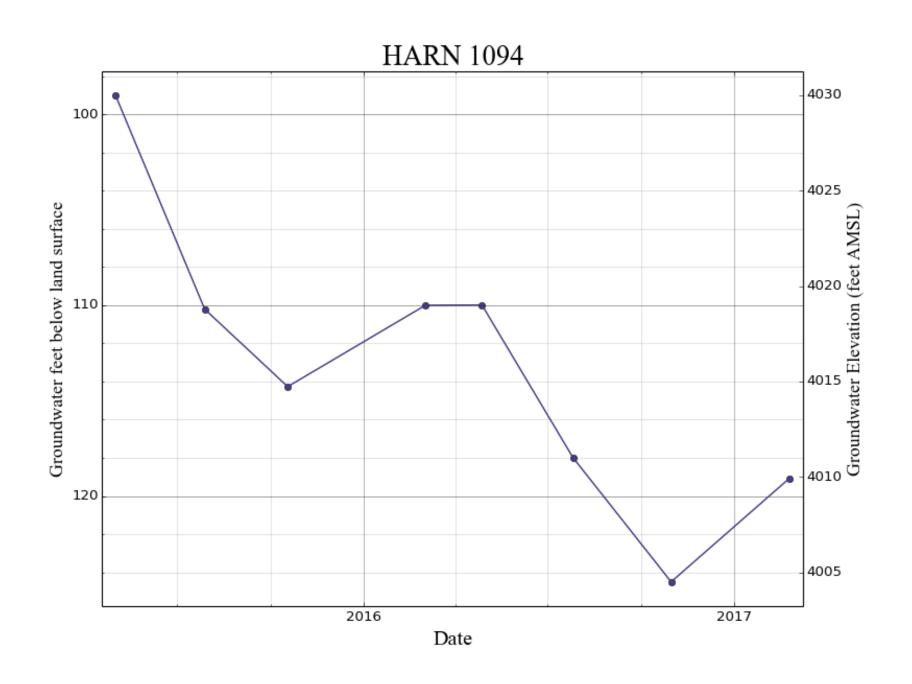


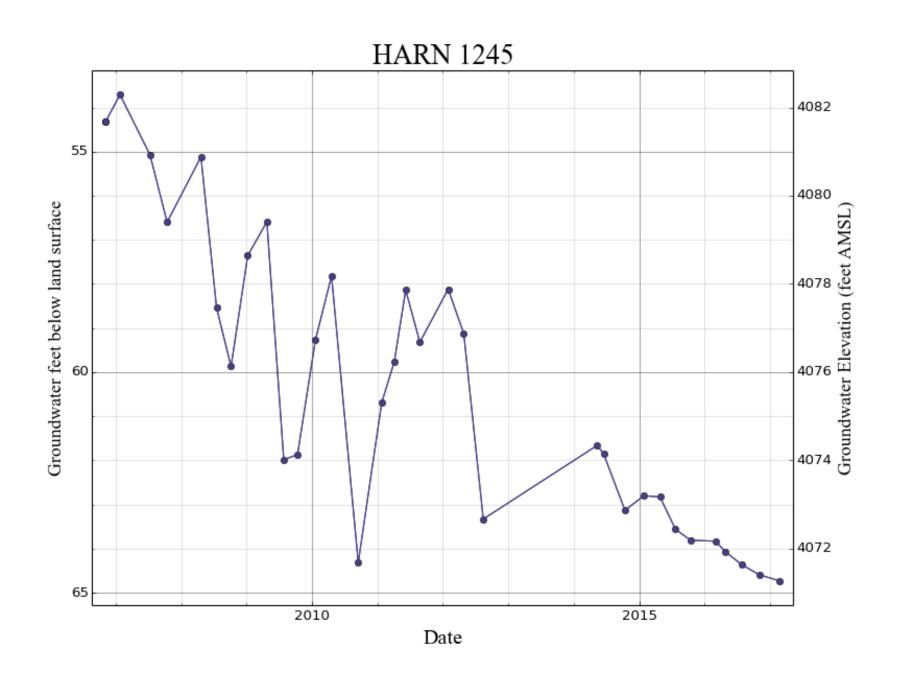


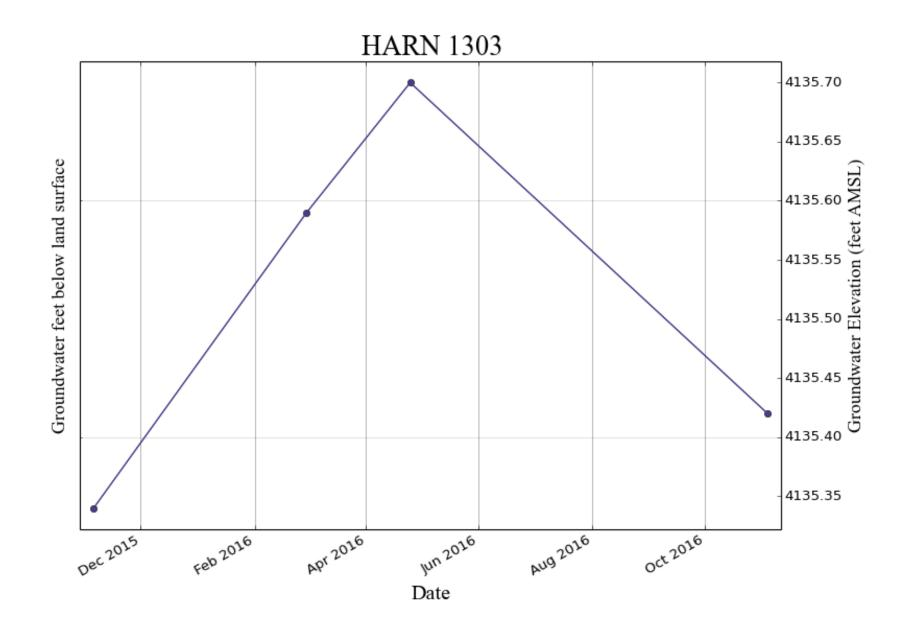
Date

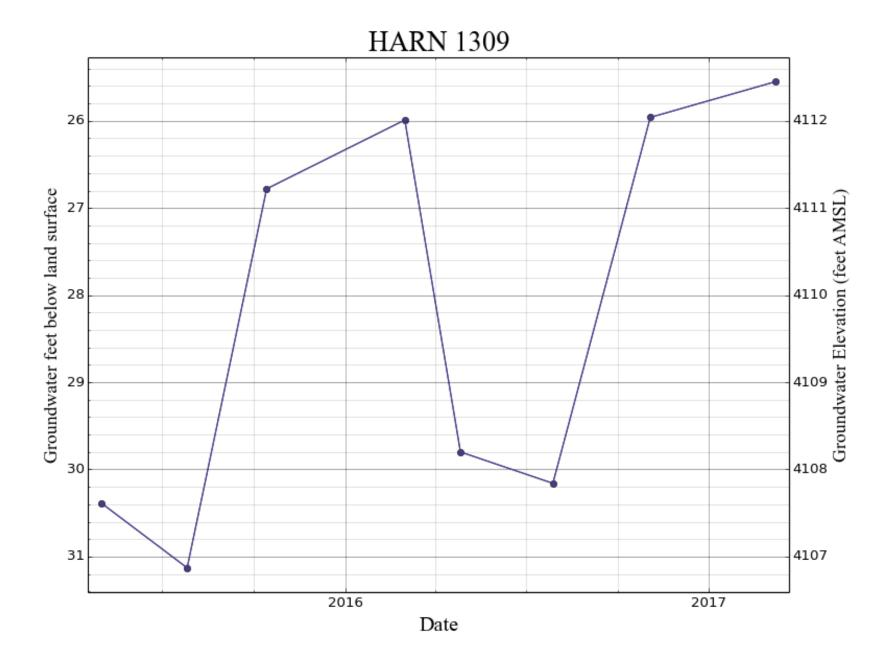


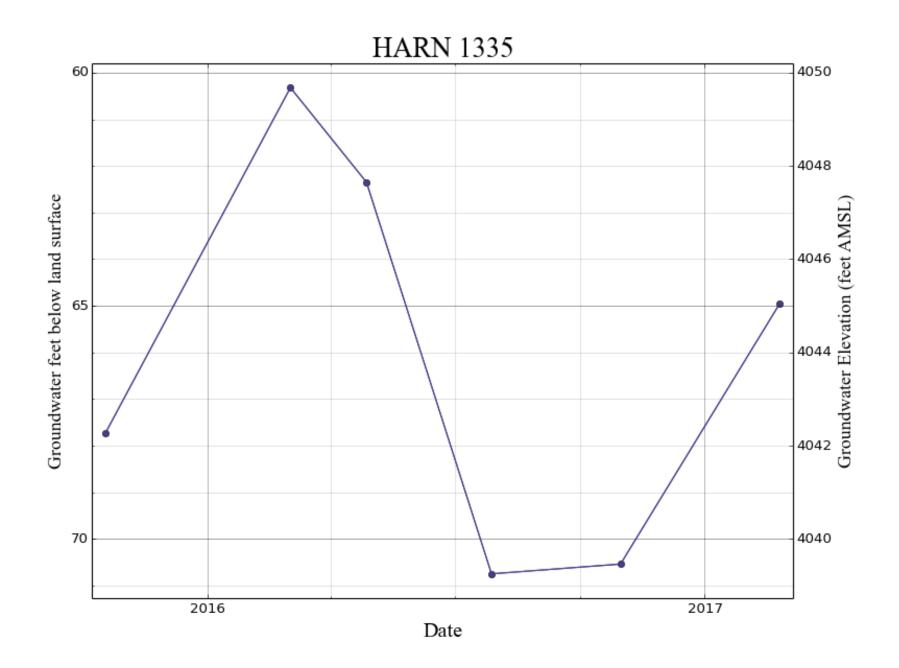


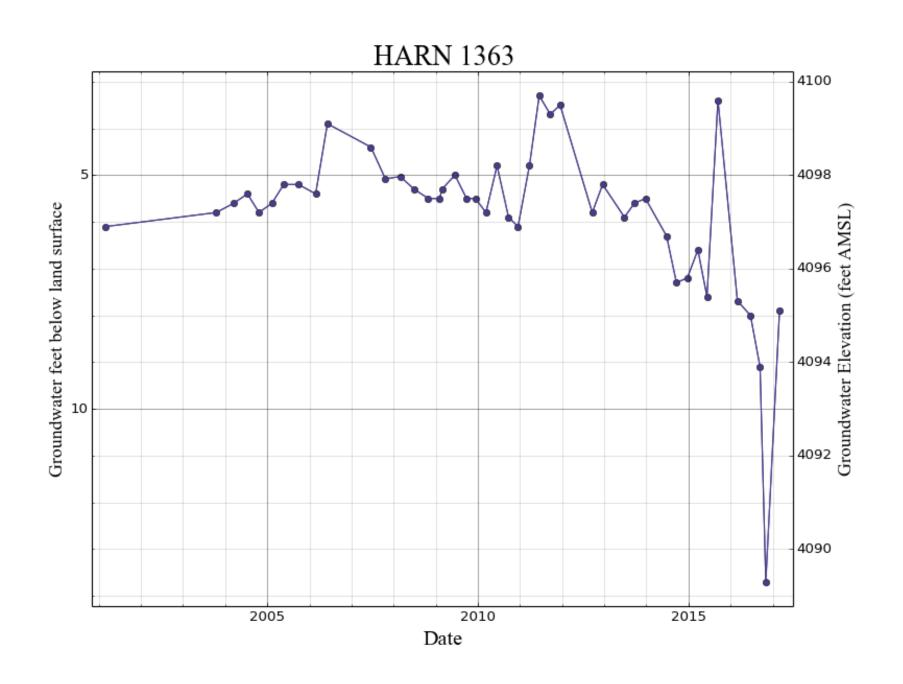


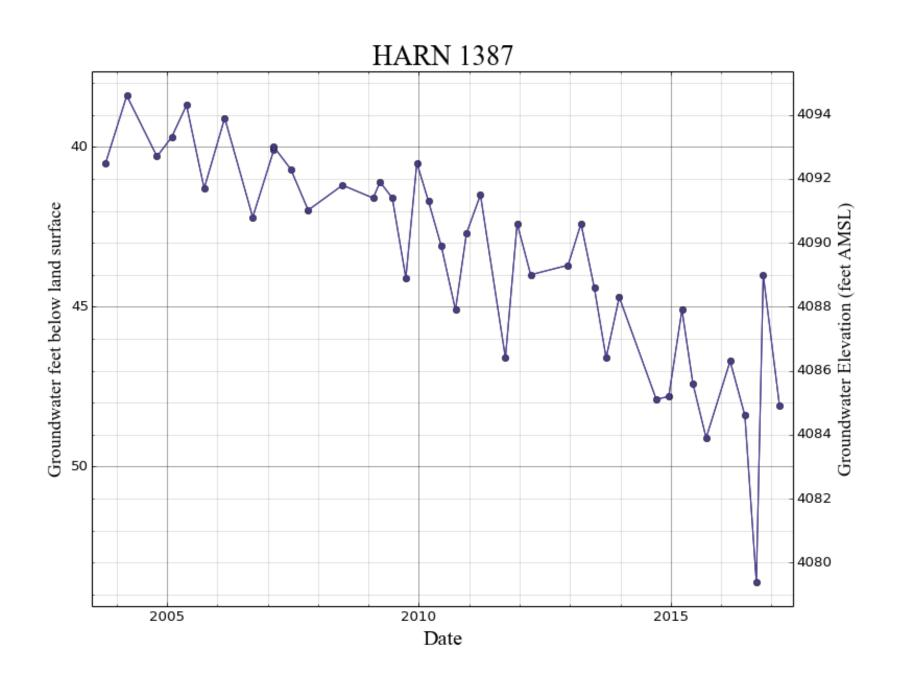


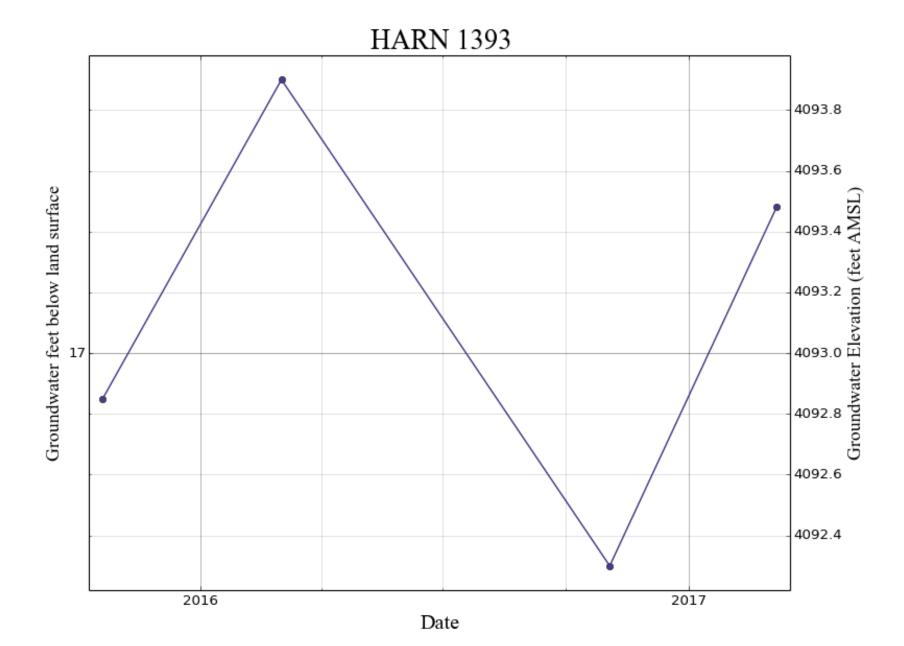


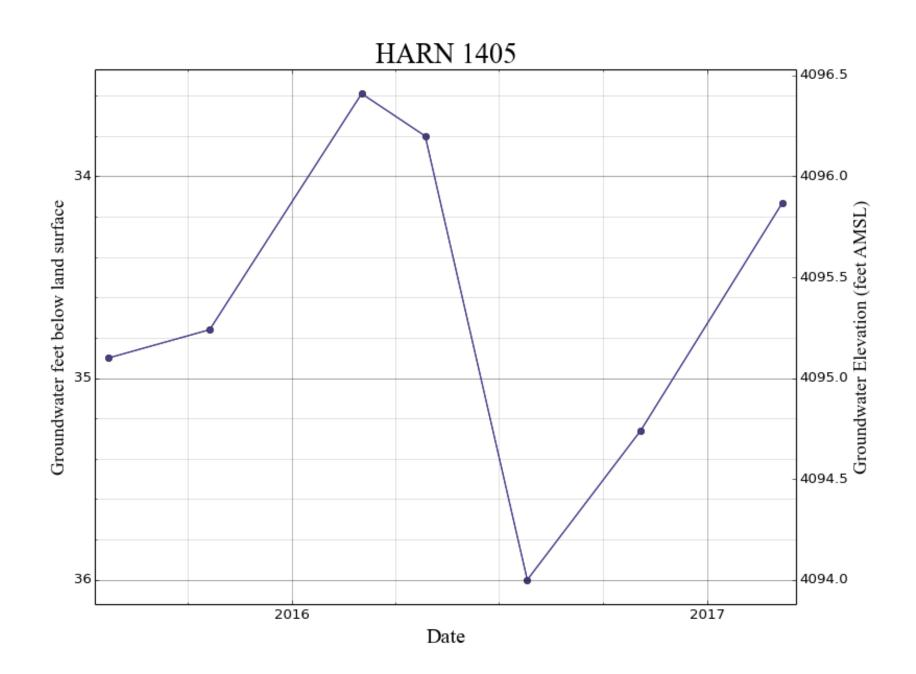


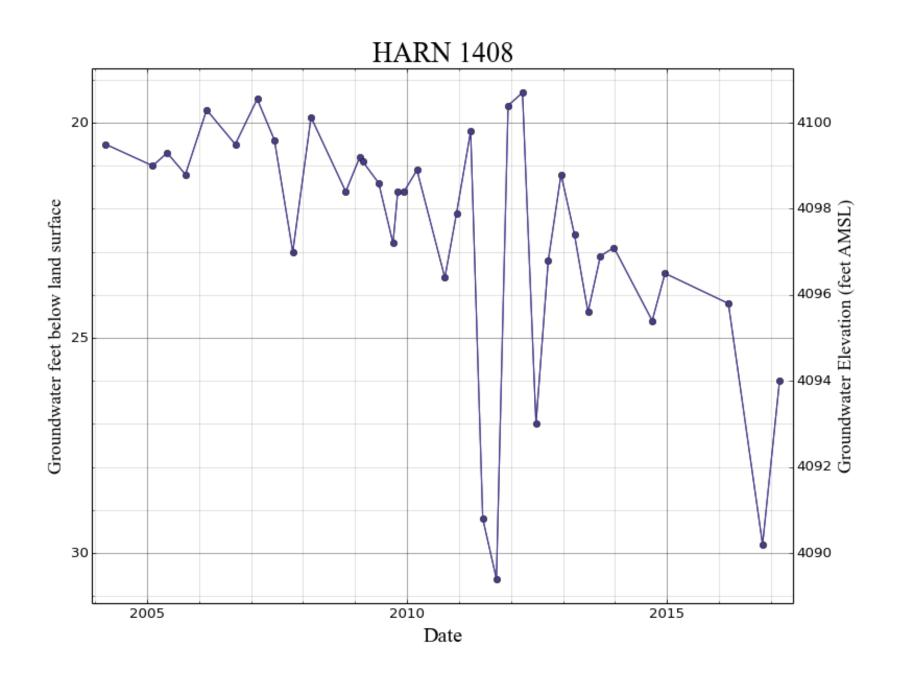




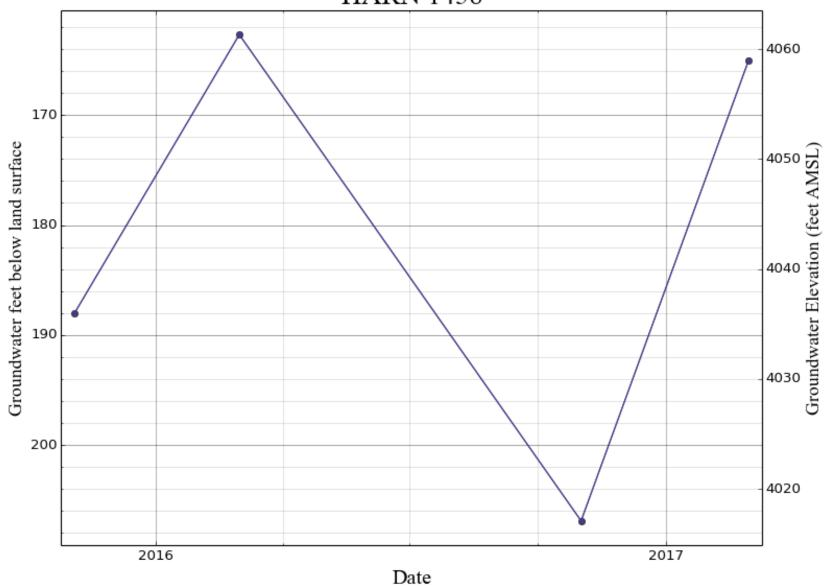


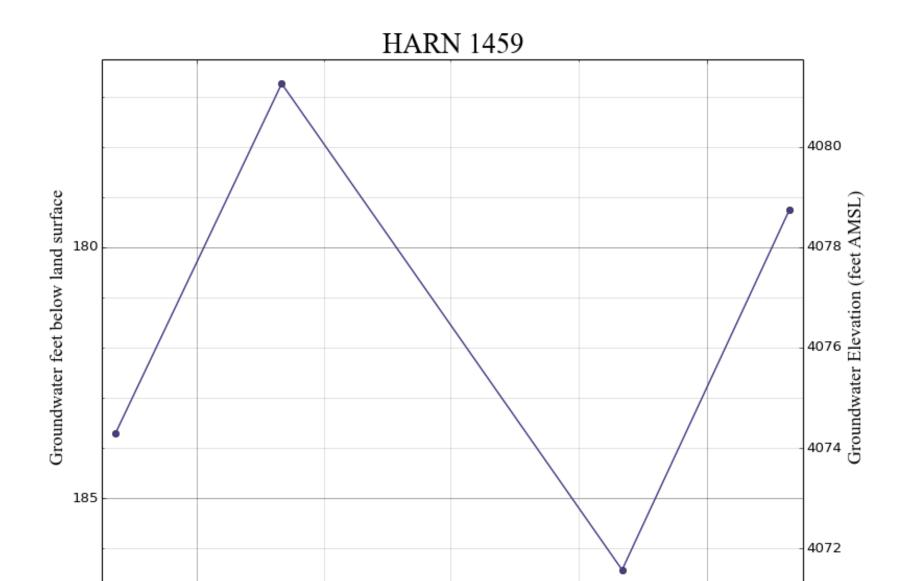




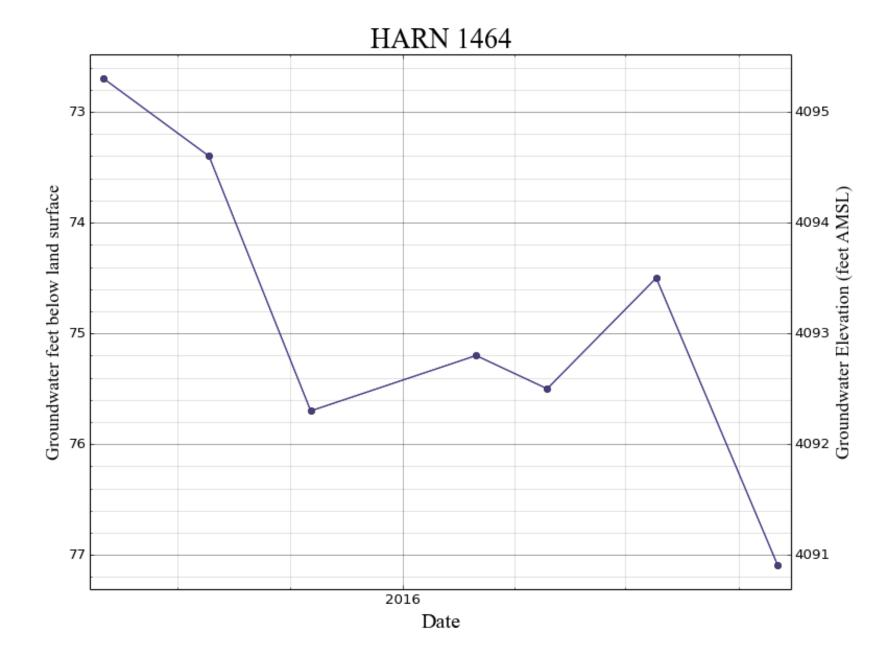


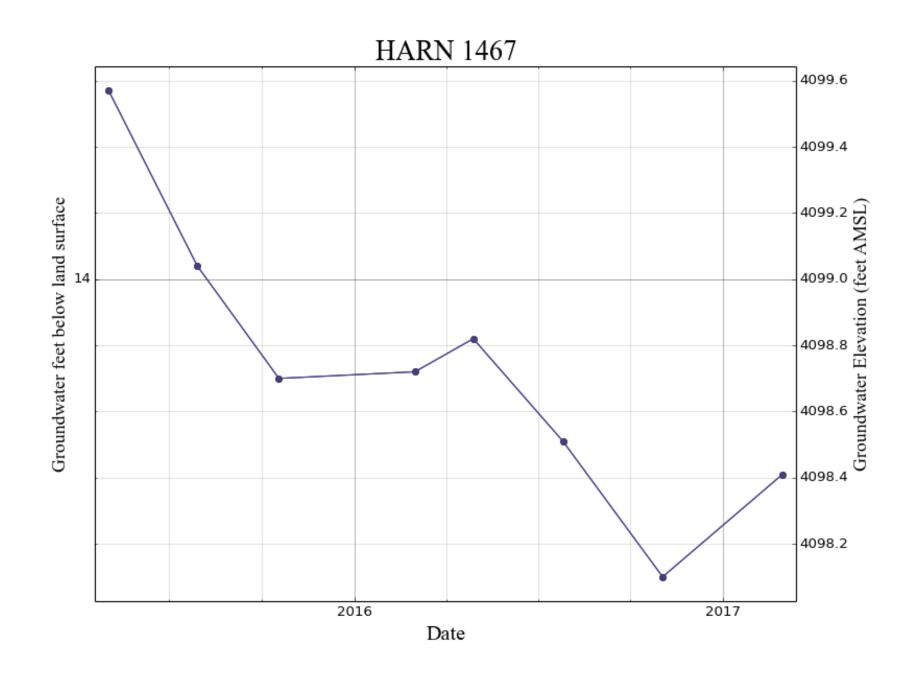
## **HARN 1458**

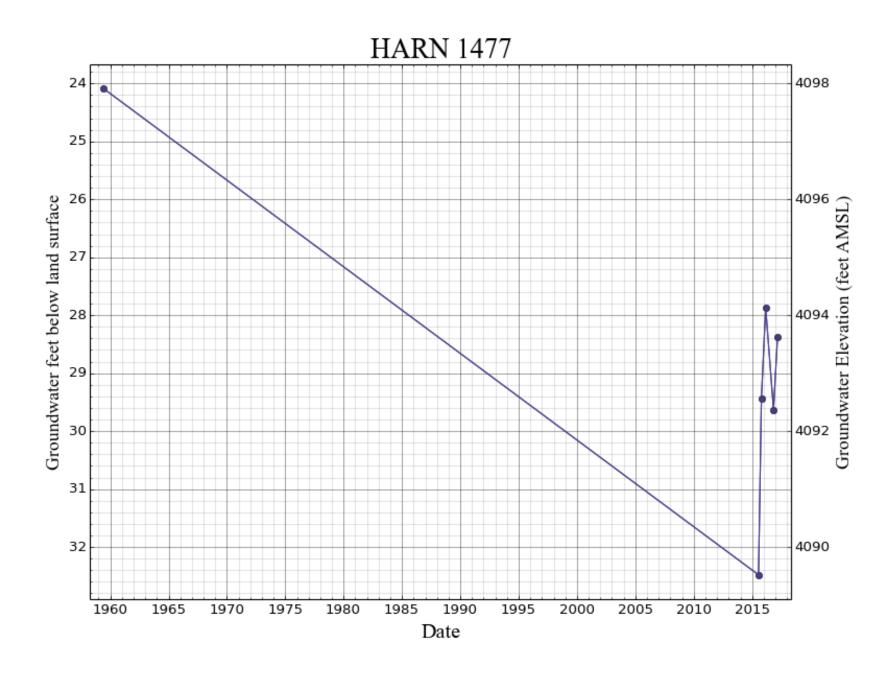


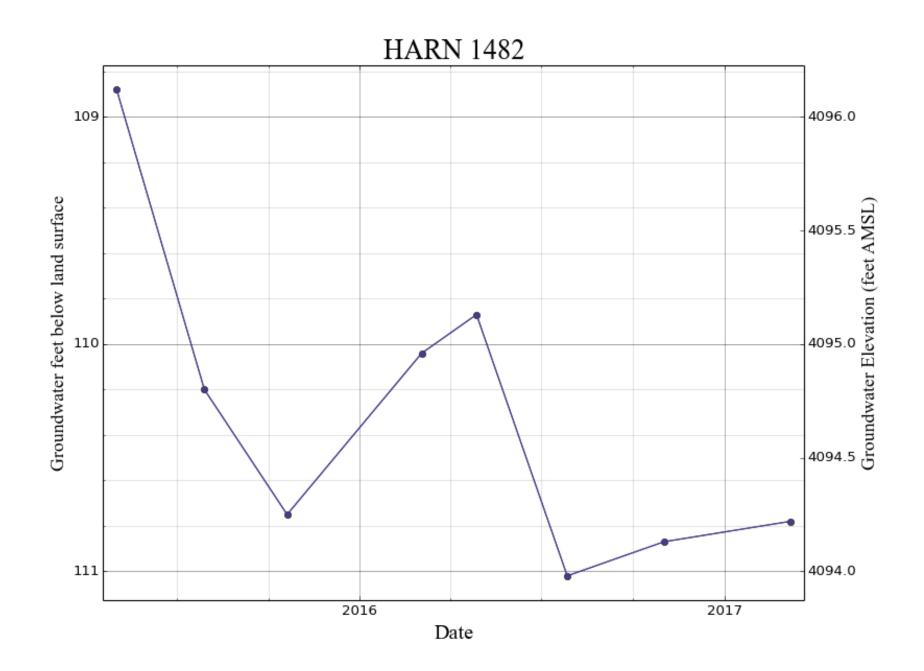


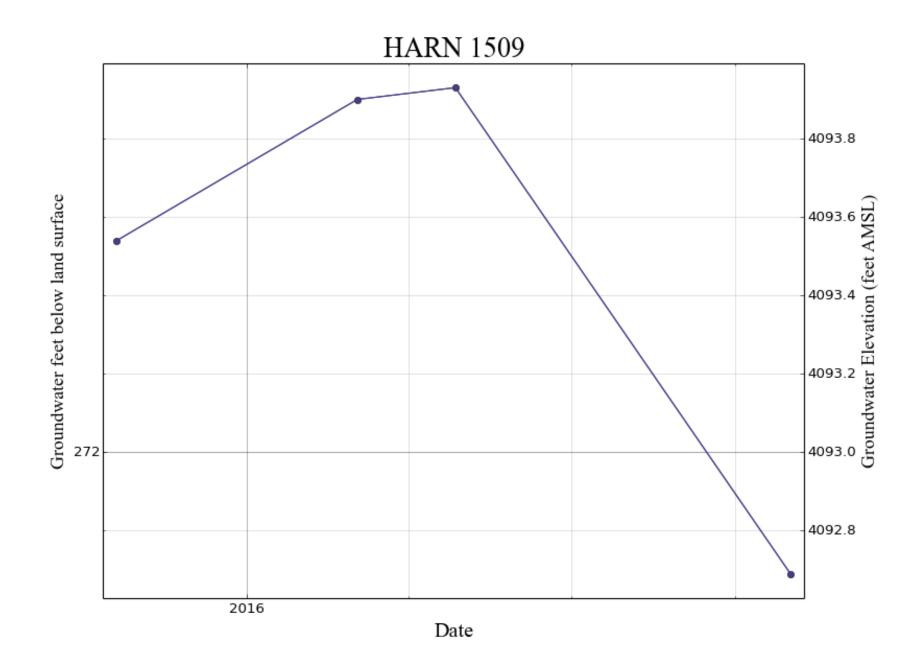
Date

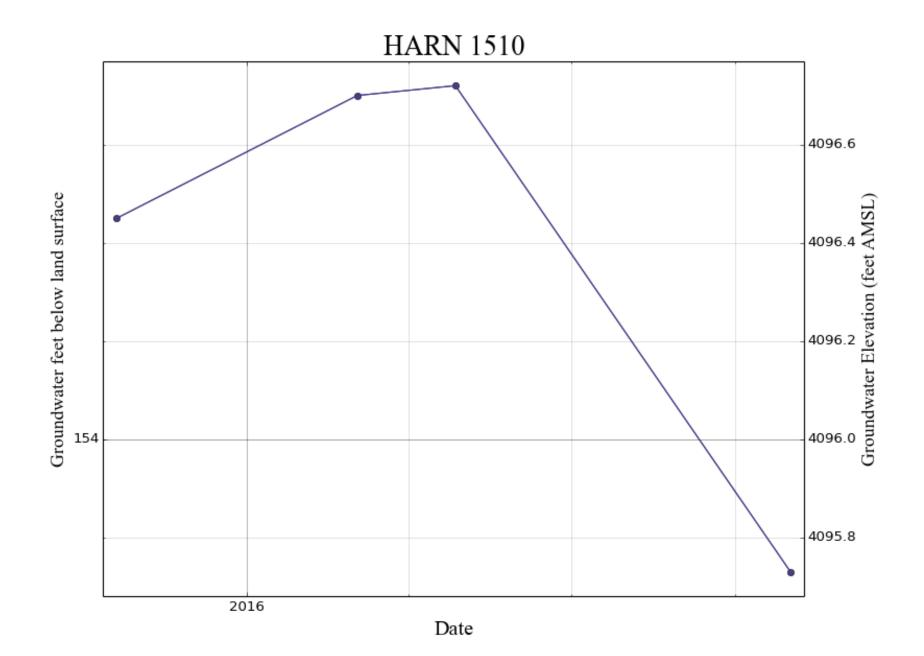


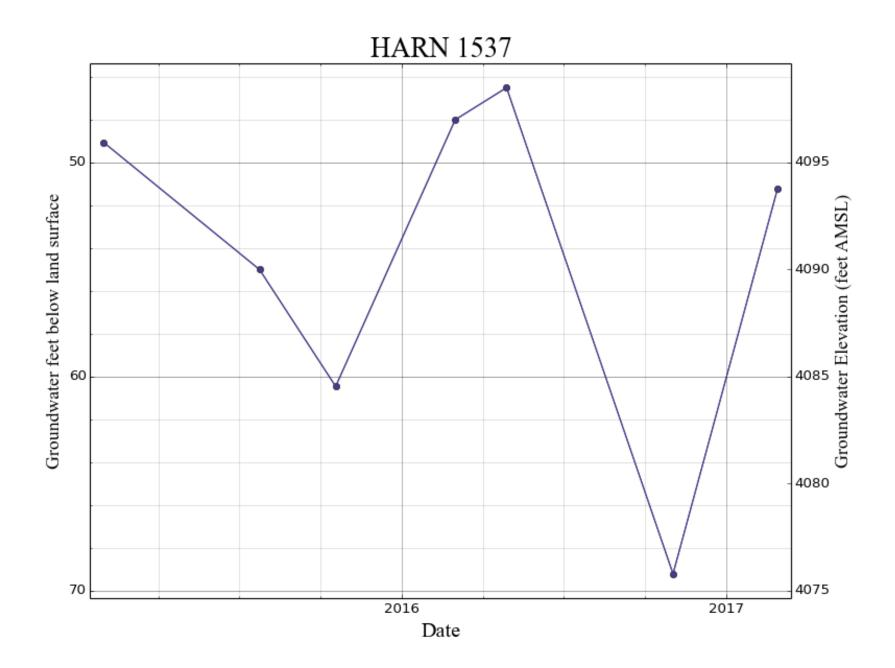


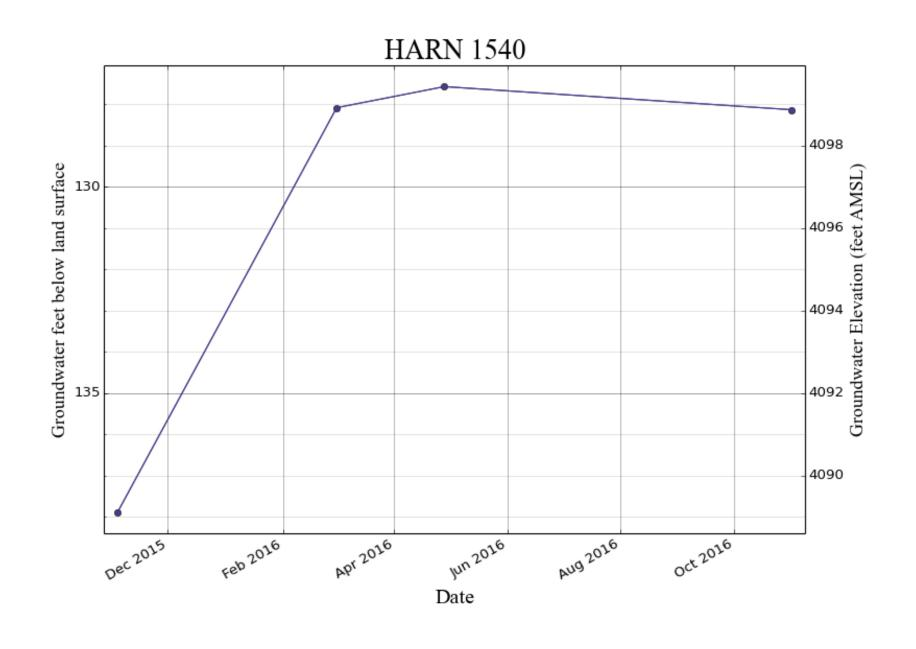


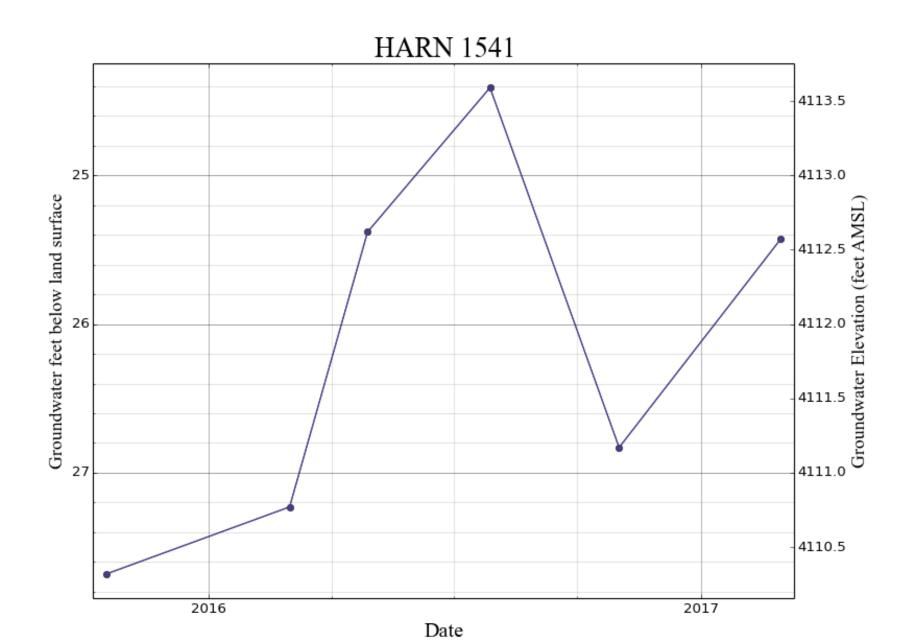




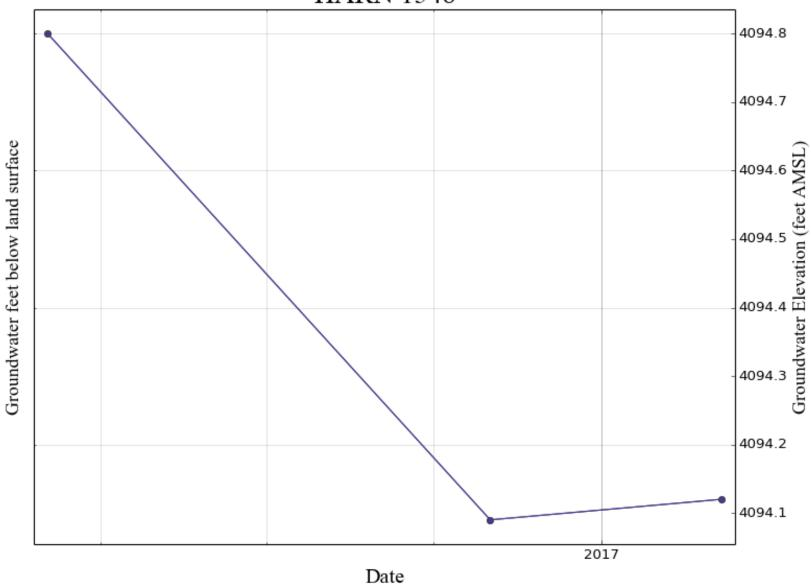


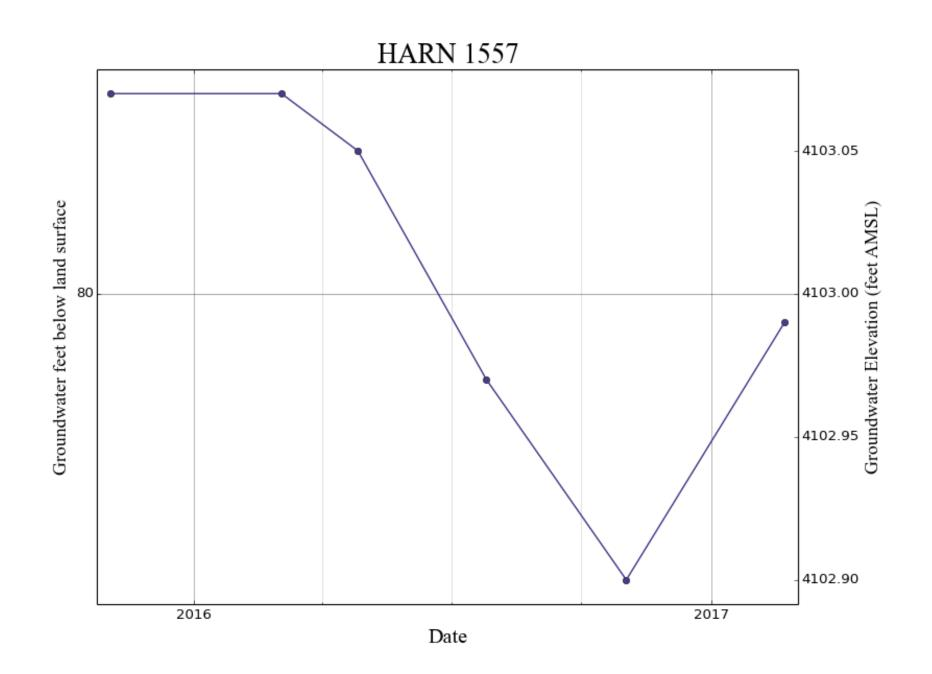


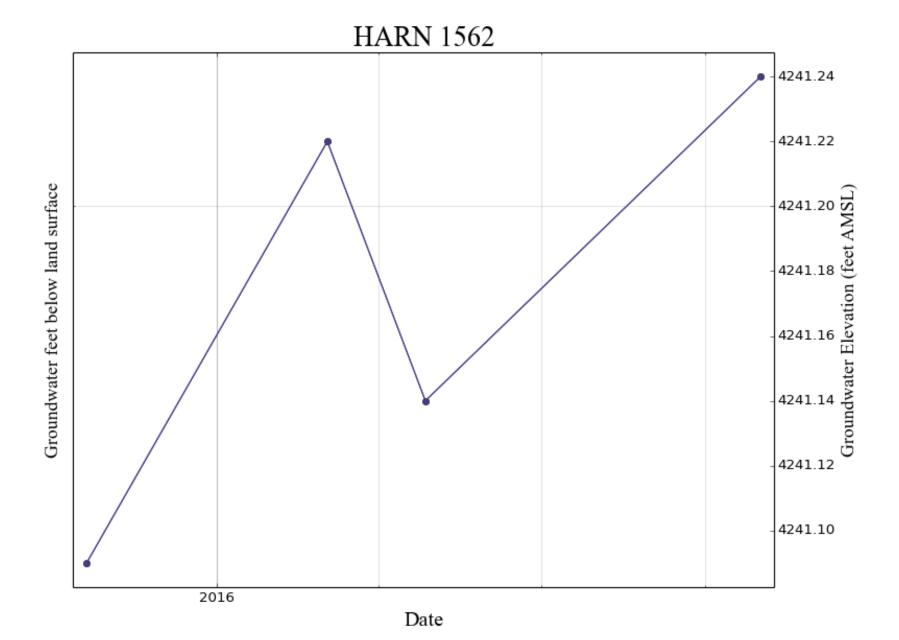


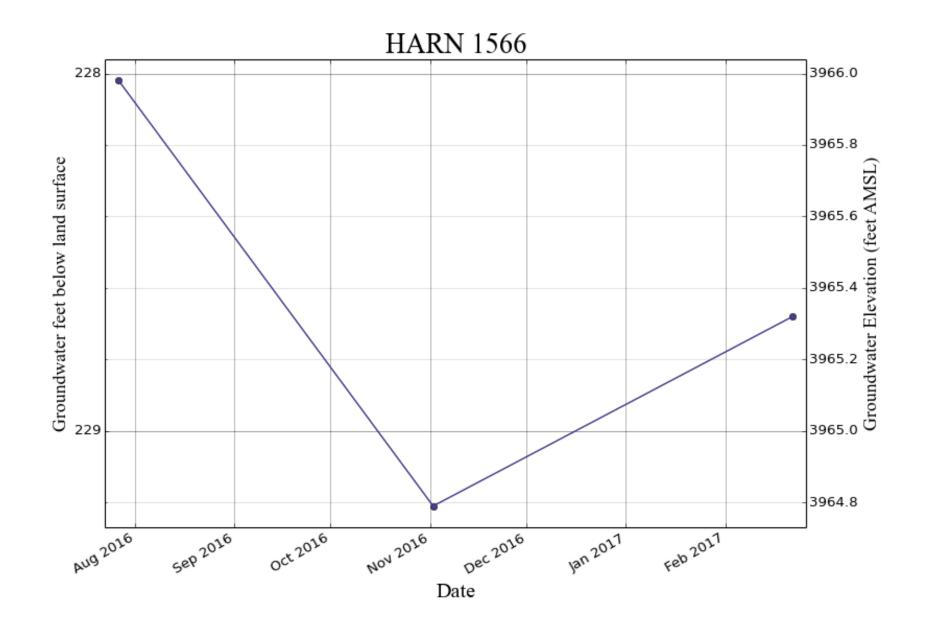


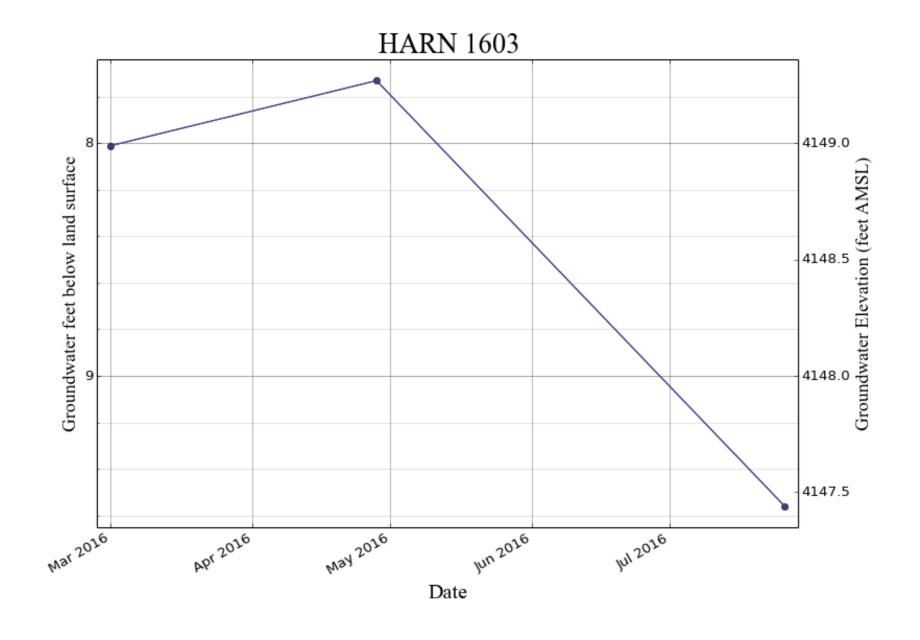
## HARN 1548

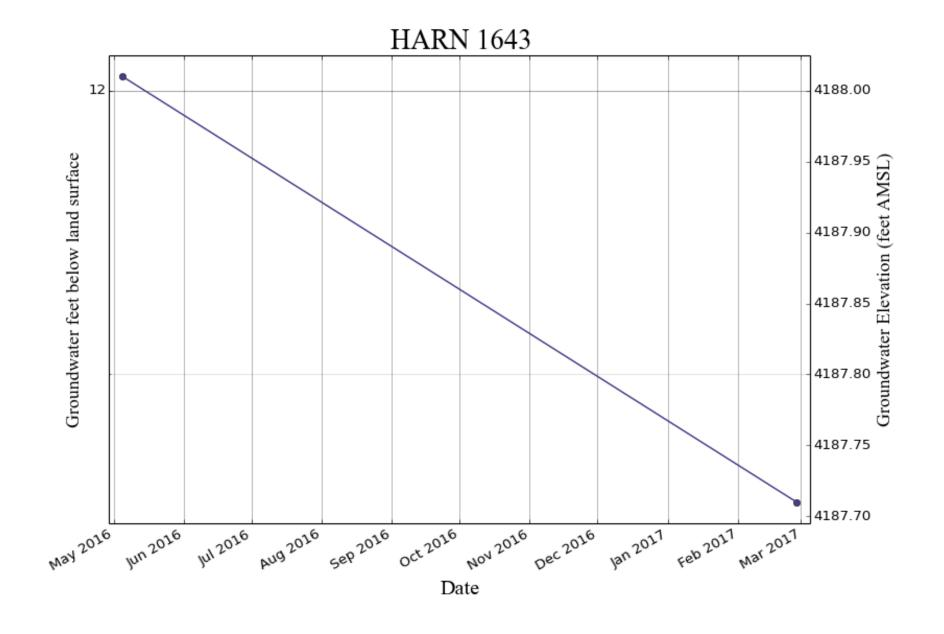


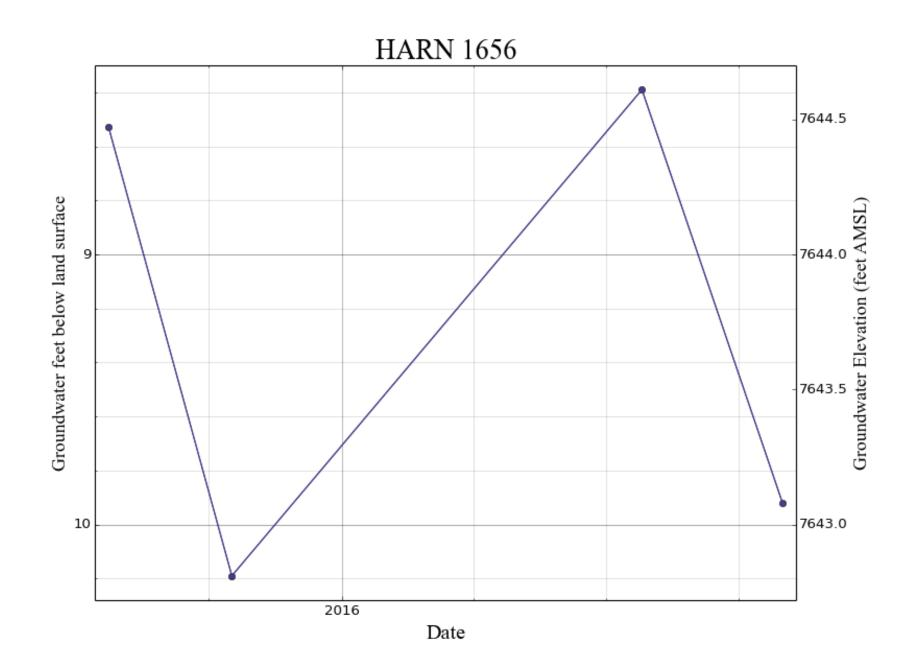


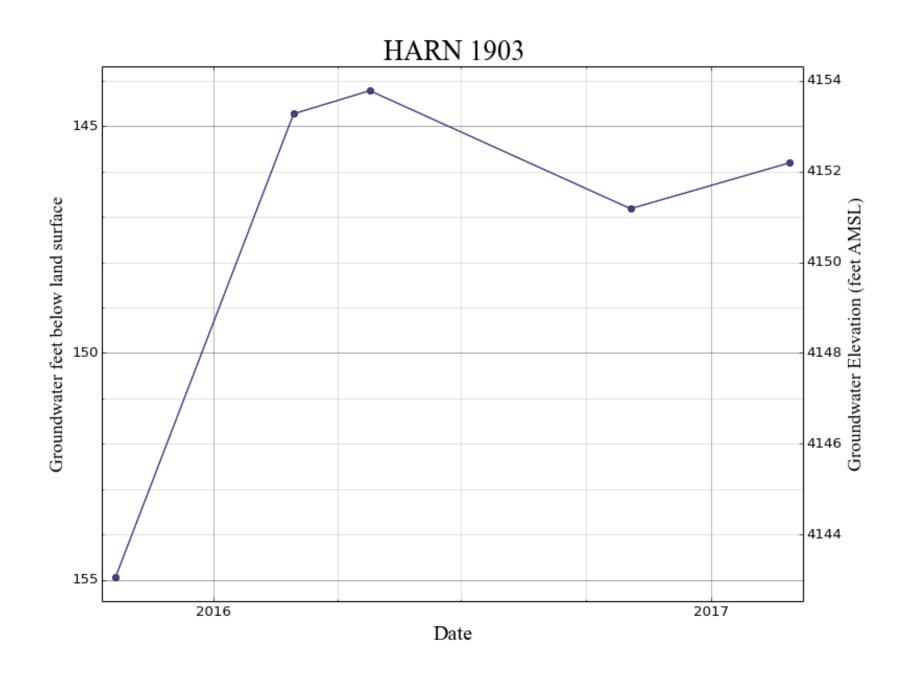


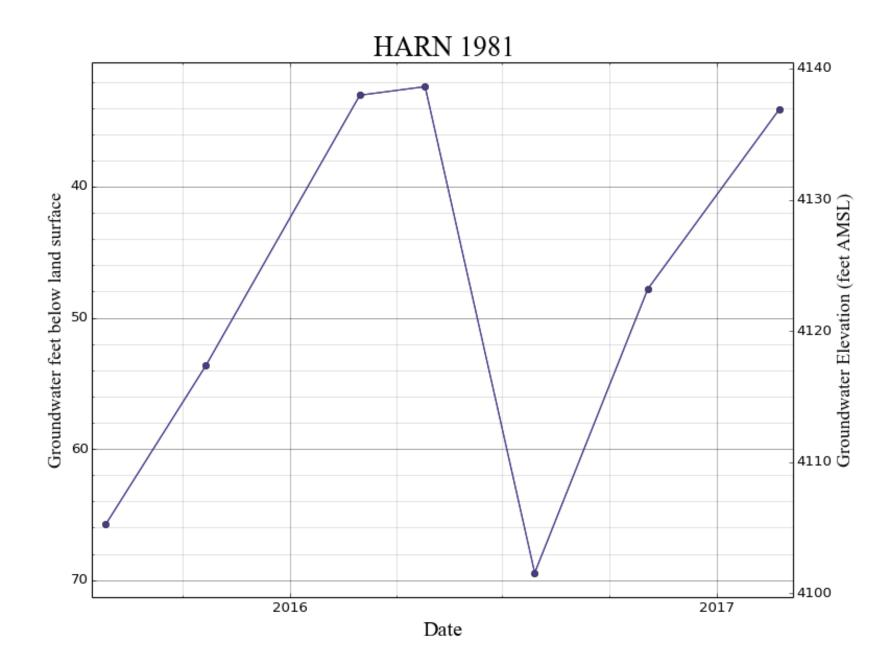


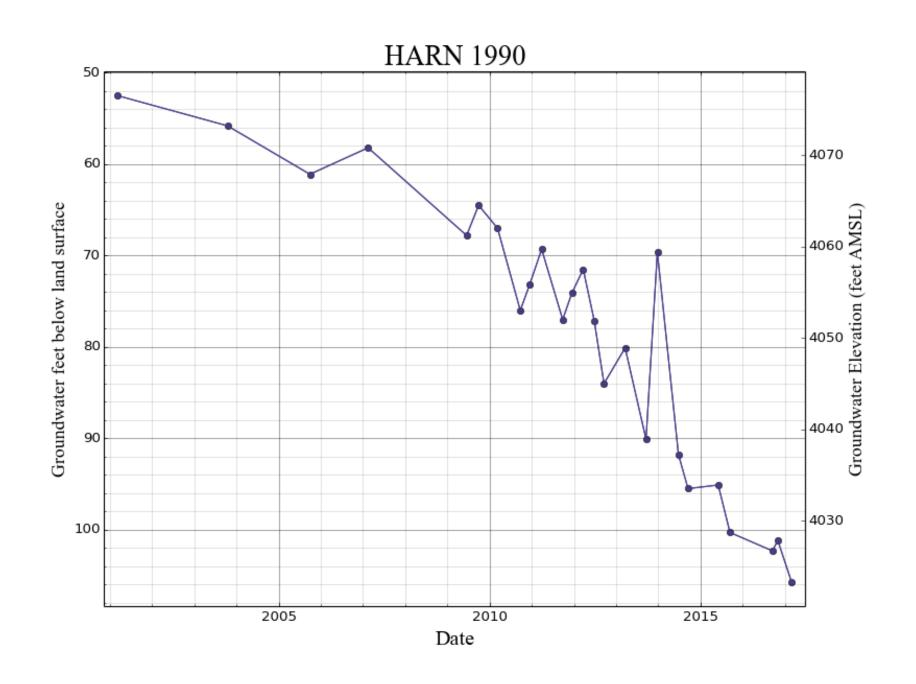


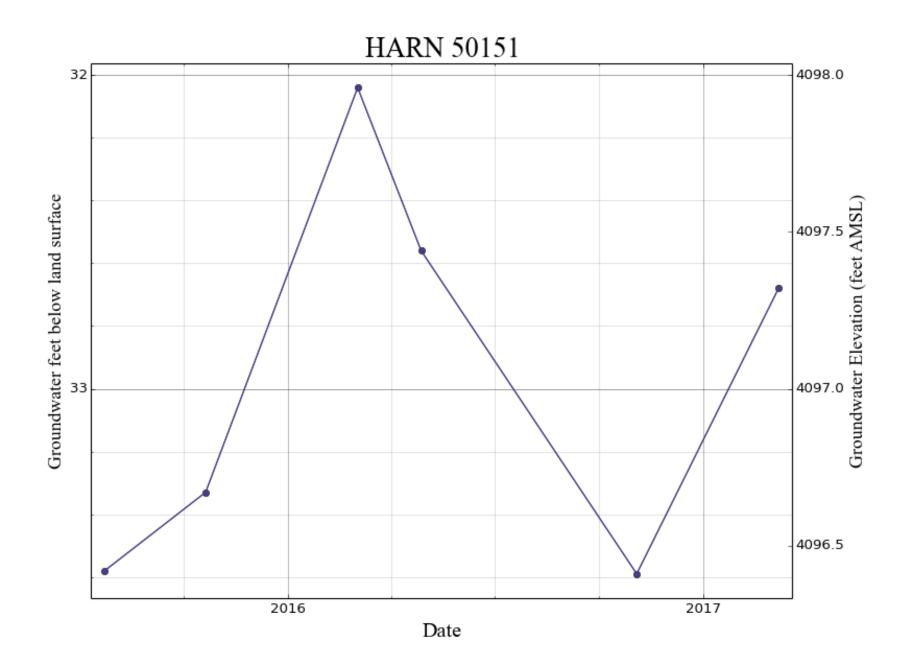


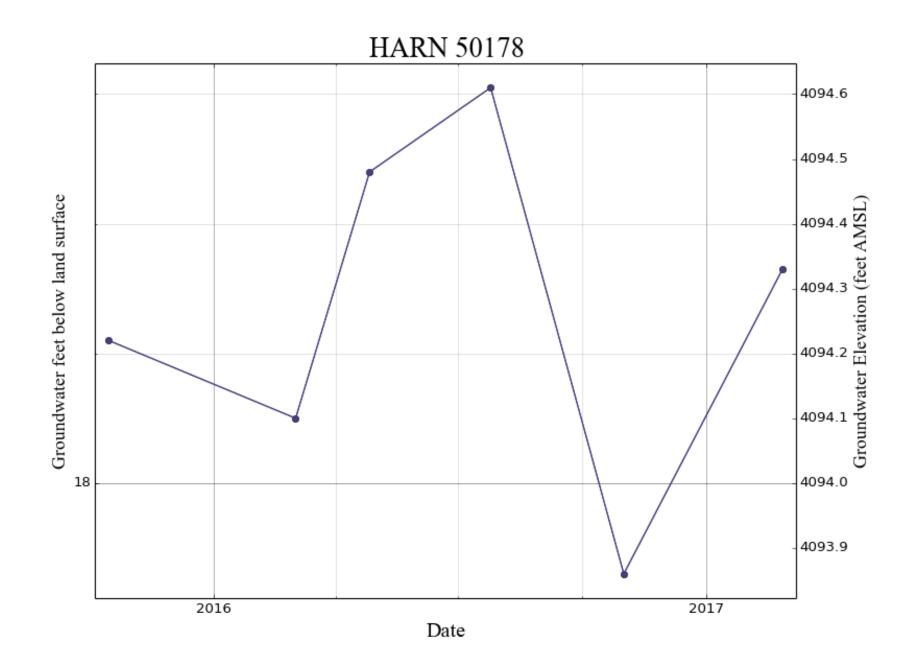


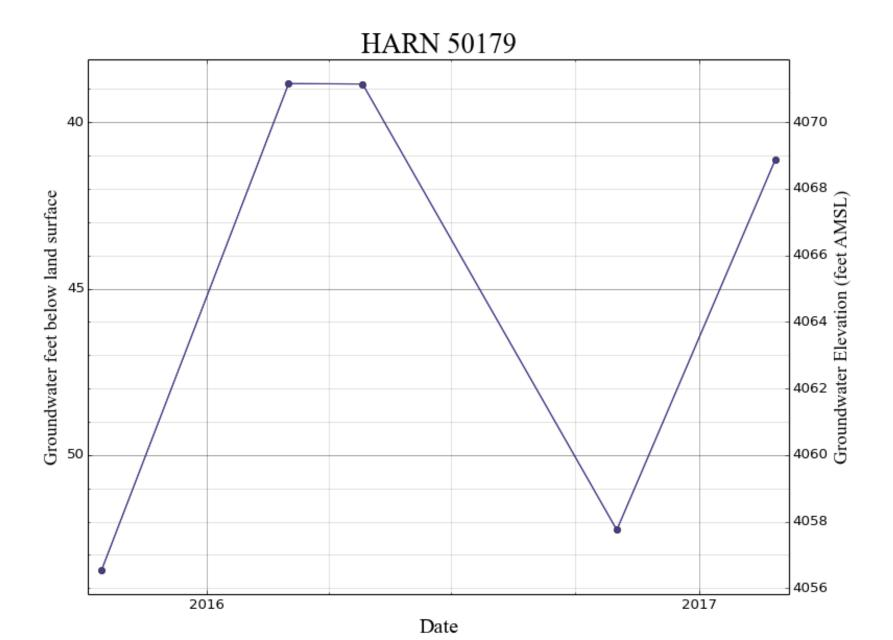


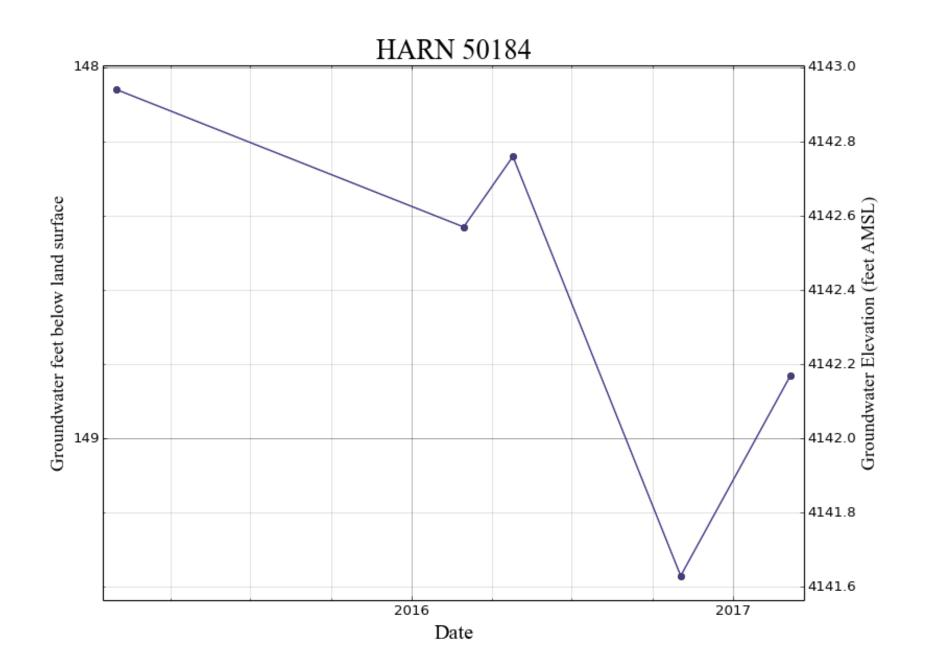


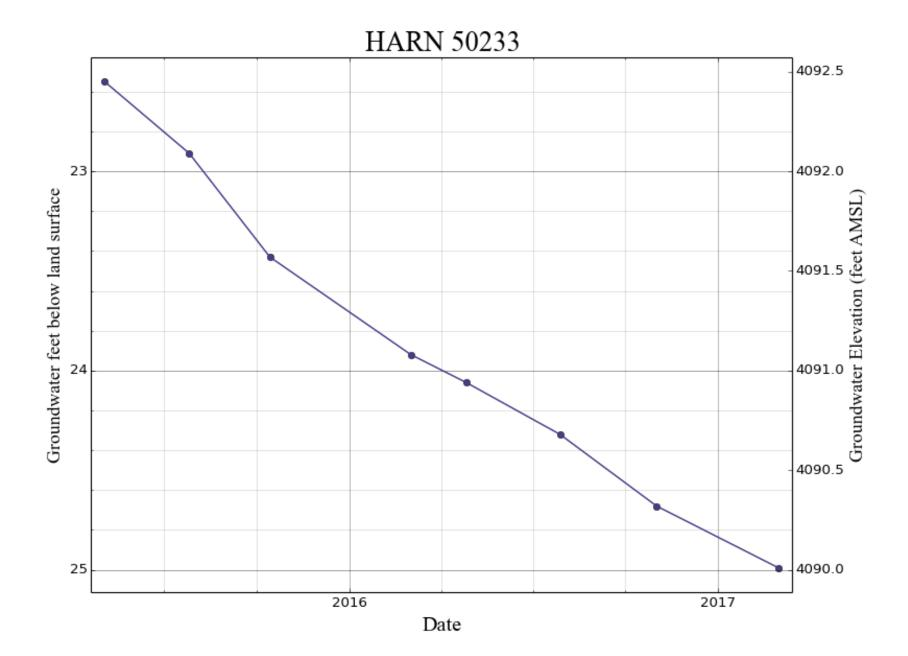


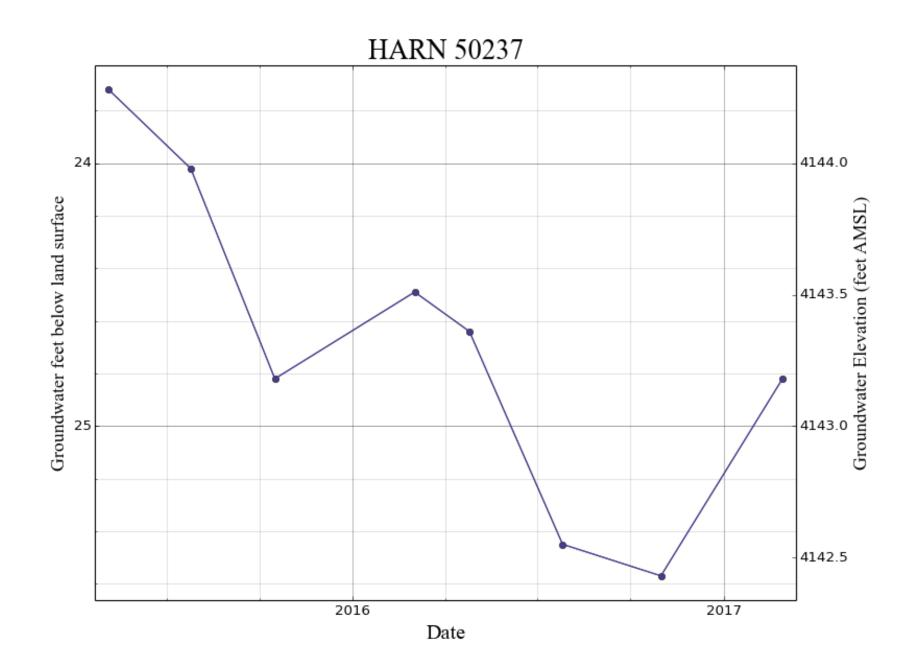


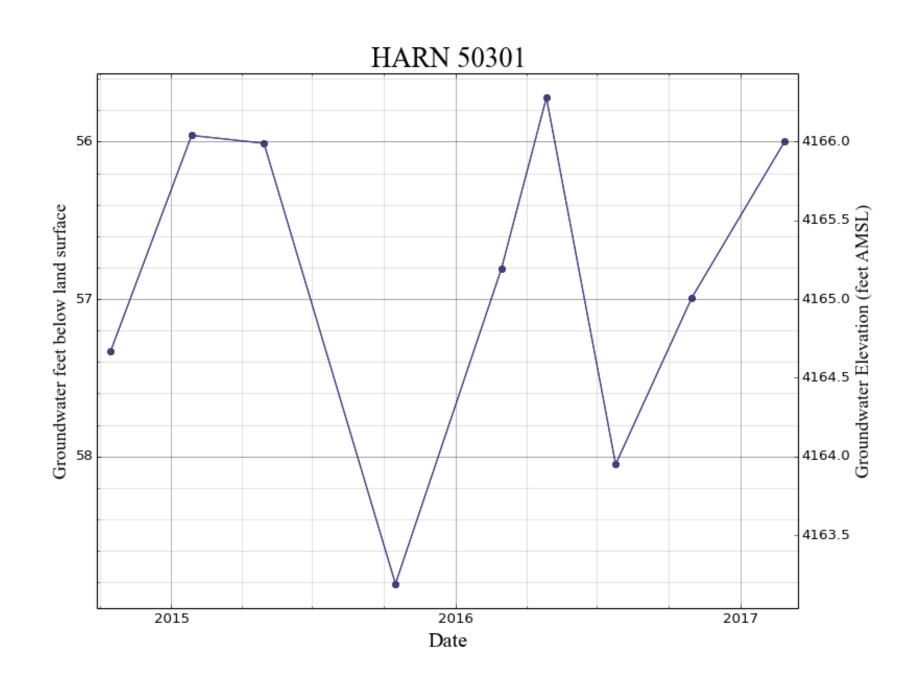


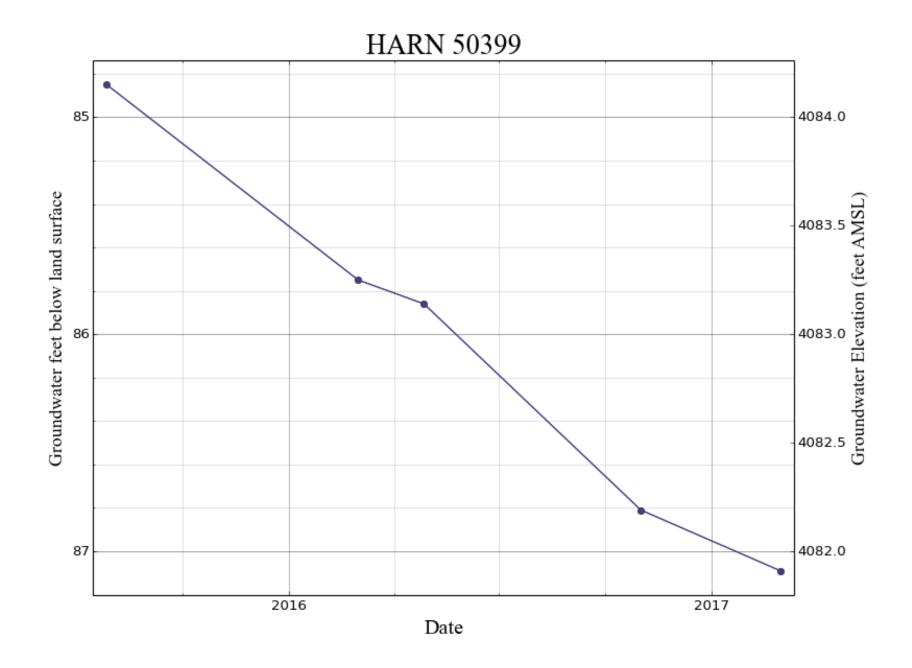


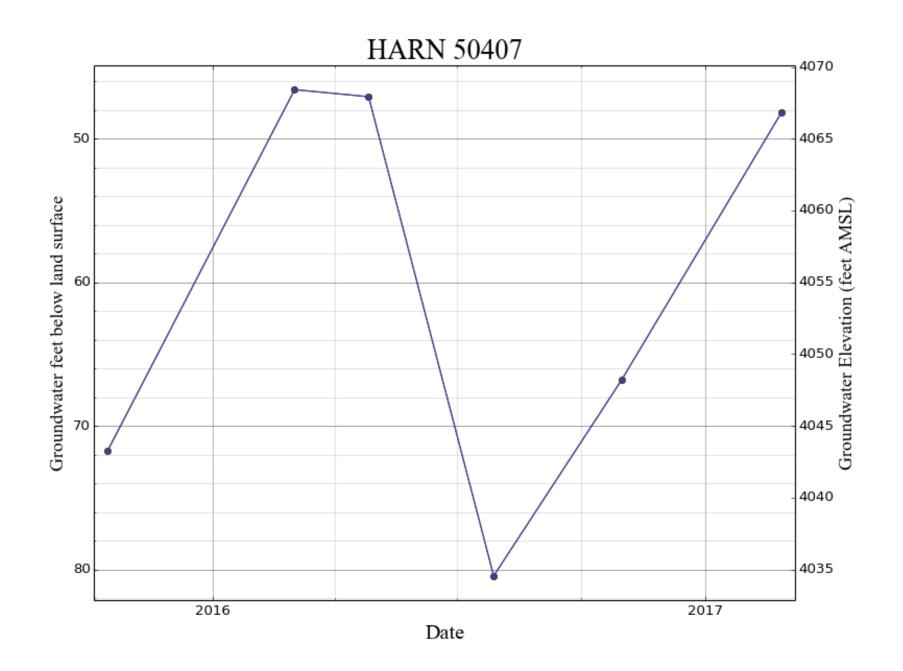


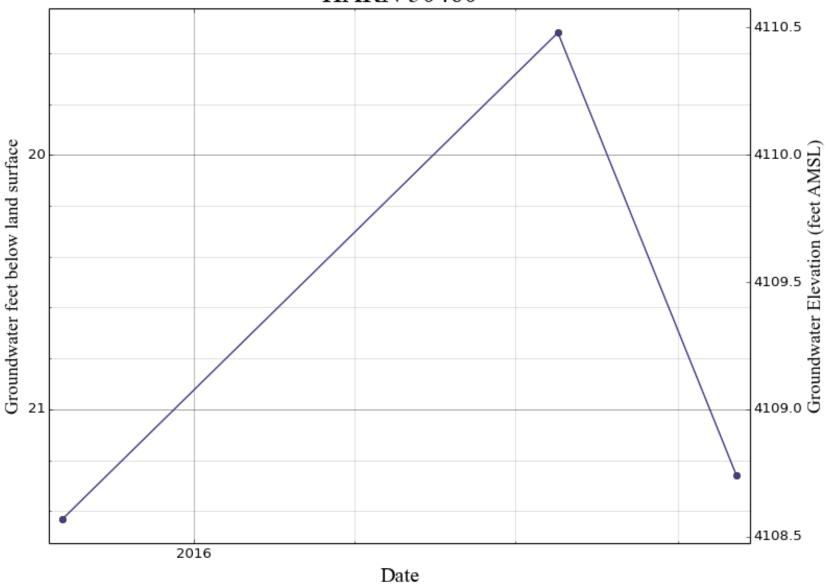


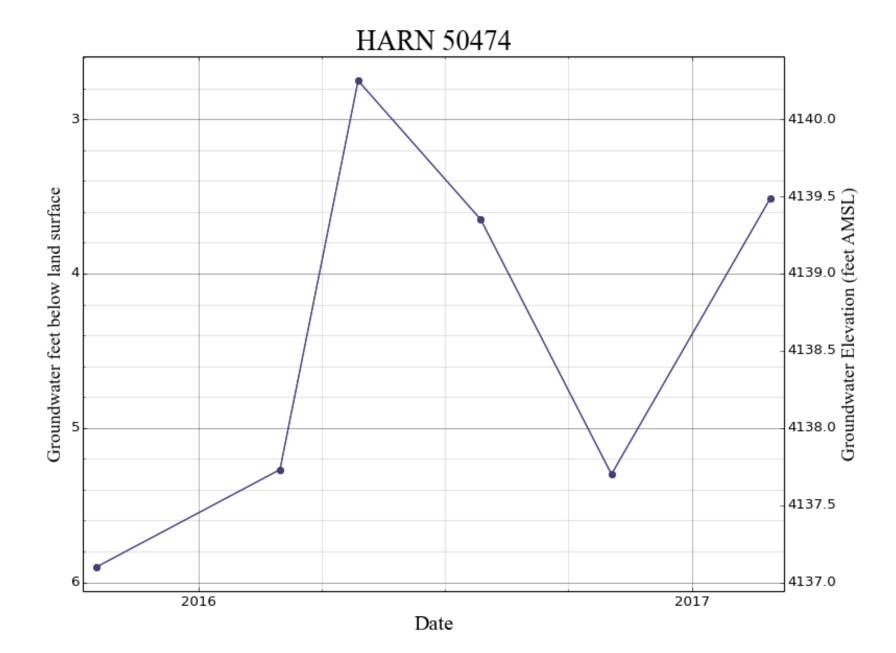


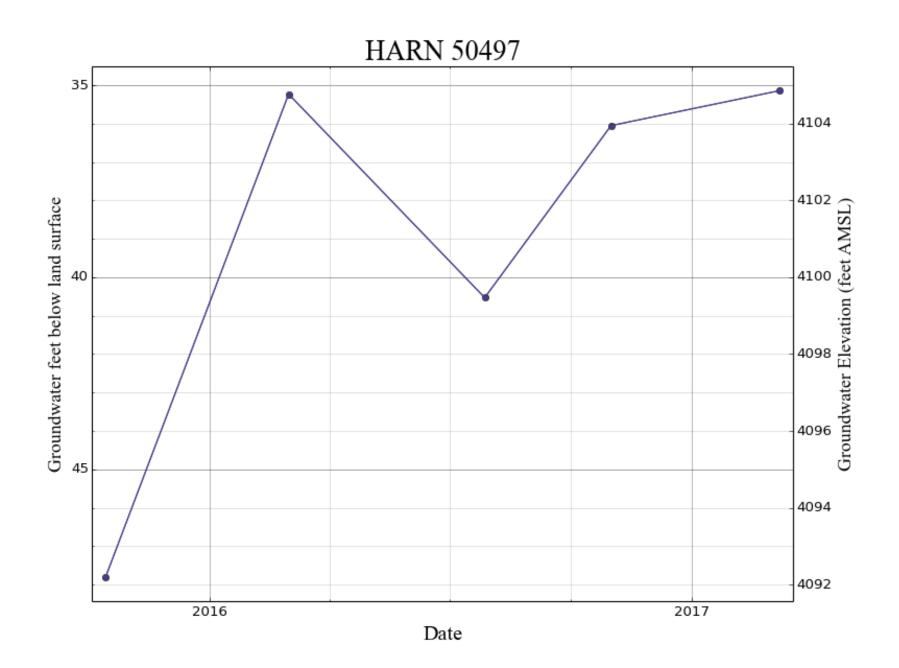


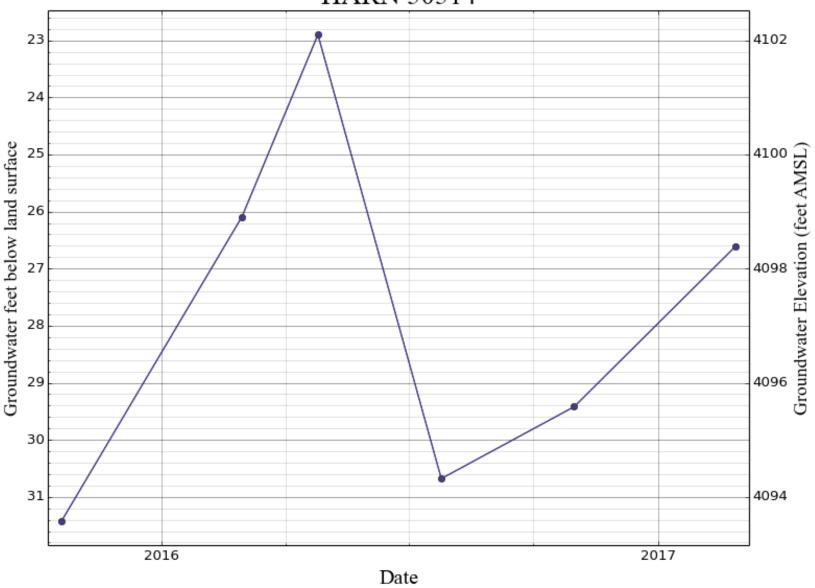


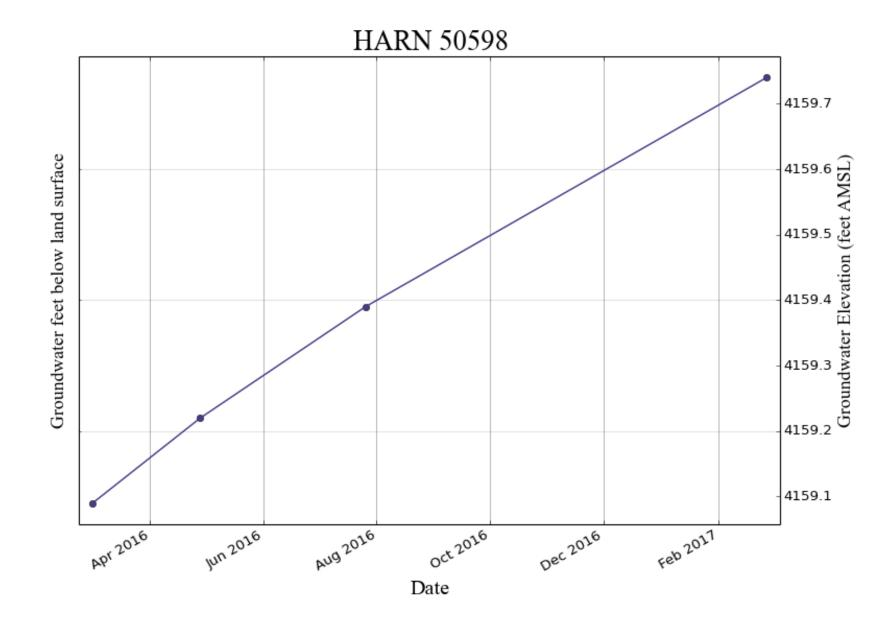


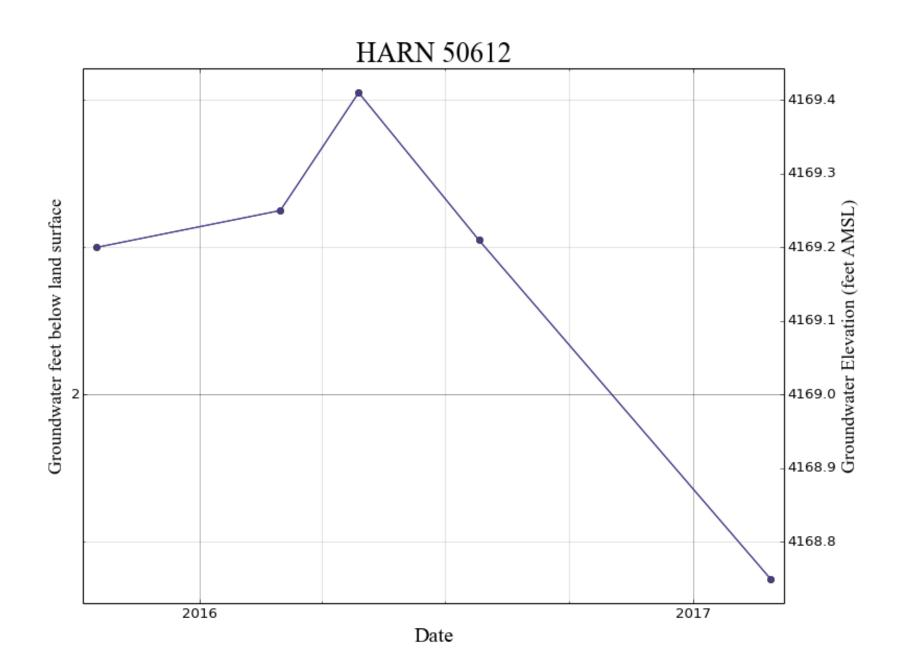


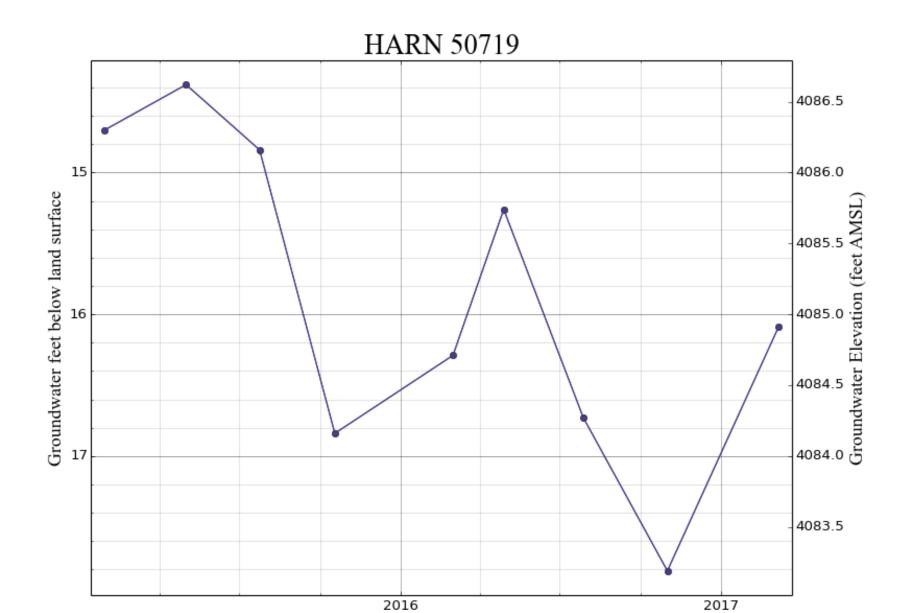




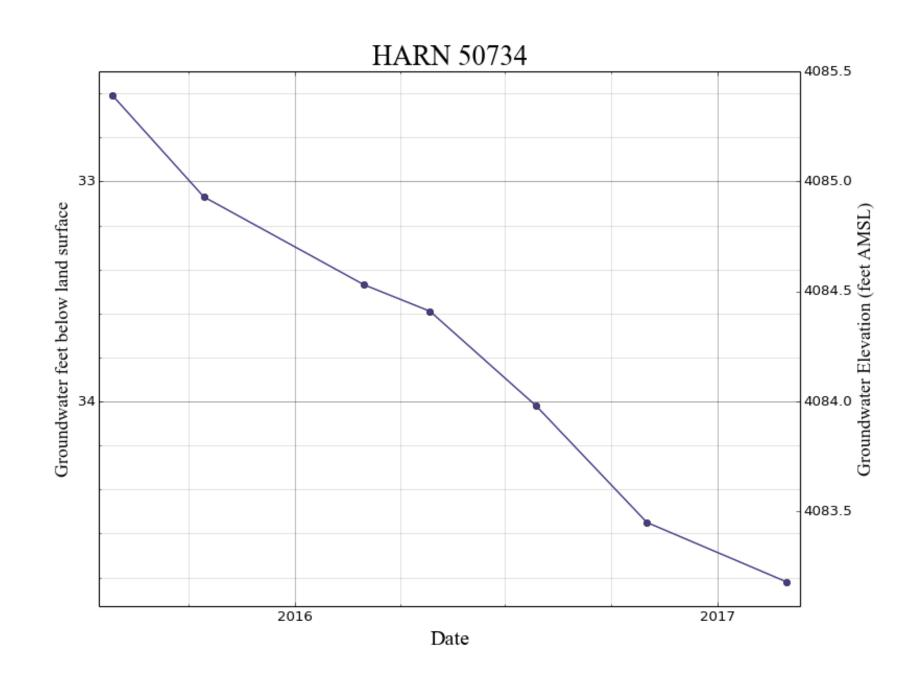


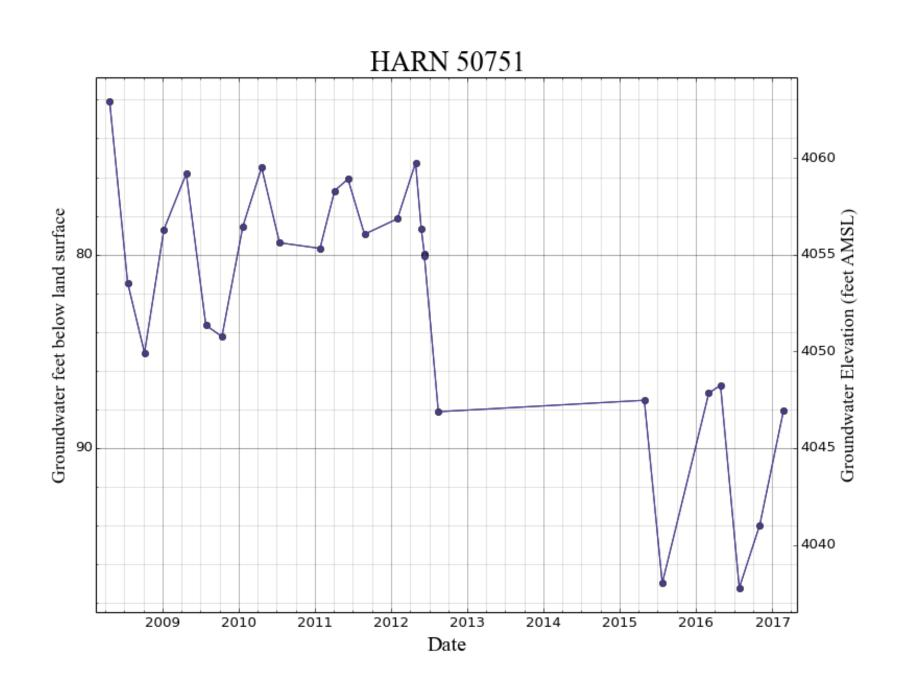


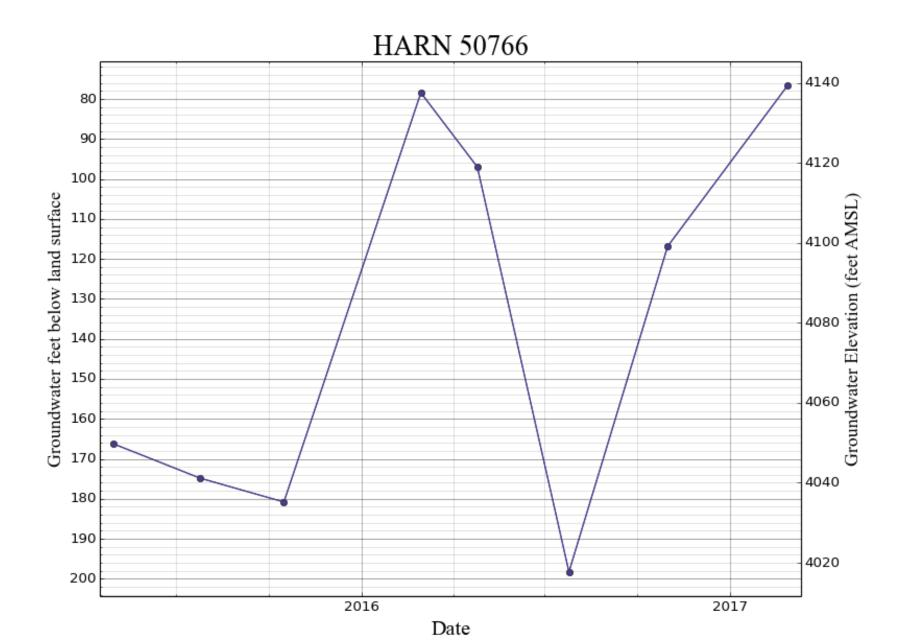


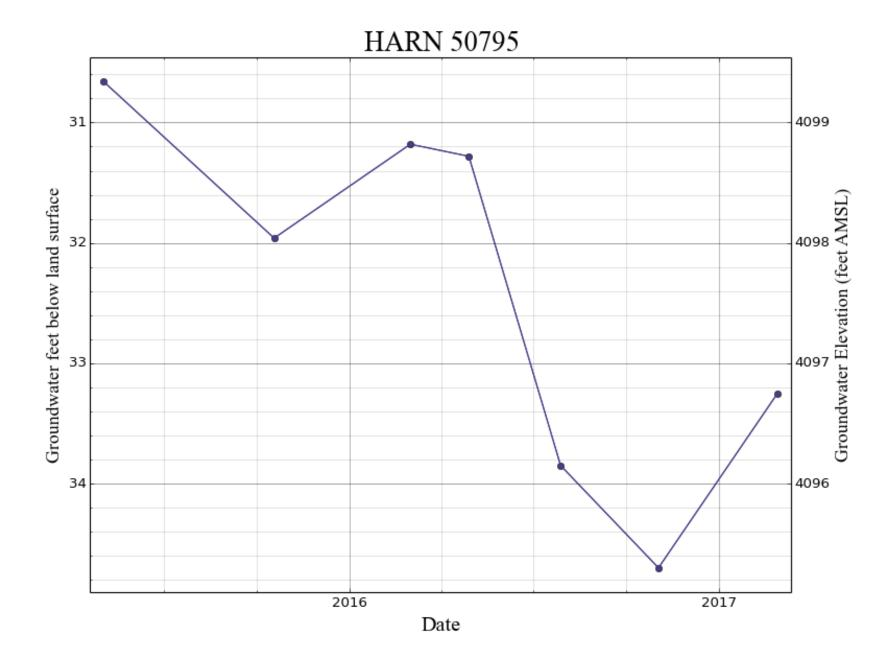


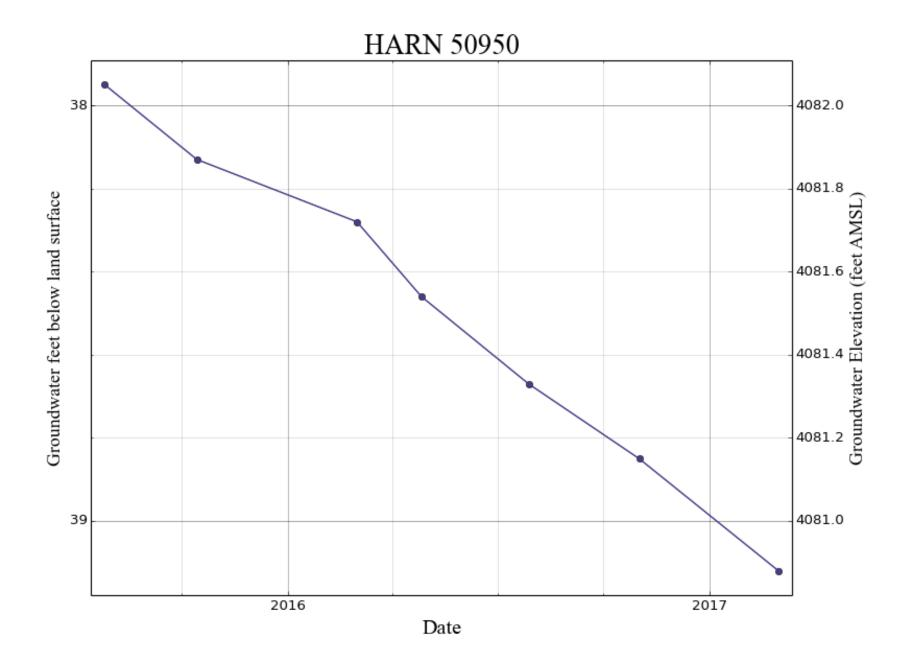
Date

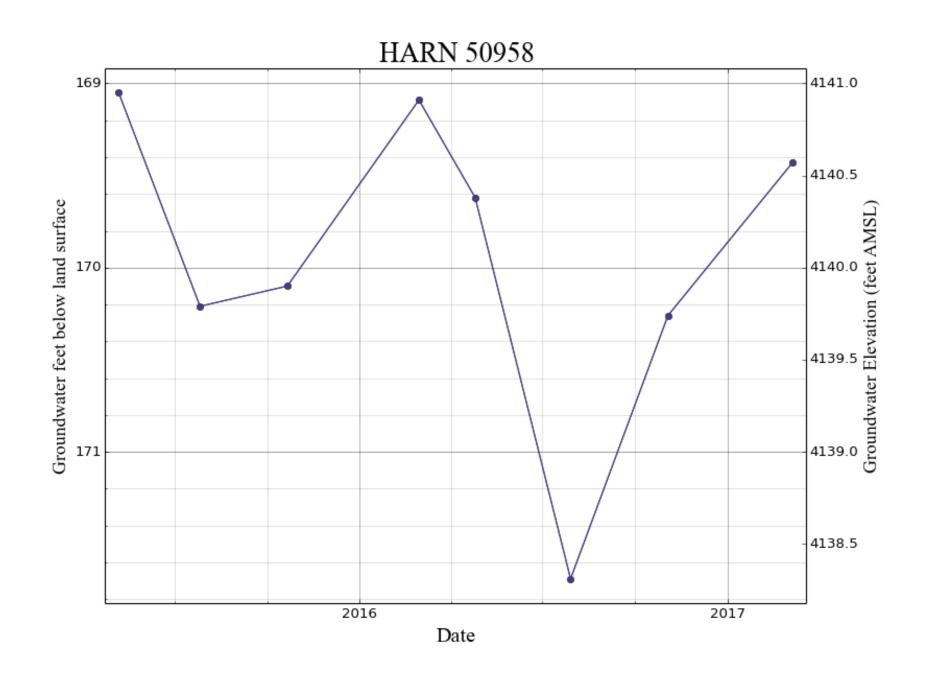


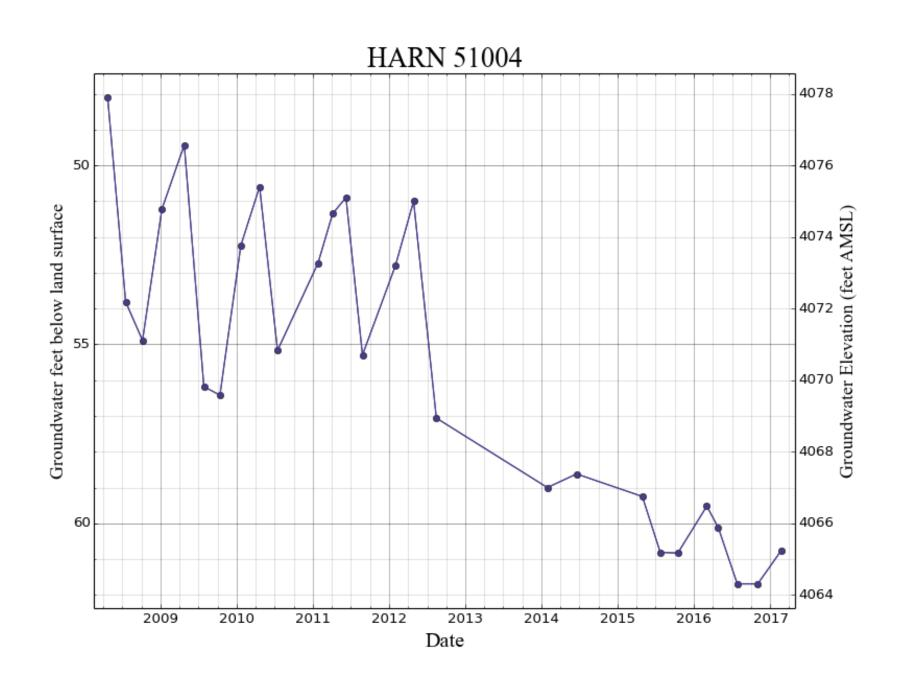


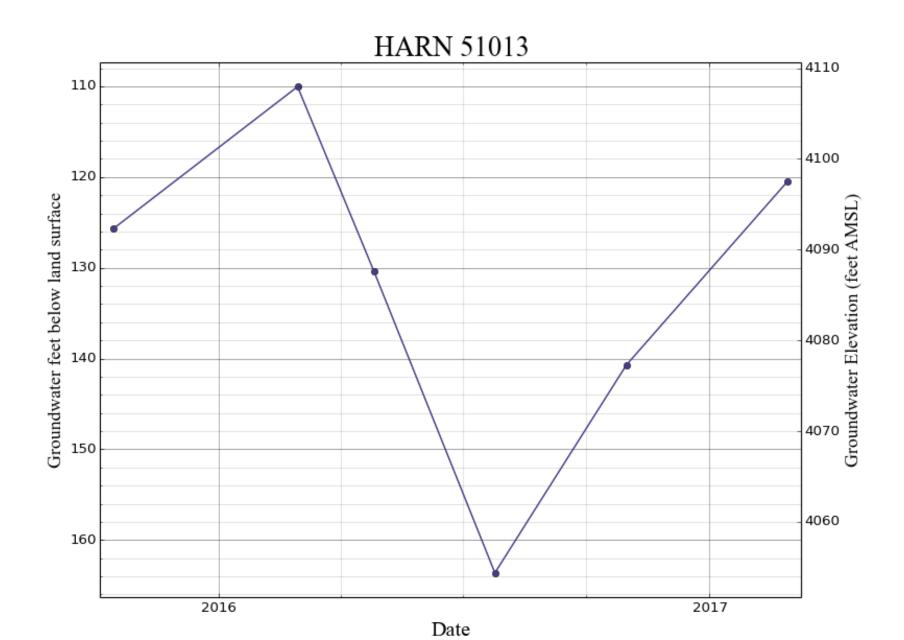


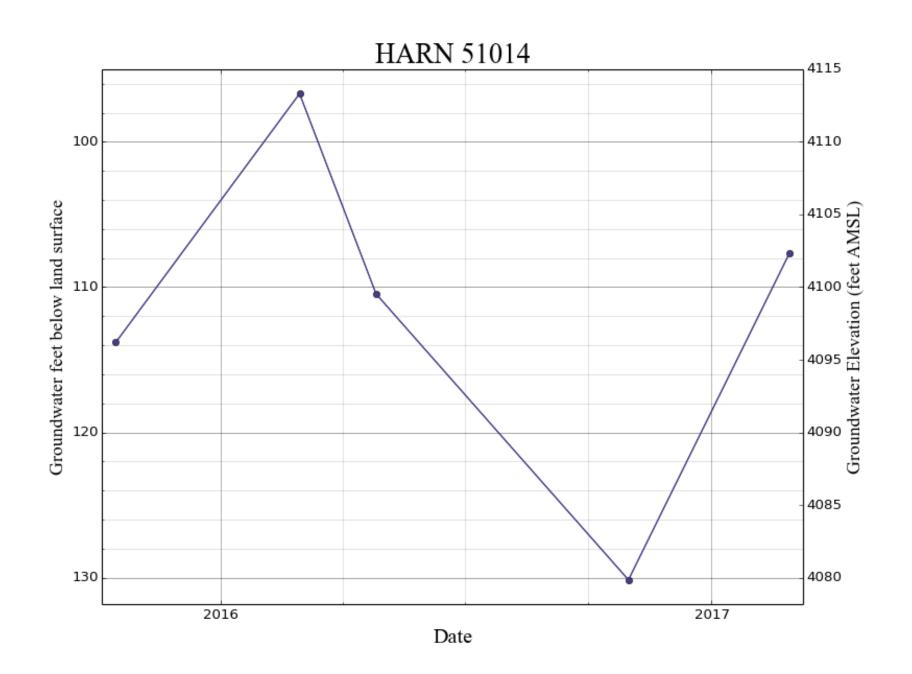


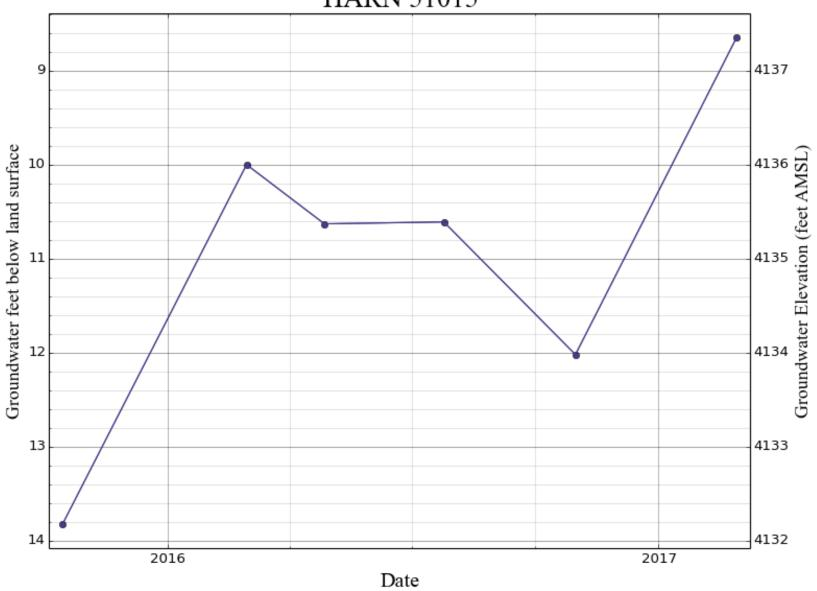


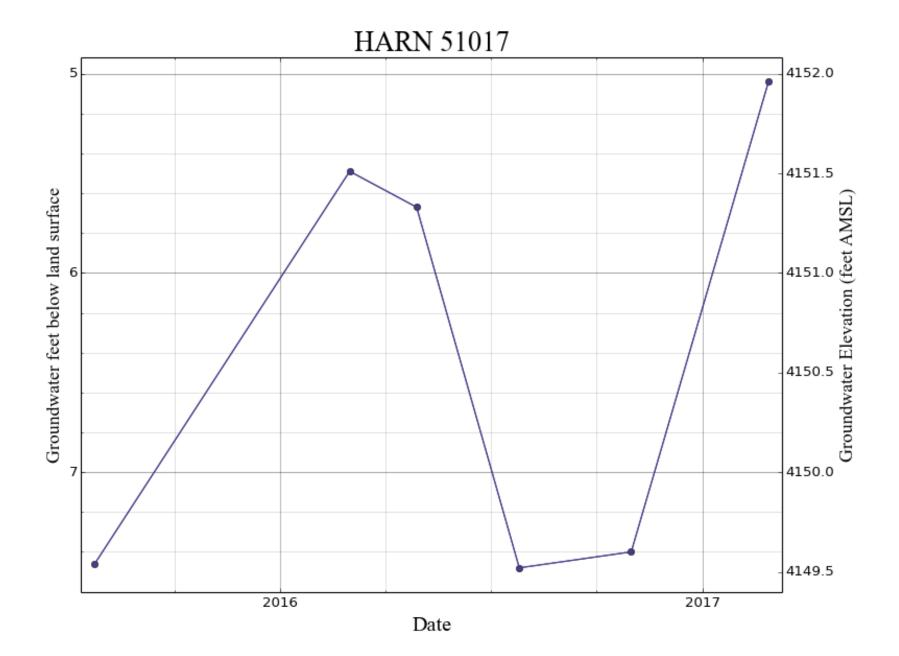


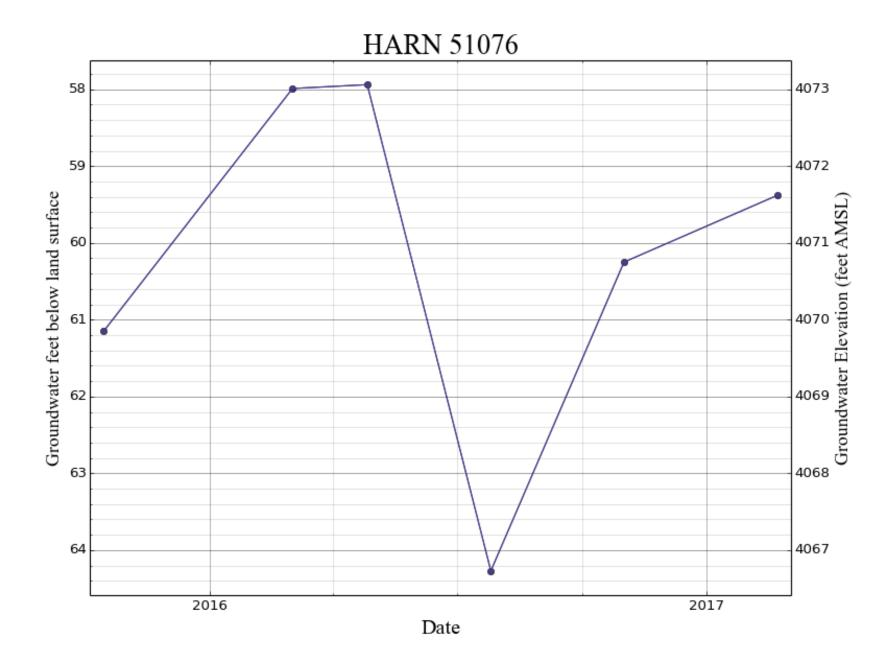


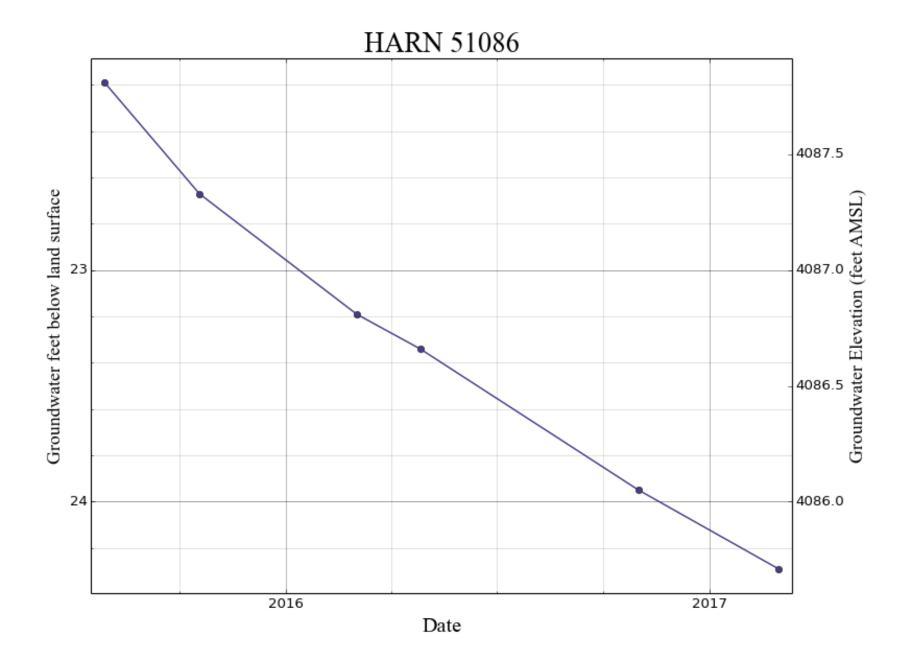




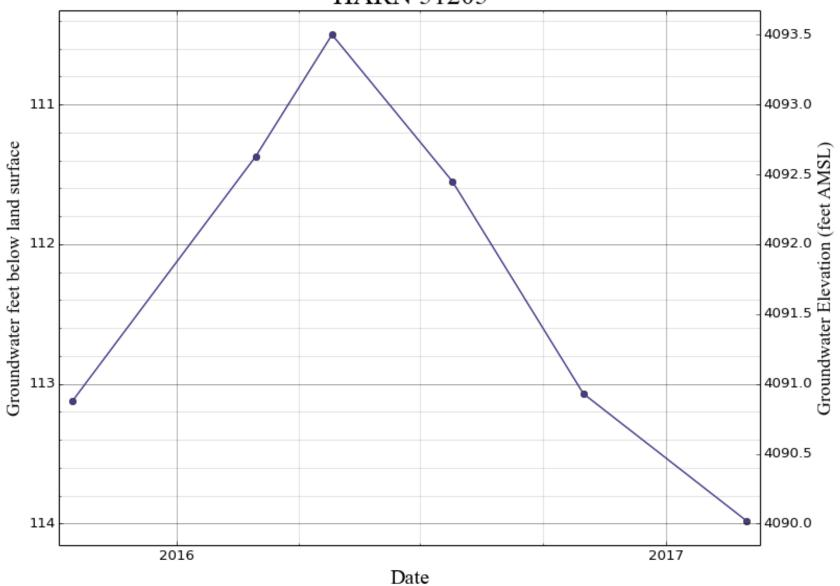


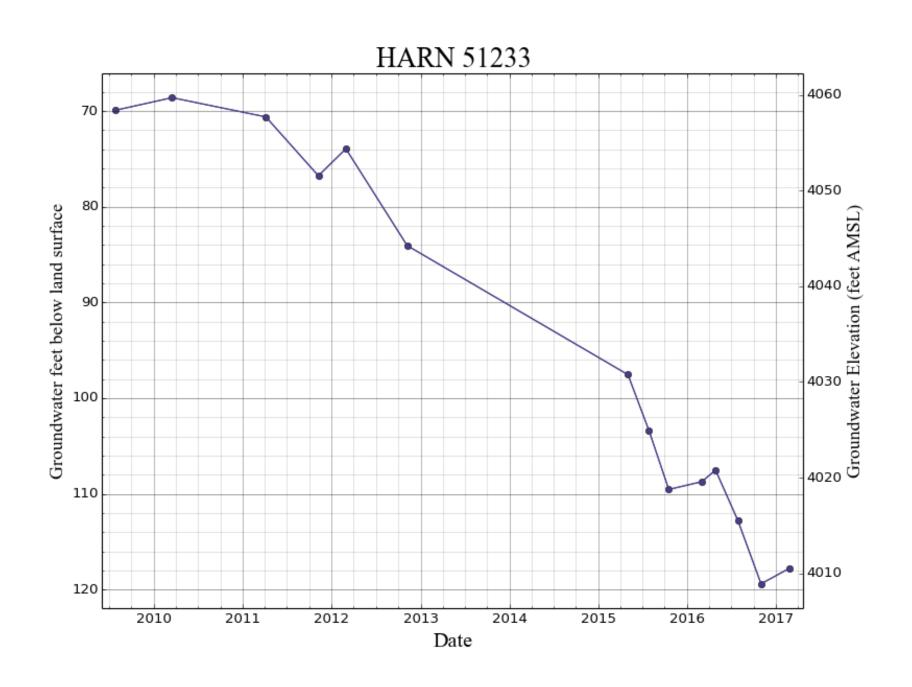


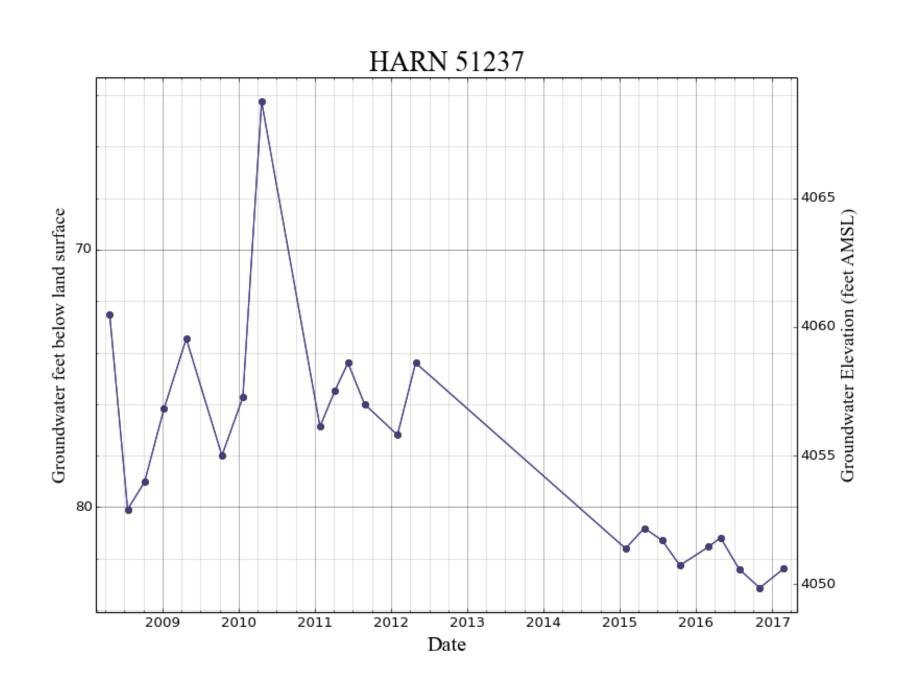


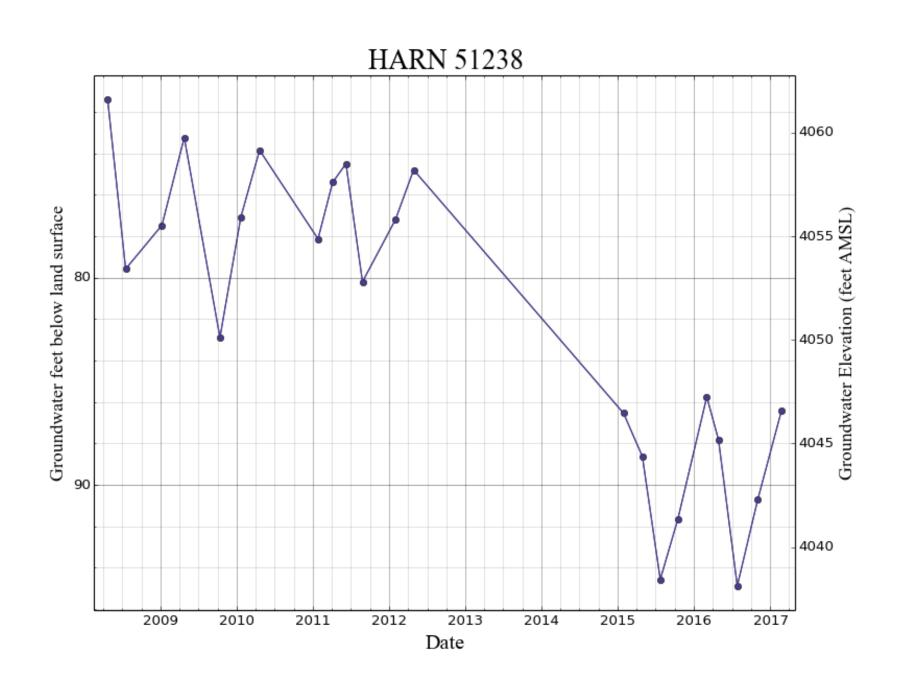


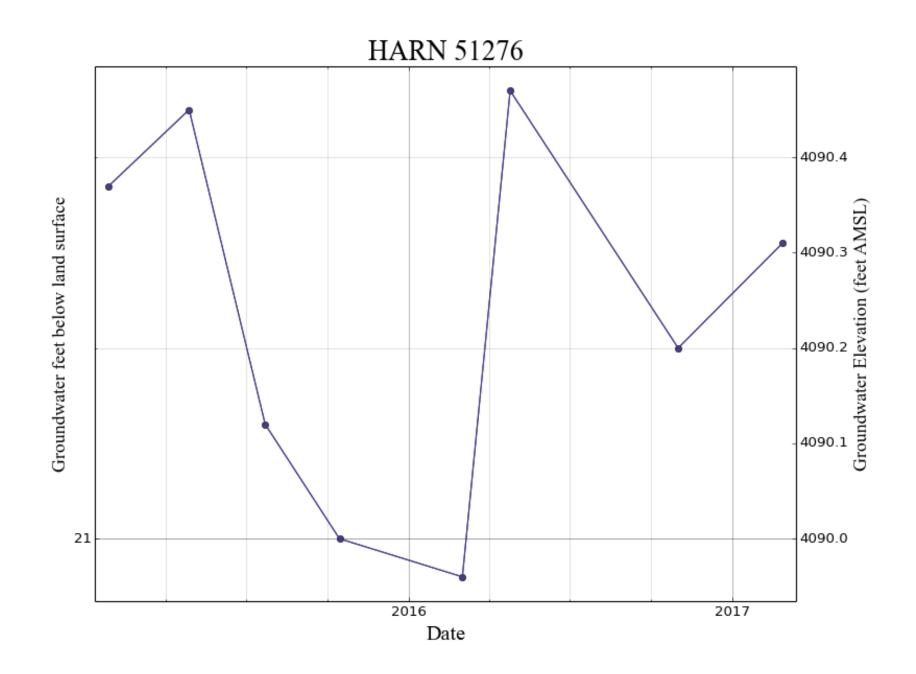


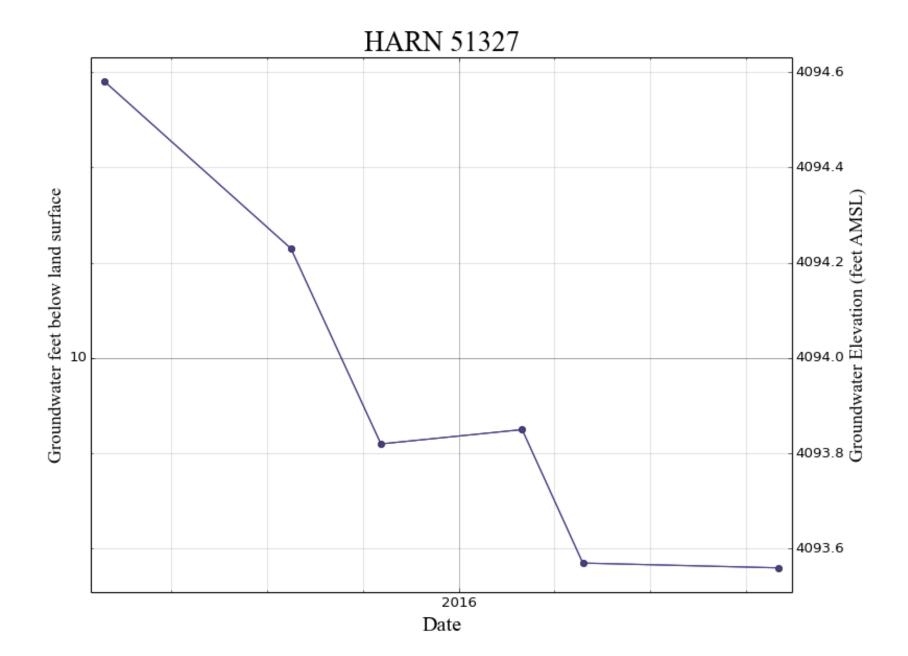


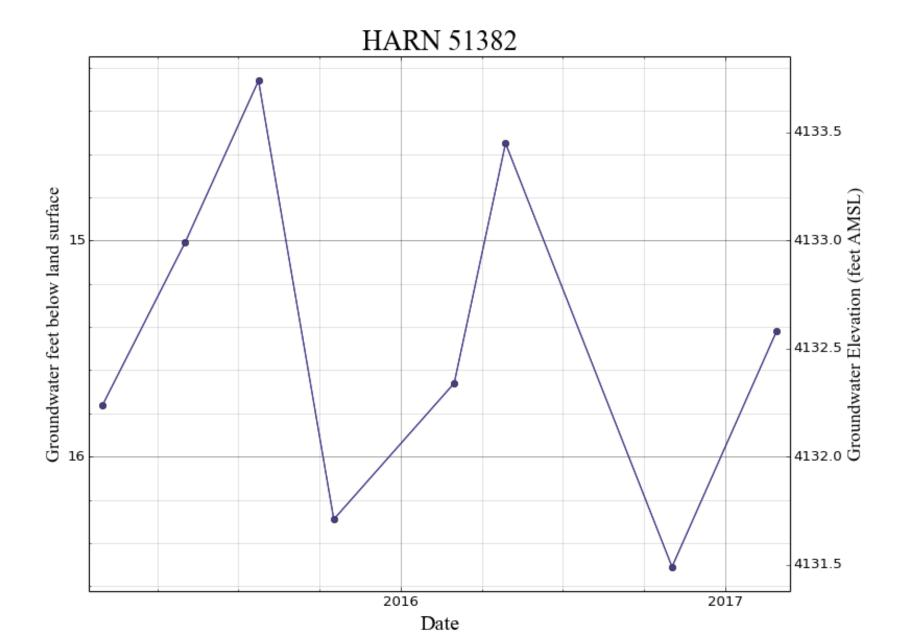


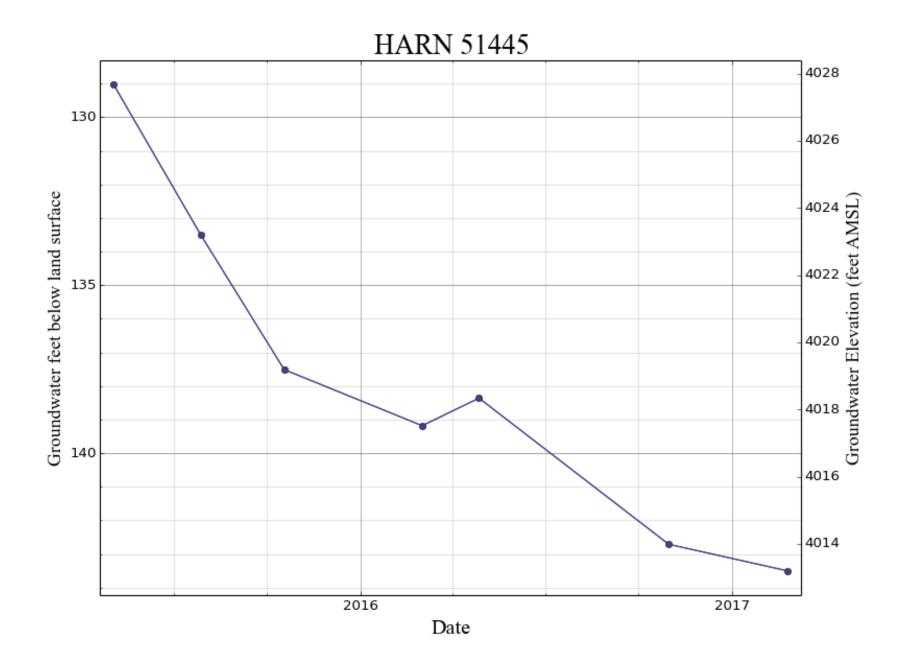


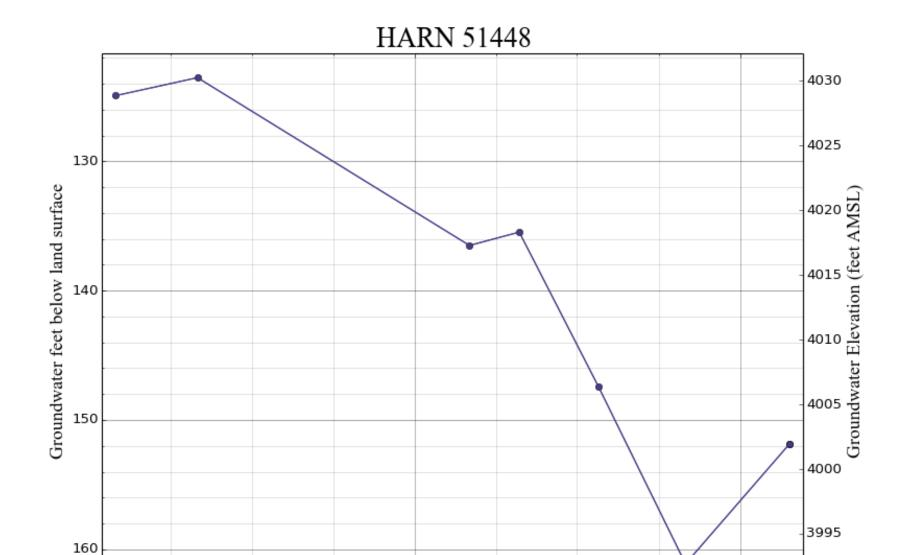




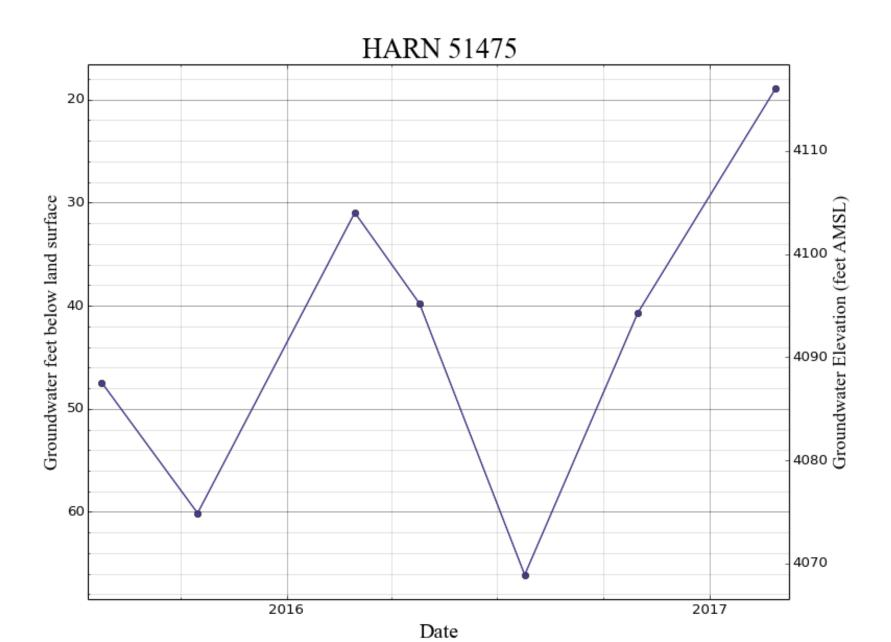








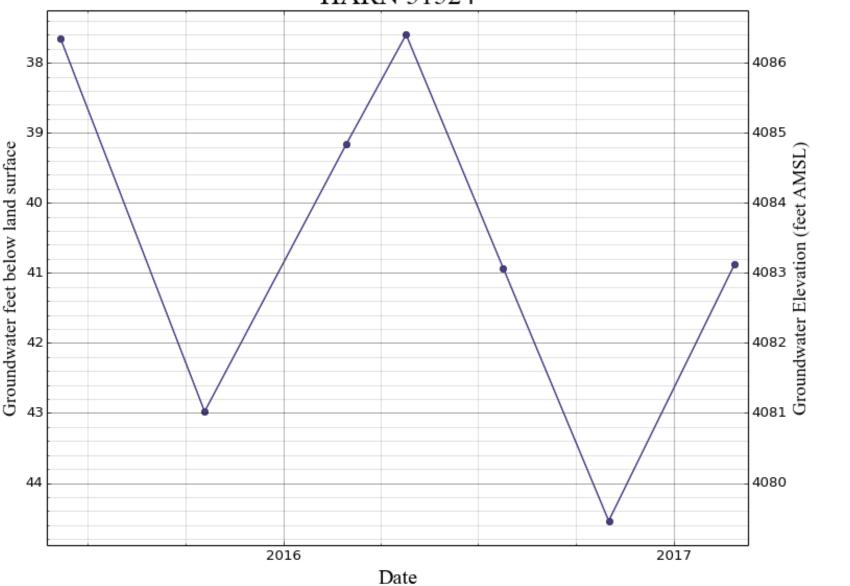
Date

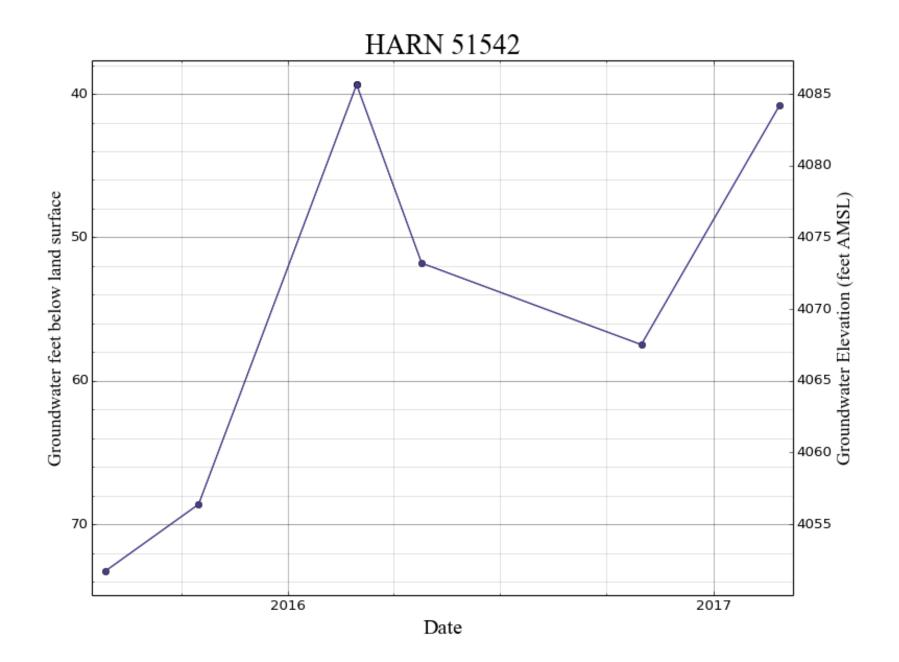




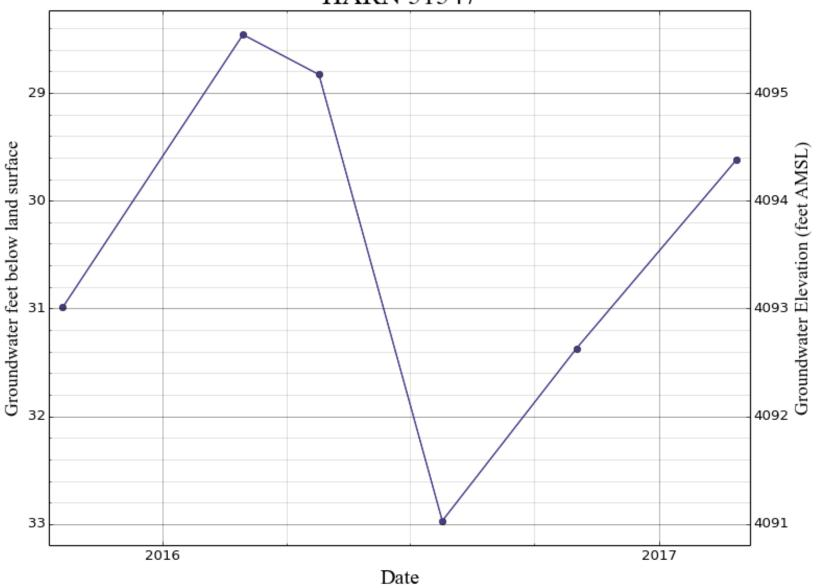
Date

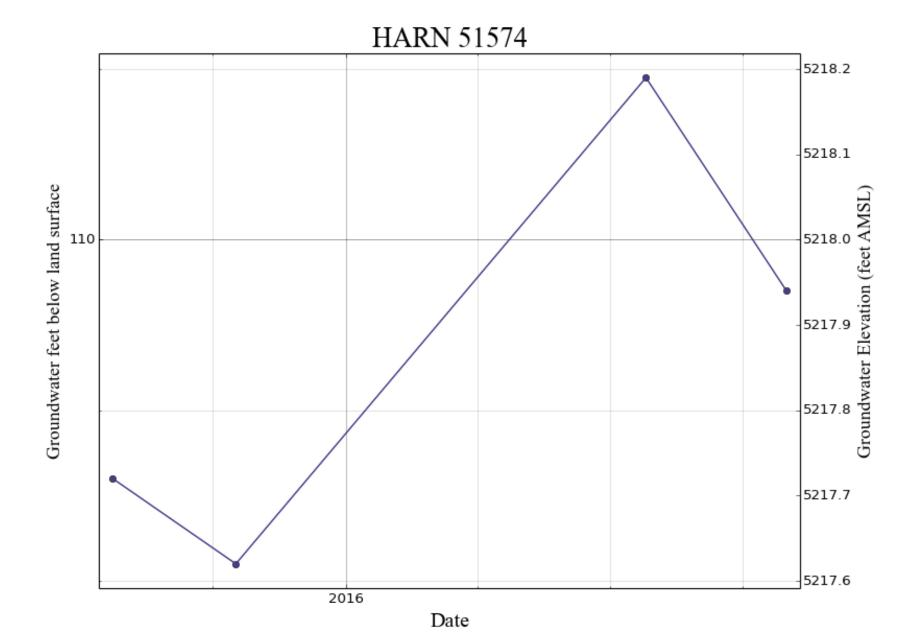
2016

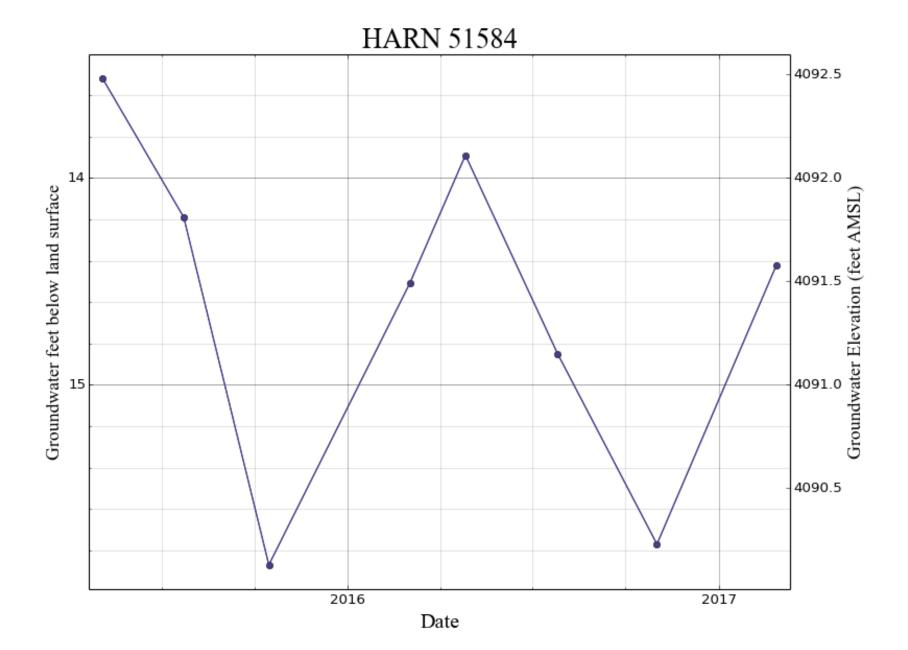


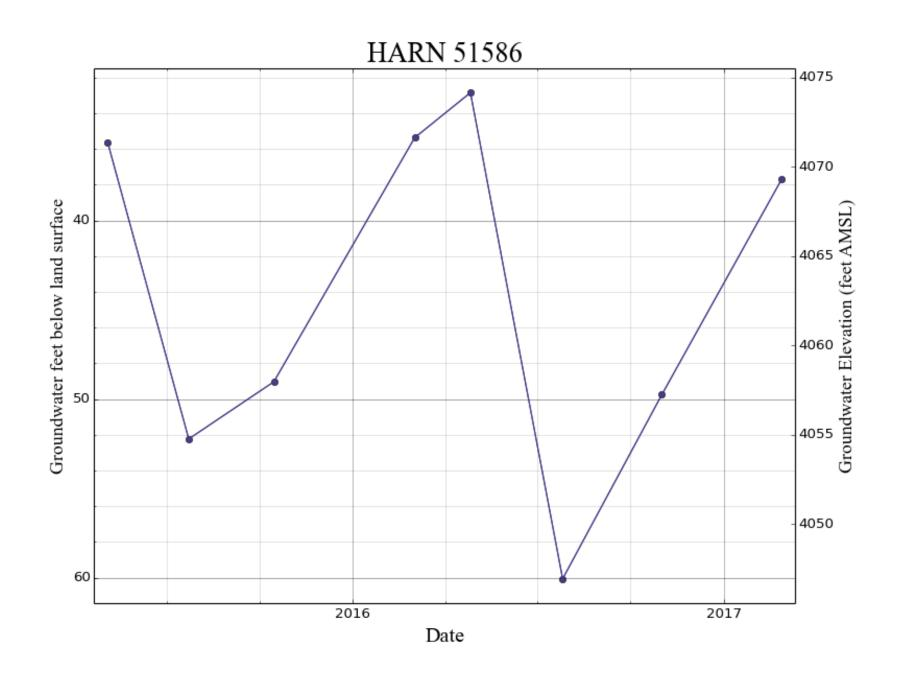


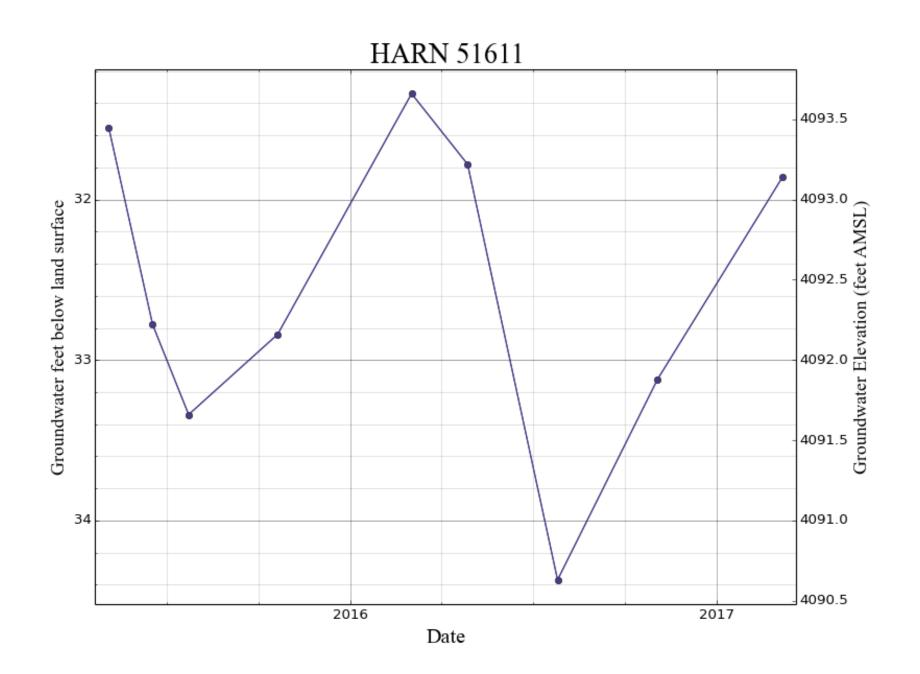


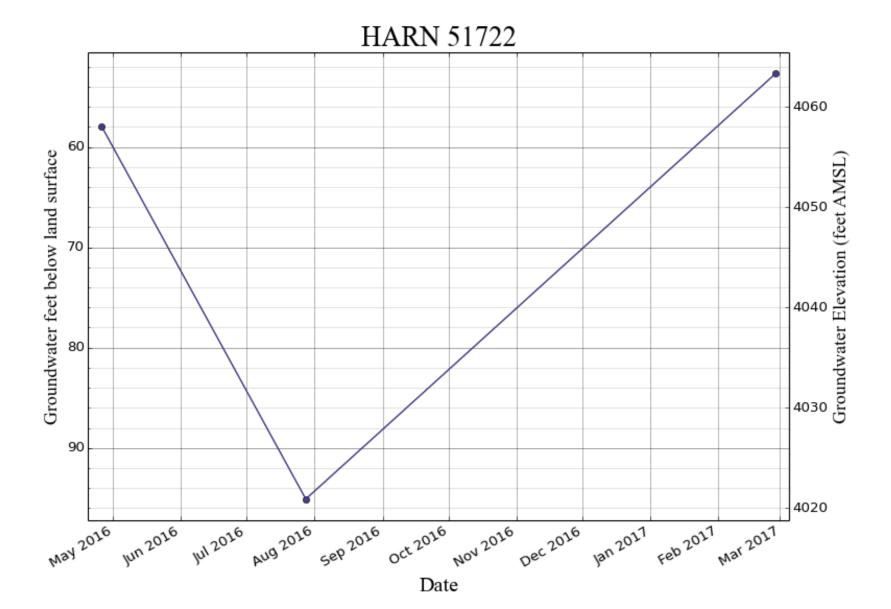




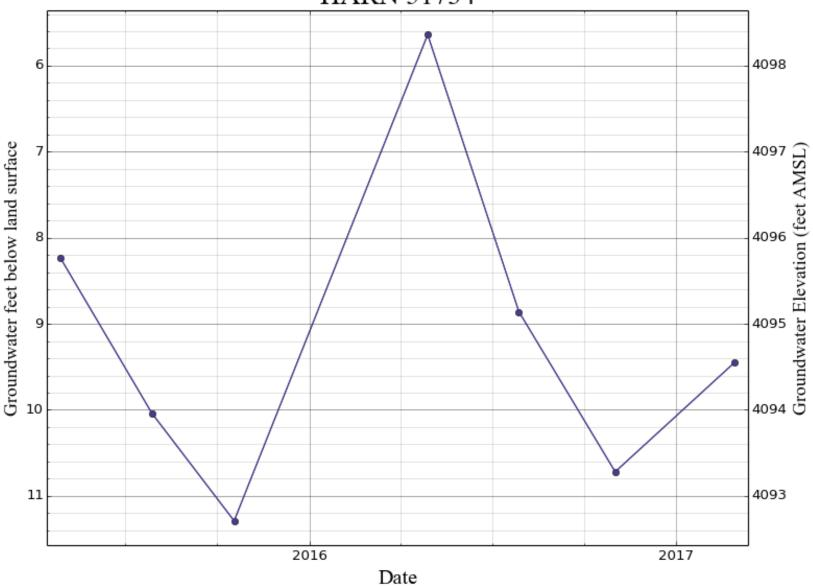




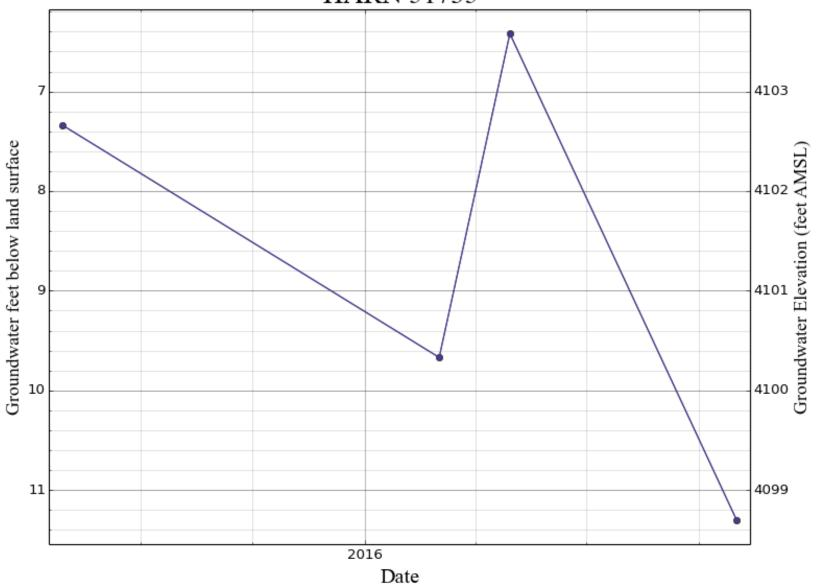


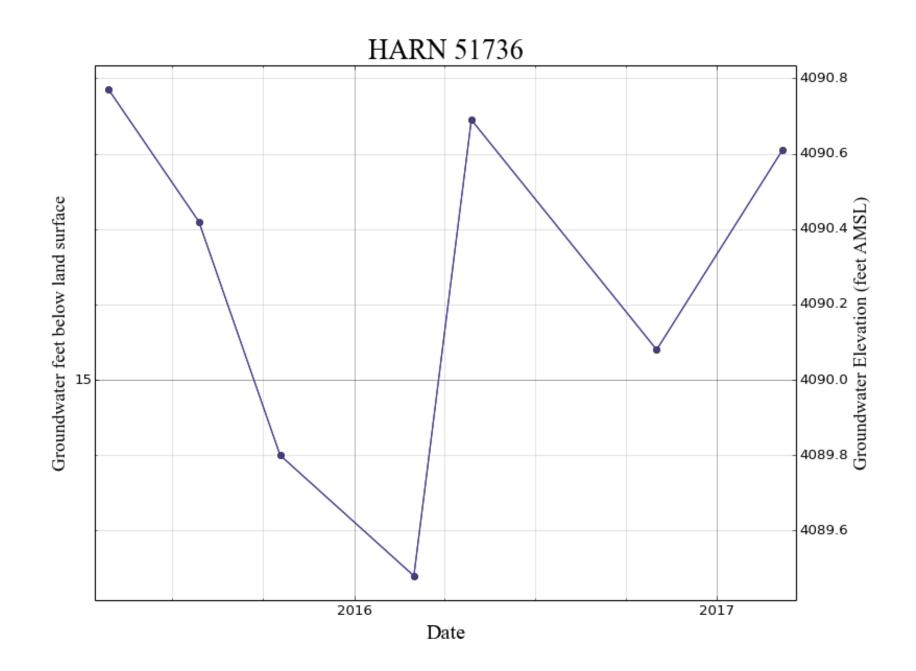


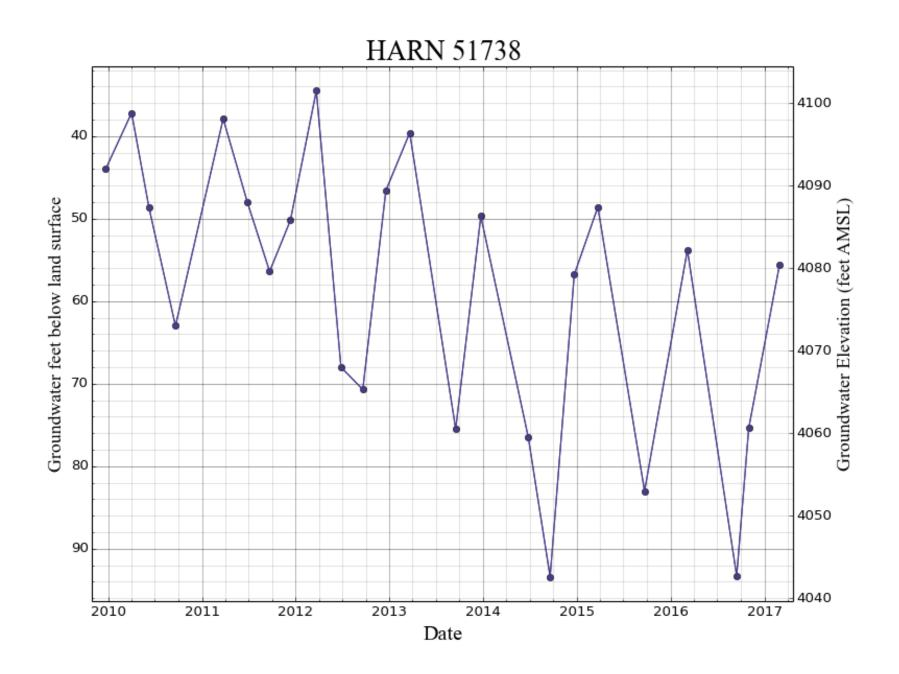
### HARN 51734

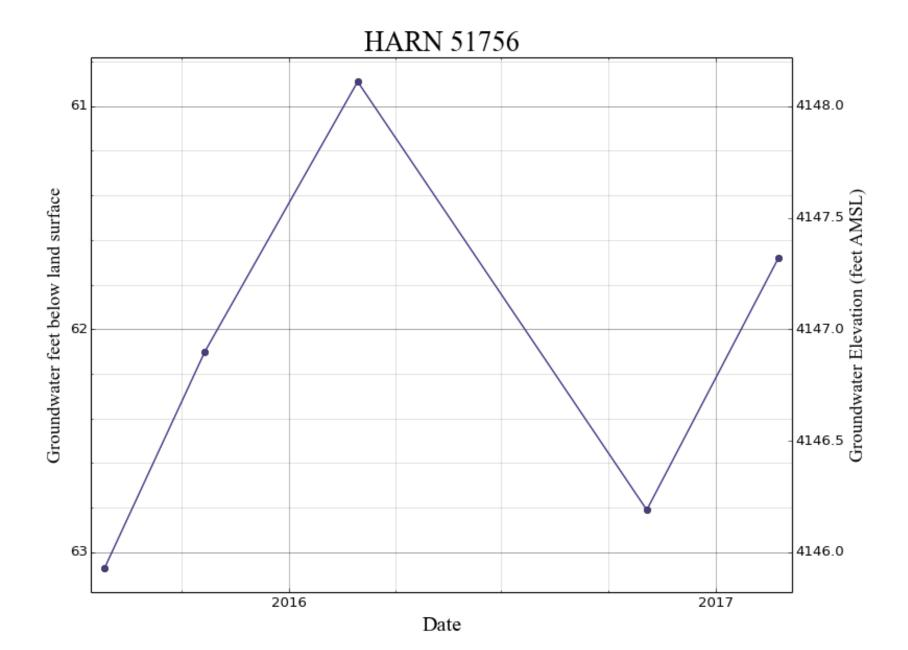


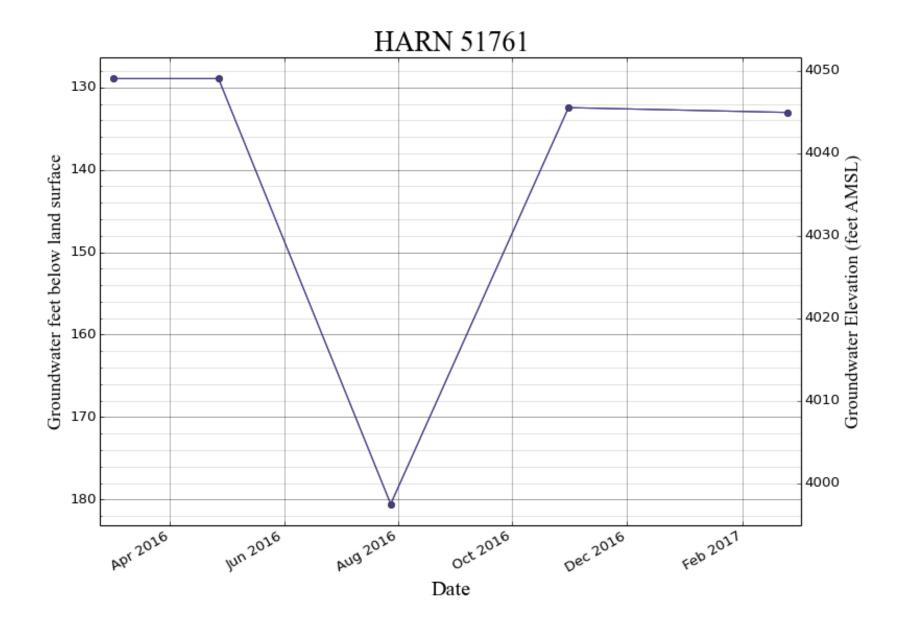
### HARN 51735

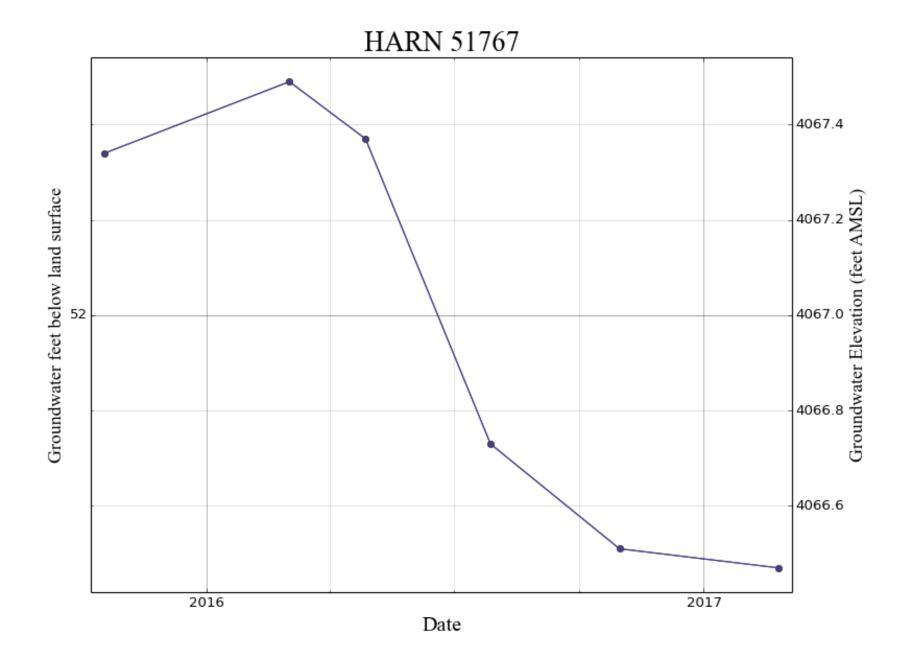




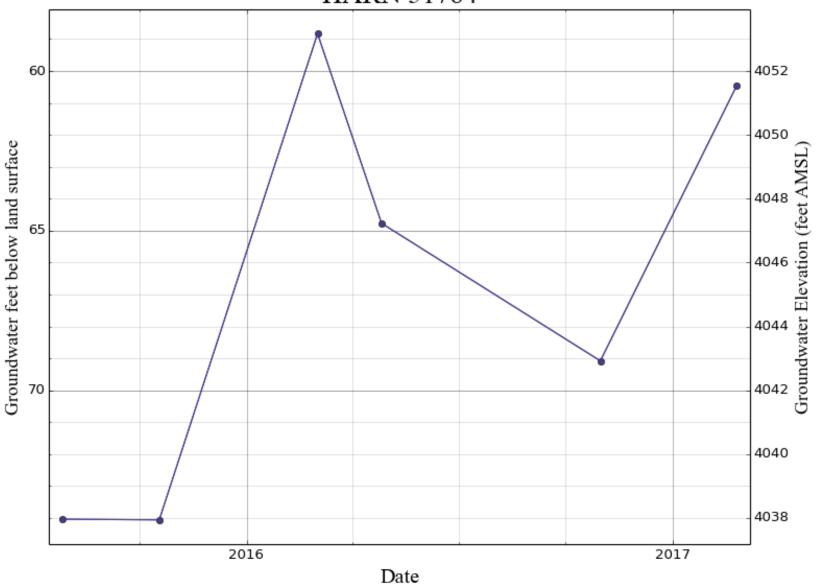


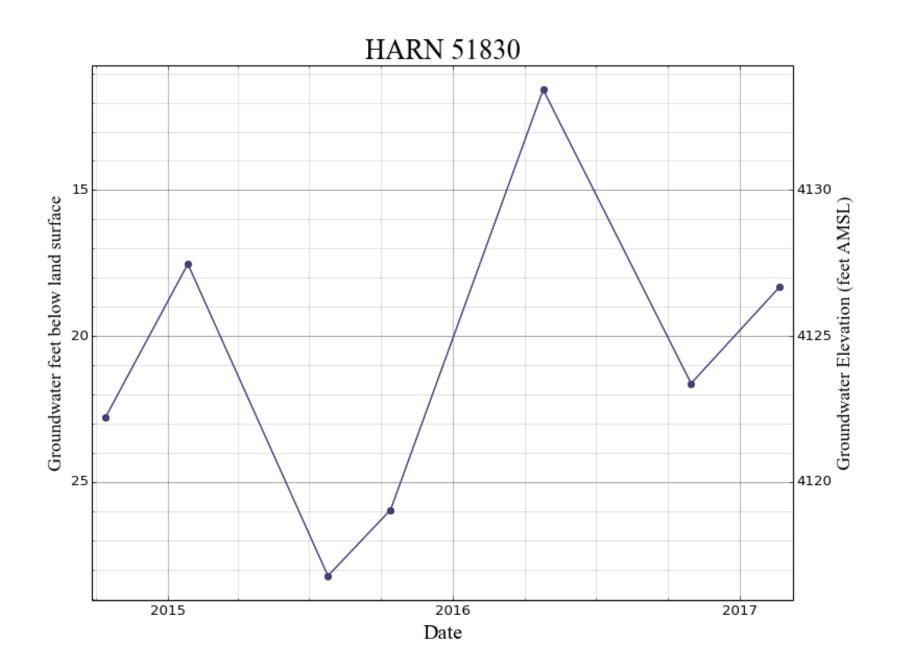


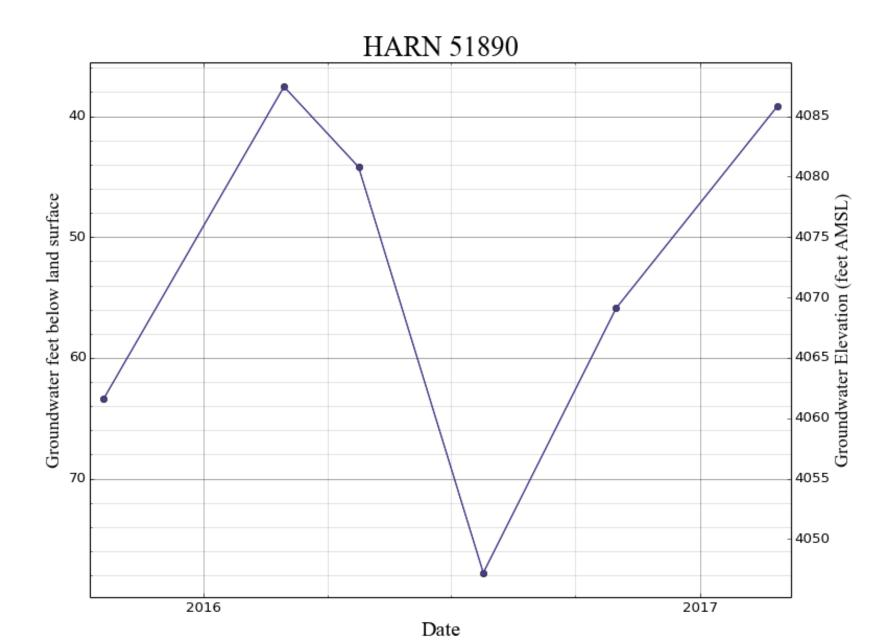


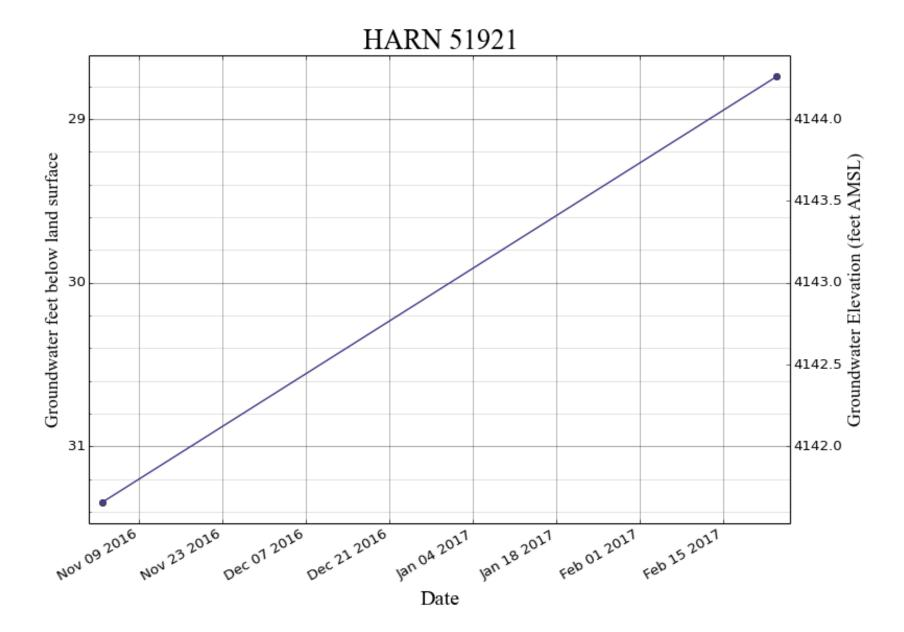


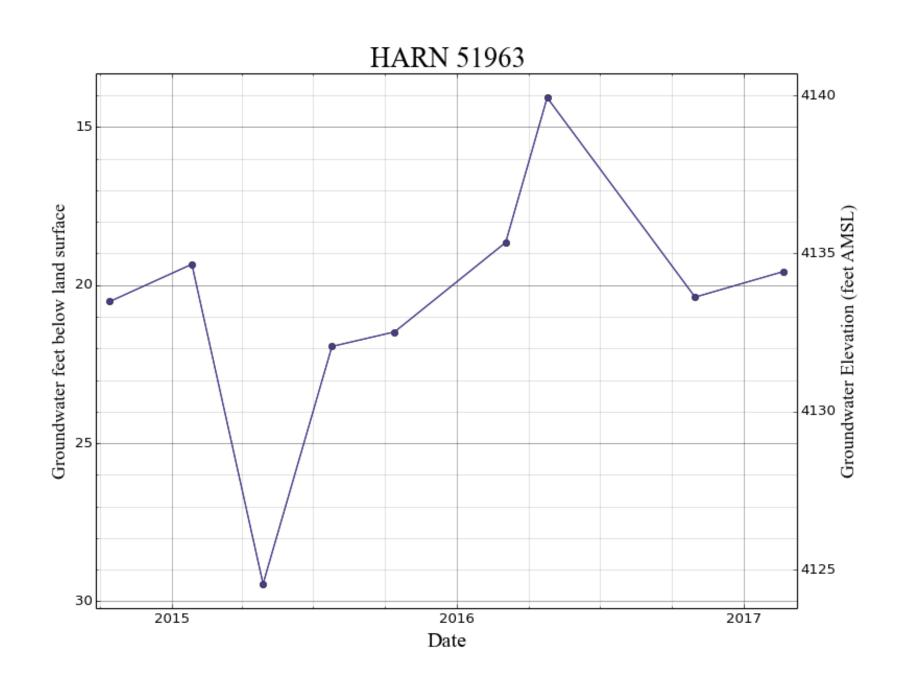


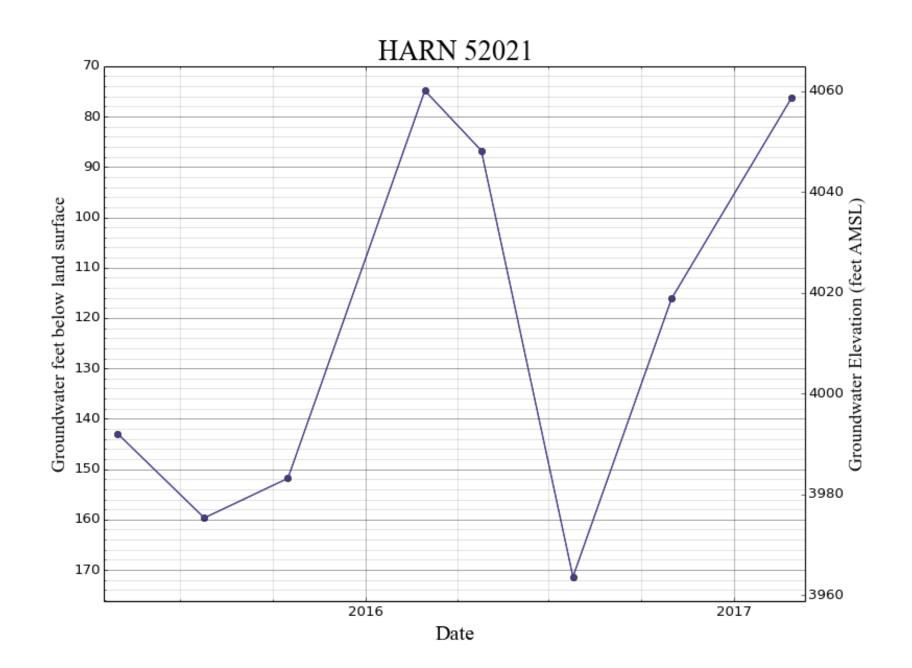


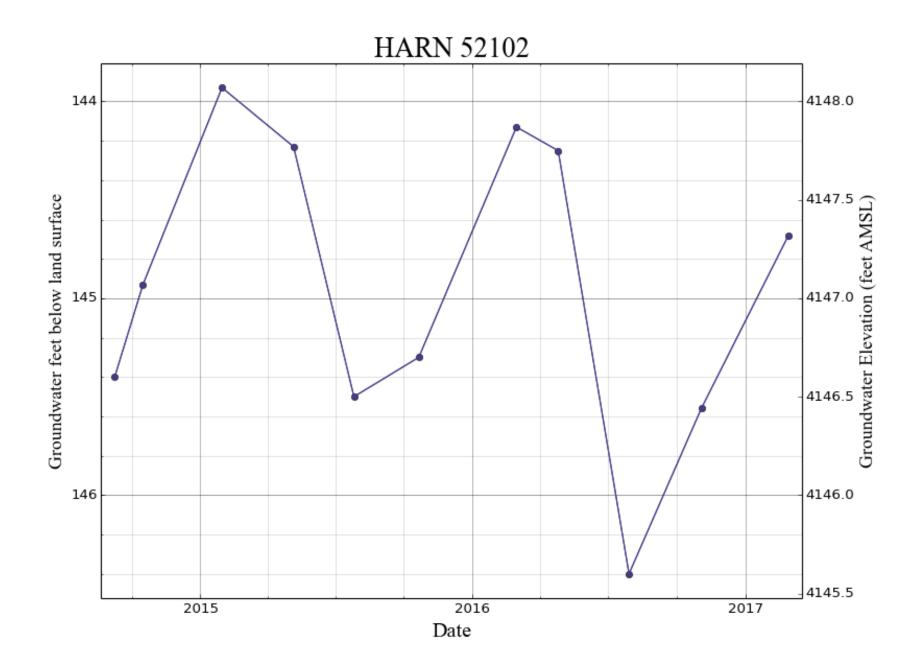


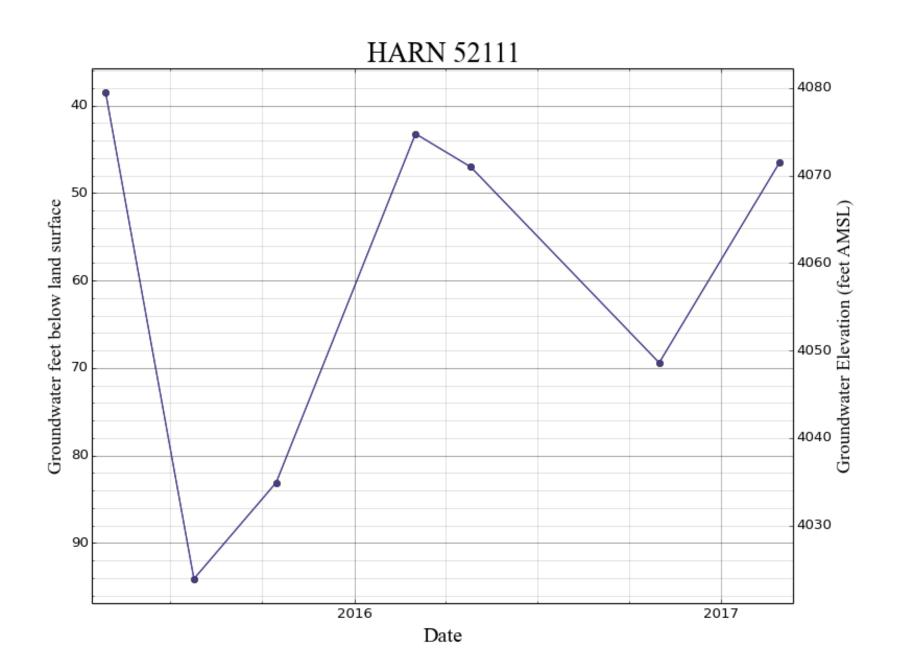


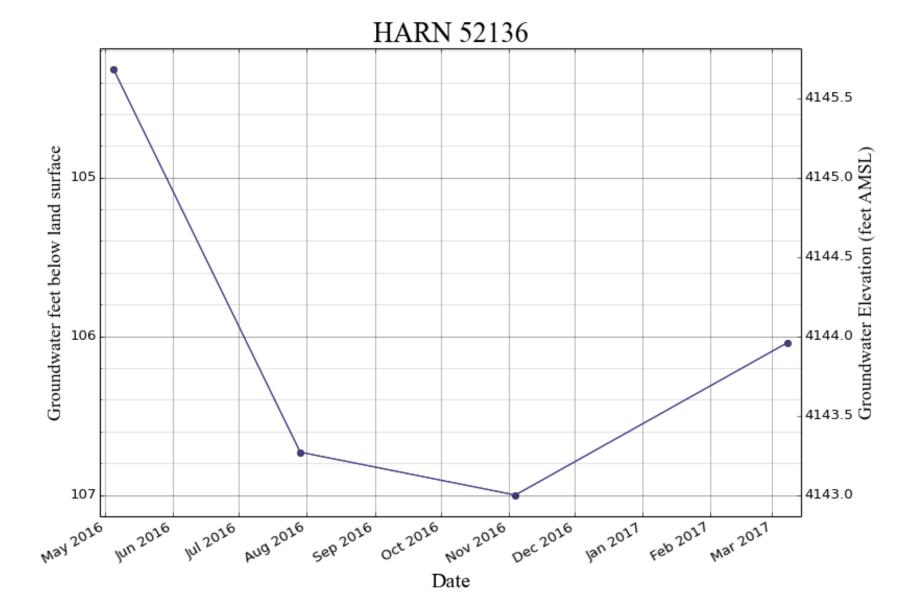


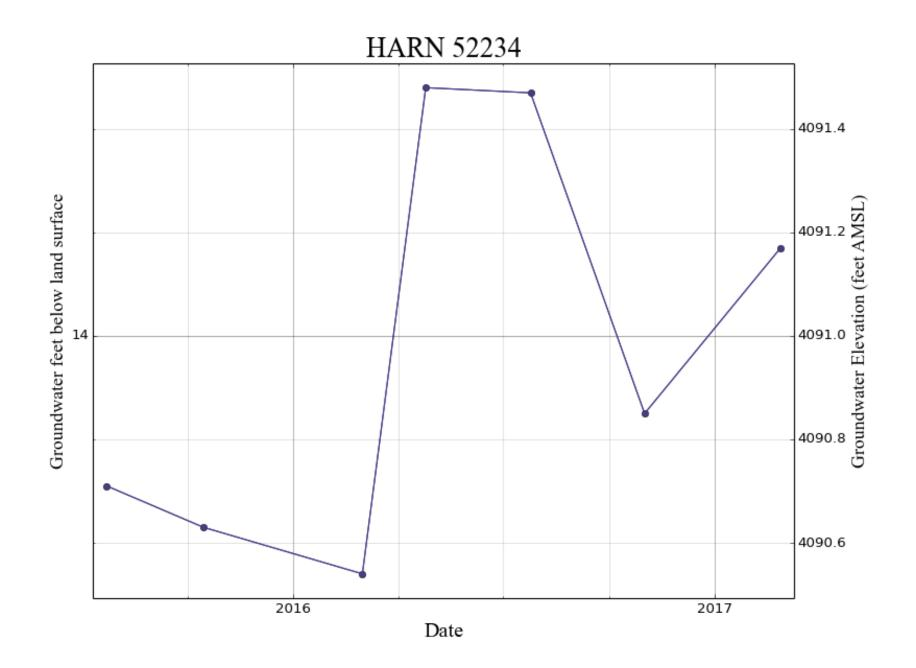




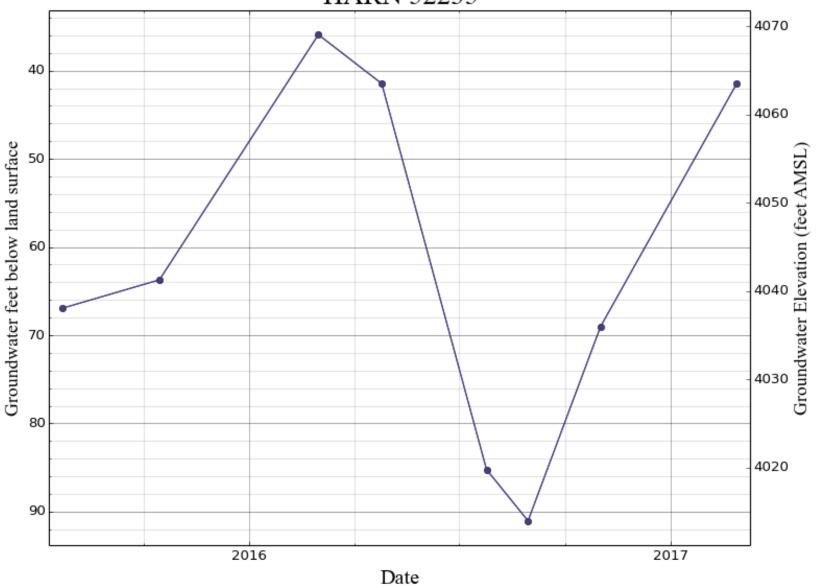


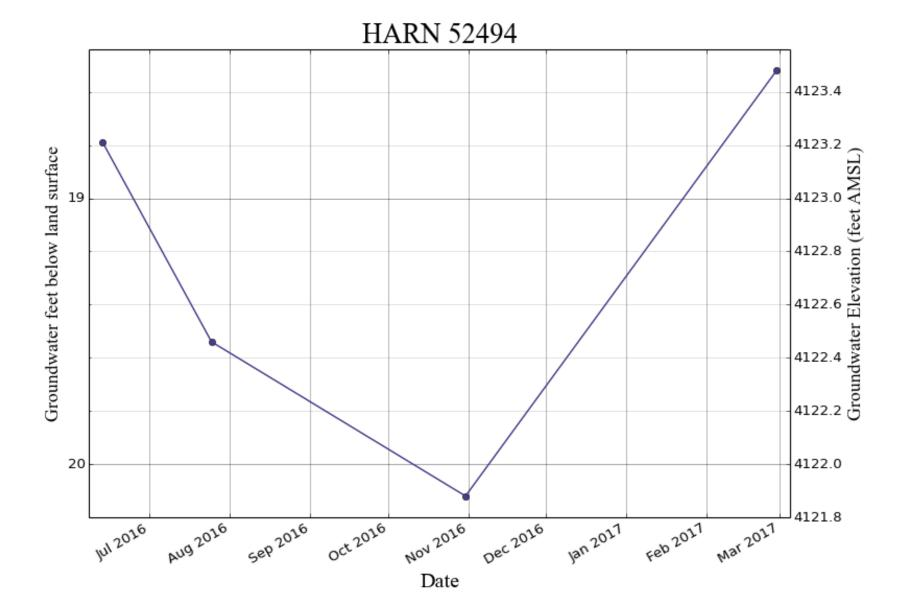


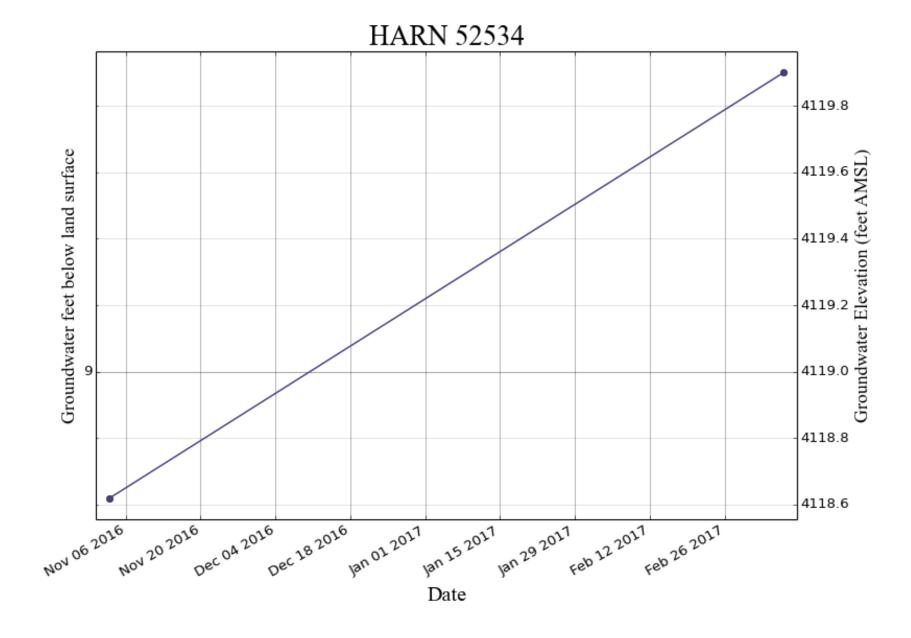


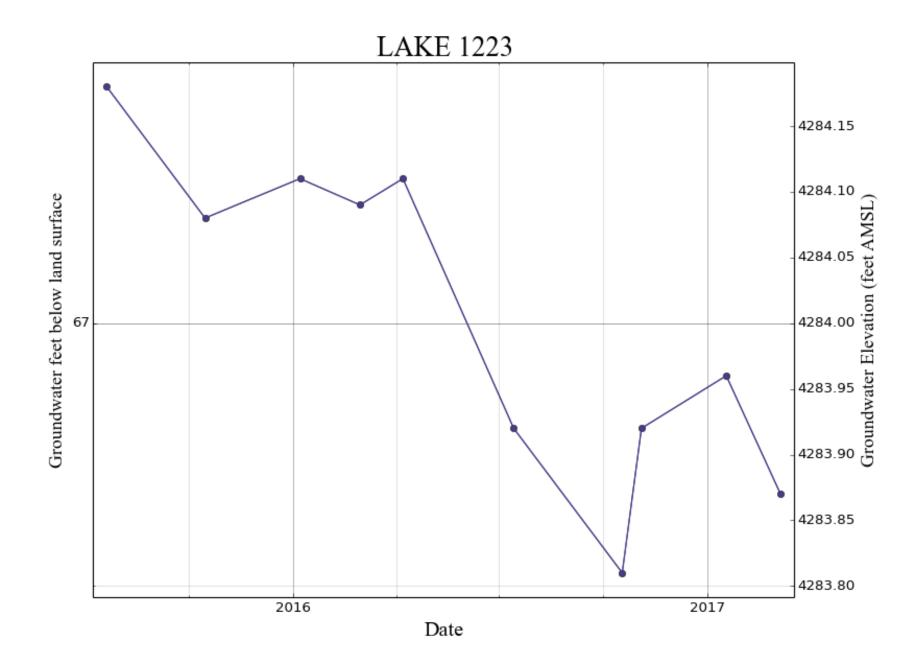


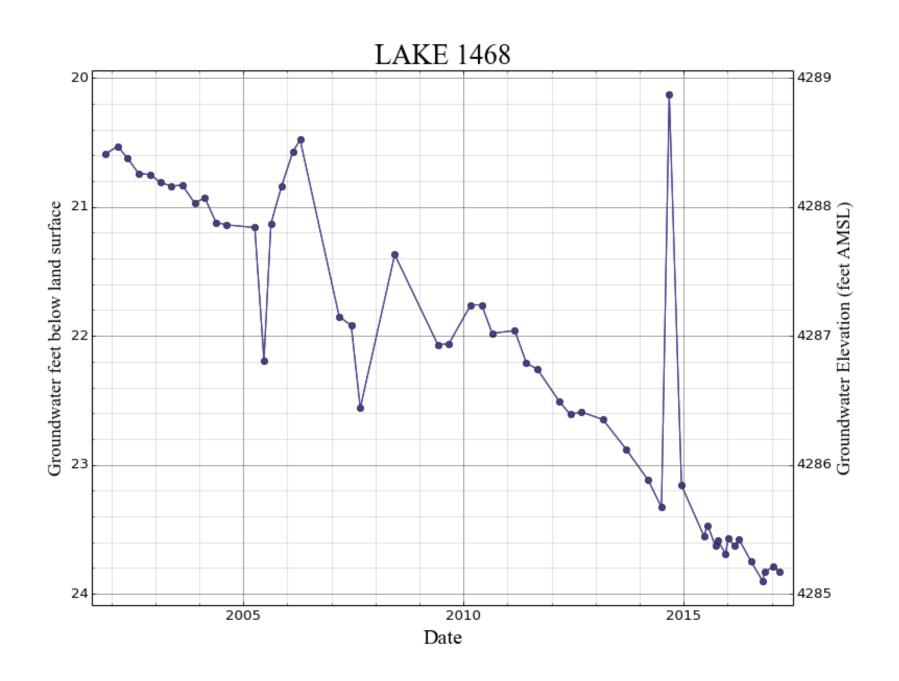
### HARN 52235

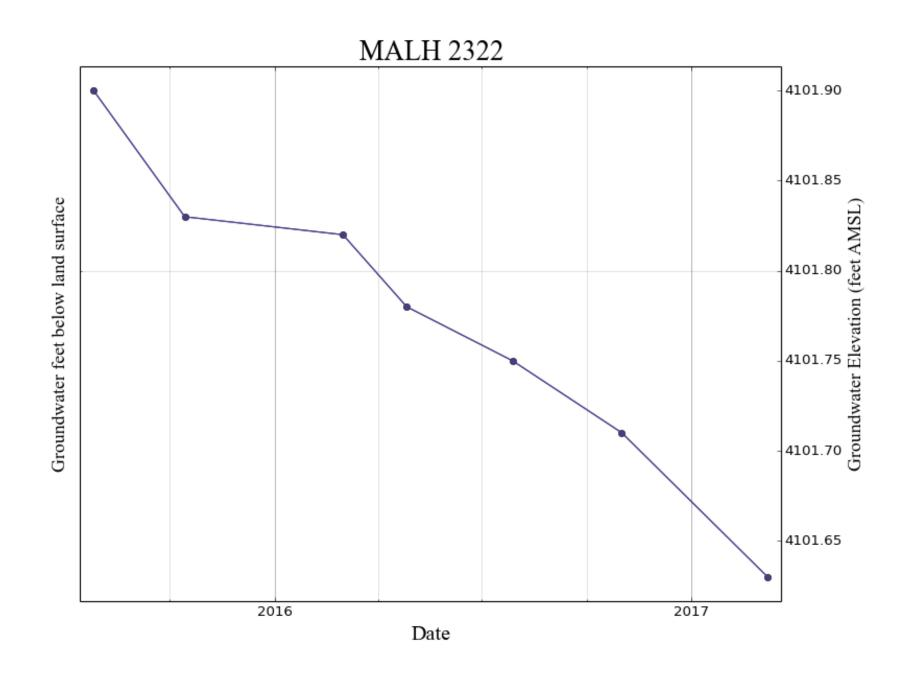












## **Thank You**

### Questions?

**Darrick E. Boschmann, RG** | Hydrogeologist – Groundwater Section

Oregon Water Resources Department 725 Summer ST. NE., Suite A Salem OR 97301

| Phone: 503-986-0853 | Fax: 503-986-0902

# **Thank You**

